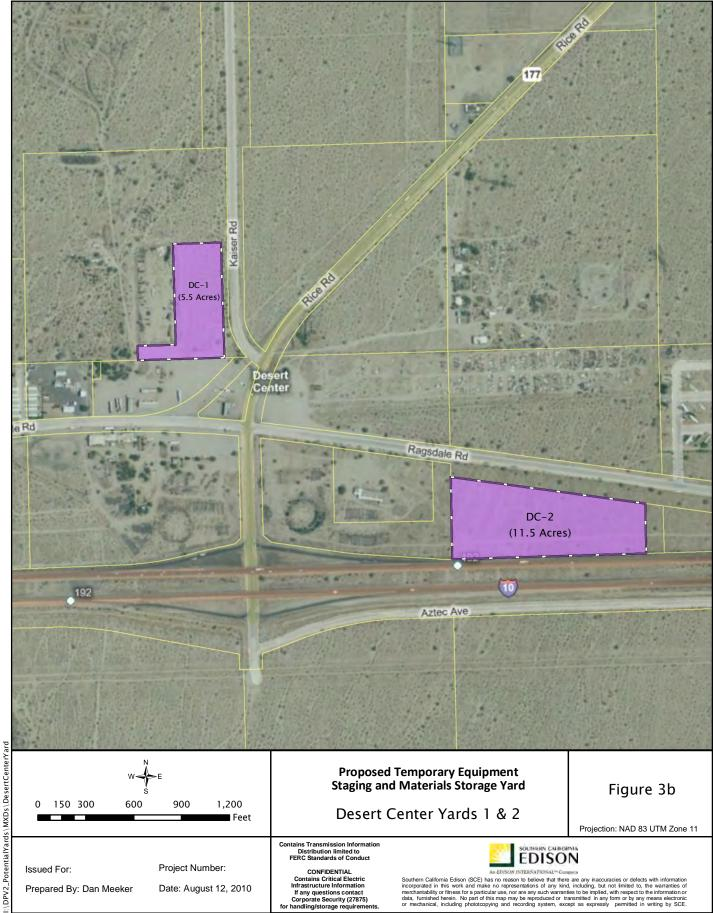


I:\DPV2_PotentialYards\MXDs\DeversYard.mxd



150 300 600 900 1,200 ■ Feet

Desert Center Yards 1 & 2

Projection: NAD 83 UTM Zone 11

Issued For:

Project Number:

Prepared By: Dan Meeker

Date: August 12, 2010

Contains Transmission Information Distribution limited to FERC Standards of Conduct

CONFIDENTIAL
Contains Critical Electric
Infrastructure Information
If any questions contact
Corporate Security (27875)
r handling/storage requirement



Southern California Edison (SCE) has no reason to believe that there are any inaccuracies or defects with information incorporated in this work and make no representations of any kind, including, but not limited to, the warranties of merchantability of finess for a particular use, nor are any such warrantees to be implied, with respect to the information or data. furnished herein. No part of this map may be reproduced or transmitted in any form or by any means electronic or mechanical, including phototopying and recording system, except as expressly permitted in writing by SCE.





CONFIDENTIAL
Contains Critical Electric
Infrastructure Information
If any questions contact
Corporate Security (27875)
for handling/storage requirement

Southern California Edison (SCE) has no reason to believe that there are any inaccuracies or defects with information incorporated in this work and make no representations of any kind, including, but not fimited to, the warranties of merchantability of fitness for a particular use, nor are any such warrantes to be implied, with respect to the information or data, furnished herein. No part of this map may be reproduced or transmitted in any form or by any means electronic or mechanical, including phototopying and recording system, except as expressly permitted in writing by SCE.

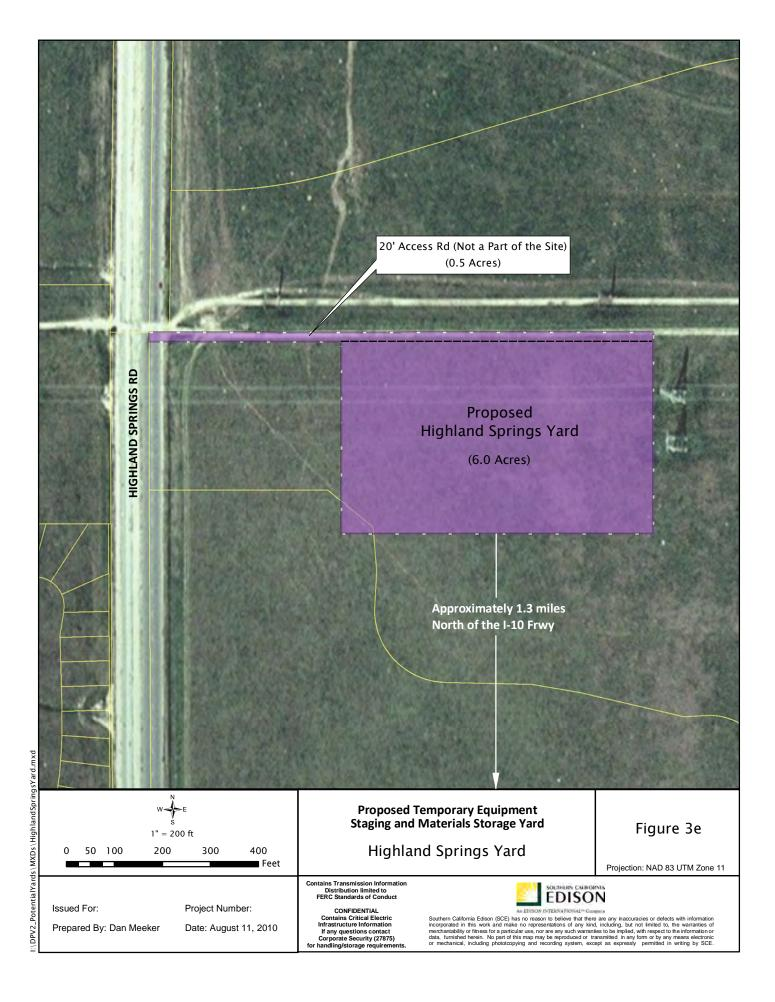
Project Number:

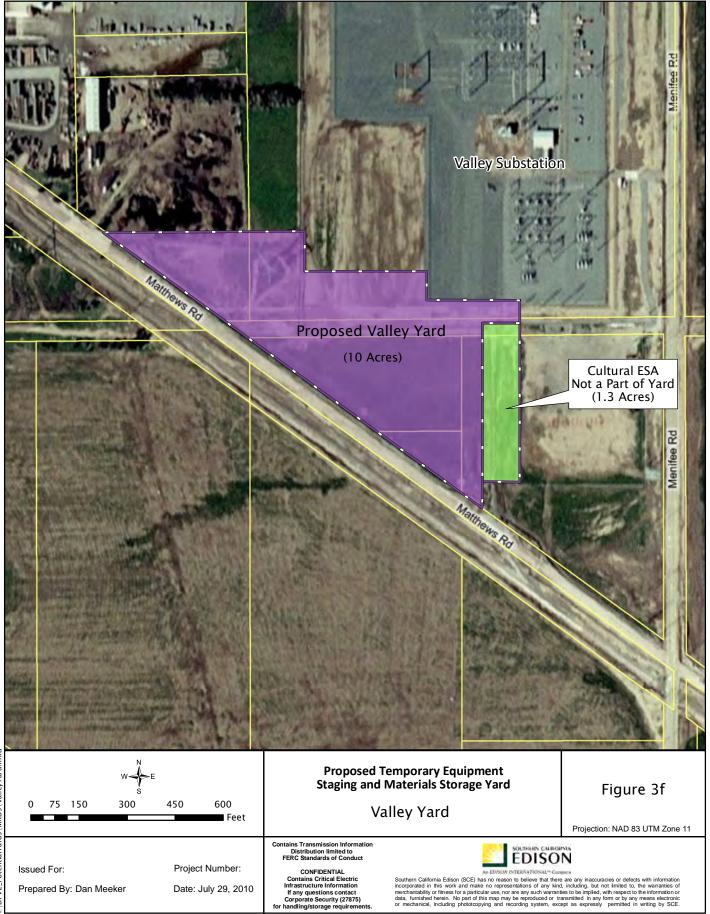
Date: July 29, 2010

I:\DPV2_PotentialYards\MXDs\BlytheYard_

Issued For:

Prepared By: Dan Meeker





I:\DPV2_PotentialYards\MXDs\ValleyYard.mxd