# PACIFIC GAS & ELECTRIC COMPANY'S RICHMOND-TO-PITTSBURG PIPELINE DIVESTITURE

Final Mitigated Negative Declaration (Revised) CPUC Application Numbers 00-05-035 and 00-12-008 State Clearinghouse Number 2001102139

March 11, 2005

#### **PUBLIC UTILITIES COMMISSION 505 VAN NESS AVENUE**

**SAN FRANCISCO, CA 94102-3298** 



To: **Interested Parties** 

From: Billie Blanchard, Environmental Project Manager

NOTICE OF AVAILABILITY OF A FINAL MITIGATED NEGATIVE DECLARATION - Pacific Gas and Subject:

Electric Company's Richmond-to-Pittsburg Pipeline Divestiture (CPUC Application Numbers A.00-05-035 and

Date: March 11, 2005

The California Public Utilities Commission (CPUC) has prepared a Final Mitigated Negative Declaration (Final MND) for consideration of Pacific Gas and Electric Company' (PG&E) Application (A.00-05-035) and San Pablo Bay Pipeline Company's (SPBPC) Application (A.00-12-008). The Final MND has been prepared in compliance with the California Environmental Quality Act (CEQA), and incorporates changes resulting from comments submitted during the Draft MND comment period (November 24, 2004 through December 27, 2004).

Description of Proposed Project. PG&E's Application (No. A.00-05-035) seeks authority, pursuant to Section 851 of the Public Utilities Code from the CPUC, to sell its heated Richmond-to-Pittsburg Fuel Oil Pipeline to a new owner, SPBPC, currently a subsidiary of ConocoPhillips Company. In a separate application (No. A.00-12-008) (also analyzed as part of this project), SPBPC seeks authority from the CPUC under Sections 216 and 228 of the Public Utilities Code to own and operate the Pipeline as a common carrier pipeline corporation and to amend the Certificate of Public Convenience and Necessity (CPCN) to restrict the products that could be transported in the Pipeline to crude oil, black oils, and refined petroleum products.

The proposed sale would transfer ownership of PG&E's Hercules Pump station and its 44.2 acres of property, located in the city of Hercules, and the Pipeline from its point of origin in Castro Street in the city of Richmond to the Mirant Pittsburg Power Plant in the city of Pittsburg. SPBPC would abandon the Pump Station and remove it from public utility service. Any demolition, remediation, and future uses of the Pump Station property will be subject to a separate environmental review by the City of Hercules.

Contents of the Final MND. The Final MND consists of five chapters. Chapter 1 contains a description of the proposed project. Chapter 2 contains the text of the Draft MND with revised inserted text shown in underline and deleted text is shown in strikeout. Chapter 3 contains the environmental determination of the proposed project. Chapter 4 provides a list of report authors and public agency outreach meetings and consultations. Chapter 5 presents comment letters received on the Draft MND and responses to those comments.

**CPUC Actions After Final MND Publication.** There is no comment period following issuance of the Final MND. The CPUC will determine the adequacy of the Final MND, and, if adequate, will adopt the document as compliant with CEQA. The CPUC will issue a Decision on the applications, which will be announced and published concurrent with a scheduled CPUC Meeting. After the Commission makes the decision on the Application, a Notice of Determination will be mailed to the State Clearing House within 5 days of the Decision. Within 30 days after the Decision is issued by the CPUC, parties can apply for rehearing. For further information on the CPUC's decision-making process, call the CPUC Public Advisor at (415) 703-2074.

**Availability of Final MND.** Copies of the Final MND may be requested by phone at (415) 962-8446 or by email at pgedivest@esassoc.com. Further information about this document is available from Billie Blanchard, CPUC Project Manager, at (415) 703-2068. The document is available on the CPUC's project website at: http://www.pgedivest.com.

The Final MND is also available at the repository locations below:

Richmond Public Library	Contra Costa County Library	Contra Costa County Library	Contra Costa County Library
Main Branch	Martinez Branch	Pinole Branch	Pittsburg Branch
325 Civic Center Plaza	740 Court Street	2935 Pinole Valley Road	80 Power Avenue
Richmond, CA 94801	Martinez, CA 94553	Pinole, CA 94564	Pittsburg, CA 94565
(510) 620-6561	(925) 646-2898	(510) 758-2741	(925) 427-8390
Contra Costa County Library	Hercules City Clerk	Contra Costa County Library	Contra Costa County Library
San Pablo Branch	111 Civic Center Drive	Antioch Branch	Rodeo Branch
2300 El Portal Drive, Suite D	Hercules, CA 94547	501 W. 18th Street	220 Pacific Avenue
San Pablo, CA 94806	(510) 799-8215	Antioch, CA 94509	Rodeo, CA 94572
(510) 374-3998		(925) 757-9224	(510) 799-2606

Contra Costa County Library Bay Point Branch @ Riverview Middle School 205 Pacific Avenue Pittsburg, CA 94565 (925) 458-9597

# PACIFIC GAS & ELECTRIC COMPANY'S RICHMOND-TO-PITTSBURG PIPELINE DIVESTITURE

Final Mitigated Negative Declaration (Revised) CPUC Application Numbers 00-05-035 and 00-12-008 State Clearinghouse Number 2001102139

March 11, 2005

Prepared for

California Public Utilities Commission Energy Division 505 Van Ness Avenue, 4th Floor San Francisco, CA 94104

225 Bush Street Suite 1700 San Francisco, CA 94104 (415) 896-5900

436 14th Street Suite 600 Oakland, CA 94612 (510) 839-5066 8950 Cal Center Drive Bldg 3, Suite 300 Sacramento, CA 95826 (916) 564-4500

4221 Wilshire Boulevard Suite 480 Los Angeles, CA 90010 (323) 933-6111 710 Second Avenue Suite 730 Seattle, WA 98104 (206) 442-0900

4001 Office Court Suite 607 Santa Fe, NM 87507 (505) 992-8860 2685 Ulmerton Road Suite 102 Clearwater, FL 33762 (727) 572-5226

5850 T.G. Lee Boulevard Suite 440 Orlando, FL 32822 (407) 851-1155



#### **EXECUTIVE SUMMARY**

PACIFIC GAS & ELECTRIC COMPANY'S RICHMOND-TO-PITTSBURG PIPELINE DIVESTITURE (APPLICATION # 00-05-035 AND 00-12-008)

#### INTRODUCTION

Pacific Gas and Electric Company (PG&E)'s revised Application (No. A.00-05-035) seeks authority, pursuant to Section 851 of the Public Utilities Code from the California Public Utilities Commission (CPUC), to sell its heated Richmond-to-Pittsburg Fuel Oil Pipeline (the "Pipeline") to a new owner, the San Pablo Bay Pipeline Company (SPBPC), currently a subsidiary of ConocoPhillips Company. In a separate revised application (A.00-12-008) (also analyzed as part of this project), SPBPC seeks authority from the CPUC under Sections 216 and 228 of the Public Utilities Code to own and operate the Pipeline as a common carrier pipeline corporation and to amend the Certificate of Public Convenience and Necessity (CPCN) to restrict the products that could be transported in the Pipeline to crude oil, black oils, and refined petroleum products.

#### PROJECT BACKGROUND

The CPUC authorized construction of the Pipeline pursuant to a CPCN issued on May 20, 1975. The CPCN authorized PG&E to construct the Pipeline assets for the purpose of transporting "oil, petroleum, or products thereof" to its former Pittsburg and Contra Costa Power Plants. PG&E constructed the Pipeline and Pump Station in 1975 as part of a 42-mile long pipeline extending from the Chevron Refinery in the city of Richmond to the Pittsburg and Contra Costa Power Plants. From 1976 to 1982, PG&E used the Pipeline to transport low sulfur fuel oil from the refinery to the power plants which was used to generate electricity. Beginning in 1982, PG&E reduced its use of fuel oil due to increased expenses and regulatory requirements and thus ceased its permanent use of the Assets. Since its regular operations ceased, oil has moved through the pipeline as necessary to maintain the integrity of the pipeline; however, the last major movement of oil through the pipeline was in 1991.

In 1998, at the request of UPRR, PG&E isolated an approximately 4,000-foot long section of the Pipeline in the city of Martinez to allow for installation of two additional railroad tracks and relocation of the Martinez Intermodal Rail Station. In 1999, PG&E sold its Pittsburg and Contra Costa Power Plants, including the 7-mile portion of pipeline between these two plants and associated pumping stations located at the plant sites to Mirant.

PG&E initially proposed selling the Assets as a result of Assembly Bill (AB) 1890, which required PG&E to establish the market value of its non-nuclear generation-related assets by

December 31, 2001. In addition, CPUC Decision No. 00-03-019 ordered PG&E to file a Section 851 application by May 15, 2000 to establish the market value of its remaining non-nuclear generation-related assets.

PG&E submitted an application (A.00-05-035) to the CPUC seeking authority under Section 851 to sell its pipeline assets to SPBPC, then a subsidiary of Tosco Corporation. SPBPC submitted a separate Application (A.00-12-008) seeking authority under Section 216 and 228 to own and operate the Pipeline and Pump Station. The CPUC began an environmental review of both applications. On October 30, 2001, the CPUC published a Draft Mitigated Negative Declaration (SCH# 2001102139) (DMND) for the applications. On April 23, 2002, the CPUC published a Final Mitigated Negative Declaration (FMND) responding to comments received during the 30-day comment period on the DMND. During the summer and fall of 2002, motions filed by PG&E, SPBPC, and SCVHG regarding the applicability of Section 377 of the Public Utilities Code to allow or preclude the sale of the Assets, as well as additional environmental concerns, resulted in a project delay. The CPUC never formally adopted the FMND for the applications and never acted on the applications.

PG&E asserts that the Assets are no longer necessary or useful directly or indirectly for electric generation purposes in the performance of its duties to the public. Whether or not these Assets are necessary and/or useful in serving the public will ultimately be decided by the CPUC as part of its review of this project. On May 6, 2004, PG&E, SCVHG, and SPBPC filed an amendment to the proposed project that describes a revised asset transfer process. This Revised Final MND analyzes the potential environmental impacts of the PG&E, SCVHG, and SPBPC applications.

#### PROJECT DESCRIPTION

The proposed sale would transfer ownership of PG&E's Hercules Pump Station (the "Pump Station") and its associated 44.2 acres of property, located in the city of Hercules, and the Pipeline from its point of origin in Castro Street (adjacent to the General Chemical facility) in the city of Richmond to the Mirant Pittsburg Power Plant in the city of Pittsburg. The Pipeline and Pump Station, collectively referred to herein as the "Assets," would be sold in their current "as-is, where-is, with all faults" condition to SPBPC. Subsequent to the Commission's decision authorizing the sale of the Assets, but prior to the actual sale by PG&E, ConocoPhillips has indicated that it intends to sell its sole ownership interest in SPBPC to the Santa Clara Valley Housing Group (SCVHG). SPBPC has indicated that upon completion of the sale by PG&E, it would then abandon¹ the Pump Station and remove it from public utility service. SCVHG would then sell SPBPC to Shell and would retain the Pump Station and its associated 44.2 acres of property. SCVHG would demolish the Pump Station and likely remediate the land on which the Pump Station is located in order to reuse it for residential and/or commercial uses. Any action proposed for the Pump Station property by SCVHG would be subject to a separate environmental

\_

Abandonment of the Pump Station would not involve any physical changes to the Pump Station property; rather abandonment simply means that SPBPC would no longer operate the Pump Station now, which would be removed from public utility service.

review by the City of Hercules. Ultimately, the Pipeline would be owned and operated by SPBPC, which would, per A.00-12-008, be operated as a subsidiary of Shell.

This Final Mitigated Negative Declaration (Final MND) analyzes the potential impacts to the environment that would result from PG&E's sale of the Assets. Specifically, the focus of this analysis is on the potential environmental impacts associated with SPBPC's future operation and maintenance of the Pipeline and the reconstruction of a 5,500-foot replacement pipeline segment to replace an isolated 4,000-foot pipeline section in Martinez, California. As of the publication date of this document, no application or plans have been submitted to the City of Hercules for development of the Pump Station property, which is currently zoned for industrial land uses. The specific future use of each portion of the property is unclear at this time as it could be used for industrial purposes as currently zoned, or it could be used for residential or commercial purposes, or a combination of both, if the zoning and General Plan designations are amended. In addition, it would be speculative to determine the density and configuration of any future development on the property and therefore, it would be speculative to analyze the environmental impacts that could result from the unknown potential future development of the Pump Station property. As such, this analysis does not analyze the potential impacts associated with development of the Pump Station property. When SCVHG submits an application to the City of Hercules to develop the Pump Station property, that future development would be subject to environmental review, pursuant to the California Environmental Quality Act (CEQA). In addition, the California Department of Toxic Substances Control (DTSC) would have regulatory oversight over the environmental remediation of the Pump Station property that would be a necessary predicate for use of the land.

These Assets are still considered to be operational because PG&E has maintained all required permits and approvals and conducted all maintenance and inspections that are required for an operating system. Nevertheless, the State Fire Marshal classifies the Pipeline as "inactive" based on the history of use of the Pipeline in the 1990s and would require SPBPC, as the new owner, to submit a request to change the status of the Pipeline segments from "inactive" to "active" in order to use the Pipeline to transport petroleum products.

Because the CPUC must decide whether or not to approve the PG&E and SPBPC applications and because the applications may cause either direct or reasonably foreseeable indirect effects on the environment, CEQA requires the CPUC to consider the potential environmental impacts that could occur as the result of its decisions and to consider mitigation for any identified significant environmental impacts.

If the CPUC approves SPBPC's, application for authority to own and operate the Pipeline, SPBPC would be responsible for implementation of any mitigation measures governing both construction of the 5,500-foot replacement segment in Martinez and future operation of the Pipeline. Though other state and local agencies<sup>2</sup> would have permit and approval authority over

\_

<sup>&</sup>lt;sup>2</sup> Including the East Bay Regional Park District, the City of Martinez during construction, and the State Fire Marshal when the entire pipeline is ready to be placed in service.

the construction of the 5,500-foot replacement pipeline segment, the CPUC would continue to act as the lead agency for monitoring compliance with all mitigation measures required by this Final MND. All approvals and permits obtained by SPBPC would be submitted to the CPUC for mitigation compliance prior to commencing the activity for which the permits and approvals were obtained.

#### POTENTIAL ENVIRONMENTAL IMPACTS

The attached Final MND states and analyzes the potential impacts to the environment that would result from for the sale of the Assets, the construction of the 5,500-foot replacement pipeline segment in Martinez, and operation of the Pipeline by SPBPC, and proposes mitigation measures, as appropriate.

Based on the MND, approval of the two applications would have no impact or less than significant effects in the following areas:

- Agriculture
- Land Use and Planning
- Mineral Resources

- Population and Housing
- Recreation
- Mandatory Findings of Significance

The MND indicates that approval of the applications would result in potentially significant impacts in the areas of:

- Aesthetics
- Air Quality
- Biological Resources
- Cultural Resources
- Geology and Soils
- Hazards and Hazardous Materials

- Hydrology
- Noise
- Public Services
- Transportation and Traffic
- Utilities and Service Systems

#### MITIGATION AND MONITORING

Each of the identified impacts can be mitigated to avoid the impact or reduce it to a less than significant level. The mitigation measures presented in this MND have been agreed to by PG&E and SPBPC. A Mitigation Monitoring and Reporting Plan included in this MND as Appendix C to specify how all mitigation measures will be implemented.

#### PUBLIC UTILITIES COMMISSION

505 VAN NESS AVENUE SAN FRANCISCO, CA 94102-3298



# FINAL MITIGATED NEGATIVE DECLARATION (Revised)

PACIFIC GAS & ELECTRIC COMPANY'S RICHMOND-TO-PITTSBURG PIPELINE DIVESTITURE (APPLICATION # 00-05-035 AND 00-12-008)

#### PROJECT DESCRIPTION

Pacific Gas and Electric Company (PG&E) is seeking authority, through submittal of a Section 851 Application (A.00-05-035) to the California Public Utilities Commission (CPUC), to sell its heated Richmond-to-Pittsburg Fuel Oil Pipeline (the "Pipeline") to a new owner, the San Pablo Bay Pipeline Company (SPBPC), currently a subsidiary of ConocoPhillips Company. In a separate application (A.00-12-008) to the CPUC, SPBPC is seeking authority under Sections 216 and 228 of the Public Utilities Code to own and operate the Pipeline as a common carrier pipeline corporation.

The proposed sale would transfer ownership of PG&E's Hercules Pump Station (the "Pump Station") and its associated 44.2 acres of property, located in the city of Hercules, and the Pipeline from its point of origin in Castro Street (adjacent to the General Chemical facility) in the city of Richmond to the Mirant Pittsburg Power Plant in the city of Pittsburg. The Pipeline and Pump Station, collectively referred to herein as the "Assets," would be sold in their current "as-is, where-is, with all faults" condition to SPBPC. Subsequent to the Commission's decision authorizing the sale of the Assets, but prior to the actual sale by PG&E, ConocoPhillips has indicated that it intends to sell its sole ownership interest in SPBPC to the Santa Clara Valley Housing Group (SCVHG). SPBPC has indicated that upon completion of the sale by PG&E, it would then abandon the Pump Station and remove it from public utility service. SCVHG would then sell SPBPC to Shell and would retain the Pump Station and its associated 44.2 acres of property. SCVHG would demolish the Pump Station and likely remediate the land on which the Pump Station is located in order to reuse it for residential and/or commercial uses. Any action proposed for the Pump Station property by SCVHG would be subject to a separate environmental review by the City of Hercules. Ultimately, the Pipeline would be owned and operated by SPBPC, which would, per A.00-12-008, be operated as a subsidiary of Shell. Because the CPUC must now decide whether or not to approve the PG&E and SPBPC applications, the California Environmental Quality Act (CEQA) requires the Commission to be the lead agency and consider the potential environmental impacts that may occur as the result of its decisions and require feasibility mitigation for significant impacts that are identified.

The CPUC has reviewed the impacts that would result from approval of the applications, including PG&E's sale of the Assets to SPBPC, the reconstruction of the 5,500-foot replacement pipeline segment in Martinez, California, and the future operation of the Pipeline by SPBPC. The CPUC has concluded that all potential impacts can be mitigated to less than significant levels. PG&E and SPBPC have agreed to incorporate all the proposed mitigation measures into the project and the CPUC is requiring that these mitigation measures be implemented as a condition of approval of the applications. Approval of the specific divestiture plans by the CPUC is required by the Public Utilities Code Section 851 prior to the transfer of the Assets. It is the responsibility of the CPUC to determine whether the proposed divestiture plans "will be adverse to the public interest."

#### **ENVIRONMENTAL DETERMINATION**

The attached Mitigated Negative Declaration states and analyzes the potential impacts to the environment that would result from for the sale of the Assets, the construction of the 5,500-foot replacement pipeline segment in Martinez, and operation of the Pipeline by SPBPC, and proposes mitigation measures, as appropriate.

Based on the Mitigated Negative Declaration, approval of the two applications would have no impact or less than significant effects in the following areas:

- Agriculture
- Land Use and Planning
- Mineral Resources

- Population and Housing
- Recreation
- Mandatory Findings of Significance

The Mitigated Negative Declaration indicates that approval of the applications would result in potentially significant impacts in the areas of:

- Aesthetics
- Air Quality
- Biological Resources
- Cultural Resources
- Geology and Soils
- Hazards and Hazardous Materials

- Hydrology
- Noise
- Public Services
- Transportation and Traffic
- Utilities and Service Systems

For each of the impacts, mitigation measures to avoid the impact or reduce it to a less than significant level are identified. The mitigation measures, all of which PG&E and SPBPC have agreed to include in the project, are as follows:

#### **Aesthetics**

#### **Mitigation Measure 2.A-1a**

Prior to commencing construction activities, SPBPC shall coordinate construction activities that would affect parklands and trail systems with EBRPD and the City of Martinez. Coordination efforts shall include submittal of an aesthetic resources plan to the City of Martinez and EBRPD

that shall address the potential for construction activities to have impacts on aesthetics resources, including specific measures that will be taken to restore such resources to pre-construction conditions or to make improvements to these resources in cooperation with the City of Martinez and EBRPD. The plan shall also include details of the methods of shielding and placement of new above-ground valve stations that would be viewable where no such facilities currently exist. The Plan shall include specific measures to ensure that the above-ground valve stations are appropriately shielded from view (i.e., through placement of such equipment behind natural features such as trees). The Plan shall also include specific measures (i.e., grading, landscaping, etc.) to ensure that the replacement pipeline segment is restored to pre-project conditions. SPBPC shall not commence construction activities along the replacement pipeline segment in Martinez until the aesthetics resource plan is reviewed and approved by EBRPD, the City of Martinez, and CPUC staff. The CPUC's mitigation monitor shall verify compliance with the aesthetics resource plan during construction of the replacement pipeline segment.

Monitoring Action: SPBPC shall submit documentation to the CPUC verifying that it has

made a binding commitment to participate in the compilation and implementation of an aesthetics resources plan in coordination with the East Bay Regional Park District and the City of Martinez. The Plan shall be submitted to the CPUC and compliance with the Plan

shall be monitored.

Responsibility: CPUC

*Timing:* Plan to be submitted prior to commencing construction activities for

the 5,500-foot replacement pipeline segment.

#### **Mitigation Measure 2.A-1b**

After construction activities associated with the 5,500-foot replacement pipeline segment have been completed, SPBPC and/or its contractor(s) shall restore landscaped areas to preconstruction conditions in accordance with the approved aesthetics resource plan. The CPUC mitigation monitor shall verify SPBPC's compliance with this measure.

Monitoring Action: The CPUC shall verify that the SPBPC has restored landscaped areas

to preconstruction conditions in accordance with the approved

aesthetics resource plan.

Responsibility: CPUC

Timing: Within 5 business days of completion of construction of the 5,500-

foot replacement pipeline segment in Martinez. The CPUC mitigation

monitor shall verify SPBPC's compliance with this measure.

#### **Air Quality**

#### **Mitigation Measure 2.C-1**

SPBPC shall implement the following fugitive dust control and emissions reduction measures during construction of the 5,500-foot replacement pipeline segment. BAAQMD requires the following measures to ensure that construction impacts are less than significant:

- Construction areas, unpaved access roads, and staging areas shall be watered at least twice daily during dry weather, or soil stabilizers shall be applied during active work.
- Trucks hauling soil and other loose material shall either be covered, have at least two
  feet of freeboard, or be sprayed with water prior to arriving and departing from the
  construction site.
- Construction vehicles shall use paved roads to access the construction site wherever possible.
- Vehicle speeds shall be limited to 15 mph on unpaved roads and construction areas, or as required to control dust.
- Paved access roads, parking areas, and staging areas at construction sites and streets shall be cleaned daily with water sweepers if excessive soil material is carried onto adjacent public streets.
- A carpooling strategy shall be implemented for construction workers prior to commencing construction (during construction worker orientation and training).
- Vehicles used in construction activities shall be tuned per the manufacturer's recommended maintenance schedule.
- Vehicle idling time shall be minimized whenever possible.

Monitoring Action: SPBPC shall submit documentation to the CPUC that SPBPC has

made a binding commitment to participate in BAAQMD prescribed measures and has given notice of such participation to the Planning Director of the BAAQMD. The CPUC's mitigation monitor shall

verify compliance.

Responsibility: CPUC

Timing: Prior to commencing construction activities for the 5,500-foot

replacement pipeline segment.

#### **Biological Resources**

#### **Mitigation Measure 2.D-1**

Prior to commencing construction of the 5,500-foot replacement pipeline segment, SPBPC shall perform a pre-construction survey at the project site to determine whether these Special-Status Species are present. If Special-Status Species are present and a potential impact is unavoidable, SPBPC shall develop a Special-Status Species Protection Plan to prevent significant impacts to Special-Status Species and provide the Plan to CPUC staff as well as the applicable regulatory agencies (i.e., USFWS, CDFG, Corps, RWQCB, etc.) for review and approval. The CPUC mitigation monitor shall monitor compliance with the Plan. Additional measures determined through applicable agency consultations shall be incorporated into the Plan. Elements of this Plan shall include but not be limited to the following measures:

#### General

- Environmental training covering protection of biological resources in the 5,500-foot replacement pipeline segment area shall be given to appropriate project personnel prior to construction. The training program shall include materials describing sensitive resources, resource avoidance, permit conditions, and possible fines for violations of state or federal environmental laws. The program shall also cover the environmental permits and mitigation measures to avoid significant impacts to special-status species.
- SPBPC and/or its contractor(s) shall minimize disturbance to sensitive habitat (i.e. brackish marsh and salt marsh) at Alhambra Creek, the unnamed drainage, and associated wetlands through trenchless construction techniques or other techniques approved by the applicable governmental agencies. Erosion control measures and Best Management Practices (i.e., fencing, exclusion zones, Mitigation Measure 2.H-1 and Best Management Practices in the Storm Water Pollution Prevention Plan (SWPPP)) shall be implemented adjacent to Alhambra Creek, the unnamed drainage, and any associated wetlands to prevent sediment from entering the drainages. If vegetation disturbance occurs, SPBPC and/or its contractor(s) shall stabilize exposed slopes and stream banks immediately upon completion of installation activities. Beds and banks shall be restored in a manner that encourages vegetation to reestablish to its pre-project condition and reduces the effects of erosion on the drainage system.

#### **Botanical Resources**

- SPBPC shall install flagging and/or fencing to protect wetland and riparian habitat within the project area to exclude construction equipment and prevent impacts to the area through avoidance to the extent feasible.
- If preconstruction surveys to map the project replacement pipeline easement determine that wetland vegetation cannot be avoided and will be disturbed or removed during construction, a qualified botanist shall conduct pre-construction species-specific surveys for special-status plant species (soft bird's beak, Mason's lilaeopsis, Suisun marsh aster, Delta tule pea, Delta mudwort, California seablite, Point Reyes bird's beak, rose-mallow, hairless popcorn-flower, and saline clover) in all areas that may provide suitable habitat during the period of identification for each species. Results of the survey shall be included in the project administrative record. If special-status plant species are found, then these species shall be avoided. In the event that it is infeasible to avoid, then SPBPC shall compensate for the loss of special-status plant species and their habitat at a 2:1 ratio (or potentially larger ratio as agreed to by the permitting agencies) within the project vicinity by creating, restoring, or enhancing special-status species habitat or by contributing in-lieu funds to an existing or new restoration project preserved in perpetuity. Compensation for both individual special-status plants and acreage of habitat lost is likely to be required. If the proposed project would result in potential impacts to listed plant species, consultation with USFWS and CDFG shall be initiated to determine whether further action is required.
- If wetland or riparian habitat will be removed during construction, a revegetation plan shall be developed and implemented.1 The plan shall require replacement of wetland

<sup>&</sup>lt;sup>1</sup> Potential impacts to wetlands considered jurisdictional by the Corps under Section 401 of the Clean Water Act are discussed in section (b) below. This section discusses impacts to wetlands that provide habitat for special-status species.

and/or riparian habitat at a ratio of at least 2:1 and implementation of a 5-year monitoring program with the following success criteria: establishing an 80 percent survival rate of restoration plantings native to local watershed; absence of invasive plant species; absence of erosion features; and a functioning and self-sustainable wetland system. If a portion of the restoration area fails to meet the specified criteria, then SPBPC will implement additional measures as approved by oversight agencies, including but not necessarily limited to re-planting, monitoring, and maintenance until the restoration goals and performance criteria are achieved. Following site surveys during the monitoring period, corrective actions will be taken, if necessary, to correct deficiencies in the establishment of the revegetated area. An analysis of the cause of site failures will be made and remedial actions taken to remedy the problem if performance criteria or final criteria are not met.

• Previously vegetated areas that would be cleared during construction activities shall be revegetated with appropriate species, as required.

#### Wildlife and Fisheries Resources

- Construction activities shall avoid aquatic habitat for special-status fish and northwestern
  pond turtle by utilizing trenchless construction techniques to cross Alhambra Creek and
  the unnamed drainage. Mitigation Measure 2.H-1 and Best Management Practices in the
  Storm Water Pollution Prevention Plan (SWPPP), including bentonite spill containment
  and cleanup measures or other techniques approved by the applicable governmental
  agencies, shall be implemented to prevent impacts to aquatic habitat.
- If construction activities occur within wetland or riparian habitat with the potential to support California clapper rail, California black rail, and/or California red-legged frog, prior to construction, surveys shall be performed by a qualified biologist for these species to determine their presence or absence within the project area. California clapper rail and California black rail surveys should be conducted between January 15 and March 31. California red-legged frog surveys should be conducted between May 1 and November 1. If the project will impact wetland or riparian habitat for any of these listed species (California clapper rail, California black rail, California red-legged frog, and/or salt marsh harvest mouse) formal consultation and preparation of a Biological Assessment and Biological Opinion (required by the federal Endangered Species Act) shall occur. Specific measures to protect these species during construction shall be determined in consultation with USFWS, CDFG, and NOAA Fisheries and may include exclusion fencing, seasonal construction windows, biological monitoring, and compensatory mitigation and restoration for habitat disturbance or loss. The proposed project will comply will all measures included in applicable USFWS/NOAA Fisheries Biological Opinions for the project.
- Construction shall be timed to the extent possible to avoid the nesting period for raptors and other special-status birds (February 1 through August 31).
- If construction is scheduled to occur during the nesting season of raptors or other special-status birds, no more than two weeks before construction preconstruction surveys shall be conducted to identify active nests in the project area. No-disturbance buffer zones shall be created around active nests during the breeding season or until a qualified biologist determines that all young have fledged.

• Construction within 1/2 mile of an active raptor nest shall not begin until the young have fledged from the nest. Buffer zone size may be adjusted in coordination with CDFG based on site-specific conditions.

Monitoring Action: SPBPC shall provide the Special-Status Species Protection Plan to the

CPUC. If preconstruction surveys reveal that the 5,500-foot

replacement pipeline segment project may potentially impact a listed species, SPBPC shall conduct a formal consulting process with the appropriate resources agencies to address the potential to create a significant impact to listed species. The CPUC's mitigation monitor

shall verify compliance.

Responsibility: CPUC

Timing: At least 30-days prior to the commencing construction activities for

the 5,500-foot replacement pipeline segment.

#### Mitigation Measure 2.D-2a

SPBPC and/or its contractor(s) shall avoid disturbance to or fill of potential jurisdictional wetlands in the project area to the extent feasible as determined by CPUC staff by using trenchless construction techniques for the crossings of Alhambra Creek and the unnamed drainage or other techniques approved by the applicable governmental agencies. The CPUC mitigation monitor shall monitor compliance with such measures during construction.

Monitoring Action: SPBPC shall provide the Special-Status Species Protection Plan to the

CPUC. If preconstruction surveys reveal that the 5,500-foot

replacement pipeline segment project may potentially impact a listed species, SPBPC shall conduct a formal consulting process with the appropriate resources agencies to address the potential to create a

significant impact to listed species.

Based on this consultation process, SPBPC shall implement measures deemed necessary by these agencies to reduce potential impacts to a less than significant level. SPBPC shall inform the CPUC of the results of the coordination and details of such measures to be implemented. The CPUC mitigation monitor shall monitor

compliance with such measures during construction.

Responsibility: CPUC

Timing: At least 30-days prior to the commencing construction activities for

the 5,500-foot replacement pipeline segment.

#### **Mitigation Measure 2.D-2b**

SPBPC and/or its contractor(s) shall implement Mitigation Measure 2.H-1 and Best Management Practices in the Storm Water Pollution Prevention Plan (SWPPP), to prevent sedimentation and erosion within jurisdictional wetlands and/or Waters of the U.S.

Monitoring Action: SPBPC shall submit all approved permits to the CPUC mitigation

monitor prior to commencing construction of the 5,500-foot replacement pipeline segment. The CPUC mitigation monitor shall

monitor compliance with these measures during construction of the

replacement section in Martinez.

Responsibility: CPUC

Timing: Prior to commencing construction activities for the 5,500-foot

replacement pipeline segment.

#### **Mitigation Measure 2.D-2c**

If it is infeasible to avoid filling and excavating potentially jurisdictional wetlands, then SPBPC shall conduct a formal wetland delineation and have it verified by the U.S. Army Corps of Engineers (Corps) and confirmed by Regional Water Quality Control Board (RWQCB) and California Department of Fish and Game (CDFG). If the Corps and/or CDFG determine that the potentially affected water-associated features are jurisdictional, then SPBPC shall obtain appropriate wetland permits and implement all conditions contained in the Section 404 Clean Water Act permit from the Corps, Section 1601 Streambed Alteration Agreement from CDFG, and/or Section 401 water quality certification from the RWQCB (i.e., compensation for loss of wetlands, dry season construction, etc.). SPBPC shall compensate for the loss of waters of U.S. at a ratio as agreed to by the permitting agencies within the project area through implementation of the wetland revegetation and monitoring plan as described in Mitigation Measure 2.D-1 above. Copies of wetland permits shall be submitted to the CPUC as evidence of compliance with these regulations.

Monitoring Action: SPBPC shall provide copies of wetland permits to the CPUC prior to

commencing construction activities. The CPUC's mitigation monitor

shall verify compliance.

Responsibility: CPUC

Timing: Prior to commencing construction activities for the 5,500-foot

replacement pipeline segment.

#### Mitigation Measure 2.D-3a

Prior to commencing construction activities, SPBPC shall contact the East Bay Regional Park District (EBRPD), the sponsor of marsh restoration activities at the Martinez Shoreline Park, to reach agreement on how to coordinate pipeline installation plans with marsh restoration goals. SPBPC shall implement a trenchless crossing of Alhambra Creek and the unnamed drainage. Additional measures to avoid conflicts, such as timing of work, agreements on revegetation or replacement of habitat, shall be included in this agreement. The agreement between SPBPC and the EBRPD shall be formalized in writing and submitted to CPUC staff for review and approval prior to construction.

Monitoring Action: The agreement between SPBPC and the EBRPD shall be formalized

in writing and submitted to the CPUC staff for review and approval by the CPUC mitigation monitor prior to commencing construction

activities that may affect marsh restoration activities.

Responsibility: CPUC

Timing: The agreement shall be provided to the CPUC at least 30 days prior to

the commencement of construction activities.

#### **Mitigation Measure 2.D-3b**

Prior to commencing construction activities, SPBPC shall apply for and obtain all necessary encroachment permits (i.e. EBRPD, BCDC) required for pipeline replacement in Martinez and comply with the provisions of these permits. Copies of these permits shall be submitted to CPUC as evidence of compliance.

Monitoring Action: SPBPC shall provide copies of all necessary encroachment permits to

the CPUC prior to commencing construction activities. The CPUC's

mitigation monitor shall verify compliance.

Responsibility: CPUC

Timing: Prior to commencing construction activities for the 5,500-foot

replacement pipeline segment.

#### **Cultural Resources**

#### **Mitigation Measure 2.E-1a**

SPBPC shall appoint an environmental monitor for this project who shall consult with a cultural resources specialist, or specialists, to monitor archaeological issues which may arise during the course of ground disturbing activities. The environmental monitor shall be appointed at least 30 days prior to the start of project-related ground disturbance and grading, site or project mobilization, site preparation or excavation activities, implementation of erosion control measures, or movement or parking of heavy equipment or other vehicles onto or over unpaved or natural areas. At that time, SPBPC shall also confirm in writing to CPUC staff that the environmental monitor consulted with an approved cultural resources specialist(s) and that the environmental monitor will be available at the start of the project and is prepared to implement the mitigation measures.

SPBPC shall provide CPUC staff with the name(s) and statement of qualifications of its designated cultural resources specialist(s) with whom the environmental monitor consulted at least 30 days prior to the start of construction. The CPUC staff shall review the qualifications and approve or disapprove of the environmental monitor and the designated cultural resource specialist(s). The statement of qualifications must be sufficient to substantiate that the specialist(s) meets the Secretary of the Interior's proposed Historic Preservation Qualification Standards as published in the Federal Register (United States Department of the Interior, 1997). The assigned cultural resource monitor shall determine the period and duration of the monitoring schedule based both on site conditions and professional judgment regarding the probability of encountering cultural resources during construction.

Monitoring Action: SPBPC shall provide staff with the name(s), statement(s) of

qualifications, and signed contract(s) of its environmental monitor and designated cultural resources specialist(s) who will be responsible for implementation of all project-related cultural resources mitigation

measures.

Responsibility: CPUC

Timing: At least 30 days prior to the commencement of construction activities.

#### **Mitigation Measure 2.E-1b**

In the event that prehistoric, historic, or paleontological resources are encountered during construction, all work shall immediately stop within 100 feet of the resource. In the event of a paleontological find, the environmental monitor shall notify a qualified paleontologist of unanticipated discoveries in order to evaluate the find. The paleontologist shall notify the CPUC monitor and the CPUC staff to determine procedures that would be followed before construction is allowed to resume at the location of the find. In the event the find is cultural in nature, the project cultural resource specialist(s) shall follow accepted professional standards in recording any find including submittal of the standard Department of Parks and Recreation (DPR) Primary Record forms (Form DPR 523) and locational information to the California Historical Resources Information Center office (Northwestern Information Center). The environmental monitor shall also consult with a project cultural resource specialist to evaluate such resources for significance per California Register of Historical Resources eligibility criteria (Public Resources Code Section 5024.1; Title 14 CCR Section 4852). If the specialist(s) determines that the find does not meet the CEQA standards of significance, construction shall proceed. In the case of both paleontologic and cultural resources, if the specialist(s) determines that further information is needed to evaluate significance, the SPBPC and the CPUC staff shall be notified and a data recovery plan shall be prepared.

The Data Recovery Plan shall delineate a plan and timetable for evaluating the find. The Plan shall also emphasize the avoidance, if possible, of significant impacts to archaeological or paleontological resources. If avoidance or preservation is not possible, the acquisition of data from the site or salvage through excavation that produces qualitative and quantitative data sets of scientific value may be considered an effective mitigation measure for damage to or destruction of the deposit (Public Resources Code Section 21083.2 (d); Society of Vertebrate Paleontology 1991). Upon approval of this Plan by the CPUC staff, the Plan shall be implemented prior to reactivation of any project activities within 100 feet of the resources' boundary.

Monitoring Action: In the event of an accidental cultural resource find, SPBPC's

contracted cultural resource specialist shall notify the CPUC mitigation monitor and the CPUC staff to determine the procedures that would be followed before construction is allowed to resume at the location of the find. If the cultural resource specialist(s) determines that the find does not meet the CEQA standards of significance, construction shall proceed. In the case of both paleontologic and cultural resources, if the specialist(s) determines that further information is needed to evaluate significance, SPBPC and CPUC staff shall be notified and a data recovery plan shall be prepared. SPBPC shall provide the data recovery plan to the CPUC for review an approval.

The CPUC mitigation monitor shall monitor compliance with the

plan.

Responsibility: CPUC

Timing: Notification of any find shall be within 24-hours. The data recovery

plan shall be provided to the CPUC within 5 business days of the

determination that a plan is needed.

#### **Mitigation Measure 2.E-1c**

Prior to the commencement of construction or ground distributing activities, all construction personnel shall receive environmental training in a manner that will inform all personnel of the possibility of encountering cultural resources.

All construction personnel involved in activities that may uncover prehistoric resources shall be trained in the identification of prehistoric resources, which could include flaked stone, projectile points, mortars, pestles, and soil containing shell and bone, or human burials. Historic resources could include stone or adobe foundations or walls, structures and remains with square nails, and refuse deposits. Construction personnel shall also be informed of the potential to uncover paleontological resources, which could include true fossils, trace fossils, and/or breas. The level of training for construction activities shall be sufficient such that the workers will know when to call their supervisors to investigate objects that may be a cultural resource. Supervisors shall receive sufficient training to determine when a cultural resources specialist should be contacted to identify any found objects. If cultural resources are encountered during construction, the construction crew shall halt work in the area and not collect or disturb the materials until the environmental monitor, appointed under Mitigation Measure 2.E-1a, has evaluated the location and determined an appropriate mode of action.

Monitoring Action: All construction personnel shall receive environmental training for the

possibility of encountering cultural resources. SPBPC shall provide the CPUC with certification of this training and sign-in sheets from

the training session.

Responsibility: CPUC

Timing: Prior to the commencement of construction activities.

#### **Mitigation Measure 2.E-4**

If discovery of human remains occurs during construction, the following provisions shall be followed:

In the event of the accidental discovery or recognition of any human remains in any location other than a dedicated cemetery, the following steps should be taken:

- (1) There shall be no further excavation or disturbance of the site or any nearby area reasonably suspected to overlie adjacent human remains until:
  - (A) The coroner of the county in which the remains are discovered must be contacted to determine that no investigation of the cause of death is required, and
  - (B) If the coroner determines the remains to be Native American:
    - The coroner shall contact the Native American Heritage Commission within 24 hours.
    - 2. The Native American Heritage Commission shall identify the person or persons it believes to be the most likely descended from the deceased Native American.
    - 3. The most likely descendent may make recommendations to the landowner or the person responsible for the excavation work, for means of treating or disposing of, with appropriate dignity, the human remains and any associated grave goods as provided in Public Resources Code Section 5097.98, or

- (2) Where the following conditions occur, SPBPC or its authorized representative shall rebury the Native American human remains and associated grave goods with appropriate dignity on the property in a location not subject to further subsurface disturbance.
  - (A) The Native American Heritage Commission is unable to identify a most likely descendent or the most likely descendent failed to make a recommendation within 24 hours after being notified by the commission.
  - (B) The descendant identified fails to make a recommendation; or
  - (C) The landowner or his authorized representative rejects the recommendation of the descendant, and the mediation by the Native American Heritage Commission fails to provide measures acceptable to the landowner.

Upon the completion of the relevant measures above, the cultural resources specialist(s) shall implement Mitigation Measure 2.E-1b.

Monitoring Action: Documentation shall be submitted to the CPUC indicating that

SPBPC's cultural resources specialist will be notified immediately if human remains are found. In turn, the cultural resource specialist will immediately notify the Contra Costa County coroner, in compliance with Section 7050.5 of the California Health and Safety Code. Upon the completion of compliance with all relevant sections of the California Health and Safety Code, the cultural resources specialist

will implement Mitigation Measure E.1b.

Responsibility: CPUC

*Timing:* Prior to all project-related ground disturbances.

#### **Geology and Soils**

#### **Mitigation Measure 2.F-1**

Prior to operation of the Pipeline, SPBPC shall perform an evaluation of the effect of tectonic creep on the Pipeline at the Hayward and Concord fault crossings. A civil or geotechnical engineer licensed by the State of California, with expertise in seismic design and structural seismic response, shall conduct this evaluation. The evaluation shall include a review of available geotechnical, engineering, and construction design and testing information to determine original Pipeline bending and compression/elongation capabilities at the fault crossings. The evaluation shall also include an inspection of the Pipeline. The evaluation shall determine the degree to which the Pipeline has been affected by tectonic creep along the Hayward and Concord fault crossings since its installation in the 1970s. This evaluation shall be submitted to the CPUC staff for review of the analysis and recommend actions. Should this evaluation determine that the Pipeline is unable to withstand a major seismic event on the Hayward or Concord fault, or to withstand the further tectonic creep expected along the two faults during the expected operating lifetime of the Pipeline, SPBPC shall undertake necessary repairs or modifications of the Pipeline as recommended by the consulting engineers, and submit documentation to the CPUC staff showing these necessary repairs or modifications, i.e., strengthening sections of the Pipeline or other design modifications to the Pipeline have been completed. In accordance with federal regulations (Title 49, Section 195), the Pipeline shall be inspected on a regular basis, and immediately following a seismic event or any other event that may effect the safety of the Pipeline. The findings of these inspections shall be reported to the State Fire Marshal, which in

California assumes responsibility for enforcement of the above regulations for the U.S. Department of Transportation.

Monitoring Action: SPBPC shall perform an evaluation of the effect of tectonic creep on

the Pipeline at the Hayward and Concord faults crossings.

Secondly, the evaluation shall include an inspection of the Pipeline to determine the degree to which it has been affected by tectonic creep along the Hayward and Concord fault crossings since its installation

in the 1970s.

This evaluation shall be submitted to the CPUC.

Responsibility: CPUC

Timing: At least 30 days prior to the commencement of pipeline operation by

SPBPC.

#### **Mitigation Measure 2.F-2**

Prior to commencing construction activities for the 5,500-foot replacement pipeline segment, SPBPC shall prepare a geotechnical analysis for the 5,500-foot replacement pipeline route in Martinez. The geotechnical analysis shall include an analysis of ground shaking effects, liquefaction potential, earthquake-induced settlement, and other seismic hazards and provide recommendations to reduce these hazards. The geotechnical and seismic evaluation shall be conducted by a California-registered geotechnical engineer and shall include appropriate evaluation of anticipated ground motion using currently accepted seismic parameters and methods. Subsurface exploration and soil testing, where appropriate, shall be conducted to assess the soil and bedrock conditions along the proposed 5,500-foot replacement pipeline segment. Where applicable, structural and seismic design parameters shall conform to the current Uniform Building Code (UBC) and the API standards. The geotechnical evaluation shall be submitted to the CPUC staff for review of the analysis and recommendations such as modifications to the proposed design to strengthen sections of the Pipeline. Based on the geotechnical analysis, recommendations of the geotechnical engineer on issues such as, seismic and corrosion concerns under two water crossings, shall be incorporated into the design and construction of the 5,500foot replacement pipeline segment. In addition to complying with all applicable local, state, and federal policies, codes, and regulations, SPBPC shall submit documentation to the CPUC staff showing these recommendations were implemented.

Monitoring Action: The results of SPBPC's geotechnical evaluation shall be submitted to

the CPUC.

Responsibility: CPUC

*Timing:* Prior to the commencement of construction activities.

#### **Hazards and Hazardous Materials**

#### **Mitigation Measure 2.G-1**

SPBPC and/or its contractor(s) shall implement construction best management practices including but not limited to the following:

- Follow manufacturer's recommendations on use, storage and disposal of chemical products used in construction;
- Avoid overtopping construction equipment fuel gas tanks;
- During routine maintenance of construction equipment, properly contain and remove grease and oils; and
- Properly dispose of discarded containers of fuels and other chemicals.

Monitoring Action: SPBPC's and/or its contractor(s) shall implement construction best

management practices. The CPUC mitigation monitor shall monitor

compliance with these measures during construction.

Responsibility: CPUC

*Timing:* Prior to the commencement of construction activities.

#### **Mitigation Measure 2.G-2**

If a product heater is included in future configurations of the Pipeline, SPBPC shall conduct a hazard assessment that shall determine the risk of explosion for the additional equipment added to the Pipeline. At the time that a hazard assessment is completed, SPBPC shall submit it to the CPUC staff, BAAQMD, and the State Fire Marshal for review and approval. SPBPC shall ensure that operation of the product heater will not cause a significant risk of explosion and demonstrate this to the CPUC staff and State Fire Marshal. SPBPC shall comply with all recommendations and conditions of approval of the CPUC staff, BAAQMD, and the State Fire Marshal for operation the product heater.

Monitoring Action: SPBPC shall submit the results of its hazard assessment for a product

heater to the CPUC for review and approval. SPBPC shall submit evidence of submittal to BAAOMD and the State Fire Marshal to the

CPUC.

Responsibility: CPUC

Timing: Prior to installation of any product heater on the Pipeline.

#### **Mitigation Measure 2.G-3**

SPBPC and/or its contractor(s) shall install remotely activated block valves (shut off valves) on the replacement pipeline segment at locations designed to provide optimum protection against spills near Alhambra Creek and the unnamed drainage near Ferry Street as approved by the applicable governmental agencies. The CPUC mitigation monitor shall inspect this pipeline segment to ensure that the block valves are installed at the approved locations prior to operation of the Pipeline.

Monitoring Action: SPBPC shall allow the CPUC mitigation monitor to inspect the

pipeline segment to ensure that the block valves are installed properly.

Responsibility: CPUC

Timing: At least 5 days prior to the commencement of pipeline operation by

SPBPC employing the 5,500-foot replacement section.

#### **Mitigation Measure 2.G-4**

SPBPC shall submit a new spill prevention and containment plan covering the entire length of the pipeline to the Department of Fish and Game and CPUC staff for review and approval prior to restoring the Pipeline operation.

Monitoring Action: SPBPC shall submit a new spill prevention and containment plan

covering the entire length of the Pipeline to the CPUC for review and

approval.

Responsibility: CPUC

*Timing:* Prior to the commencement of construction activities.

#### Mitigation Measure 2.G-5a

SPBPC shall conduct a Phase I Environmental Site Assessment along the length of the proposed 5,500-foot replacement pipeline alignment to ascertain the potential for construction activities to encounter impacted soil and/or groundwater. SPBPC shall submit the Phase I Environmental Site Assessment to CPUC staff for review and approval. If the Phase I indicates that construction of the 5,500-foot replacement pipeline segment would likely disturb impacted materials, a Phase II Environmental Site Assessment shall be conducted to quantify levels of contamination along the replacement pipeline alignment and to establish appropriate measures to protect construction workers and the general public from exposure to impacted materials. If a Phase II is conducted, SPBPC shall submit the Phase II Environmental Site Assessment to the CPUC staff for review and approval. In addition, if the Phase I or Phase II Environmental Site Assessments determine that construction activity would involve trenching or tunneling through potentially impacted areas, SPBPC shall prepare an environmental site health and safety plan to address worker safety hazards. The plan shall comply with all applicable OSHA regulations regarding worker safety. The Phase I, Phase II (if necessary) and the environmental site health and safety plan (if necessary) shall be submitted to CPUC staff for review and approval.

Monitoring Action: SPBPC shall submit the Phase I and Phase II (if necessary)

Environmental Site Assessment(s) to the CPUC for review and

approval.

Responsibility: CPUC

Timing: Prior to the commencement of construction activities.

#### **Mitigation Measure 2.G-5b**

SPBPC and/or its contractor(s) shall ensure that impacted soil generated by construction activities be contained on-site and sampled prior to disposal at an appropriate facility, or potential re-use at the project site. Impacted groundwater generated during construction dewatering shall be contained and transported off-site for disposal at an appropriate facility, or treated prior to discharge into the storm drain or sanitary sewer to levels which are acceptable to the RWQCB or Contra Costa Sanitary District, respectively. The CPUC mitigation monitor shall monitor compliance with this measure.

Monitoring Action: SPBPC shall provide the CPUC with a work plan to ensure

compliance with this measure. The CPUC mitigation monitor shall

monitor compliance with this measure.

Responsibility: CPUC

*Timing:* Prior to the commencement of construction activities.

#### **Hydrology and Water Quality**

#### **Mitigation Measure 2.H-1**

Prior to operation of the Pipeline, SPBPC shall inspect the pipeline interior using a "smart pig" device that identifies locations along the interior of the pipe-wall that have undergone deterioration resulting from corrosion. Prior to resuming Pipeline operations, SPBPC shall provide to the CPUC staff for its review and approval the results of this inspection. This information shall also be submitted to and receive approval for verification of pipeline structural integrity and chemical compatibility by the State Fire Marshal in order to return the Pipeline to Active Pipeline status.

Monitoring Action: SPBPC shall submit the results of this inspection to the CPUC prior to

the start of Pipeline operation.

Responsibility: CPUC

Timing: At least 30 days prior to the commencement of pipeline operation by

SPBPC.

#### **Mitigation Measure 2.H-2**

SPBPC shall obtain an NPDES General Construction Activity Storm Water Permit from the State Water Resources Control Board and implement measures to prevent erosion and to control stormwater pollution as specified therein. The general construction permit requires the preparation and execution of a Storm Water Pollution Prevention Plan (SWPPP). SPBPC shall prepare and receive approval for a SWPPP by the Regional Water Quality Control Board which shall identify appropriate stormwater pollution best management practices to reduce pollutants in stormwater discharges from the construction site both during and after construction. Measures and practices required by the SWPPP shall include, but are not limited to, the following:

#### **General Practices**

- An environmental training program shall be conducted to communicate appropriate
  work practices, including spill prevention and response measures. Implementation of
  work practices shall be monitored.
- All storm drains, drainage swales, and creeks located along the 5,500-foot replacement pipeline segment shall be identified. All construction personnel and subcontractors shall be made aware of the locations of drainage pathways to prevent pollutants from entering them.
- Leaks, drips, and other spills shall be cleaned up immediately.
- All storm drain inlets shall be protected using filter fabric cloth or other best management practices to prevent sediments from entering the storm drainage system during construction activities.
- Stormwater runoff shall otherwise be protected from potential pollutant sources.

#### **Erosion Prevention and Sediment Control**

- To the extent possible, the area of construction shall be restored to preconstruction conditions.
- Mulching, seeding, and/or other suitable stabilization measures to protect exposed areas shall be implemented, during and after construction.
- Drainage courses, creeks, and catch basins shall be protected with straw bales, silt fences, and/or temporary drainage swales.
- Routine inspections of erosion control measures shall be conducted especially before and immediately after rainstorms, and shall be repaired if necessary.

#### General Site Maintenance

- Specific areas of the construction site, well away from creeks or storm drain inlets, shall be designated for auto and equipment parking and routine vehicle and equipment maintenance.
- Accidental releases of drilling mud shall be cleaned up immediately.
- Spill kits shall be maintained on-site during the construction project for small spills.

SPBPC shall submit all approved permits to the CPUC prior to commencing construction of the replacement pipeline segment. The CPUC mitigation monitor shall monitor compliance with these measures during construction of the replacement segment in Martinez.

Monitoring Action: SPBPC shall submit all approved permits to the CPUC prior to

commencing construction of the 5,500-foot replacement pipeline segment. The CPUC mitigation monitor shall monitor compliance with these measures during construction of the replacement pipeline

segment.

Responsibility: CPUC

Timing: Prior to the commencement of pipeline operation by SPBPC

employing the 5,500-foot replacement section.

#### Noise

#### **Mitigation Measure 2.K-1**

During construction of the 5,500-foot replacement pipeline segment in Martinez, SPBPC shall implement the following construction noise reduction measures:

- Require construction contractors to limit construction activity to the hours of 7:00 a.m. to 7:00 p.m., Monday through Friday, or as otherwise specified by the City of Martinez.
- Conduct regular equipment maintenance on all construction equipment and install mufflers on all engine-powered equipment to control noise.
- Shield and orient compressors and other small stationary equipment such that equipment exhaust would face away from noise sensitive buildings and land uses.
- Use existing natural and manmade features (e.g., landscaping, fences) to shield construction noise whenever possible.

The CPUC's mitigation monitor shall ensure compliance with the above measures by direct inspection during construction.

Monitoring Action: The CPUC's mitigation monitor shall ensure compliance with the

measures during construction.

Responsibility: CPUC

Timing: Require construction contractors to limit noisy construction activity to

the hours of 7:00 a.m. to 7:00 p.m., Monday through Friday, or as

specified by the City of Martinez.

#### **Public Services**

#### **Mitigation Measure 2.M-1b**

Construction activities associated with the 5,500-foot replacement pipeline segment shall only occur during the weekdays and the SPBPC and/or its contractor(s) shall ensure that the Bay Trail is fully accessible during weekends, as well as any holidays observed by the City of Martinez. SPBPC shall prepare a work plan to implement this and other construction-related measures and shall provide the work plan to CPUC staff for approval prior to the start of construction. Compliance with this measure shall be monitored by the CPUC mitigation monitor.

Monitoring Action: SPBPC shall prepare a work plan to implement this and other

construction-related measures and shall provide the work plan to CPUC staff for approval prior to the start of construction. The CPUC's mitigation monitor shall ensure compliance with the

measures during construction.

Responsibility: CPUC

Timing: The work plan shall be submitted to the CPUC at least 30 days prior

to the start of construction. The CPUC's mitigation monitor shall ensure compliance with the plan during construction of the 5,500-foot

replacement pipeline segment.

#### **Mitigation Measure 2.M-1c**

SPBPC shall provide signage that alerts bicyclists to walk their bicycles through the construction area. SPBPC shall also provide notices to local residents (properties within 1 mile of the Martinez Regional Shoreline Park). The notices and signage shall include the following details:

- Expected dates of Bay Trail and/or Martinez Regional Shoreline Park disruption.
- Description and map of temporary relocation of park facilities.
- Name and phone numbers of persons to contact at SPBPC, EBRPD, ABAG Bay Trail, and the City of Martinez.

The notices shall be sent to residents and signage posted at least 14 days in advance of any planned construction activities associated with the 5,500-foot replacement pipeline segment. The CPUC mitigation monitor shall verify the posting of signage and notification prior to construction.

Monitoring Action: SPBPC shall provide signage that alerts bicyclists to walk their

bicycles through the construction area. SPBPC shall submit a certificate of service and list of all persons (within 1 mile) that received the notice. The CPUC mitigation monitor shall verify the

posting of signage and notification prior to construction.

Responsibility: CPUC

Timing: The notices shall be sent to residents and signage posted at least 14

days in advance of any planned construction activities associated with

the 5,500-foot replacement pipeline segment.

#### **Mitigation Measure 2.M-1d**

SPBPC and/or its contractor(s) shall ensure that emergency fencing is erected and flagpersons are present when construction work occurs within roadways or when heavy construction equipment is in operation. Compliance with this measure shall be monitored by the CPUC mitigation monitor.

Monitoring Action: SPBPC and/or its contractor(s) shall ensure that emergency fencing is

erected and flagpersons are present when construction work occurs within roadways or when heavy construction equipment is in

operation. Compliance with this measure shall be monitored by the

CPUC mitigation monitor.

Responsibility: CPUC

*Timing:* Prior to the start of such construction of the proposed 5,500-foot

replacement pipeline segment.

#### **Mitigation Measure 2.M-1e**

For all pipeline maintenance activities that could disrupt use or enjoyment of the San Francisco Bay Trail, SPBPC shall coordinate such maintenance efforts with the Association of Bay Area Governments (ABAG), the EBRPD, the City of Martinez, and the City of Pinole. SPBPC shall ensure that access to the Bay Trail remains open to the maximum extent possible, and that if necessary, a clearly marked, comparable alternative route is provided on a temporary basis. SPBPC shall inform the CPUC staff of such coordination prior to starting such maintenance actions which could disrupt the San Francisco Bay Trail.

Monitoring Action: SPBPC shall inform CPUC staff of coordination with the Association

of Bay Area Governments (ABAG), the EBRPD, the City of Martinez, and the City of Pinole prior to starting such maintenance

actions which could disrupt the San Francisco Bay Trail.

Compliance with this measure shall be monitored by the CPUC

mitigation monitor during construction.

Responsibility: CPUC

Timing: SPBPC shall inform the CPUC staff of such coordination prior to

starting such maintenance actions which could disrupt the San

Francisco Bay Trail.

#### **Transportation / Traffic**

#### **Mitigation Measure 2.0-1a**

Prior to commencing construction activities, SPBPC shall obtain and comply with local and state road encroachment permits, and railroad encroachment permits. SPBPC shall submit all local and state road encroachment permits obtained for the replacement pipeline segment to CPUC. The CPUC mitigation monitor shall monitor compliance with these permits during construction activities.

Monitoring Action: SPBPC shall submit all local and state road encroachment permits

obtained for the 5,500-foot replacement pipeline segment in Martinez

to the CPUC mitigation monitor for review.

The CPUC's mitigation monitor shall monitor compliance with these

permits during construction activities.

Responsibility: CPUC

Timing: The permits should be provided to the CPUC at least 30 days prior to

the commencement of construction activities.

#### **Mitigation Measure 2.0-1b**

Prior to commencing construction activities, the construction contractor shall prepare a traffic control plan in accordance with professional engineering standards. The traffic control plan shall include the following requirements:

- Identify all roadway locations where special construction techniques (e.g., directional drilling or night construction) would be used to minimize impacts to traffic flow.
- Develop circulation and detour plans to minimize impacts to local street circulation. This
  may include the use of signing and flagging to guide vehicles through and/or around the
  construction zone.
- Schedule truck trips outside of peak morning and evening commute hours.
- Limit lane closures during peak hours to the extent possible.
- Use haul routes minimizing truck traffic on local roadways to the extent possible.
- Include detours for bicycles and pedestrians in all areas potentially affected by project construction.
- Include provisions for temporary alternative dedicated parking spaces when construction activities would prevent access to existing on- and off-site parking.
- Cover open trenches subject to vehicular or pedestrian traffic with metal plates capable of accommodating traffic at the end of each work day.

- Install traffic control devices as specified in the California Department of Transportation Manual of Traffic Controls for Construction and Maintenance Work Zones.
- Install safety fencing where needed, to protect pedestrians from construction areas.
- At a minimum, maintain the UPRR safety and engineering guidelines when installing pipeline within the railroad right-of-way. Train construction crews and project personnel on UPRR safety guidelines prior to commencing work in the railroad right-of-way.
- Prohibit construction vehicles and equipment from crossing the tracks except at established public crossings or as specified by UPRR.
- Develop and implement access plans for highly sensitive land uses such as police and fire stations, transit stations, hospitals and schools. Develop in advance (at least 2 weeks prior to start of construction) the access plans in consultation with the facility administrator. To minimize disruption of emergency vehicle access, the access plans shall inform the facility administrator of the timing, location, and duration of construction activities and the locations of detours and lane closures.
- Store construction materials only in designated areas.
- Coordinate with local transit agencies for temporary relocation of routes or bus stops in works zones, as necessary.
- Restore all roads disturbed during construction to their preconstruction condition.

The traffic control plan shall be submitted to CPUC staff, the EBRPD, and the City of Martinez Public Works Department for review and approval. Copies of the approved plan shall be submitted to CPUC.

Monitoring Action: The CPUC's mitigation monitor shall monitor compliance with the

traffic control plan. SPBPC shall submit the traffic control plan to CPUC staff prior to commencing any construction activities associated with the 5,500-foot replacement pipeline segment.

Responsibility: CPUC

Timing: The traffic control plan shall be submitted to applicable jurisdictions

for review and approval at least 30 days prior to the commencement

of construction activities.

#### **Utilities and Service Systems**

#### **Mitigation Measure 2.P-1a**

SPBPC shall ensure that Underground Service Alert (USA) is notified at least 14 days prior to initiation of construction of the 5,500-foot replacement pipeline segment. Underground Service

Alert verifies the location of all existing underground utilities and alerts the other utilities to mark their facilities in the area of anticipated construction activities. Compliance with this measure shall be verified by the CPUC mitigation monitor.

Monitoring Action: SPBPC shall submit a written copy of its notification to USA of the

proposed construction activities associated with the 5,500-foot

replacement pipeline segment. Compliance with this measure shall be

verified by the CPUC mitigation monitor.

**CPUC** Responsibility:

Timing: SPBPC shall notify USA at least 14 days before initiating

construction of the proposed 5,500 replacement pipeline segment and shall provide a written copy of this notification to the CPUC within 3

days of notification to USA.

#### **Mitigation Measure 2.P-1b**

Where the replacement pipeline segment crosses or is adjacent to live, overhead electric lines, SPBPC shall install signs warning construction workers of the presence of the line(s). Compliance with this measure shall be verified by the CPUC mitigation monitor.

SPBPC shall install signs warning construction workers of the Monitoring Action:

presence of overhead electric lines.

Compliance with this measure shall be verified by the CPUC

mitigation monitor.

Responsibility: **CPUC** 

SPBPC shall ensure that the signs are installed at least 48 hours before Timing:

initiating construction of the proposed 5,500-foot replacement

pipeline segment.

#### **DOCUMENTS AVAILABLE FOR REVIEW**

The Commission's Final Mitigated Negative Declaration for this project is available for review at the following locations:

Richmond Public Library	Contra Costa County Library
Main Branch	Martinez Branch
325 Civic Center Plaza	740 Court Street
Richmond, CA 94801	Martinez, CA 94553
(510) 620-6561	(925) 646-2898
Contra Costa County Library	Contra Costa County Library
Pinole Branch	Pittsburg Branch
2935 Pinole Valley Road	80 Power Avenue
Pinole, CA 94564	Pittsburg, CA 94565
(510) 758-2741	(925) 427-8390

Contra Costa County Library	Contra Costa County Library
Bay Point Branch @ Riverview Middle School	San Pablo Branch
205 Pacific Avenue	2300 El Portal Drive, Suite D
Pittsburg, CA 94565	San Pablo, CA 94806
(925) 458-9597	(510) 374-3998
Hercules City Clerk	Contra Costa County Library
111 Civic Center Drive	Antioch Branch
Hercules, CA 94547	501 W. 18th Street
(510) 799-8215	Antioch, CA 94509
	(925) 757-9224
Contra Costa County Library	
Rodeo Branch	
220 Pacific Avenue	
Rodeo, CA 94572	
(510) 799-2606	

The full text of this document will also be made directly available on the Internet at the following address: <a href="http://www.pgedivest.com">http://www.pgedivest.com</a>; or by accessing the CPUC's website at the following address: <a href="http://www.cpuc.ca.gov/static/industry/environment/current+projects/\_index.htm">http://www.cpuc.ca.gov/static/industry/environment/current+projects/\_index.htm</a>.

### TABLE OF CONTENTS

PACIFIC GAS AND ELECTRIC COMPANY'S RICHMOND-TO-PITTSBURG PIPELINE DIVESTITURE (APPLICATION NOS. 00-05-035 AND 00-12-008) – FINAL MITIGATED NEGATIVE DECLARATION

1.	DES	CRIPTION OF THE PROPOSED PROJECT	1-1
	1.1	Introduction	1-1
	1.2	Project Location	1-4
	1.3	Background	1-4
	1.4	Project Setting	
	1.5	Project Components	
	1.6	Project Construction	1-22
	1.7	Required Permits and Approvals	
2.	ENV	ENVIRONMENTAL CHECKLIST & EXPANDED EXPLANATION	
	A.	Aesthetics	2.A-1
	B.	Agricultural Resources	
	C.	Air Quality	2.C-1
	D.	Biological Resources	
	E.	Cultural Resources	2.E-1
	F.	Geology and Soils	
	G.	Hazards and Hazardous Materials	2.G-1
	H.	Hydrology and Water Quality	2.H-1
	I.	Land Use and Planning	2.I-1
	J.	Mineral Resources	2.J-1
	K.	Noise	2.K-1
	L.	Population and Housing	2.L-1
	M.	Public Services	2. <b>M</b> -1
	N.	Recreation	2.N-1
	O.	Transportation	
	P.	Utilities and Services	
	Q.	Mandatory Findings of Significance	
3.	ENV	TRONMENTAL DETERMINATION	3-1
4.	REP	ORT AUTHORS, PUBLIC AGENCY OUTREACH MEETINGS, AND	
-		ISULTATIONS	4-1
	4.1	Report Authors	
	4.2	Public Agency Outreach Meetings and Consultations	
5.	COMN	MENTS AND RESPONSES	5-1
	5.1	Introduction	5-1

PACIFIC GAS AND ELECTRIC COMPANY'S RICHMOND-TO-PITTSBURG PIPELINE DIVESTITURE – FINAL MITIGATED NEGATIVE DECLARATION

5.2	List of Comment Letters Received	
5.3	Responses to Comments	5-2
APPEND:	ICES	
AFFEND.	ICES	
Appendix A	Special Status Species Reported or Potentially Occurring in the Project Area	
Appendix B	Certificate of Service and Distribution List for the Draft MND	
Appendix C	Mitigation Monitoring and Reporting Program	
Appendix D	Supplemental Correspondence Received Related to the Draft MND	
Appendix E	Confirmation Correspondence Received on the Draft MND	
LIST OF	TABLES	
Table 2.G-1	Cortese List Search Results for Areas Along the Pipeline	
Table 2.K-1	State of California Land Use Noise Compatibility Matrix	2.K-4
Table 2.K-2	Land Use Compatibility Matrix for Community Noise Environments in	
	the City of Hercules	
Table 2.L-1	Projected Population Growth in the Pipeline Areas	
Table 2.M-1		
	Project Vicinity Schools	
	Public Parks and Recreational Facilities along the Pipeline	
	Public Parks and Recreational Facilities in the Vicinity of the Pipeline	
Table 2.O-1	Daily Traffic Volumes on Roadways in the Vicinity of the 5,500-Foot Replacer	
	Pipeline Segement	
Table 2.Q-1	Cumulative Projects Within 1 Mile of the 5,500-Foot Replacement Pipeline Seg	
Table 2.Q-2	Regional Cumulative Pipeline Projects	
Table 5-1	List of Commenters	
Table 5-2	Flashpoints for Various Petroleum Products	
Table 5-3	Hercules Pump Station and Pipeline Operations Log Entries	5-59
LIST OF	FIGURES	
-	Project Location	
Figure 1-2	Hercules Pump Station Site and Vicinity	
Figure 1-3	5,500-Foot Replacement Pipeline Segment	
Figure 1-4	Proposed 5,500' Replace Pipeline (Drawing Z-0366 Sheet 1)	
Figure 1-5	Proposed 5,500' Replace Pipeline (Drawing Z-0366 Sheet 2)	
Figure 1-6	Proposed 5,500' Replace Pipeline (Drawing Z-0366 Sheet 3)	
Figure 1-7	Proposed 5,500' Replace Pipeline (Drawing Z-0366 Sheet 4)	
Figure 1-8	Existing Hercules Pump Station Detail	
Figure 1-9	Transfer of Ownership Summary	
Figure 2.F-1	Alquist-Priolo Faul Rupture Zones	
Figure 2.M-1	Bay Trail Alignment	2.M-8

# **SECTION 1**

## DESCRIPTION OF THE PROPOSED PROJECT

#### **SECTION 1**

#### DESCRIPTION OF THE PROPOSED PROJECT

#### 1.1 INTRODUCTION

Pacific Gas and Electric Company (PG&E)'s Application (No. A.00-05-035) seeks authority, pursuant to Section 851 of the Public Utilities Code¹ from the California Public Utilities Commission (CPUC), to sell its heated² Richmond-to-Pittsburg Fuel Oil Pipeline (the "Pipeline") to a new owner, the San Pablo Bay Pipeline Company (SPBPC), currently a subsidiary of ConocoPhillips Company. In a separate application (A.00-12-008) (also analyzed as part of this project), SPBPC seeks authority from the CPUC under Sections 216 and 228³ of the Public Utilities Code to own and operate the Pipeline as a common carrier pipeline corporation and to amend the Certificate of Public Convenience and Necessity (CPCN) to restrict the products that could be transported in the Pipeline to crude oil⁴, black oils, and refined petroleum products (PG&E et al, 2004a).

The proposed sale would transfer ownership of PG&E's Hercules Pump Station (the "Pump Station") and its associated 44.2 acres of property, located in the city of Hercules, and the Pipeline from its point of origin in Castro Street (adjacent to the General Chemical facility) in the city of Richmond to the Mirant Pittsburg Power Plant in the city of Pittsburg. The Pipeline and Pump Station, collectively referred to herein as the "Assets," would be sold in their current "as-is, where-is, with all faults" condition to SPBPC. Subsequent to the Commission's decision authorizing the sale of the Assets, but prior to the actual sale by PG&E, ConocoPhillips has indicated that it intends to sell its sole ownership interest in SPBPC to the Santa Clara Valley Housing Group (SCVHG). SPBPC has indicated that upon completion of the sale by PG&E, it would then abandon<sup>5</sup> the Pump Station and remove it from public utility service. SCVHG would then sell SPBPC to Shell and would retain the Pump Station and likely remediate the land on which the

<sup>&</sup>lt;sup>1</sup> Section 851 of the Public Utilities Code requires public utilities to obtain Commission approval before selling utility property that is necessary and useful in serving the public.

<sup>&</sup>lt;sup>2</sup> A heated pipeline is an insulated pipeline with an inline heating system to heat the product in order to speed the flow of product through the pipeline.

<sup>&</sup>lt;sup>3</sup> Public Utilities Code Sections 216 and 228 define pipeline corporations as public utilities.

<sup>&</sup>lt;sup>4</sup> Crude oil refers to the naturally-occurring petroleum mixtures that are pumped from wells. Crude oil is the basic petroleum feedstock that is processed at a refinery and contains many different hydrocarbon molecules which represent many potential products such as propane, butane, gasoline, jet fuel, diesel oil, fuel oil, wax, and asphalt. Because crude oil is a natural product, there is a wide variation in the characteristics of a crude depending mostly on the wells from which it is obtained. To contrast crude oil with fuel oil, the product historically transported by the Pipeline, fuel oil is a residual oil derived from crude oil after various other oils have been removed.

<sup>&</sup>lt;sup>5</sup> Abandonment of the Pump Station would not involve any physical changes to the Pump Station property; rather abandonment simply means that SPBPC would no longer operate the Pump Station now, which would be removed from public utility service.

Pump Station is located in order to reuse it for residential and/or commercial uses. Any action proposed for the Pump Station property by SCVHG would be subject to a separate environmental review by the City of Hercules. Ultimately, the Pipeline would be owned and operated by SPBPC, which would, per A.00-12-008, be operated as a subsidiary of Shell.

This Mitigated Negative Declaration (MND) analyzes the potential impacts to the environment that would result from PG&E's sale of the Assets. Specifically, the focus of this analysis is on the potential environmental impacts associated with SPBPC's future operation and maintenance of the Pipeline and the reconstruction of a 5,500-foot replacement pipeline segment to replace an isolated 4,000-foot pipeline section in Martinez, California. As of the publication date of this document, no application or plans have been submitted to the City of Hercules for development of the Pump Station property, which is currently zoned for industrial land uses. The specific future use of each portion of the property is unclear at this time as it could be used for industrial purposes as currently zoned, or it could be used for residential or commercial purposes, or a combination of both, if the zoning and General Plan designations are amended. In addition, it would be speculative to determine the density and configuration of any future development on the property and therefore, it would be speculative to analyze the environmental impacts that could result from the unknown potential future development of the Pump Station property. As such, this analysis does not analyze the potential impacts associated with development of the Pump Station property. When SCVHG submits an application to the City of Hercules to develop the Pump Station property, that future development would be subject to environmental review, pursuant to CEQA.<sup>6</sup> In addition, the California Department of Toxic Substances Control (DTSC) would have regulatory oversight over the environmental remediation of the Pump Station property that would be a necessary predicate for use of the land.

Although some oil was moved through parts of the Pipeline as recently as 19981991, PG&E ceased using the Assets for moving fuel oil to its Pittsburg Power Plant (currently the Mirant Pittsburg Power Plant) in 1982. However, these Assets are still considered to be operational because PG&E has maintained all required permits and approvals and conducted all maintenance and inspections that are required for an operating system. Nevertheless, the State Fire Marshal classifies the Pipeline as "inactive" based on the history of use of the Pipeline in the 1990s and would require SPBPC, as the new owner, to submit a request to change the status of the Pipeline segments from "inactive" to "active" in order to use the Pipeline to transport petroleum products.

Because the CPUC must decide whether or not to approve the PG&E and SPBPC applications and because the applications may cause either direct or reasonably foreseeable indirect effects on the environment, the California Environmental Quality Act (CEQA) requires the Commission to consider the potential environmental impacts that could occur as the result of its decisions and to consider mitigation for any identified significant environmental impacts.

<sup>&</sup>lt;sup>6</sup> The City of Hercules has indicated that it would prepare an Environmental Impact Report (EIR) for that proposed future development.

For purposes of this CEQA analysis, the appropriate baseline (or environmental setting) is PG&E's historical use of the Pipeline for the transport of fuel oil<sup>7</sup> and cutter stock. Using this baseline, this Draft MND examines the change in environmental conditions from using the Pipeline for transport of fuel oil and cutter stock (per PG&E's historical use of the Pipeline) to the proposed more expansive use of the Pipeline for the transport of crude oil, black oils, and refined petroleum products (PG&E et al, 2004a). SPBPC could not use the Pipeline to transport products other than crude oil, black oils and refined petroleum products without seeking further approval and environmental review, if necessary, from the Commission and/or any other relevant agencies.

This document analyzes the potential environmental impacts that could occur as a result of approval of the PG&E and SPBPC applications, compared to the above baseline.

This Draft MND examines PG&E's Proponent's Environmental Assessment and the environmental information supplied by PG&E and SPBPC in their applications and their other filings, as well as information gained from interviews with agency personnel and from other available documents. SPBPC did not file a separate PEA for its application, but noted in its January 26, 2001 reply to protests that the environmental review of its application is being performed as part of PG&E's companion application, A.00-05-035. Furthermore, as noted in the first amendment to A.00-05-035 and A.00-12-008, the CPUC combined the two applications into one consolidated project.

This Draft MND analyzes potential environmental impacts that could result from [1] the transfer of ownership of the Assets, [2] future operation of the Pipeline for the transport of crude oil, black oils, and refined petroleum products, and [3] construction of a 5,500-foot replacement pipeline segment in the city of Martinez to replace a 4,000-foot segment that was removed in 1998 to allow construction of the Martinez Intermodal Rail Station. PG&E has secured the necessary permanent easements for the 5,500-foot replacement pipeline segment in Martinez, but SPBPC would be responsible for constructing the planned 5,500-foot replacement section and for obtaining the requisite permits and approvals, including obtaining any necessary temporary construction easements. Neither PG&E nor SPBPC has submitted detailed plans for the construction of the 5,500-foot segment; however, the construction activities associated with that replacement segment are reasonably foreseeable activities that would occur as a result of the CPUC's approval of these two applications, and therefore it is analyzed in this Draft MND.

If the CPUC approves SPBPC's, application for authority to own and operate the Pipeline, SPBPC would be responsible for implementation of any mitigation measures governing both construction of the 5,500-foot replacement segment in Martinez and future operation of the Pipeline. Though other state and local agencies<sup>8</sup> would have permit and approval authority over the construction of the 5,500-foot replacement pipeline segment, the CPUC would continue to act as the lead agency for monitoring compliance with all mitigation measures required by this Draft

<sup>&</sup>lt;sup>7</sup> Fuel oil is a residual oil derived from crude oil after various other oils have been removed. PG&E typically used low sulfur fuel oil in its historical operations of the Pipeline.

<sup>&</sup>lt;sup>8</sup> Including the East Bay Regional Park District, the City of Martinez during construction, and the State Fire Marshal when the entire pipeline is ready to be placed in service.

MND. All approvals and permits obtained by SPBPC would be submitted to the CPUC for mitigation compliance prior to commencing the activity for which the permits and approvals were obtained.

# 1.2 PROJECT LOCATION

The approximately 35-mile<sup>9</sup> pipeline<sup>10</sup> is located in Contra Costa County, California, and primarily follows the San Francisco Bay shoreline between the city of Richmond and the city of Pittsburg (see Figure 1-1). The Pipeline originates west of Castro Street immediately adjacent to the General Chemical facility in Richmond. It travels northeast from the facility for approximately 2.5 miles, along Castro Street to approximately the Richmond Parkway, then crosses Castro Street and enters the Union Pacific Railroad (UPRR) corridor. The Pipeline follows the UPRR corridor north and east, crossing Wildcat Creek, San Pablo Creek and Rheem Creek. Before exiting the Richmond city limits, the Pipeline leaves the UPRR corridor and parallels Cypress Avenue for about 1 mile, just west of Pinole. It re-enters the UPRR corridor just east of Wilson Point and continues east for approximately 4.5 miles through Pinole and into the city of Hercules. Approximately 1.5 miles east of the Hercules/Pinole city limits, the Pipeline exits the UPRR corridor once again, traveling southeast directly to the Hercules Pump Station. The Pipeline leaves the northeast corner of the Pump Station (see Figure 1-2) and follows San Pablo Avenue through Rodeo, near the ConocoPhillips refinery, to Crockett. At Crockett, the pipeline continues through city streets for approximately 3.5 miles, passing under Interstate 80 (I-80) at the Carquinez Bridge before re-entering the UPRR corridor just east of Crockett. The Pipeline then continues east along the UPRR corridor for approximately 10.5 miles through the city of Martinez, passing by the Shell Martinez refinery, under Interstate 680 at the Benicia Bridge, and across Pacheco Slough. From there, the Pipeline extends just north of the limits of the city of Pittsburg into Contra Costa County, where it terminates just west of the Mirant Pittsburg Power Plant.

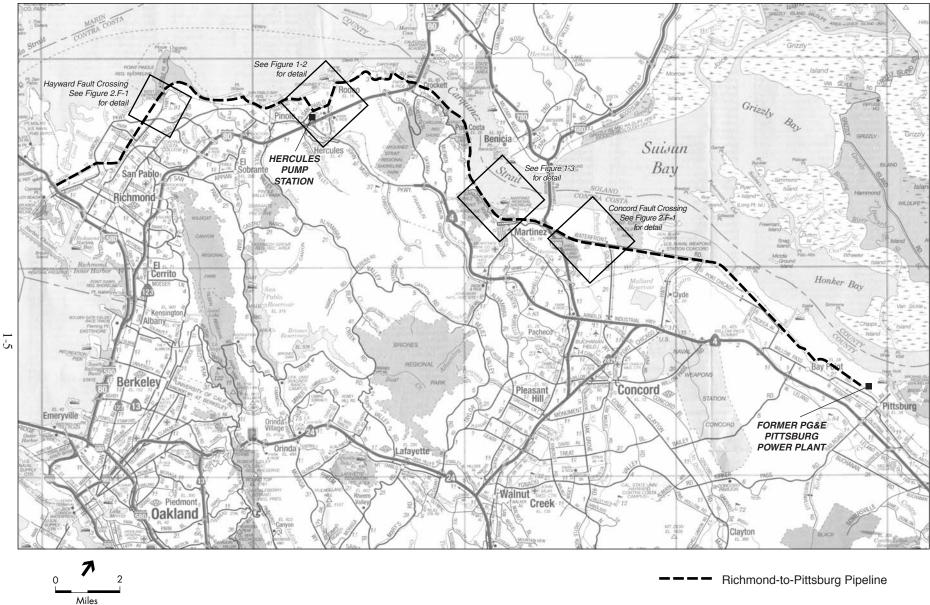
The Pump Station is located at 4200 San Pablo Avenue in the city of Hercules. The Pump Station is located on the north side of I-80 in the vicinity of the ConocoPhillips refinery (see **Figure 1-2**).

# 1.3 PROJECT BACKGROUND

The CPUC authorized construction of the Pipeline pursuant to a CPCN issued on May 20, 1975. The CPCN authorized PG&E to construct the Pipeline assets for the purpose of transporting "oil, petroleum, or products thereof" to its former Pittsburg and Contra Costa Power Plants. PG&E constructed the Pipeline and Pump Station in 1975 as part of a 42-mile long pipeline extending from the Chevron Refinery in the city of Richmond to the Pittsburg and Contra Costa Power Plants. From 1976 to 1982, PG&E used the Pipeline to transport low sulfur fuel oil from the

<sup>&</sup>lt;sup>9</sup> As originally constructed, the PG&E pipeline was 42-miles long. However, in 1999, as part of the sale of its Pittsburg and Contra Costa power plants, PG&E sold the approximately 8-mile pipeline segment between the Pittsburg and Contra Costa power plants to Mirant.

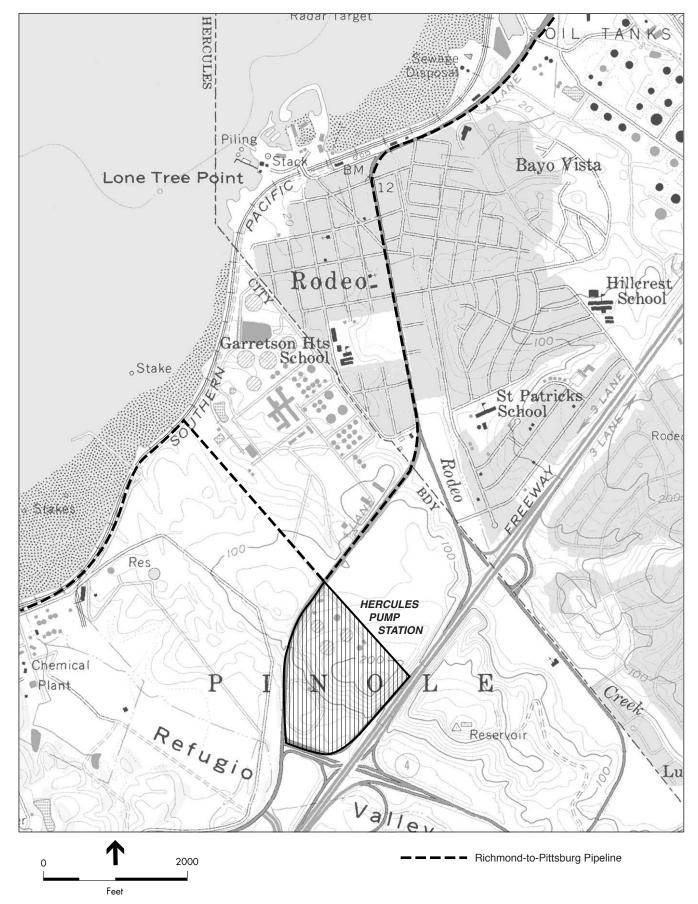
<sup>10</sup> The Pipeline is mostly located below ground and consists of two segments: [1] a 10-mile 12-inch in diameter segment between Richmond and the Hercules Pump Station and [2] an approximately 25-mile 16-inch in diameter segment between the Hercules Pump Station and the Mirant Pittsburg Power Plant.



SOURCE: Environmental Science Associates

PG&E Richmond-to-Pittsburg Pipeline Divestiture (A.00-05-035 and A.00-12-008) / 204015

**Figure 1-1** Project Location



– PG&E Richmond-to-Pittsburg Pipeline Divestiture (A.00-05-035 and A.00-12-008) / 204015 ■

Figure 1-2

refinery to the power plants which was used to generate electricity. Beginning in 1982, PG&E reduced its use of fuel oil due to increased expenses and regulatory requirements and thus ceased its permanent use of the Assets. Since 1982, PG&E has maintained the Pipeline to provide standby capability in case of natural gas supply interruptions or similar circumstances. Since its regular operations ceased, oil has moved through the pipeline as necessary to maintain the integrity of the pipeline; however, the last major movement of oil through the pipeline was in 1991.

In 1998, at the request of UPRR, PG&E isolated an approximately 4,000-foot long section of the Pipeline in the city of Martinez to allow for installation of two additional railroad tracks and relocation of the Martinez Intermodal Rail Station. The isolated section of the Pipeline was capped and filled with a sand/cement slurry mix. This isolated section remains capped and filled beneath the new railroad tracks and Martinez Intermodal Rail Station. The remaining ends of the Pipeline were capped and were then extended to the north beyond the location of the new railroad tracks for future reconnection.

In 1999, PG&E sold its Pittsburg and Contra Costa Power Plants, including the 7-mile portion of pipeline between these two plants and associated pumping stations located at the plant sites to Mirant. Since the sale of these power plants, PG&E has not used the remaining 35 miles of the Pipeline and the Pump Station in its daily operations.

PG&E initially proposed selling the Assets as a result of Assembly Bill (AB) 1890, which required PG&E to establish the market value of its non-nuclear generation-related assets by December 31, 2001. In addition, CPUC Decision No. 00-03-019, ordered PG&E to file a Section 851 application by May 15, 2000, to establish the market value of its remaining non-nuclear generation-related assets.

In an earlier iteration of the project, PG&E submitted an application (A.00-05-035) to the CPUC seeking authority under Section 851 to sell its pipeline assets to SPBPC, then a subsidiary of Tosco Corporation. SPBPC submitted a separate Application (A.00-12-008) seeking authority under Section 216 and 228 to own and operate the Pipeline and Pump Station. The CPUC began an environmental review of both applications. On October 30, 2001, the CPUC published a Draft Mitigated Negative Declaration (SCH# 2001102139) (DMND) for the applications. On April 23, 2002, the CPUC published a Final Mitigated Negative Declaration (FMND) responding to comments received during the 30-day comment period on the DMND. During the summer and fall of 2002, motions filed by PG&E, SPBPC, and SCVHG regarding the applicability of Section 377 of the Public Utilities Code to allow or preclude the sale of the Assets, as well as additional environmental concerns, resulted in a project delay. The CPUC never formally adopted the FMND for the applications and never acted on the applications.

Since 2002 outstanding questions regarding the applicability of Section 377 to the proposed sale of the Assets have been resolved. While the repeal of relevant parts of AB 1890 eliminated the requirement that PG&E value and sell its non-nuclear generation assets, in PG&E's application, it

<sup>&</sup>lt;sup>11</sup> See CPUC decision, D.03-07-031, D.03-06-028 and D.03-06-029.

contends that proposed sale is justified because PG&E no longer owns the generation facility that the Pipeline was intended to serve and because the Bay Area Air Quality Management District does not allow the burning of fuel oil for electric generation except in an emergency and, even in the case of such a declared emergency, the supply of fuel oil would be transported by barge rather than pipeline. In this context, PG&E asserts that the Assets are no longer necessary or useful directly or indirectly for electric generation purposes in the performance of its duties to the public. Whether or not these Assets are necessary and/or useful in serving the public will ultimately be decided by the CPUC as part of its review of this project. On May 6, 2004, PG&E, SCVHG, and SPBPC filed an amendment to the proposed project that describes a revised asset transfer process (described below in Section 1.5, *Project Components*).

# 1.4 PROJECT SETTING

#### RICHMOND-TO-HERCULES PIPELINE SEGMENT

#### **EXISTING CONDITIONS**

The Richmond-to-Hercules section of the Pipeline is an insulated, 12-inch diameter fuel oil pipeline, approximately 10 miles in length that extends from its point of origin in Castro Street on the property of the Chevron Refinery immediately adjacent to General Chemical's Richmond facility to the Pump Station. According to PG&E, its records indicate that there are no known locations along the Richmond-to-Hercules pipeline segment that require repair.

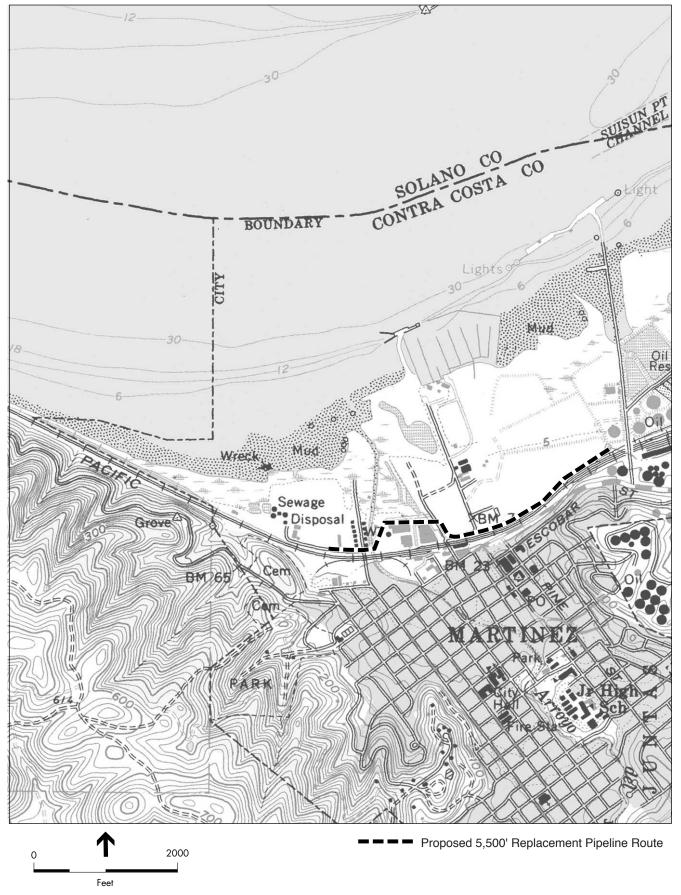
#### SURROUNDING LAND USES

Land use in the vicinity of the Richmond-to-Hercules Pipeline Segment is primarily industrial, including research and development business parks. The pipeline segment terminates at the Pump Station. Also, along this pipeline segment, the Pipeline is located within 1/4 mile of four schools (John Verde Elementary in Richmond and Montalvin Manor Elementary, Seaview Elementary, and Lake Elementary in San Pablo).

# HERCULES-TO-PITTSBURG PIPELINE SEGMENT

#### **EXISTING CONDITIONS**

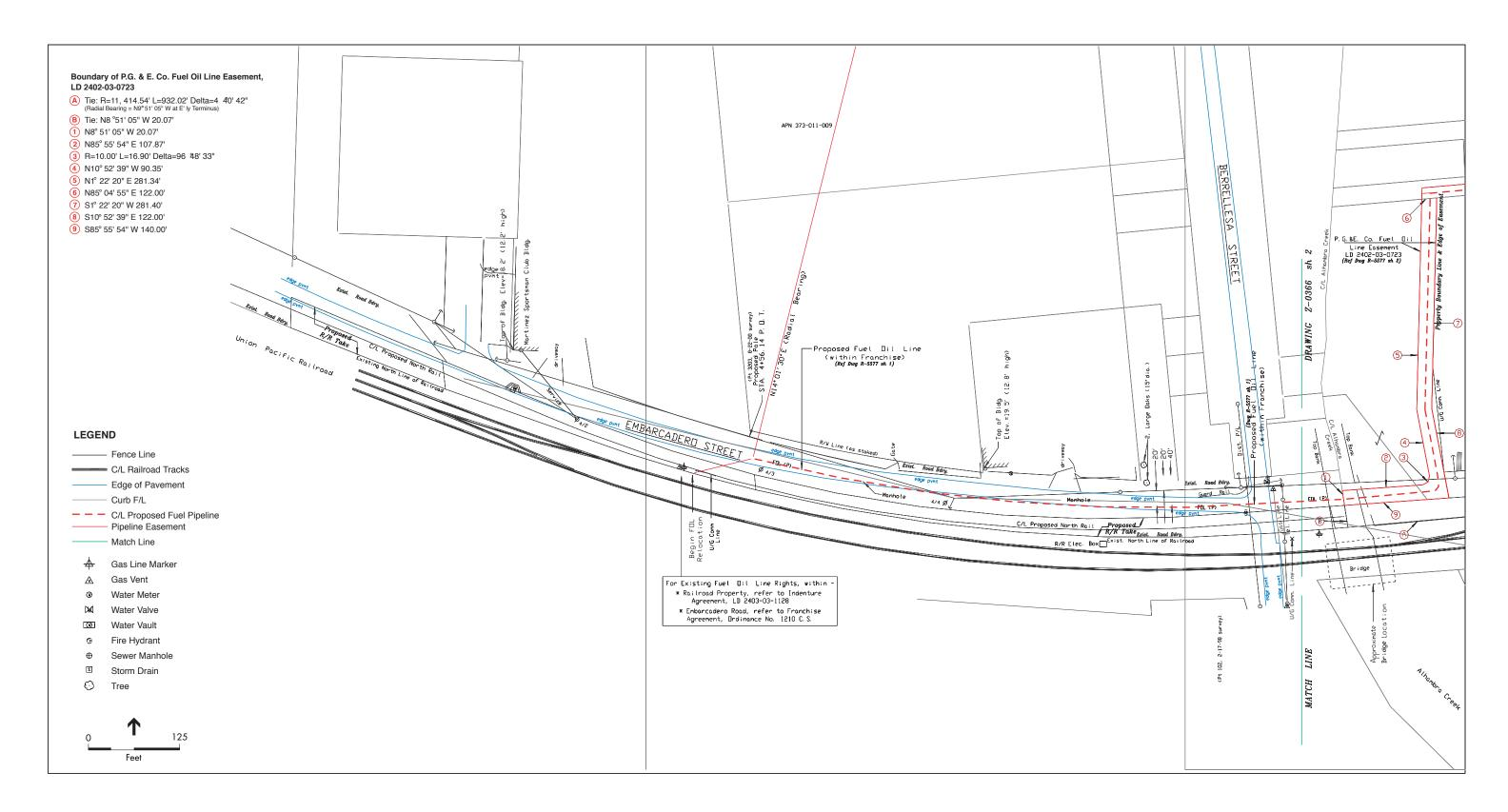
The Hercules-to-Pittsburg section of the Pipeline is an insulated, 16-inch diameter fuel oil pipeline, approximately 25 miles in length, extending from the Hercules Pump Station to the Mirant Pittsburg Power Plant. If the CPUC approves the joint applications, SPBPC would be unable to use and operate this section of the pipeline because a 4,000-foot portion of the pipeline was isolated and removed from service in 1998 to accommodate the construction of the Martinez Intermodal Rail Station (see **Figures 1-3 through 1-7**). PG&E currently has 20-foot wide permanent easements from the city of Martinez and the East Bay Regional Park District to allow for construction of a 5,500-foot replacement segment of the pipeline. According to PG&E, there are no known other locations along the Hercules-to-Pittsburg pipeline segment that require repair.



PG&E Richmond-to-Pittsburg Pipeline Divestiture (A.00-05-035 and A.00-12-008) / 204015 ■ Figure 1-3

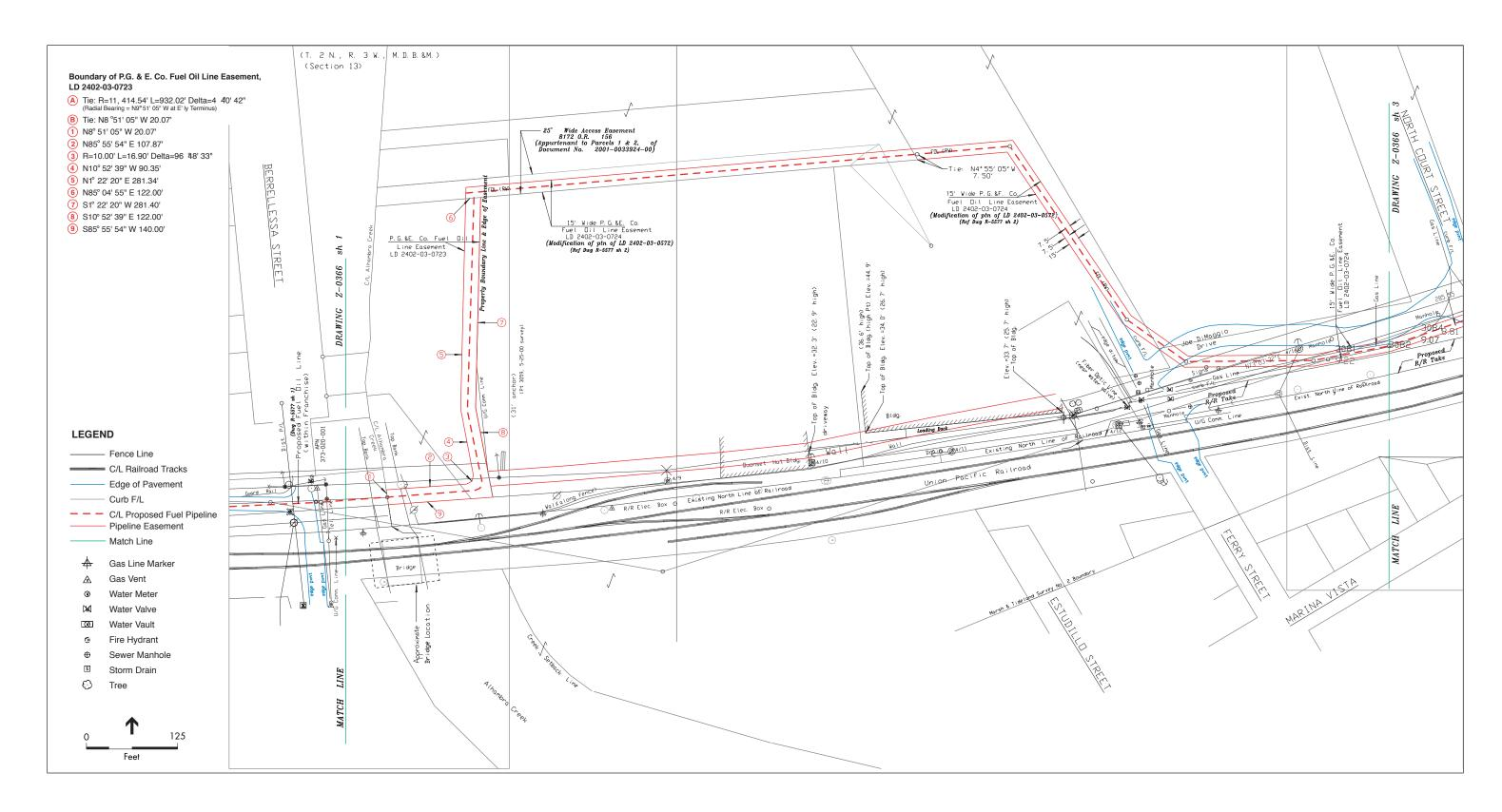
SOURCE: Environmental Science Associates

5,500-Foot Pipeline Realignment Segment



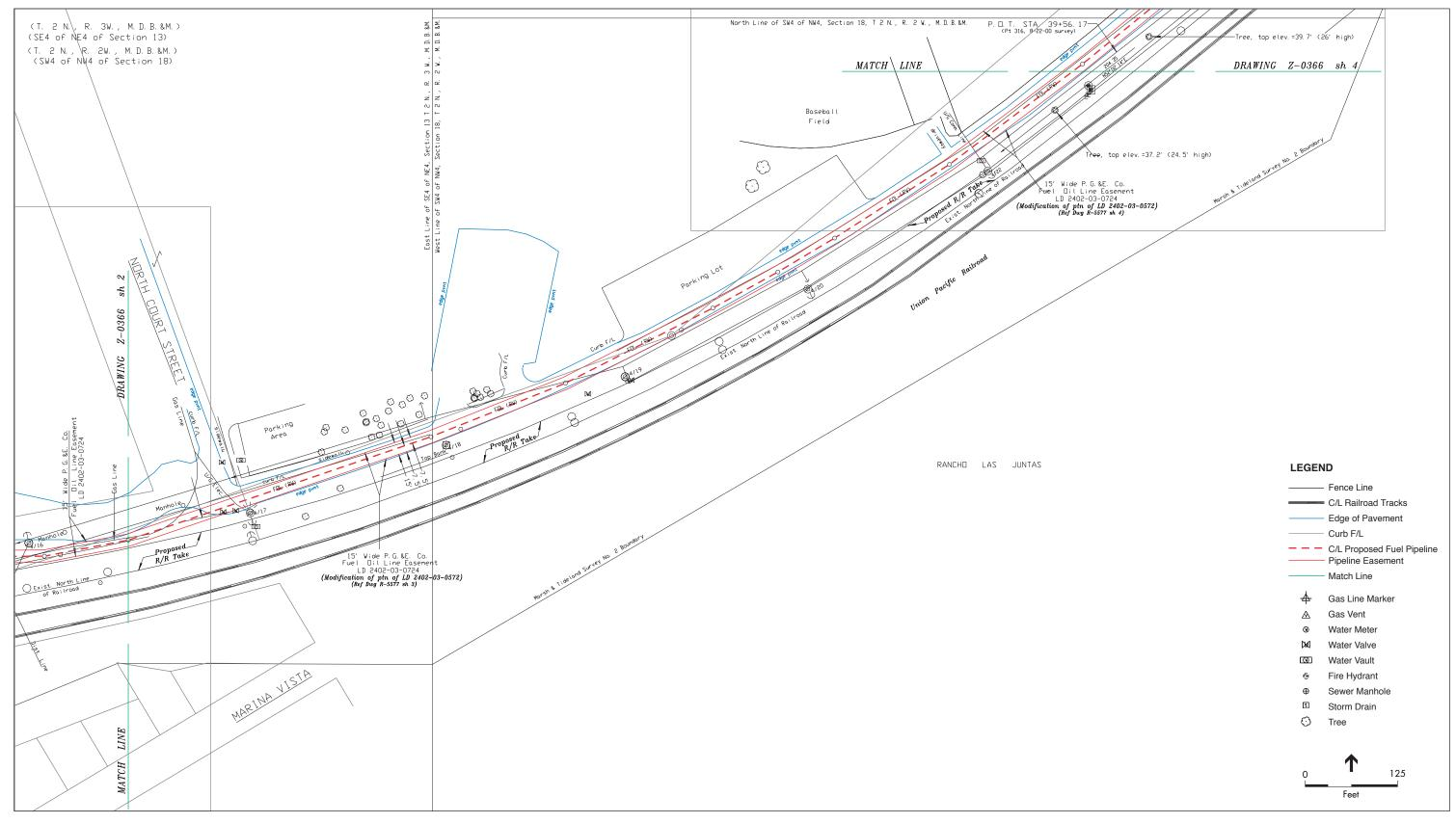
 $PG\&E\ Richmond-to-Pittsburg\ Pipeline\ Divestiture\ (A.00-05-035\ and\ A.00-12-008)\ /\ 204015$ 

Figure 1-4
Proposed 5500' Replacement Pipeline
(Drawing Z-0366 Sheet 1)



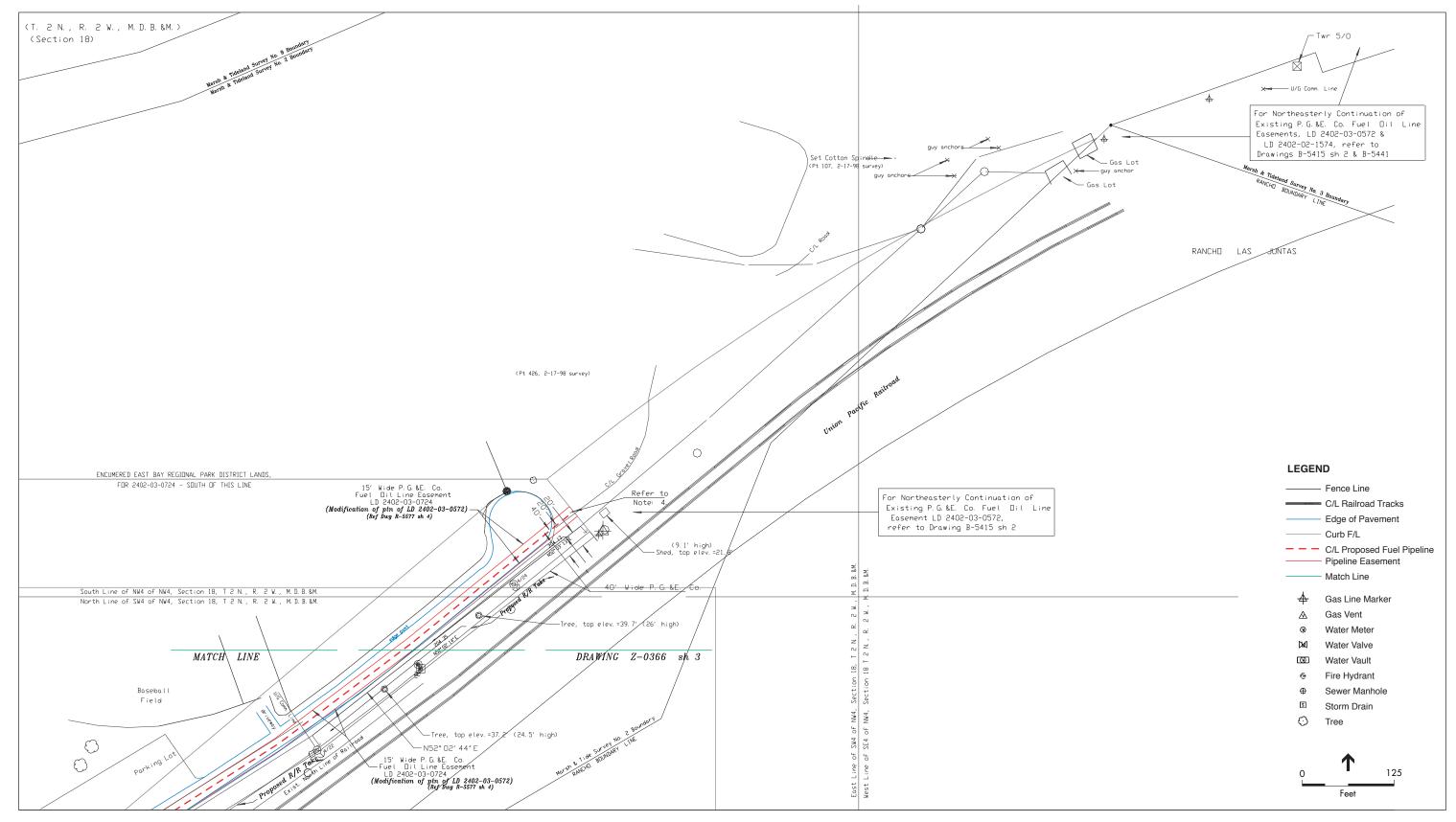
 $PG\&E\ Richmond-to-Pittsburg\ Pipeline\ Divestiture\ (A.00-05-035\ and\ A.00-12-008)\ /\ 204015$ 

Figure 1-5
Proposed 5500' Replacement Pipeline
(Drawing Z-0366 Sheet 2)



 $PG\&E\ Richmond-to-Pittsburg\ Pipeline\ Divestiture\ (A.00-05-035\ and\ A.00-12-008)\ /\ 204015\ \blacksquare$ 

Figure 1-6
Proposed 5500' Replacement Pipeline
(Drawing Z-0366 Sheet 3)



PG&E Richmond-to-Pittsburg Pipeline Divestiture (A.00-05-035 and A.00-12-008) / 204015

Figure 1-7
Proposed 5500' Replacement Pipeline
(Drawing Z-0366 Sheet 4)

#### SURROUNDING LAND USES

Land use in the vicinity of the Hercules-to-Pittsburg pipeline segment varies widely along the segment route. Generally, land uses in the Hercules area are characterized by recently-constructed single-family housing developments; land uses along the Martinez portion of the segment consist of open space and parks and the Martinez Intermodal Rail Station and land uses in the Pittsburg portion of the segment primarily consist of industrial uses, although some residential uses are present. The pipeline segment terminates at the Mirant Pittsburg Power Plant. Also, along this pipeline segment, the Pipeline is located within 1/4 mile of four schools (John Swett High School and Carquinez Middle School in Crockett and Garretson Heights and St. Patrick School in Rodeo, see **Figure 1-2**).

# HERCULES PUMP STATION

#### **EXISTING CONDITIONS**

The Hercules Pump Station is located on an approximately 44.2-acre parcel (APN 135-7-110) and includes the following components:

- a control building;
- a fire water pump building and tank;
- an equipment pad with pumps and fuel heating units;
- a facility drainage collection and treatment system;
- above-ground storage tanks;
- a two-thousand gallon underground containment tank;
- transformers;
- impounding basin; and
- water-holding evaporation ponds (see **Figure 1-8**).

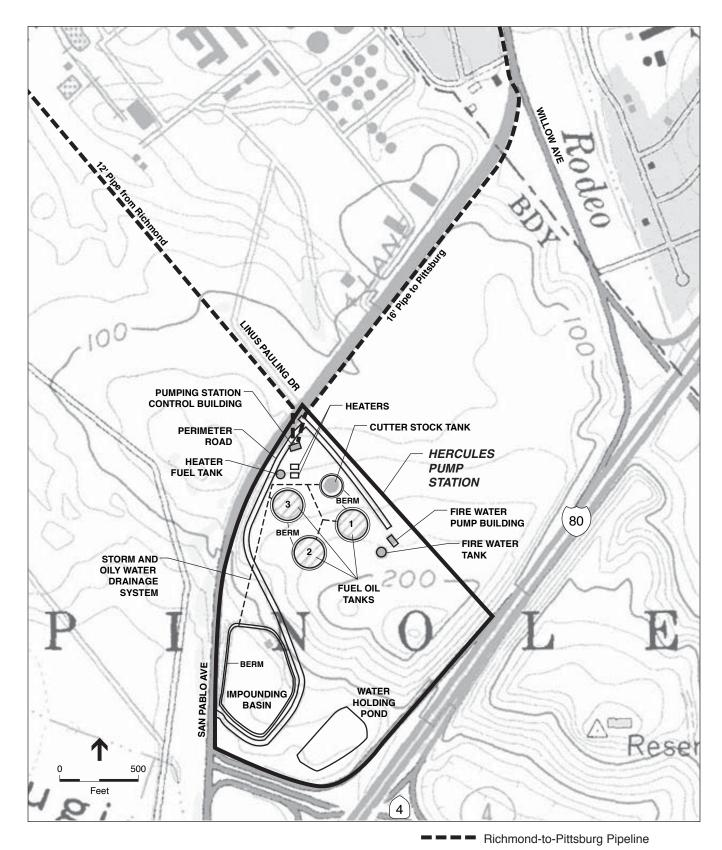
#### SURROUNDING LAND USES

The Hercules Pump Station site is generally surrounded by I-80 to the southeast; retail uses to the south and southeast; light industrial uses to the west; and residential uses to the north and northeast.

#### 1.5 PROJECT COMPONENTS

#### TERMS OF THE DIVESTITURE

PG&E contends that the proposed sale is justified because: [1] PG&E no longer owns the generation facility that the pipeline was intended to serve; and [2] the Bay Area Air Quality Management District (BAAQMD) does not allow the burning of fuel oil for electric generation except in an emergency and, even in the case of such a declared emergency, the supply of fuel oil would be transported by barge rather than pipeline. In this context, PG&E contends that the Assets are no longer necessary or useful directly or indirectly for electric generation purposes to



PG&E Richmond-to-Pittsburg Pipeline Divestiture (A.00-05-035 and A.00-12-008) / 204015 ■

Figure 1-8

**Existing Hercules Pump Station Detail** 

PG&E in the performance of its duties to the public.<sup>12</sup> Whether or not these Assets are determined to be necessary and/or useful in serving the public will ultimately be decided by the CPUC as part of its actions on this project.

To assure continuity of public use and thereby avoid any potential termination of the private grants of easements, the Pipeline would be sold to a regulated public utility pipeline corporation (SPBPC, which is currently owned by ConocoPhillips), but would be transferred to SCVHG prior to closure of the sale of the Assets by PG&E . Some of the land rights documents<sup>13</sup> that would accompany the sale contain a variety of restrictions, including: restrictions on the number and the size of the permitted pipeline(s); the restriction to only transport "fuel oil" or "hot oil" through the pipeline; and, for the portions of the Pipeline that traverse through an easement, the requirement of the fee owner's consent to a transfer of the rights granted in the easement. SPBPC would need to negotiate amendments to easements and rights-of-way with numerous landowners before it could make full use of the Pipeline.

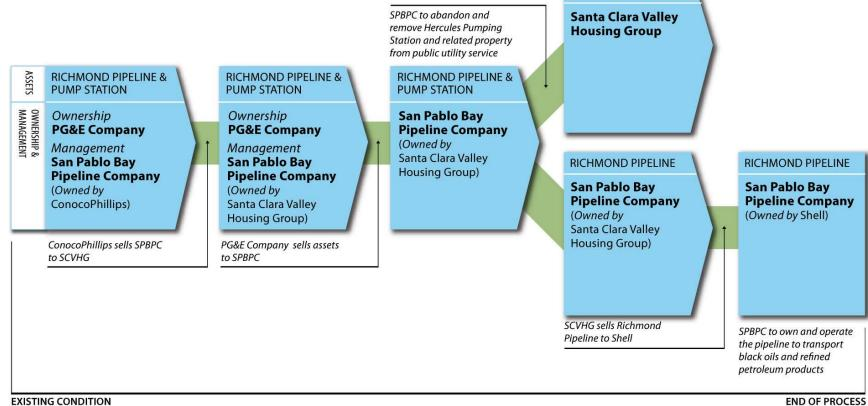
#### TRANSFER OF OWNERSHIP

As shown in **Figure 1-9**, SPBPC's Application 00-12-008, in combination with A.00-05-035 expects the following sequence of transactions after the CPUC approves the consolidated applications:

- 1) ConocoPhillips would assign its right to purchase the Assets to SPBPC;
- 2) ConocoPhillips would transfer its ownership of SPBPC to SCVHG;
- 3) SPBPC would acquire the Pipeline and Pump Station from PG&E;
- 4) SPBPC would abandon the Pump Station and remove it from public utility service;
- 5) SPBPC would transfer the Pump Station and related property to SCVHG;
- 6) SCVHG would transfer control of SPBPC along with the Pipeline to Shell pursuant to Public Utilities Code Section 854:
- 7) Under a separate application to the City of Hercules, SCVHG would demolish the Pump Station, remediate the 44.2-acre Pump Station property, and with approval of zoning changes by the City of Hercules, develop the property; and
- 8) SPBPC, as a subsidiary of Shell and as a common carrier pipeline corporation, would own and operate the Pipeline to transport crude oil, black oils, and refined petroleum

<sup>&</sup>lt;sup>12</sup> Ibid.

<sup>&</sup>lt;sup>13</sup> In August 1976, in association with the Pipeline construction and use, the City of Hercules issued a limited use permit for the Pump Station. The permit states that "[s]torage of liquids other than residual fuel oil and displacement oil as described in the project Environmental Impact Report must be approved by the City Council of the City of Hercules" (City Council Resolution, August 9, 1976). This limit on the types of liquids permitted for transport applied to the Pump Station only, the future operation of which is no longer part of this proposed project.



END OF FROCE

SPBPC = San Pablo Bay Pipeline Company SCVHG = Santa Clara Valley Housing Group PUMP STATION PROPERTY

products (PG&E et al, 2004). Unless SPBPC seeks and gains approval (after undergoing additional environmental review) from the Commission and/or any other relevant agencies, it would not be permitted to use the Pipeline to transport products other than crude oil, black oils, and refined petroleum products.

#### RICHMOND-TO-PITTSBURG PIPELINE

## Inspection

According to PG&E, there are no known locations along the Pipeline segment that require repair, with the exception of replacement of the 4,000-foot section with a 5,500-foot replacement pipeline segment in Martinez. However, prior to operation of the Pipeline, SPBPC would review all inspection records for the pipeline facilities and would conduct its own inspections to ensure the integrity of the Pipeline. As further discussed below, the State Fire Marshal will require documentation of all testing and inspections prior to approving a return of the Pipeline to active service.

One method of inspection involves running an electric tool, called a "smart pig," inside the Pipeline. The "smart pig" can detect pipe-wall deterioration that has resulted from corrosion. Indications of reductions of wall thickness would be graded for severity and appropriate necessary maintenance actions would be taken. The current launcher/receiver sites from which "smart pigs" could be run in the Pipeline are located at the Pittsburg Pumping Station (owned by Southern Energy), the Pump Station, and at the Richmond Metering Station (owned by Chevron).

Other potential inspection methods could include performing a "hydrotest" of the Pipeline (testing the Pipeline with water at pressures exceeding the proposed operating pressure), and conducting a "close interval survey" in which electronic readings are taken every three feet along the pipeline to verify the effectiveness of the cathodic protection system to assure that the possibility of external corrosion is minimized. Any problems identified as a result of testing would be addressed immediately.

# **Operation**

The State Fire Marshal currently classifies the Pipeline as "inactive." For SPBPC to use the Pipeline to transport petroleum products (crude oil, black oils and refined petroleum products), the State Fire Marshal will require SPBPC to submit a request to change the status of the pipeline segments from "inactive" to "active." Although the Pipeline currently appears to be adequate for the proposed uses of the Pipeline, the State Fire Marshal will verify that the Pipeline material is chemically compatible with the petroleum products to be transported based on documentation submitted by SPBPC. The State Fire Marshal will require documentation of pipeline testing and inspection reports as well as updated documents required by State Code, such as a filing describing the SPBPC's inspection, maintenance, improvement, and replacement assessment for the Pipeline.

Transport of product through the entire length of the Pipeline is currently not possible due to the 4,000-foot gap that exists in the Pipeline. Prior to replacement of the 4,000-foot gap, segments of

the Pipeline may be used by SPBPC to transport product between future tie-in points and future pumping station(s). In order to operate the entire pipeline, SPBPC would need to replace the existing 4,000-foot gap along a 5,500-foot realignment as shown in **Figures 1-3 through 1-7**. PG&E currently has 20-foot wide permanent easements from the City of Martinez and the East Bay Regional Park District to allow for construction of this replacement pipeline segment. SPBPC would be responsible, at its expense, for the construction and reconnection of the new section of pipeline and for obtaining any additional temporary easements or encroachment permits from the City of Martinez and the East Bay Regional Park District that would be required for construction.

Once SPBPC has completed the necessary improvements to the Pipeline and the Pipeline is placed into service, it would be operated in compliance with all applicable federal and state laws and regulations governing pipelines used in the transportation of hazardous materials. The Pipeline would be operated from a control center that would monitor pipeline operations on a continual basis (24 hours per day, 7 days per week, 365 days per year) using a computer-based Supervisory Control and Data Acquisition (SCADA) system. Currently, all of Shell's pipelines are operated from a control center in Houston, Texas. The comprehensive electronic surveillance SCADA system includes collection of pressure readings, volume and flow rates, and the ability to remotely start and stop all pumps and to open and close all motor-operated valves.

If the controllers were to receive information from the SCADA system of any activity that may have impacted, or may impact, the safe operation of a pipeline, then the controllers would have the ability to immediately shut down and isolate the entire pipeline system. Depending on the circumstances, the pipeline controller may perform a "stand-up" integrity test to verify that the pipeline is not leaking. A "stand-up" test means that the pipeline is shut down and mainline block valves are closed so the pipeline can be isolated into individual segments. Once the pressure is stabilized, the controller would record the time and pressure of each segment so that it can be verified that each pipeline segment is holding its pressure. If the controller suspects a problem, local personnel would perform ground surveillance to verify conditions along the Pipeline.

SPBPC would use the Pipeline to transport crude oil, black oils, and refined petroleum products (PG&E et al, 2004). Unless SPBPC seeks and gains approval (after undergoing environmental review) from the CPUC and/or any other relevant agencies, it would not be permitted to use the Pipeline to transport products other than crude oil, black oils, and refined petroleum products.

#### Maintenance

Once the Pipeline is placed into service, it would be maintained by SPBPC to ensure protection of the public, property, and the environment as required by the Code of Federal Regulations and the California Health and Safety Code which require periodic testing of pipelines. In California, the State Fire Marshal inspects all active-status pipelines, although the exact period between inspections depend on staffing schedule and on the priority placed on the pipeline. The State Fire Marshal would require SPBPC to keep accurate records of the materials transported in the Pipeline and records of routine and special maintenance. These records would be audited during the inspections. Ongoing maintenance activities would include activities such as:

- **Corrosion Monitoring** To monitor and control the external and internal corrosion of the Pipeline;
- **Right-of-Way Surveillance** Surveillance by aerial patrol would be utilized to inspect long distances of the Pipeline to ensure the safe operation of the Pipeline and necessary protection to ensure public safety;
- Temporary Pipeline Locating and Marking for Excavation To reduce the likelihood of accidental third party damage caused from excavation activity, the Pipeline would be marked according to the requirements of the Underground Service Alert; SPBPC would comply with local laws governing underground facility damage prevention;
- Other Equipment Maintenance Other equipment that would be connected to the Pipeline, such as any pumps, valves, electronic equipment and telecommunications equipment, would be maintained on a regular basis.

Maintenance and repair activities on the Pipeline could range from removal of insulation to locate leaks, which could also include welding a full encirclement weld sleeve over impacted areas of the Pipeline and reinsulation of the Pipeline, to replacement of entire sections of the Pipeline.

#### HERCULES PUMP STATION

Under SPBPC's application, SPBPC would abandon the Pump Station and remove it from public utility service. While "abandonment" of the Pump Station would not involve any physical change to the Pump Station or its property, SPBPC's abandonment of the Pump Station would indicate that it would no longer use the Pump Station and it would be removed from the public utility service. SPBPC would then transfer ownership of the Pump Station to SCVHG. SCVHG would be responsible for the demolition and removal of the Pump Station facilities in compliance with applicable environmental laws and regulations governing facility removal and remediation of the Pump Station property. Potential environmental impacts that could result from the demolition, removal and remediation of the Pump Station will be considered in a future CEQA document prepared by the City of Hercules as part of the approval of SCVHG's application to demolish the Pump Station and develop the former Pump Station's 44.2-acre property. After the Pump Station is demolished, environmental site remediation would likely occur under the regulatory oversight of the DTSC.

It is anticipated that SCVHG would apply for a zoning and general plan amendment to develop the Pump Station site with residential and/or commercial uses following remediation. As stated above, at this time, SCVHG has not sought authority from the City of Hercules for future development of the Pump Station property. If and when SCVHG submits an application to develop the property, the City of Hercules will act as the Lead Agency for the environmental review process of any proposed future development on that site and an EIR would likely be

prepared.<sup>14</sup> This Draft MND does not analyze the potential environmental effects that could result from any development at the Pump Station property.

## REASONABLY FORESEEABLE USES AND FUTURE DEVELOPMENT

If the CPUC approves PG&E's and SPBPC's applications, SPBPC would operate as a common carrier pipeline corporation regulated by the CPUC. Although the Pipeline was originally constructed specifically for the purpose of transporting fuel oil, it has the capability to transport other products and was granted a license per its 1975 CPCN to transport "oil, petroleum, and products thereof" (Decision No. 84448 [May 20, 1975]). In this application, SPBPC seeks authority to transport crude oil, black oils, and refined petroleum products (PG&E et al, 2004a). Unless SPBPC seeks and gains approval (after undergoing environmental review) from the CPUC and/or any other relevant agencies, it could not use the Pipeline to transport products other than crude oil, black oils, and refined petroleum products. Fuel oil and cutter stock, which were previously transported through the Pipeline, fall under this definition, along with a wide range of other petroleum products.

SPBPC would not use the Pipeline to supply any of the nearby electrical power generating facilities with fuel oil. The BAAQMD has prohibited the use of fuel oil in power plants except during an emergency or fuel oil testing due to air quality impacts. Since any fuel oil that would be needed in an emergency would be supplied by barge or tanker, the Pipeline is not and would not be used to supply fuel oil to Mirant's Pittsburg or Contra Costa Power Plants.

Under the proposed sale, SPBPC, which would be transferred to SCVHG, which after acquisition of the Assets from PG&E, would abandon the Pump Station and remove it from public utility service. Then, it is expected that SCVHG would demolish and remediate the Pump Station property and develop the Pump Station property with residential and/or commercial uses. The City of Hercules would act as the lead agency for the environmental review process for any redevelopment of the Pump Station property. After the transfer of ownership of the Assets to SPBPC, and after transfer of SPBPC to Shell, SPBPC would determine how to adapt and use the Pipeline and which product(s) would be transported through the Pipeline with oversight from the State Fire Marshal prior to returning the Pipeline to active operations. SPBPC has indicated that this process would involve the following steps:

- 1) Identification of potential uses for the Pipeline;
- 2) Selection of an engineering team to work on technical issues;
- 3) Collection of data to analyze the physical status of the assets;
- 4) Collection of data to evaluate the potential markets of possible uses;
- 5) Evaluation of the technical feasibility of each option;

<sup>&</sup>lt;sup>14</sup> Based on notes from June 17, 2004 meeting with city of Hercules and CPUC.

- 6) Design of technical modifications to the Pipeline required for each option;
- 7) Estimation of costs to build and operate the complete system for each option;
- 8) Identification of potential customers for each option;
- 9) Evaluation of required tariffs or other fees required for the economic feasibility of each option;
- 10) Solicitation of interest from potential customers for each option;
- 11) Negotiation of commitments from potential customers;
- 12) Comparison of the overall technical, economic, and commercial feasibility of all the options considered; and
- 13) Adoption of a decision on the proposed use for the Pipeline.

Until SPBPC's evaluation and decision process has been completed, tie-in points, future pump station(s), if any, and pig launcher station locations are unknown, so analysis of any required construction would be too speculative to evaluate under CEQA. Although the timing is unknown at this time, it is reasonably foreseeable that SPBPC would construct the 5,500-foot replacement pipeline segment in the city of Martinez in order to allow full operation of the Pipeline. Consequently, this Draft MND analysis considers and analyzes potential environmental impacts that would result from the construction of the 5,500-foot replacement pipeline segment and future operation of the Pipeline with the transport of crude oil, black oils, and refined petroleum products as proposed by SPBPC.

# 1.6 PROJECT CONSTRUCTION

No construction on the pipeline is expected to occur except for the 5,500-foot replacement pipeline segment in Martinez between Hercules and Pittsburg.

# HERCULES-TO-PITTSBURG PIPELINE (INCLUDES 5,500-FOOT REPLACEMENT PIPELINE)

# **CONSTRUCTION COMPONENTS**

#### **Pipeline Replacement**

The 5,500-foot replacement pipeline section would be constructed using standard trenching and boring methods. The estimated construction right-of-way width, within which all construction activity would occur, would be 50 feet (a 15-to 20-foot permanent easement plus an additional 30-foot temporary easement). The Pipeline would be located a minimum of 36 inches underground. Material excavated from the trench would be stockpiled and used as backfill. Unsuitable materials from the excavation would be removed for disposal at an approved facility.

To comply with applicable state and federal regulations governing the construction and operation of "hazardous liquid" pipelines, which include oil pipelines, the 5,500-foot replacement pipeline segment would be designed to the latest-accepted industry standards for pipeline construction and safety such as American Society of Mechanical Engineers (ASME), American Petroleum Institute Standard (APIS), and the U.S. Department of Transportation Office of Pipeline Safety Regulations. The size and grade of the pipe would be consistent with the extant section (16-inch outside diameter, 0.281-inch wall thickness, material grade X-46). The lengths of the pipe sections could vary based on construction needs. It is anticipated that the pipe would be purchased and installed in standard 40-foot long, pre-insulated sections.

#### **Road Crossings**

In accordance with the easements obtained by PG&E, the new section would parallel Joe DiMaggio Drive east of Ferry Street and would parallel or be constructed in Embarcadero, west of Berrellesa Street. It would cross three roadways: Berrellesa Street, Ferry Street, and Joe DiMaggio Drive. The work would be completed using open trenching construction. The major construction activities associated with the installation are as include:

- Saw-cut the pavement for the trench;
- Excavate a trench for the pipeline;
- Haul away and dispose of trenched and excavated spoils, if necessary to achieve compaction requirements, or stockpile excavated spoils;
- Install the pipe;
- Backfill the trench with either imported backfill or native backfill, and achieve compaction requirements for the road base; and
- Restore all paved surfaces and clean up the job site.

# **Creek Crossings**

Two creeks would be crossed for the installation of the 5,500-foot replacement section: Alhambra Creek and an unnamed drainage near Ferry Street. SPBPC's application proposes that both creeks be crossed below the grade of the creek bed using auger boring or directional drilling techniques. These methods are described in more detail below. If SPBPC obtains ownership of the Pipeline, as proposed, it would design and construct the creek crossing and would obtain all relevant permits and agency approvals from the City of Martinez, East Bay Regional Parks District, the U.S. Army Corp of Engineers, the San Francisco Bay Conservation and Development Commission (BCDC), and the California Department of Fish and Game prior to construction.

# **CONSTRUCTION METHODS**

#### **Auger Boring**

Auger boring involves excavating a bore pit on one side of the crossing and excavating a receiving pit on the other side. Boring utilizes an auger and power unit mounted on rails or a sideboom-suspended boring machine attached to a deadman (anchor). The power unit drives the auger inside a heavy-wall pipe casing until the power unit reaches the leading edge of the bore

pit. The power unit is disconnected from the auger, backed up, and a segment of the carrier pipe is welded to the casing segment already driven. Additional auger and carrier pipe segments are added successively until the bore reaches the other side of the crossing in the receiving pit. Soil excavated by the auger is removed from the pit by a backhoe. Once through, the power unit backs out the auger one segment at a time, leaving the pipeline in place under the crossing. In the receiving pit, the casing is removed.

# **Directional Boring**

Directional drilling involves boring a small-diameter pilot pipeline through to the receiving point. Drill bits are then dragged through the pilot hole using the pilot pipeline to increase the diameter of the bore to the size of the pipe required. High-pressure bentonite or polymer would be used, depending on the soil type, to cool the drill head, and either help lubricate the hole or help stiffen the soil. The pipe would be pulled back through the bored opening. Extra temporary workspace would be required on either side of the creek to accommodate drilling activities. If conducted properly, neither the creek nor the adjacent streamside vegetation would be disturbed during this procedure.

Spoils from the drilling operations would be in the form of mud and asphalt. During directional drilling, the lubricating fluid would be stored in containment tanks on the drilling machine. The fluid that emerges at the end of the borehole would be sucked up and pumped into trucks to be reused in the process. Spoils and asphalt would be loaded straight from the bore area onto trucks for removal or would be stored on site for future removal.

# CONSTRUCTION EQUIPMENT

The 5,500-foot replacement pipeline segment would likely require the following equipment during the course of the construction cycle:

- One to two backhoes:
- One bulldozer:
- One to two sideboom tractors;
- One water truck:
- One front-end loader;
- Tractor-trailer rigs for delivery of the pipe to the right-of-way; and
- Pickup trucks for welders, surveyors, construction crews, x-ray technicians, and SPBPC inspectors.

# **CONSTRUCTION INSPECTION**

Work would be completed according to SPBPC plans and project specifications. Local agency construction inspectors, as well as SPBPC construction monitors would be present to enforce the plans and project specifications. A CPUC mitigation monitor(s) would also be present to ensure compliance with all the mitigation measures identified in this Draft MND

#### CONSTRUCTION STAGING AND ACCESS

Access to the 5,500-foot replacement pipeline segment route would be on existing dirt and paved roads, including Berrellesa Street, Ferry Street, Joe DiMaggio Drive, and the UPRR right-of-way. Widening or other improvements to these roads would not be required. Equipment, pipe, and other supplies needed for the work on this section would be stored either on the right-of-way or at staging areas close to the right-of-way. Permits and easements required for staging areas would be the responsibility of SPBPC to secure.

#### **CONSTRUCTION SCHEDULE**

Construction of the replacement of the 4,000-foot pipeline gap with a new 5,500-foot replacement section would be expected to last approximately four to six weeks (depending on the time of year and weather conditions). The likely sequence of events for the replacement pipeline project is as follows:

- Obtain permits prior to construction commencement from the City of Martinez, East Bay Regional Parks District, the U.S. Army Corp of Engineers, the San Francisco Bay Conservation and Development Commission (BCDC), and the California Department of Fish and Game.
- Mark construction corridor limits.
- Contractor to notify Underground Service Alert (USA) 48 hours prior to construction commencement.
- Contractor to clear the right-of-way of vegetation and spray water on unpaved surfaces to control dust.
- Grade right-of-way to remove the topsoil and surface rock, where needed, and stockpile soil along the edge of the right-of-way for redistribution following construction.
- Tractor-trailer trucks to deliver the insulated pipe sections to the project site and hydrocrane or sideboom to unload and place the pipe sections along the cleared right-ofway.
- Backhoes to dig the pipe trench and store the spoil material within the right-of-way (workers to hand-dig when necessary, to prevent damage to underground utilities).
- To fit the pipe to the right-of-way, hydraulic pipe bending machines would be used to bend the pipe to the contour of the trench.
- Weld individual joints of pipe alongside the trench.
- Pad the bottom of the trench with backfill material if sharp angular rocks or other hard objects are encountered during excavation.

- Lower the pipe into the ditch with sidebooms.
- Before the trench is backfilled, locate the final horizontal and vertical position (to be performed by surveyors).
- Cover the new pipeline with stockpiled spoil material or imported backfill; then compact the backfilled soil.
- Continue construction of the replacement line until it is ready for tie-in to the existing pipeline at either end of the severed 4,000-foot section.
- Send cleaning devices, known as "pigs," through the new section to clean out welding slag, dirt, debris, and other items that may have accumulated in the pipeline during construction. After hydrostatic testing, send the pig back through the line to purge the water used for the testing.
- Hydrostatically pressure-test the entire length of the new pipeline section with clean water.
- Make tie-in welds between the new pipeline and the existing section of pipeline after a successful hydrostatic pressure test (to be performed by contractor).
- Clean up the entire right-of-way after backfilling, compaction, hydrostatic testing, and tie-ins are completed. Return the right-of-way to its original contours and grading. Reseed the entire right-of-way.

# 1.7 REQUIRED PERMITS AND APPROVALS

As a result of the proposed sale, construction of the 5,500-foot replacement pipeline segment and future operations of the Pipeline, the following permits and approvals will be required:

# **5,500-Foot Replacement Section**

- State Historic Preservation Office Section 106 review;
- Regional Water Quality Control Board Appropriation of and disposal of hydrostatic test water/storm water runoff during construction / NPDES Permit;
- U.S. Army Corps of Engineers Section 404 permit;
- San Francisco Bay Conservation and Development Commission permit;
- Streambed Alteration Agreement, California Fish and Game;
- Bay Area Air Quality Management District welding permit;

- Encroachment permits from the East Bay Regional Park District, and the City of Martinez; and
- Union Pacific Railroad work permit.

#### Other Permits for Resumption of Pipeline Operations by SPBPC

- Prior to restarting operations of the Pipeline, verification of chemical compatibility of the Pipeline with its proposed uses by the State Fire Marshal and approval by the State Fire Marshal to return the Pipeline to "active" pipeline status;
- Department of Fish and Game, Office of Spill Prevention and Response approval of SPBPC spill prevention and countermeasure plan;
- Encroachment permits from the <u>State of California Department of Transportation</u>, East Bay Regional Park District, City of Richmond, City of San Pablo, City of Pinole, City of Martinez, City of Pittsburg, and Contra Costa County; and
- Modifications of Franchise Agreements from Contra Costa County, City of Richmond, City of Pinole, City of Hercules, and City of Martinez.

# REFERENCES – Project Description

Hercules City Council, City Council Resolution. August 9, 1976.

Pacific Gas and Electric Company (PG&E) et al, First Amendment to A.00-05-035 AND 00-12-008, May 6, 2004.

Pacific Gas and Electric Company (PG&E) et al, *Second Amendment to A.00-05-035 AND 00-12-008*, September 9, 2004a.

# SECTION 2

ENVIRONMENTAL CHECKLIST & EXPANDED EXPLANATION

# **SECTION 2**

# ENVIRONMENTAL CHECKLIST & EXPANDED EXPLANATION

1. Project Title: Pacific Gas & Electric Company's Richmond-

to-Pittsburg Pipeline Divestiture (Application

Nos. 00-05-035 and 00-12-008)

2. Lead Agency Name and Address: California Public Utilities Commission

**Energy Division** 

505 Van Ness Avenue, 4th Floor San Francisco, CA 94102-3298

3. Contact Person and Phone Number: Billie C. Blanchard

(415)703-2068

4. Project Location: 4200 San Pablo Avenue, Pumping Station

Hercules, CA 94547 Contra Costa County

5. Project Sponsor's Name and Address: Pacific Gas and Electric Company

77 Beale Street, P.O. Box 77000 San Francisco, CA 94177-0001

San Pablo Bay Pipeline Company

1660 West Anaheim Wilmington, CA 90744

6. General Plan Designation: Various (see Section 2.I for complete listings)

7. Zoning: Various (see Section 2.I for complete listings)

8. Description of Project:

Pacific Gas and Electric Company (PG&E) is seeking authority, through submittal of a Section 851 Application (No. A.00-05-035) to the California Public Utilities Commission (CPUC), to sell its heated Richmond-to-Pittsburg Fuel Oil Pipeline (the "Pipeline") to a new owner, the San Pablo Bay Pipeline Company (SPBPC), currently a subsidiary of ConocoPhillips Company. In a separate application (A.00-12-008) to the CPUC, SPBPC is seeking authority under Sections 216 and 228 of the Public Utilities Code to own and operate the Pipeline as a common carrier pipeline corporation. The proposed sale would transfer ownership of PG&E's Hercules Pump Station (the

"Pump Station") and its associated 44.2 acres of property, located in the city of Hercules, and the Pipeline from its point of origin in Castro Street (adjacent to the General Chemical facility) in the city of Richmond to the Mirant Pittsburg Power Plant in the city of Pittsburg. The Pipeline and Pump Station, collectively referred to herein as the "Assets," would be sold in their current "as-is, where-is, with all faults" condition to SPBPC. Subsequent to the Commission's decision authorizing the sale of the Assets, but prior to the actual sale by PG&E, ConocoPhillips has indicated that it intends to sell its sole ownership interest in SPBPC to the Santa Clara Valley Housing Group (SCVHG). SPBPC has indicated that upon completion of the sale by PG&E, it would then abandon the Pump Station and remove it from public utility service. SCVHG would then sell SPBPC to Shell and would retain the Pump Station and its associated 44.2 acres of property. SCVHG would demolish the Pump Station and likely remediate the land on which the Pump Station is located in order to reuse it for residential and/or commercial uses. Any action proposed for the Pump Station property by SCVHG would be subject to a separate environmental review by the City of Hercules. Ultimately, the Pipeline would be owned and operated by SPBPC, which would, per A.00-12-008, be operated as a subsidiary of Shell. See the attached pages.

# 9. Surrounding Land Uses and Setting:

The approximately 35-mile pipeline is located underground in Contra Costa County, California, and primarily follows the San Francisco Bay shoreline between the cities of Richmond and Pittsburg. The land uses traversed by the pipeline are primarily characterized as urban; however, portions of the pipeline cross several open space/parklands. The Hercules Pump Station is located in the City of Hercules at 4200 San Pablo Avenue.

# 10. Other public agencies whose approval is required:

As a result of the proposed divestiture, construction of the 5,500-foot replacement pipeline segment and future operations of the Pipeline by SPBPC, the following permits and approvals would be required:

#### 5,500-Foot Pipeline Replacement Segment

- State Historic Preservation Office Section 106 review
- Regional Water Quality Control Board Appropriation of and disposal of hydrostatic test water/storm water runoff during construction / NPDES Permit.
- U.S. Army Corps of Engineers Section 404 permit
- San Francisco Bay Conservation and Development Commission permit
- Streambed Alteration Agreement, California Fish and Game
- Bay Area Air Quality Management District welding permit
- Encroachment permits from the East Bay Regional Park District, City of Martinez
- Union Pacific Railroad work permit

# Other Permits for Resumption of Pipeline Operations by SPBPC

- Prior to restarting operations of the Pipeline, verification of chemical compatibility of the Pipeline with its proposed uses by the State Fire Marshal and approval by the State Fire Marshal to return the Pipeline to "Active Pipeline" status.
- Department of Fish and Game, Office of Spill Prevention and Response approval of SPBPC spill prevention and countermeasure plan.
- Encroachment permits from the East Bay Regional Park District, City of Richmond, City
  of San Pablo, City of Pinole, City of Martinez, City of Pittsburg, and Contra Costa
  County.
- Modifications of Franchise Agreements from Contra Costa County, City of Richmond, City of Pinole, City of Hercules, and City of Martinez.

# ENVIRONMENTAL FACTORS POTENTIALLY AFFECTED

The environmental factors checked below would be potentially affected by this project, involving at least one impact that is a "Potentially Significant Impact" as indicated by the checklist on the following pages.

$\boxtimes$	Aesthetics		Agriculture Resources		Air Quality
$\boxtimes$	Biological Resources		Cultural Resources	$\boxtimes$	Geology / Soils
$\boxtimes$	Hazards & Hazardous Materials	$\boxtimes$	Hydrology / Water Quality		Land Use / Planning
	Mineral Resources		Noise		Population / Housing
$\boxtimes$	Public Services		Recreation		Transportation / Traffic
$\boxtimes$	Utilities / Service Systems		Mandatory Findings of Signif	icanc	ee

#### **EVALUATION OF ENVIRONMENTAL IMPACTS**

- A brief explanation is required for all answers except "No Impact" answers that are adequately supported by the information sources a lead agency cites in the parentheses following each question. A "No Impact" answer is adequately supported if the referenced information sources show that the impact simply does not apply to projects like the one involved (e.g., the project falls outside a fault rupture zone). A "No Impact" answer should be explained where it is based on project-specific factors as well as general standards (e.g., the project will not expose sensitive receptors to pollutants, based on a project-specific screening analysis).
- All answers must take account of the whole action involved, including off-site as well as on-site, cumulative as well as project-level, indirect as well as direct, and construction as well as operational impacts.

- Once the lead agency has determined that a particular physical impact may occur, then the checklist answers must indicate whether the impact is potentially significant, less than significant with mitigation, or less than significant. "Potentially Significant Impact" is appropriate if there is substantial evidence that an effect may be significant. If there are one or more "Potentially Significant Impact" entries when the determination is made, an EIR is required.
- 4) "Negative Declaration: Less Than Significant With Mitigation Incorporated" applies where the incorporation of mitigation measures has reduced an effect from "Potentially Significant Impact" to a "Less Than Significant Impact." The lead agency must describe the mitigation measures, and briefly explain how they reduce the effect to a less-than-significant level (mitigation measures from Section XVII, "Earlier Analyses," may be cross-referenced).
- 5) Earlier analyses may be used where, pursuant to the tiering, program EIR, or other CEQA process, an effect has been adequately analyzed in an earlier EIR or negative declaration. Section 15063(c)(3)(D). In this case, a brief discussion should identify the following:
  - a) Earlier Analysis Used. Identify and state where they are available for review.
  - b) Impacts Adequately Addressed. Identify which effects from the above checklist were within the scope of and adequately analyzed in an earlier document pursuant to applicable legal standards, and state whether such effects were addressed by mitigation measures based on the earlier analysis.
  - c) Mitigation Measures. For effects that are "Less than Significant with Mitigation Measures Incorporated," describe the mitigation measures, which were incorporated or refined from the earlier document and the extent to which they address site-specific conditions for the project.
- 6) Lead agencies are encouraged to incorporate into the checklist references to information sources for potential impacts (e.g., general plans, zoning ordinances). Reference to a previously prepared or outside document should, where appropriate, include a reference to the page or pages where the statement is substantiated.
- 7) Supporting Information Sources: A source list should be attached, and other sources used or individuals contacted should be cited in the discussion.
- 8) This is only a suggested form, and lead agencies are free to use different formats; however, lead agencies should normally address the questions from this checklist that are relevant to a project's environmental effects in whatever format is selected.
- 9) The explanation of each issue should identify:
  - a) the significance criteria or threshold, if any, used to evaluate each question; and

the mitigation measure identified, if any, to reduce the impact to less than b) significant.

Issues (and Supporting Information Sources):			Potentially Significant Impact	Potentially Significant Unless Mitigation Incorporated	Less Than Significant Impact	No Impact
A.	Al	ESTHETICS – Would the project:				
	a)	Have a substantial adverse effect on a scenic vista?		$\boxtimes$		
	b)	Substantially damage scenic resources, including, but not limited to, trees, rock outcroppings, and historic buildings within a state scenic highway?				
	c)	Substantially degrade the existing visual character or quality of the site and its surroundings?		$\boxtimes$		
	d)	Create a new source of substantial light or glare which would adversely affect day or nighttime views in the area?				

#### **SETTING**

The Pipeline extends mostly underground from its origin in Castro Street immediately adjacent to General Chemical's facility in Richmond to the Pittsburg Power Plant in Pittsburg. Currently, above-ground facilities are limited to the Hercules Pump Station in the city of Hercules and a one-mile section of pipeline that is above-ground through the Avon Marsh in the unincorporated area of Avon, east of the city of Martinez.

#### LOCAL AND REGIONAL CONTEXT

The Pipeline either transects or skirts four physical geographic divisions of Contra Costa County: (1) the northern San Francisco Bay depression, (2) the highlands of the Coast Range, (3) the intermountain valleys, and (4) the Sacramento-San Joaquin Delta.

The northern edge of Contra Costa County is moderately to highly scenic, with views of the waterways and surrounding bluffs of what is commonly referred to as the Bay-Delta Region, which includes San Pablo Bay, Carquinez Straight, Suisun Bay, Honker Bay, and the confluence of the Sacramento and San Joaquin Rivers. The North Bay views in the distance from the Bay-Delta Region include the Vaca Mountains to the north, the Sonoma Mountains to the northwest, the Black Hills (including Mount Diablo) and Briones Hills to the south, and the coastal hills of the Marin Peninsula to the west. The quality of many views has been reduced, however, as a result of industrial development along the shoreline, including sugar refineries, rail yards, solid waste handling facilities, dredge spoils disposal areas, and other similar industrial land uses. This lack of visual quality is particularly apparent in the immediate vicinity of the Union Pacific Railroad right-of-way, which parallels the shoreline of San Pablo Bay.

Between the City of Richmond and the City of Pinole, the Pipeline traverses approximately one mile across the unincorporated area of El Sobrante. In this area, the Pipeline runs along the shoreline of the San Pablo Bay Regional Shoreline Park. To the north, the scenic San Pablo Bay

and the Bay's shoreline are the primary views. To the south, the unincorporated area of El Sobrante is a mix of industrial and urban development.

Between the city of Hercules and the city of Martinez, the route mainly follows the shoreline of San Pablo Bay and the Carquinez Strait. To the north of the Pipeline corridor, the views of San Pablo Bay and Carquinez Strait are very scenic. However, views south of the Pipeline corridor are generally of heavy industrial developments.

East of the city of Martinez to the U.S. Naval Weapons Station (Port Chicago), the Pipeline rests on pile supports above-ground for approximately one mile. The framework and Pipeline are concealed from the nearby public highway by the elevated Union Pacific Railroad right-of-way. The natural features of the area are highly scenic with views of Avon Marsh, Shell Marsh, Suisun Bay, the Bay's shoreline, and Pacheco Creek. However, the marsh habitat is relatively flat and prolific industrial development is visible throughout the area.

Between the U.S. Naval Weapons Station (Port Chicago) and Pittsburg, in the unincorporated area of Bay Point, the visual characteristics remain mostly industrial and mixed urban developments. Views along the Pipeline corridor through the U.S. Naval Weapons Station section are primarily of the marshes and mud flats of the Carquinez Strait along with the prominent industrial complexes located in the U.S. Naval Weapons Station (Port Chicago) and the adjacent unincorporated areas of Contra Costa County.

#### VISUAL CHARACTER AND LOCAL PLANS AND POLICIES

While the only project impact to aesthetics would result from construction of the proposed 5,500-foot replacement pipeline segment in the city of Martinez (see *Aesthetics Impacts Discussion*, below), the following information is provided for background purposes.

# **City of Richmond**

The visual elements along the Pipeline corridor include the San Pablo Bay waterfront, as well as various urban and industrial developments. The Pipeline is located entirely underground and within the Union Pacific Railroad right-of-way in the city of Richmond.

The Richmond General Plan contains an inventory of visual features (in Section C, *Survey of the Built Environment*) and scenic routes and corridors (contained in Section F, *Survey of Transportation and Circulation*). The General Plan identifies Interstate 580, the Richmond Parkway, Western Drive, and San Pablo Dam Road as visual features within the city. In addition, the General Plan identifies Mount Tamalpais, San Francisco Bay, the San Francisco Shoreline, San Pablo Bay, the South Shoreline Area, the West Shoreline Area, the Potrero-San Pablo Hills, the North Shoreline Area, the East Bay Hills, Albany Hill, and Brooks Island as stationary vistas (City of Richmond, 1994).

# City of Pinole

Goal OS2 in the City of Pinole General Plan is to "enhance the City of Pinole's character by protecting key visual resources." Visual resource protection policies relevant to the Pipeline include:

- <u>Policy OS2.1 Scenic Resources</u>: Preserve significant knolls, stands of trees, rock outcrops, and ridgelines within the city that further the image of Pinole.
- <u>Policy OS2.2 View Protection</u>: Preserve prominent views of scenic resources and the bay, and consider visual access and view corridors when reviewing development proposals.
- <u>Policy OS2.3 Open Space Separators</u>: Maintain a continuous open space separator between Pinole and the cities of Hercules (Pinole Ridge) and El Sobrante/Richmond (El Sobrante Ridge).
- <u>Policy OS2.5 Ridgeline Protection</u>: Locate and design structures and other public and private improvements so as to minimize cut and fill areas that will impact public views, safety, and surrounding uses, and avoid building profiles (silhouettes) being located above the ridgeline when viewed from public streets and designated public access areas.

# **City of Hercules**

Hercules has a scenic setting where the higher areas east of Interstate 80 (I-80) overlook San Pablo Bay, with distant views of the coastal range in Marin County. Areas west of I-80, closer to the Bay (and the Pipeline corridor) also have scenic views. The City of Hercules General Plan notes, "[p]roposed elements within view of designated scenic routes in the city should be reviewed in terms of their visual impact."

The Hercules Pump Station is situated on PG&E property between San Pablo Avenue and I-80, north of Highway 4. Most of the Pump Station's facilities are situated in a cut/fill area on the side of a hill north of the Franklin Canyon Road interchange for I-80. The adjacent lots are primarily developed with single-family residential uses. The visible above-ground facilities at the Pump Station include buildings, storage tanks, pumps, and heater stations, transformers, utility lines, evaporation ponds, and an impounding basin.

# **City of Martinez**

The City of Martinez has adopted specific open space "policy zones" to address concerns regarding preservation of scenic areas. The policy regarding the waterfront area, along which the 5,500-foot replacement pipeline segment runs, states "[t]he North Contra Costa Waterfront Zone (which includes the area just west of the Carquinez Bridge to the land east of Pacheco Creek) should remain essentially unimproved and devoted to open space land use. Most of this area is comprised of the marshes and mudflats of the waterfront area that have high value as natural habitats and as scenic and recreational areas."

The 5,500-foot replacement pipeline segment would be partially located within the Martinez Regional Shoreline Park. The Union Pacific Railroad right-of-way forms a strong visual boundary that separates the downtown area from the shoreline park and its facilities. Views northward from the railroad right-of-way are of flat grassy areas in the park, framed by the waters of the Carquinez Strait and the hills overlooking Benicia. Views to the east include the Benicia-Martinez Bridge and the structures of the Equilon Martinez Refining Company. Residential and industrial areas lie to the south and the Franklin Hills Open Space and Carquinez Strait Regional Shoreline Park are to the west.

# **City of Pittsburg**

The City of Pittsburg 2020 General Plan Urban Design Element provides hillside and ridgeline preservation policies, identifies local views and city edges, outlines improvement strategies for key corridors within the City, and contains policies relating to design and development of residential neighborhoods. According to the General Plan, the most identifying feature lending Pittsburg a sense of character is its location between the rolling, grassy hills to the south and Suisun Bay/Sacramento River Delta to the north. Views of both natural features are important to the visual quality of the community. From the flatland areas of Pittsburg, views of the southern hills are prominent. Rolling, grassy slopes and the larger, vegetated mountains of Black Diamond Mines Regional Preserve rise to meet the skyline. Through streets designed in a north-south configuration afford views of the hills. Larger open spaces, such as the Civic Center and Stoneman Park, also provide unobstructed views.

Visual resource protection policies relevant to the Pipeline include:

- <u>Policy 4-P-61</u>: Retain views of the southern hills from the State Route 4 corridor, through implementation of ridgeline preservation policies.
- <u>Policy 4-P-62</u>: Support local utility providers—such as PG&E—in the undergrounding of utility wires.

#### **Contra Costa County**

The Pipeline crosses four major unincorporated segments throughout Contra Costa County. The segments include the area between Richmond and Pinole, the area between Hercules and Martinez, the area between Martinez and the U.S. Naval Weapons Station (Port Chicago), and the area between the U.S. Naval Weapons Station (Port Chicago) and Pittsburg. The Contra Costa County General Plan 1995-2010 outlines development goals and policies that generally promote protection of the scenic qualities of the county, including:

- Preserve and protect areas of identified high scenic value, where practical, and in accordance with the Land Use Element map.
- Preserve the scenic qualities of the San Francisco Bay/Delta estuary system and the Sacramento-San Joaquin River/Delta Shoreline.

#### **AESTHETICS IMPACTS DISCUSSION**

Under the proposed project, an existing underground pipeline that passes through the a) cities of Richmond, Hercules, San Pablo, Pinole, Rodeo, and Martinez, and unincorporated areas of Contra Costa County, including Crockett, and an existing pump station located in the city of Hercules would be sold to SPBPC, which would then abandon the Pump Station and sell the property to SCVHG and operate and maintain the Pipeline. However, an approximately 4,000-foot section of pipeline located within the city of Martinez was previously capped, filled, and isolated to allow construction of the Martinez Intermodal Rail Station. Under the proposed project, SPBPC would replace this section of the Pipeline by constructing a new re-routed underground 5,500-foot replacement pipeline segment as shown in Figure 1-2. Much of the Pipeline route travels through areas that are of local importance either as viewpoints of local natural features, including San Pablo Bay, the Carquinez Straight, Suisun Bay, and Honker Bay from the shorelines, or as important aesthetic resources that are viewed from other scenic viewpoints. In Martinez, the proposed new route for the underground 5,500-foot replacement pipeline segment travels near important aesthetic resources, including the East Bay Regional Park District's (EBRPD) Martinez Regional Shoreline Park, the Waterfront Park, the Martinez City Park, Historic Downtown Martinez, the Carquinez Straight Shoreline Park, and the Carquinez Scenic Drive.

For the existing Pipeline, located primarily within Union Pacific Railroad or public street rights-of-way, the transfer of ownership from PG&E to SPBPC and SPBPC's subsequent operation of the Pipeline would have little to no effect on aesthetic resources along the Pipeline route. In addition, under the proposed project, SPBPC would abandon the Pump Station and transfer the land to SCVHG, who would then likely demolish all of the Pump Station components, which could result in a beneficial aesthetic impact. Potential environmental impacts that could result from the demolition and removal of the Pump Station will be considered in a future CEQA document prepared by the City of Hercules as part of the review of SCVHG's required application to develop the former Pump Station's 44.2-acre property.

Therefore, the project's only likely potential aesthetics impact would result from the temporary construction activities of the 5,500-foot replacement pipeline segment in the city of Martinez. SPBPC has not yet announced its schedule for the construction of the 5,500-foot replacement pipeline segment. However, this replacement segment would be located along a portion of the Martinez Regional Shoreline Park, which has a scenic view of the San Pablo Bay. Construction activities associated with the replacement pipeline segment would be visible from the park and the downtown Martinez area.

Since the crossing at Alhambra Creek and the unnamed drainage near Ferry Street is to be performed by underground auguring or directional drilling and the property would be landscaped, there would be no permanent aesthetic impacts during future operations of the underground Pipeline. In addition, because the 5,500-foot replacement pipeline segment would only result in temporary construction impacts and because it would be fully underground once completed, the proposed project would be consistent with the City of Martinez General Plan which requires that the waterfront remain unimproved and devoted to open space.

Impact 2.A-1: Construction activities associated with the 5,500-foot replacement pipeline segment in Martinez could have a temporary impact on public scenic vistas viewable from the Martinez Regional Shoreline Park and from portions of the city of Martinez. In addition, placement of above-ground valve stations would be viewable where no such components currently exist. This would be a less than significant impact with implementation of Mitigation Measures 2.A-1a and 2.A-1b.

Mitigation Measure 2.A-1a: Prior to commencing construction activities, SPBPC shall coordinate construction activities that would affect parklands and trail systems with EBRPD and the City of Martinez. Coordination efforts shall include submittal of an aesthetic resources plan to the City of Martinez and EBRPD that shall address the potential for construction activities to have impacts on aesthetics resources, including specific measures that will be taken to restore such resources to pre-construction conditions or to make improvements to these resources in cooperation with the City of Martinez and EBRPD. The plan shall also include details of the methods of shielding and placement of new above-ground valve stations that would be viewable where no such facilities currently exist. The Plan shall include specific measures to ensure that the above-ground valve stations are appropriately shielded from view (i.e., through placement of such equipment behind natural features such as trees). The Plan shall also include specific measures (i.e., grading, landscaping, etc.) to ensure that the replacement pipeline segment is restored to pre-project conditions. SPBPC shall not commence construction activities along the replacement pipeline segment in Martinez until the aesthetics resource plan is reviewed and approved by EBRPD, the City of Martinez, and CPUC staff. The CPUC's mitigation monitor shall verify compliance with the aesthetics resource plan during construction of the replacement pipeline segment.

Mitigation Measure 2.A-1b: After construction activities associated with the 5,500-foot replacement pipeline segment have been completed, SPBPC and/or its contractor(s) shall restore landscaped areas to preconstruction conditions in accordance with the approved aesthetics resource plan. The CPUC mitigation monitor shall verify SPBPC's compliance with this measure.

Significance After Mitigation: Less than significant.

b) No highways along the Pipeline route are Officially Designated Scenic Highways, nor are any currently eligible for such designation. Carquinez Scenic Drive parallels the Pipeline

route in and near Martinez, but the crossing of Alhambra Creek, is on the opposite side of the railroad tracks and more than 800 feet northeast of Carquinez Scenic Drive. Though this road is an important local scenic resource, it is not an Officially Designated Scenic Highway. The proposed 5,500-foot replacement segment also travels through the Martinez Regional Shoreline to the west of Martinez, but the replacement pipeline segment would be located entirely underground and therefore it would not permanently affect the views from the roadway. Though historic buildings are within 1/4 mile of the replacement pipeline segment route in Martinez, construction of the replacement segment would not likely have any effect on nearby historic buildings. The potential for the project to substantially damage scenic resources, including trees and rock outcroppings along Carquinez Straight Scenic Drive, is similar to the potential to substantially affect a scenic vista. Construction activities could have a temporary effect on some resources that are considered scenic resources by people living in or visiting the area, especially the vegetation that currently covers or adjoins the 5,500-foot replacement pipeline segment route.

Impact 2.A-2: Vegetation removal, construction activity, and installation of the proposed 5,500-foot replacement pipeline segment in Martinez could affect local scenic resources in the vicinity of the construction activities. This would be less than significant impact with implementation of Mitigation Measure 2.A-2.

Mitigation Measure 2.A-2: Implement Mitigation Measures 2.A-1a and 2.A-1b.

**Significance After Mitigation:** Less than significant.

c) The Pipeline (most of which is located below-ground) travels through a wide variety of terrain and development, with either lush vegetation or developed infrastructure lining the route. Much of the route is within Union Pacific Railroad or road right-of-way, immediately adjacent or under railroad tracks or city streets. Minor maintenance activities along this route would not be expected to have a substantial negative effect on the visual character or quality of the Pipeline route. The potential for the construction of the 5,500-foot replacement pipeline segment in Martinez to substantially degrade the visual quality and character of the area is similar to the potential to damage scenic resources or scenic vistas. The planned route for the 5,500-foot replacement section borders parklands and other important scenic resources, with lush vegetation being the primary visual character for park visitors. With proper construction and restoration techniques, the underground replacement pipeline segment would not substantially degrade the visual character or quality of the area, as the pipeline would not be visible to people visiting or living in the area. A potential exception would be the few aboveground components, such as valve stations, that would be viewable where no such components currently exist. With proper shielding, exterior treatment, and placement of

these new above-ground components, the project would likely not substantially degrade the visual character or quality of the project area.

Impact 2.A-3: Vegetation removal, construction activity, and installation of the proposed 5,500-foot replacement section in Martinez could degrade the existing visual character and quality of the project area. This would be a less than significant impact with implementation of Mitigation Measure 2.A-3.

Mitigation Measure 2.A-3: Implement Mitigation Measures 2.A-1a and 2.A-1b.

**Significance After Mitigation:** Less than significant.

d) Operation of the existing Pipeline and construction of the 5,500-foot replacement pipeline segment would not introduce new lighting into the area. Therefore, there is no potential for the project to create a new source of substantial light or glare which would adversely affect day or nighttime views in the area.

# REFERENCES – Aesthetics

City of Hercules, City of Hercules General Plan, 1998.

City of Martinez, City of Martinez General Plan, amended January 1995.

City of Pinole, City of Pinole General Plan, 1995.

City of Pittsburg, City of Pittsburg General Plan, October 2004.

City of Richmond, City of Richmond General Plan, 1994.

Contra Costa County, Contra Costa County General Plan 1995 – 2010, July 1996.

Dowswell, David, City Planner, City of Pinole Planning Department, personal communication, March 7, 2001.

Olsen, Brad, Environmental Programs Manager, East Bay Regional Park District, personal communication, October 12, 2004.

Pacific Gas and Electric Company (PG&E), Supplement to Proponents Environmental Assessment to Establish Market Value for and Sell its Richmond-to-Pittsburg Fuel Oil Pipeline and Hercules Pump Station Pursuant to Public Utilities code Section 367 (B) and 851. Application Number 00-05-035, May 2004.

Issue	s (and	d Supporting Information Sources):	Potentially Significant Impact	Potentially Significant Unless Mitigation Incorporated	Less Than Significant Impact	No Impact
В.	dete are refe Site Cal moo	ermining whether impacts to agricultural resources significant environmental effects, lead agencies may be to the California Agricultural Land Evaluation and e Assessment Model (1997) prepared by the ifornia Department of Conservation as an optional del to use in assessing impacts on agriculture and mland. Would the project:				
	a)	Convert Prime Farmland, Unique Farmland, or Farmland of Statewide Importance (Farmland), as shown on the maps prepared pursuant to the Farmland Mapping and Monitoring Program of the California Resources Agency, to non-agricultural use?				
	b)	Conflict with existing zoning for agricultural use, or a Williamson Act contract?				
	c)	Involve other changes in the existing environment which, due to their location or nature, could result in conversion of Farmland, to non-agricultural use?				

### **SETTING**

### REGIONAL SETTING

Contra Costa County is comprised of 470,400 acres, with over half (254,445) of these acres allocated to farmlands and harvested cropland. In 1999, the total gross value of agricultural products and crops reached \$86,693,780, a decline of \$71,470 compared to 1998 (Contra Costa County, 1996). Contra Costa County, like many others in California, has experienced a decline in the amount of agricultural land, due to such factors as urban encroachment.

### PROJECT SETTING

From a historical standpoint, local agricultural operations adjacent to the Pipeline alignment have been replaced with new residential and industrial development. The California Department of Conservation's Farmland Mapping and Monitoring Program inventoried agricultural resources acreage in 1998. According to the 1998 map, the alignment does not intersect with any Prime Farmland, Farmland of Local Importance, or Unique Farmland. A small portion of land to the east of the Hercules Pump Station, although not part of the Pump Station property, is designated as *Farmland of Statewide Importance* (California Department of Conservation, 1998). These lands are not intersected by the actual Pipeline alignment.

The majority of the Pipeline lies within the Union Pacific Railroad right-of-way, where several utility lines also exist. Land adjacent to this easement is primarily residential, commercial, and industrial. In Martinez, a four-mile segment of the Pipeline is adjacent to, but does not cross, the

B. AGRICULTURAL RESOURCES

Briones Hill Agricultural Preserve, which is currently under a Williamson Act contract. At higher elevations (not adjacent to the Pipeline), land is primarily used for grazing. North Richmond has some areas adjacent to the Pipeline that are used for nursery crops (e.g., flowers, house plants, shrubs, and Christmas trees) grown in mainly greenhouse settings (PG&E, 2004).

The Pipeline originates within the city of Richmond immediately adjacent to the General Chemical facility within the Union Pacific Railroad right-of-way. Land uses adjacent to the 100-foot Union Pacific Railroad right-of-way are primarily designated for light industrial and residential uses. Light industrial zoning designations within Richmond, including areas between Parchester and North Richmond, allow for commercial nurseries with aboveground containment (City of Richmond, 1994). Any agriculturally-related uses within the light industrial zone are considered an interim land use according to the policies contained within the Richmond General Plan Open Space and Conservation Element.

The North Richmond Shoreline Specific Plan Environmental Impact Report refers to a 50-acre parcel consisting of dry cultivated pasture south of Rheem Creek and west of the Union Pacific Railroad right-of-way (PG&E, 2004). According to the document, agricultural activities on the property were not a viable economic use at that time. Subsequent aerial photograph interpretation revealed that this land is currently used for nursery crops with some small vacant areas. The remaining alignment of the Pipeline within the city of Richmond encompasses several regional shorelines, devoted primarily to open space use.

Within the cities of Pinole and Hercules, there are minor agricultural operations that involve seasonal livestock grazing (City of Hercules, 1998 and City of Pinole, 1995). Properties that contain these uses are not traversed by the Pipeline alignment. The Briones Hills Agricultural Preserve is located south of the Pipeline alignment, east of Crockett, and west of the city of Martinez. The preserve was created to maintain open space for agricultural, grazing, and parkland use (PG&E, 2004). After review of aerial photographs for this portion of the alignment, no signs of current agricultural uses were observed within the preserve in areas adjacent to the pipeline alignment.

The 5,500-foot replacement pipeline segment in Martinez traverses through an urban environment and would not traverse any lands facilitating agricultural operations. The remaining portion of the alignment travels to the east and parallels the Union Pacific Railroad right-of-way in the city of Pittsburg. This entire section of the alignment passes through mainly low-lying shoreline areas, which contain no existing agricultural operations. The majority of the agricultural uses that lie within Contra Costa County are located to the east of Antioch (Contra Costa County, 1996) and are a considerable distance outside of the pipeline corridor.

# REGULATORY SETTING

### CALIFORNIA LAND CONSERVATION ACT

Under the provisions of the Williamson Act (California Land Conservation Act 1965, Section 51200), landowners contract with the County to maintain agricultural or open space use of their lands in return for reduced property tax assessment. The contract is self-renewing and the landowner may notify the County at any time of intent to withdraw the land from its preserve status. Withdraw involves a ten-year period of tax adjustment to full market value before protected open space can be converted to urban uses. Consequently, land under a Williamson Act contract can be in either a renewable or nonrenewable status. Lands with a nonrenewable status indicate the farmer has withdrawn from its Williamson Act contract and is waiting for a period of tax adjustment for the land to reach its full market value. Nonrenewable lands are candidates for potential urbanization within the next ten years.

### FARMLAND MAPPING AND MONITORING PROGRAM

The California Department of Conservation, under the Division of Land Resource Protection, has set up the Farmland Mapping and Monitoring Program (FMMP) which monitors the conversion of the state's farmland to and from agricultural use. The map series identifies eight classifications and uses a minimum mapping unit size of 10 acres. The program also produces a biannual report on the amount of land converted from agricultural to non-agricultural use. The program maintains an inventory of state agricultural land and updates its Important Farmland Series Maps every two years. The FMMP is an informational service only and does not constitute state regulation of local land use decisions (California Department of Conservation, 2004). Four categories of farmland are designated by the FMMP: [1] *Prime Farmland*, [2] *Farmland of Statewide Importance*, [3] *Unique Farmland*, and [4] *Farmland of Local Importance*. All of the above categories of farmland are considered valuable and any conversion of land within these categories is typically considered to be an adverse impact. As indicated in the 1998 FMMP Map, the pipeline alignment does not pass through any areas designated as *Prime Farmland*, *Farmland of Statewide Importance*, *Unique Farmland*, or *Farmland of Local Importance* (California Department of Conservation, 1998).

# CONTRA COSTA COUNTY

The Contra Costa County General Plan Conservation Element provides the framework for preserving the remaining agricultural lands that reside within the County. The following policies are contained within the Agriculture Section of the Conservation Element and dictate uses that are permitted on agriculturally-designated lands:

• <u>Policy 8-29</u>: Large contiguous areas of the County should be encouraged to remain in agricultural production, as long as economically viable.

- <u>Policy 8-30</u>: In order to reduce adverse impacts on agricultural and environmental values, and to reduce urban costs to taxpayers, the County shall not designate land located outside the Urban Limit Line for an urban land use.
- <u>Policy 8-31</u>: Urban development in the future shall take place within the Urban Limit Line and areas designated by this plan for urban growth.
- <u>Policy 8-32</u>: Agriculture shall be protected to assure a balance in land use. The policies of Measure C 1990 shall be enforced.
- <u>Policy 8-33</u>: The County will encourage agriculture to continue operating adjacent to developing urban areas.
- <u>Policy 8-34</u>: Urban developments shall be required to establish effective buffers between them and land planned for agricultural uses.
- Policy 8-35: Residents in or near agricultural areas shall be informed and educated regarding the potential nuisances and hazards associated with nearby agricultural practices.
- <u>Policy 8-36</u>: Agriculture shall be protected from nuisance complaints from non-agricultural land uses.
- <u>Policy 8-37</u>: The use of toxic and nutritive chemicals by agricultural operators shall be minimized.
- <u>Policy 8-38</u>: Agricultural operations shall be protected and enhanced through encouragement of Williamson Act contracts to retain designated areas in agricultural use.
- <u>Policy 8-39</u>: A full range of agriculturally related uses shall be allowed and encouraged in agricultural areas.
- Policy 8-40: A 4-acre minimum parcel size for prime productive agricultural land
  (Class I and II Soils per SCS and Use Capability Classification) shall be established by
  the County for land outside the designated Urban Unit line. To the extent feasible, the
  County shall enter into preservation agreements with cities in the County designed to
  preserve land for agriculture.

# AGRICULTURAL RESOURCES IMPACTS DISCUSSION

a-c) As discussed in the Regulatory Setting, the Pipeline does not traverse any areas designated as *Prime Farmland*, *Farmland of Statewide Importance*, *Unique Farmland*, or *Farmland of Local Importance*. Therefore, the proposed valuation and transfer of the Pipeline would not result in a subsequent conversion of Farmland as shown on maps prepared pursuant to the Farmland Mapping and Monitoring Program, to non-agricultural

use. Additionally, the construction of the 5,500-foot replacement pipeline segment in Martinez would occur within the Martinez Regional Shoreline Park, which is used as open space. Therefore, construction and operation of the new 5,500-foot replacement pipeline segment would not result in conversion of farmland to non-agricultural use. As a result, there would be no impact related to conversion of any agricultural lands.

In Martinez, a four-mile segment of the pipeline is adjacent to, but does not cross, the Briones Hill Agricultural Preserve, which is currently under a Williamson Act contract. Operations in the past have not conflicted with the current use, and therefore, it is assumed that the continued operation of the Pipeline in this general vicinity would not conflict with the existing agricultural zoning designation, or Williamson Act contract. As a result, there would be no impact and per County Policy 8-33 agriculture will continue to operate in areas adjacent to urban uses.

# REFERENCES – Agricultural Resources

California Department of Conservation, <a href="http://www.consrv.ca.gov/DLRP/fmmp/">http://www.consrv.ca.gov/DLRP/fmmp/</a>, accessed October 20, 2004.

California Department of Conservation, Farmland Designation Map for Contra Costa County, 1998.

Contra Costa County, Contra Costa County General Plan 1995-2010, 1996.

City of Richmond, City of Richmond General Plan, 1994.

Pacific Gas and Electric Company, Supplement to Proponents Environmental Assessment to Establish Market Value for and Sell its Richmond-to-Pittsburg Fuel Oil Pipeline and Hercules Pump Station Pursuant to Public Utilities code Section 367 (B) and 851. Application Number 00-05-035, May 2004.

City of Hercules, City of Hercules General Plan, 1998.

City of Pinole, City of Pinole General Plan, 1995.

Issue	es (an	d Supporting Information Sources):	Potentially Significant Impact	Potentially Significant Unless Mitigation Incorporated	Less Than Significant Impact	No Impact
C.	crit ma reli	R QUALITY: Where available, the significance teria established by the applicable air quality nagement or air pollution control district may be ted upon to make the following determinations. could the project:				
	a)	Conflict with or obstruct implementation of the applicable air quality plan?				
	b)	Violate any air quality standard or contribute substantially to an existing or projected air quality violation?				
	c)	Result in a cumulatively considerable net increase of any criteria pollutant for which the project region is non-attainment under an applicable federal or state ambient air quality standard (including releasing emissions which exceed quantitative thresholds for ozone precursors)?				
	d)	Expose sensitive receptors to substantial pollutant concentrations?				
	e)	Create objectionable odors affecting a substantial number of people?				

# **SETTING**

The Pipeline and the Hercules Pump Station are located in Contra Costa County, which is under the jurisdiction of the Bay Area Air Quality Management District (BAAQMD). The Pipeline is located within the San Francisco Bay Area Air Basin (Basin). The Basin covers all or part of the nine counties in the San Francisco Bay region and the airshed has been designated by the California Air Resources Board (CARB) as nonattainment for the Federal and State ambient air ozone standards, as well as nonattainment of the state PM-10 standard. Most of the rest of California also does not meet the state PM-10 standard. The Basin has been designated as attainment or unclassified for State and Federal standards for the other criteria pollutants: carbon monoxide, nitrogen dioxide, sulfur dioxide, and lead. Ambient air measurements over the past five years (1999 to 2003) at five monitoring stations in Contra Costa County¹ have shown occasional exceedances of the State and Federal ozone standards and of the State PM-10 standard.

<sup>&</sup>lt;sup>1</sup> San Pablo, Concord, Crockett, Martinez, and Pittsburg BAAQMD monitoring stations.

# REGULATORY SETTING

# U.S. ENVIRONMENTAL PROTECTION AGENCY / CALIFORNIA AIR RESOURCES BOARD / BAY AREA AIR QUALITY MANAGEMENT DISTRICT

U.S. EPA is responsible for implementing the myriad programs established under the Clean Air Act (CAA) which include establishing and reviewing the National Ambient Air Quality Standards (NAAQS) and judging the adequacy of State Implementation Plans (SIP), but has delegated the authority to implement many of the federal programs to the states while retaining an oversight role to ensure that the programs continue to be implemented. CARB, the State's air quality management agency, is responsible for establishing and reviewing the state ambient air quality standards, compiling the California SIP and securing approval of that plan from U.S. EPA, and identifying toxic air contaminants. CARB also oversees the activities of air quality management districts, which are organized at the county or regional level. As a general matter, U.S. EPA and CARB regulate emissions from mobile sources (e.g., vehicles and trains) and the air districts (e.g., BAAQMD) regulate emissions from stationary sources associated with industrial and commercial activities.

### **CLEAN AIR ACT**

Under the federal CAA Amendments of 1990, federal agencies must determine a project's conformity with the SIP before taking any action. Conformity with the SIP is defined in the CAA Amendment as conformity with the SIP's purpose of eliminating or reducing the severity and number of violations of the NAAQS and achieving expeditious attainment of such standards. The General Conformity Rule (40 CFR 93.150) applies to general projects in areas designated "non-attainment" or "maintenance" and covers direct and indirect emissions of criteria air pollutants or their precursors that are caused by a federal action, are reasonably foreseeable, and can practicably be controlled by the federal agency through its continuing program responsibility. However, the requirements of the General Conformity Rule do not apply if the federal action would result in a *de minimis* increase in emissions. Within the Bay Area Air Basin, these *de minimis* thresholds are 100 tons per year of O<sub>3</sub> precursors (ROG and NOx) and CO, equivalent to 548 pounds per day.

# AIR QUALITY IMPACT DISCUSSION

The sale of the Pipeline is based on its current CPUC-approved use as modified by this proposed project, to restrict the products that could be transported in the Pipeline to crude oils, black oils, and refined petroleum products,. Air quality impacts are discussed below for the construction of the 5,500-foot replacement pipeline segment and operation of the Pipeline. Potential air quality impacts that could result from the demolition and removal of the Pump Station will be considered in a future CEQA document prepared by the City of Hercules as part of its review of SCVHG's application to develop the Pump Station property. After the Pump Station is demolished, environmental site remediation would likely occur under the regulatory oversight of DTSC. The

City of Hercules will conduct a separate CEQA review for proposed future development of the Pump Station property when an application is made by SCVHG.

- a) The proposed project would not conflict with or obstruct the implementation of air quality plans in the BAAQMD since all permitted air pollution emission sources would no longer be operated. Additionally the 2000 BAAQMD Clean Air Plan (CAP) for the region already includes these permitted emission sources from the Pump Station and therefore the project would not conflict with the BAAQMD CAP. Operation of the Pipeline with the same or similar products that it had been historically used for would not result in significant air emissions.
- b) During construction of the 5,500-foot replacement pipeline segment in Martinez, there would be a temporary increase in the following criteria pollutant emissions:
  - PM-10 fugitive dust emissions during clearing, boring, and trenching operations
  - Exhaust emissions from construction equipment, including the criteria pollutants carbon monoxide, sulfur dioxide, nitrogen oxides, and PM-10

Fugitive dust emissions from construction activities would cause increases in ambient air particulate matter concentrations at receptors near the Pipeline. Construction dust is composed primarily of large particles that settle out of the atmosphere with increasing distance from the source. In general, construction dust would result in more of a nuisance than a health hazard. About 1/3 of the dust generated by construction activities consists of smaller size particles (PM-10) in the range that can be inhaled by humans, although these particles are generally inert. Persons with respiratory diseases who may be immediately downwind of the construction activities could be sensitive to this dust. Therefore, the short-term PM-10 air quality impacts from fugitive dust during construction would be significant unless mitigation measures prescribed by BAAQMD are implemented.

Although exhaust emissions from construction vehicles are much lower than fugitive dust emissions, some of them (NOx and VOCs) contribute to the formation of ozone, a nonattainment pollutant, and fine particulate matter from exhaust emissions would contribute to ambient air PM-10 levels. Thus, short-term ozone impacts would be significant, and PM-10 impacts would be significant at locations near the construction site unless mitigation measures are adopted to reduce exhaust emissions.

Impact 2.C-1: Emissions from construction-related activities would result in a temporary increase in local particulate matter concentrations. This would be a less than significant impact with implementation of Mitigation Measure 2.C-1.

Mitigation Measure 2.C-1: SPBPC shall implement the following fugitive dust control and emissions reduction measures during construction of the 5,500-

foot replacement pipeline segment. BAAQMD requires the following measures to ensure that construction impacts are less than significant:

- Construction areas, unpaved access roads, and staging areas shall be watered at least twice daily during dry weather, or soil stabilizers shall be applied during active work.
- Trucks hauling soil and other loose material shall either be covered, have at least two feet of freeboard, or be sprayed with water prior to arriving and departing from the construction site.
- Construction vehicles shall use paved roads to access the construction site wherever possible.
- Vehicle speeds shall be limited to 15 mph on unpaved roads and construction areas, or as required to control dust.
- Paved access roads, parking areas, and staging areas at construction sites and streets shall be cleaned daily with water sweepers if excessive soil material is carried onto adjacent public streets.
- A carpooling strategy shall be implemented for construction workers prior to commencing construction (during construction worker orientation and training).
- Vehicles used in construction activities shall be tuned per the manufacturer's recommended maintenance schedule.
- Vehicle idling time shall be minimized whenever possible.

The CPUC mitigation monitor shall monitor compliance with these measures during construction.

**Significance After Mitigation:** Less than significant.

Under the proposed project, SPBPC would abandon the Hercules Pump Station, which is the only portion of the existing Assets that generates measurable air pollutant emissions. In the future to return the Pipeline to full operation, SPBPC would need to locate and install a new pump station, as explained in Section 1, *Project Description*. It is not known at this time where or when this new installation would occur. However, installation of a new future pump station would be subject to additional environmental review and a require BAAQMD permit to operate.

c) Future operation of the Pipeline would not result in a significant cumulatively considerable increase of any criteria pollutant emission for which the region is in nonattainment as the enclosed Pipeline has no direct emissions to the atmosphere. To return the Pipeline to full operation, SPBPC would need to locate and install a new pump

C. AIR OUALITY

station, as explained in Section 1, *Project Description*. It is not known at this time where or when this new installation would occur and this new future pump station would be subject to additional environmental review as it would require BAAQMD permit to operate.

Emissions from construction-related activities would result in a temporary cumulatively considerable increase in NOx and PM-10 emissions, which are the principal contributors to ozone. Please see Table 2.Q-1 in Section 2.Q, *Mandatory Findings of Significance* for a list of cumulative projects.

Impact 2.C-2: Emissions from construction-related activities would result in a temporary cumulatively considerable increase in local NOx and PM-10 emissions. The increase would be reduced to less than cumulatively considerable with implementation of Mitigation Measure 2.C-2

Mitigation Measure 2.C-2: Implement Mitigation Measure 2.C-1

Significance After Mitigation: Less than significant.

d, e) When SPBPC returns the Pipeline to normal operations it is unlikely that the Pipeline would expose sensitive receptors to substantial pollutant concentrations or create objectionable odors that would affect a substantial number of people as there are no emissions or odors from the enclosed Pipeline. When SPBPC applies to construct and operate a future pump station, an additional CEQA review would be required and the BAAQMD will likely require that the future pump station be permitted and operated according to district rules for minimizing objectionable odors and controlling pollutant emissions.

# REFERENCES – Air Quality

Bay Area Air Quality Management District, Bay Area 2000 Clean Air Plan, December 2000.

Issue	es (and	d Supporting Information Sources):	Potentially Significant Impact	Potentially Significant Unless Mitigation Incorporated	Less Than Significant Impact	No Impact
D.		OLOGICAL RESOURCES: ould the project:				
	a)	Have a substantial adverse effect, either directly or through habitat modifications, on any species identified as a candidate, sensitive, or special-status species in local or regional plans, policies, or regulations, or by the California Department of Fish and Game or U.S. Fish and Wildlife Service?				
	b)	Have a substantial adverse effect on any riparian habitat or other sensitive natural community identified in local or regional plans, policies, regulations or by the California Department of Fish and Game or U.S. Fish and Wildlife Service?				
	c)	Have a substantial adverse effect on federally protected wetlands as defined by Section 404 of the Clean Water Act (including, but not limited to, marsh, vernal pool, coastal, etc.) through direct removal, filling, hydrological interruption, or other means?				
	d)	Interfere substantially with the movement of any native resident or migratory fish or wildlife species or with established native resident or migratory wildlife corridors, or impede the use of native wildlife nursery sites?				
	e)	Conflict with any local policies or ordinances protecting biological resources, such as a tree preservation policy or ordinance?				
	f)	Conflict with the provisions of an adopted Habitat Conservation Plan, Natural Community Conservation Plan, or other approved local, regional, or state habitat conservation plan?				

## INTRODUCTION

This section describes the biological resources on the project site and evaluates the potential impacts of the proposed project on those resources.

This section focuses on the biological resources within and adjacent to the proposed 5,500-foot replacement segment where construction activities will occur. The biological resources present, or likely present, on the project site were determined from biological reconnaissance surveys conducted by ESA biologists in February 2001 and September 2004 at the Hercules Pump Station and along the 5,500-foot replacement pipeline segment within the city of Martinez and a review of a list of plant and animal species of concern for the project region provided by the U.S. Fish and Wildlife Service (USFWS) Endangered Species Office (USFWS, 2004). In addition, ESA conducted searches of the California Department of Fish and Game (CDFG) California Natural Diversity Data Base (CNDDB) and the California Native Plant Society's (CNPS) Electronic

Inventory (CDFG, 2004; CNPS, 2004) for the U.S. Geological Survey (USGS) 7.5-minute quadrangles located within the project area.

#### SETTING

#### **PUMP STATION**

The site of the 44.2-acre Hercules Pump Station is relatively remote, though in a generally highly developed area. Its immediate surroundings include an Interstate highway right-of-way, grazed pastureland, and low-density commercial and industrial development. The Hercules Pump Station includes several buildings and large storage tanks, roadways and parking, and a considerable area of open space vegetated with mostly non-native grasses and trees. Part of the open lands includes a large grassed hill, artificially constructed to shield the tanks from potential visual impacts. Two small retention ponds are located on the property. The property abuts a small stream adjacent to Interstate Highway 80.

The Pump Station is completely fenced with access limited only to station personnel. Open lands on the property offer habitat for a variety of semi-urban wildlife. A site visit by ESA staff in February 2001 revealed evidence of raptor use of the area. A large nest, potentially belonging to a raptor, was observed on one of the large storage tanks on the property. Several airborne raptors, probably red-tailed hawks (*Buteo jamaicensis*), were observed overhead. The widely spaced trees within the property's grasslands provide ideal raptor foraging opportunities, while the relatively unused grasslands provide an abundance of small mammals as valuable raptor prey.

The retention ponds and adjacent stream provide some limited riparian and wetland habitat and may be considered jurisdictional by the Corps and/or CDFG<sup>1</sup>. The retention ponds have developed some wetland vegetation, but water retention is of short duration and there is no other aquatic value to these ponds. The stream seems to be perennial and has good riparian habitat. Upon leaving the property, however, this stream is artificially channelized through developed property and offers little or no aquatic habitat to wildlife.

## **PIPELINE**

The Pipeline corridor generally follows along the shorelines of San Pablo Bay, Carquinez Strait, and Suisun Bay. The Pipeline is mostly located underground with the exception of several above ground valve stations such as the Pump Station and a small valve station east of Martinez. Properties adjacent to this easement consist primarily of open parkland, residential, commercial,

Pacific Gas & Electric Company Richmond-to-Pittsburg Pipeline Divestiture (Application Nos. 00-05-035 and 00-12-008) Final Mitigated Negative Declaration

Section 10 of the Rivers and Harbors Act and Section 404 of the Clean Water Act give the Corps jurisdiction and regulatory authority over wetlands and water-associated habitats. Under Sections 1600-1607 of the California Department of Fish and Game Code, CDFG regulates activities that would alter the flow, bed, channel, or bank of streams and lakes. Construction activities within the jurisdiction of the Corps and CDFG would require a permit from those agencies. See Regulatory Setting below for further discussion of regulations applicable to the project

and industrial land uses. The biological environment adjacent to the 35-mile long Pipeline corridor can be characterized in three segments:

- The approximately 15-mile long portion from Richmond to Crockett is within highly developed commercial and industrial land between Interstate Highway 80 and San Pablo Bay. This portion includes the Pump Station in Hercules. The lands surrounding this portion of the Pipeline offer little or no value to biological resources. There is little undeveloped habitat along this corridor with the exception of the Pump Station itself described above.
- An approximately 10-mile long portion from Crockett to Martinez passes through largely inaccessible, undeveloped shoreline. This portion follows the railway easement along Carquinez Strait. Above the shoreline are relatively steep grassed slopes up into hilly, open pasture and parklands. Much of this area is within the Carquinez Strait Shoreline Park, part of the East Bay Regional Park. This land is largely undeveloped grassland, interspersed with native trees characteristic of undeveloped areas of the hills surrounding the San Francisco Bay area. Most of these lands are devoted to parkland activities or are grazed with cattle. These lands provide substantial value for biological resources including several special status plant and animal species. This area is valuable habitat for special status raptors including Swainson's hawk (Buteo swansoni), bald eagle (Haliaeetus leucocephalus), and northern harrier (Circus cyaneus). Carquinez Strait, which the Pipeline corridor parallels in this area, is an important aquatic resource for a variety of species. As the passage for the Central Valley drainage, 40% of all precipitation in the State of California passes through this channel. Several special status migratory fishes, including steelhead (Oncorhynchus mykiss) and Chinook salmon (Oncorhynchus tshawytscha), use this corridor for passage to and from spawning areas in the Central Valley rivers and streams.
- An approximately 10-mile long section from Martinez, eastward to Pittsburg continues
  through low-lying lands adjacent to Suisun Bay. Most of this corridor is located in wetlands.
  The pipeline replacement section, described in greater detail below, occurs at the beginning
  of this section. A description of the habitat for the replacement section, given below, also
  characterizes the general setting of this pipeline section.

### 5,500-FOOT REPLACEMENT PIPELINE SEGMENT

To restore the Pipeline to full operation, installation a new 5,500-foot replacement pipeline segment would be required along the southern perimeter of a portion of the Martinez Shoreline Park to replace a 4,000-foot isolated segment of the Pipeline. The Park at this location encompasses the confluence of Alhambra Creek with Suisun Bay. Marsh restoration activities within the Park, including widening of Alhambra Creek to create a flood terrace and restore the wetlands to full tidal influence, were completed in 2001 and habitat monitoring within the restored areas has been ongoing (Olson, 2004).

Within the project area, Alhambra Creek is surrounded by residential and industrial development to the west, south, and east. A thin band of non-native grasses and other ruderal upland plant species lies between the wetlands of Alhambra Creek and the adjacent development. Downstream of the project area, Alhambra Creek widens as it flows through the salt marshes of Martinez Shoreline Park. Upstream of the project area, the creek passes through downtown Martinez and is highly channelized with vertical stone and concrete banks. Alhambra Creek is tidally influenced and supports both brackish emergent marsh and salt marsh habitats within the project area. Cattails (Typha sp.) and rushes (Scirpus sp.) are the dominant wetland species in the upper marsh zone along the banks and within the upstream reach of the creek adjacent to the railroad bridge crossing. The lower marsh zone includes salt-tolerant species such as cordgrass (Spartina sp.) and patches of pickleweed (Salicornia virginica) on the restored mud flats along the eastern side of the creek. This habitat is protected by several federal and state laws and regulations described below, as well as the conservation policies associated with the Park, such as the 1997 East Bay Regional Park District Master Plan (EBRPD, 1996). Both brackish emergent marsh and salt marsh communities are considered sensitive by CDFG because of historic and continuing loss of wetland habitats from agricultural conversion, urbanization, and flood control development, and because of they provide habitat for several special status species.

The band of emergent marsh vegetation along Alhambra Creek within the project area provides nesting and foraging opportunities and cover for water bird species and small mammals, including mallard (Anas platyrhynchos), green-winged teal (Anas crecca), great egret (Ardea alba), marsh wren (Cistothorus palustris), song sparrow (Melospiza melodia), red-winged blackbird (Agelaius phoeniceus), raccoon (Procyon lotor), and California vole (Microtus californicus). Extensive salt marsh with high wildlife habitat value is located downstream of the project area within the Park. Raptors that are typical of Bay Area salt marsh habitats include northern harrier, red-tailed hawk, and American kestrel (Falco sparverius). Migratory shorebirds that forage in the mudflats of Alhambra Creek during low tide include black-necked stilt (Himantopus mexicanus), American avocet (Recurvirostra americana), and marbled godwit (Limosa fedoa). During high tides, ducks that may be found in salt marsh environments include northern shoveler (Anas clypeata), American wigeon (Anas americana), northern pintail (Anas acuta), gadwall (Anas strepera), and canvasback (Aythya valisineria). In and among the pickleweed, salt marsh harvest mice (*Reithrodontomys raviventris*), and salt marsh wandering shrew (Sorex vagrans halicoetes) may occur in areas with high quality emergent wetlands and adjacent upland environs. Other common mammals in salt marsh habitats include house mouse (Mus musculus) and black-tailed jackrabbit (Lepus californicus).

East of Alhambra Creek, the project area includes a cleared unvegetated corridor between industrial development to the south and eucalyptus trees and salt marsh to the north. The eastern portion of the project area through the Park includes paved areas, and ornamental landscaping with some native coast live oaks (*Quercus agrifolia*) along the southern Park boundary. The Pipeline corridor crosses an unnamed tributary to Alhambra Creek near Di Maggio Way. This drainage supports freshwater emergent marsh dominated by cattails and willow riparian habitat.

Riparian habitats support an abundant assortment of common reptiles and amphibians that feed on plants and the abundant terrestrial and aquatic invertebrates. Resident and migratory birds found in riparian habitats include song sparrow, spotted towhee (*Pipilo maculates*), yellowrumped warbler (*Dendroica coronata*), and white-crowned sparrow (*Zonotrichia leucophrys*). Scrub jays (*Aphelocoma californica*) and black phoebe (*Sayornis nigricans*) also forage extensively in riparian forest habitats. Mammals such as western harvest mouse (*Reinthrodontomys megalotis*), deer mouse (*Peromyscus maniculatus*), opossum (*Didelphis virginiana*), and raccoon also utilize streamside habitats for nesting and foraging. Raptors that nest in riparian habitats and ornamental trees include red-tailed hawk, sharp-shinned hawk (*Accipiter striatus*), Cooper's hawk (*Accipiter cooperii*), white-tailed kite (*Elanus leucurus*).

## SPECIAL-STATUS SPECIES

Several species known to occur in the vicinity of the 5,500-foot replacement pipeline segment are protected pursuant to federal and/or State endangered species laws, or have been designated as Species of Concern by the USFWS or Species of Special Concern by the CDFG. In addition, CEQA Guidelines Section 15380(b) provides a definition of rare, endangered, or threatened species that are not included in any listing.<sup>2</sup> Species recognized under these terms are collectively referred to as "special-status species." For purposes of this Initial Study, special-status species include:

- Plant and animal species designated as rare, threatened or endangered under the federal or State endangered species acts;
- Species that are candidates for listing under either federal or State law;
- Species designated by the USFWS as Species of Concern or by CDFG as Species of Special Concern;
- Species protected by the federal Migratory Bird Treaty Act (16 U.S.C. 703-711);
- Bald and golden eagles protected by the federal Bald Eagle Protection Act (16 U.S.C. 668);
   and
- Species such as candidate species that may be considered rare or endangered pursuant to Section 15380(b) of the CEQA Guidelines.

Fifty-four special-status plant and wildlife species are known to occur in the project region (see Appendix A) and were evaluated for their potential to occur within the 5,500-foot replacement pipeline segment. Based on a review of known occurrences of these species (CDFG, 2004; CNPS, 2004), the project site was determined to provide potential habitat for 40 special-status species described below. Although, in general, the Pipeline corridor could provide habitat for the special-status species described below, the narrow 5,500-foot replacement pipeline corridor

For example, vascular plants listed as rare or endangered or as List 1 or 2 by the CNPS are considered to meet Section 15380(b).

crosses Alhambra Creek at the southern edge of the restored marsh and open reach of the creek – separating this habitat from industrial and transportation land uses. Marsh restoration activities have improved habitat quality along Alhambra Creek. However, the remaining portion of the pipeline replacement corridor is located on previously disturbed land with mostly non-native ornamental vegetation. As such, the value of the pipeline replacement corridor habitat for special-status species is lower than that of the expansive salt marsh to the north within Martinez Shoreline Park. Therefore, wildlife species would have a lower potential to use this area which is immediately adjacent to automobile roadways and parking, industrial buildings, and other developed property.

# **Special-Status Plant Species**

Brackish marsh and salt marsh habitats in the project area have the potential to support the following rare or endangered plant species: soft bird's beak (*Cordylanthus mollis* ssp. *mollis*), Mason's lilaeopsis (*Lilaeopsis masonii*), and California seablite (*Suaeda californica*). In addition, these areas and the Pipeline corridor also may support 13 non-listed special-status plant species listed in Appendix A. Prior to marsh restoration activities in 1999, plant surveys of the replacement pipeline project area were completed prior to marsh restoration activities in 1999 and did not identify any special-status plants within this area (Olson, 2004). However, special-status plant species historically occurring in this area, such as soft bird's beak, Mason's lilaeopsis, Suisun marsh aster (*Aster lentus*), delta tule pea (*Lathyrus jepsonii* var. *jepsonii*), Delta mudwort (*Limosella subulata*), California seablite (*Suaeda californica*), Point Reyes bird's beak (*Cordylanthus maritimus* ssp. *palustris*), rose-mallow (*Hibiscus lasiocarpus*), hairless popcornflower (*Plagiobothrys glaber*), saline clover (*Trifolium depauperatum* var. *hydrophilum*) have a low potential to occur along the replacement pipeline corridor within the restored marsh of Alhambra Creek.

## **Special-Status Fish Species**

Restoration activities within Alhambra Creek and its adjacent wetlands included creation of habitat for Delta smelt (*Hypomesus transpacificus*), Chinook salmon and other special-status fish species potentially occurring within the creek such as steelhead, Sacramento splittail (*Pogonichthys macrolepidotus*), green sturgeon (*Acipenser medirostris*), river lamprey (*Lampetra ayersi*), Pacific lamprey (*Lampetra tridentata*), and longfin smelt (*Spirinchus thaleichthys*). These species may spawn upstream of the project site and juvenile fish may occur within aquatic habitat in the project area. A small run of steelhead has been documented within Alhambra Creek within the last few years (Olson, 2004).

## **Special-Status Amphibian and Reptile Species**

Tidal influence results in high salinities within the downstream reach of Alhambra Creek and brackish conditions within the replacement pipeline project area. Salt-tolerant plant species such as cordgrass, pickleweed, and marsh gumplant (*Grindelia* sp.) grow in these areas. California

red-legged frogs (*Rana aurora draytonii*) are not expected within brackish or salt marsh habitat in the project area. However, this species has a low potential to occur within upstream reaches of Alhambra Creek and the unnamed drainage near Di Maggio Way. Alhambra Creek and the unnamed drainage have potential to support northwestern pond turtle (*Clemmys marmorata marmorata*) as well.

# **Special-Status Bird Species**

Alhambra Creek and its adjacent wetlands provide habitat for several special status bird species. California clapper rails (*Rallus longirostris obsoletus*) and California black rails (*Laterallus jamaicensis coturniculus*) nest and forage in tidal emergent marshes with pickleweed, cordgrass and bulrush. Surveys for these species were completed prior to marsh restoration activities in 1999 within the replacement pipeline project area and did not identify these species (Olson, 2004). However, restoration activities have increased brackish emergent marsh and salt marsh habitat within the replacement pipeline project site. In addition, high quality marsh habitat is located north of the project area within the Park. Thus, California black rail and California clapper rail may forage in the project area and have a low potential to nest within the project area as well.

Additional special-status bird species that may forage and nest in wetlands within the Park, the unnamed drainage, or at other wetland locations along the Pipeline alignment include: tricolored blackbird (*Agelaius tricolor*), short-eared owl (*Asio flammeus*), black tern (*Chlidonias niger*), northern harrier, saltmarsh common yellowthroat (*Geothlypis trichas sinuosa*), Suisun song sparrow (*Melospiza melodia maxillaris*), and long-billed curlew. An occurrence of California least tern (*Sterna antillarum browni*) is reported north of the Pipeline corridor near Pittsburg (PG&E, 2000). In addition, riparian habitat at the Pump Station and within the unnamed drainage, as well as oaks and ornamental trees within the Park have the potential to support nesting Cooper's hawk, sharp-shinned hawk, white-tailed kite and other raptors.

#### SPECIAL-STATUS MAMMAL SPECIES

Special status mammals with potential to occur within salt marsh habitat along Alhambra Creek in the replacement pipeline project area and along the Pipeline corridor include salt marsh harvest mouse, San Pablo vole (*Microtus californicus sanpabloensis*), Suisun ornate shrew (*Sorex ornatus sinuosus*), and salt marsh wandering shrew. Trapping surveys have identified a population of salt marsh harvest mice within pickleweed habitat along the east side of Alhambra Creek adjacent to the replacement pipeline alignment (Olson, 2004). The other three species have not been documented within the project area and trapping surveys did not identify these species. Thus, these species are considered to have a low potential for occurrence in the Pipeline corridor.

## **REGULATORY SETTING**

State and federal laws and regulations related to Biological Resources for the above-described Pipeline project include the following:

- The Federal Endangered Species Act (ESA) protects plant or animal species designated by the USFWS or NOAA Fisheries as either endangered or threatened. The current list of designated species protected by the ESA includes several species found in the area as noted above. Projects that may affect listed species are required to consult with the appropriate agency regarding potential adverse impacts and mitigation development. Several species potentially occurring in and around the replacement pipeline segment in Martinez are designated threatened or endangered and protected by the ESA. Actions that might affect any of these species would require consultation with and potentially securing of necessary permits from USFWS and/or NOAA Fisheries.
- The California Endangered Species Act (CESA) protects plant or animal species designated by the Fish and Game Commission as either endangered or threatened. The current list of designated species protected by CESA includes several species found in the area as noted above. Projects that may affect listed species are required to consult with the CDFG regarding potential adverse impacts and mitigation development. Several species potentially found in and around the replacement pipeline segment in Martinez are covered by CESA. Actions that might affect any of these species would require consultation with and potentially securing of any necessary permits from the CDFG.
- California Fish and Game Code Sections 1602 and 1603, also known as a Streambed
  Alteration Agreement, are administered by CDFG. This law requires any work within an
  area with a defined streambed to obtain a permit from CDFG. These permits generally
  protect the stream environment from unnecessary adverse impacts. Special consideration is
  given to potential impacts to special status species.
- The federal Coastal Zone Management Act protects all U.S. coastal areas from impacts. In the Project area, the San Francisco Bay Conservation and Development Commission (BCDC) has jurisdiction over all areas of San Francisco Bay subject to tidal action, and a shoreline band extending 100 feet inland. Installation of the new pipeline segment in Martinez along the tidally influenced Alhambra Creek would likely require a new BCDC permit.
- The California Native Plant Protection Act directs the CDFG to preserve, protect, and enhance endangered plants in the state. CDFG designates native plants as endangered or rare, and requires permits for collecting, transporting, or selling such plants. This law parallels CESA protection for endangered and threatened plant protection, and adds protection for plants that are also "rare." A survey for plants protected by this Act may be required before portions of the action are implemented.

- The Clean Water Act, Section 401 is administered, in the project area, by the San Francisco Bay Regional Water Quality Control Board (RWQCB Region 2). This Section requires a National Pollution Discharge Elimination System (NPDES) permit for any effluent discharge into San Pablo Bay, Carquinez Strait, and Suisun Bay. Proposed pipeline realignment in Martinez might require a NPDES permit if any material, such as drilling muds, might be discharged into the Alhambra Creek as part of the installation.
- The Clean Water Act, Section 404, (CWA) is administered by the US Army Corps of Engineers (COE) and is intended primarily to protect water resources. This act provides extensive protection to wetlands for both hydrologic and ecological functions. The replacement pipeline segment may require a permit from the COE because the pipeline replacement may fill wetlands within Alhambra Creek and an unnamed drainage. Application of the CWA requires that a project requiring CWA approval must also comply with all other relevant State and federal laws and regulations.
- The Migratory Bird Treaty Act regulates or prohibits taking, killing, possession of, or harm to migratory bird species listed in Title 50 CFR 10.13. This Act applies to birds that migrate through more than one country and is enforced by the USFWS. The Act was amended in 1972 to specify protection for migratory birds of prey (raptors). Section 3503.5 of the California Fish and Game Code also prohibits taking of raptors and their nests. Raptors found at the Pump Station and along the Pipeline route would be protected by this Act and the State Fish and Game Code.
- The Contra Costa County tree protection and preservation ordinance requires project applicants to apply for and obtain permits for damage, removal, or ground disturbance within the dripline of protected trees. Protected trees include 26 species of native trees measuring twenty inches or larger in circumference and located within unincorporated areas of the county or in areas designated in the county general plan for recreational purposes or open space.

## BIOLOGICAL RESOURCES IMPACT DISCUSSION

## CONTINUED OPERATION OF THE PIPELINE CORRIDOR

Pipeline Corridor continued operation would have less than significant impacts on biological resources. Although the pipeline corridor passes through substantial areas of federally protected wetlands with habitat for special-status species primarily in the Martinez to Pittsburg segment, its operation would not alter biological resources in those areas because it would not require removal, filling, or hydrological interruption, or other actions affecting those wetlands and the plant and wildlife species within them. Access to the Pipeline for routine maintenance would occur on railway easement and other established disturbed corridors and would not disturb natural habitat.

An accidental pipeline spill would have the potential to adversely impact biological resources through hazardous materials contamination of Alhambra Creek and other wetland and water resources in the project area. This contamination could result in wetland habitat loss and degradation, loss of wildlife breeding success, and direct mortality of special-status plant and wildlife species. However, the existing Pipeline has been subject to frequent maintenance and inspection. This includes using a smart pig every five years to detect and measure pipe-wall deterioration, and to hydro-statically test the line for possible leaks. According to PG&E, the most recent test using a smart pig, as well as the latest hydrostatic test, indicated that the Pipeline is sound and can be re-activated without the need for repair or modification. Although the evidence thus indicates that the Pipeline is safe to operate, the new owner, given CPUC approval, would have to conduct additional smart pig and hydrostatic testing prior to operation to ensure that the pipeline is sound. These results would have to be submitted to the State Fire Marshall for its review in considering a request for "Active Status."

To minimize any impacts of a possible pipeline leak, a leak detection system was incorporated into the system design. A possible leak would be detected through a loss in pressure, and remotely controlled isolation valves would respond rapidly to minimize oil loss. The isolation valves are inspected every six months to insure proper function. Existing shut-off valves nearest to Martinez are at Crockett approximately 0.5 mile east of the sugar plant along the railway and at the Shore Terminal station approximately mile east of the Shell Refinery. In addition, **Mitigation Measure 2.G-3** includes the installation of block valves along the pipeline at each end of Martinez Shoreline Park to protect Alhambra Creek and its associated wetlands from petroleum spill impacts. Therefore, there is a low probability for a spill to occur that could cause significant effects on biological resources and this potential impact is considered less than significant.

a)

## 5,500-FOOT REPLACEMENT PIPELINE SEGMENT

The 5,500-foot replacement pipeline segment in Martinez could result in significant impacts to special-status plant species discussed above (soft bird's beak, Mason's lilaeopsis, Suisun marsh aster, Delta tule pea, Delta mudwort, California seablite, Point Reyes bird's beak, rose-mallow, hairless popcorn-flower, and saline clover) and the following special-status wildlife species with potential to occur within the project area: Delta smelt, Chinook salmon, steelhead, Sacramento splittail, green sturgeon, river lamprey, Pacific lamprey, longfin smelt, California red-legged frog, northwestern pond turtle, California clapper rail, California black rail, tricolored blackbird, short-eared owl, black tern, northern harrier, saltmarsh common yellowthroat, Suisun song sparrow, long-billed curlew, and salt marsh harvest mouse. These species are protected by laws and regulations administered by CDFG and USFWS and NOAA Fisheries, including the federal and state ESA, and impacts to these species would be considered significant under CEQA.

The project has been designed to avoid disturbance to riparian and wetland habitat through the use of trenchless stream crossing techniques. Both Alhambra Creek and the unnamed drainage would be crossed using auger or directional boring techniques. Potential effects to special status species associated with wetland habitats may include the temporary removal of small areas of vegetation, direct mortality from equipment, entrapment in open trenches, and harassment due to noise or vibration. Project construction activities could potentially result in accidental discharges of toxic materials, such as diesel fuel, hydraulic fluid, and bentonite or other drilling fluids into adjacent wetland habitat, thereby affecting special-status plant and animal species and natural communities. In addition, tree removal, noise, and human disturbances from construction activities could cause nest abandonment and death of young or loss of reproductive potential at active special-status bird nests located in the project area.

Although the likelihood of impacts to species or habitat exists, the extent of the effect would not likely be substantial. The 5,500-foot replacement pipeline segment is immediately adjacent to an existing railroad bridge, an industrial building, and other transportation facilities (e.g., roads, railway, and parking lots). The wildlife habitat value of the area that would be disturbed by replacement pipeline construction is not as high as the salt marshes of Martinez Shoreline Park to the north because of the presence of these facilities. However, restoration activities have increased native marsh vegetation and habitat within Alhambra Creek and special-status species may be found at the project area. Mitigation measures, such as avoidance of work during critical life stages of potentially affected species, replacement of valuable vegetation for habitat, or soil erosion and sediment transport avoidance, are commonly used and approved by resource agencies to reduce potential adverse effects to less than significant levels for species that might be affected at this site.

Impact 2.D-1: Construction of the 5,500-foot replacement pipeline segment in Martinez could significantly impact the following special-status plant and animal species: soft bird's beak, Mason's lilaeopsis, Suisun marsh aster, Delta tule pea, Delta mudwort, California seablite, Point Reyes bird's beak, rose-mallow, hairless popcorn-flower, saline clover, Delta smelt, Chinook salmon, steelhead, Sacramento splittail, green sturgeon, river lamprey, Pacific lamprey, longfin smelt, California red-legged frog, northwestern pond turtle, California clapper rail, California black rail, tricolored blackbird, short-eared owl, black tern, northern harrier, saltmarsh common yellowthroat, Suisun song sparrow, long-billed curlew, and salt marsh harvest mouse. Several species could be impacted by habitat alteration or direct displacement during construction. This would be a less than significant impact with implementation of Mitigation Measure 2.D-1.

Mitigation Measure 2.D-1: Prior to commencing construction pf the 5,500-foot replacement pipeline segment, SPBPC shall perform a pre-construction survey at the project site to determine whether these Special-Status Species are present. If Special-Status Species are present and a potential impact is

unavoidable, SPBPC shall develop a Special-Status Species Protection Plan to prevent significant impacts to Special-Status Species and provide the Plan to CPUC staff as well as the applicable regulatory agencies (i.e., USFWS, CDFG, Corps, RWQCB, etc.) for review and approval. The CPUC mitigation monitor shall monitor compliance with the Plan. Additional measures determined through applicable agency consultations shall be incorporated into the Plan. Elements of this Plan shall include but not be limited to the following measures:

### General

- Environmental training covering protection of biological resources in the 5,500-foot replacement pipeline segment area shall be given to appropriate project personnel prior to construction. The training program shall include materials describing sensitive resources, resource avoidance, permit conditions, and possible fines for violations of state or federal environmental laws. The program shall also cover the environmental permits and mitigation measures to avoid significant impacts to specialstatus species.
- SPBPC and/or its contractor(s) shall minimize disturbance to sensitive habitat (i.e. brackish marsh and salt marsh) at Alhambra Creek, the unnamed drainage, and associated wetlands through trenchless construction techniques or other techniques approved by the applicable governmental agencies. Erosion control measures and Best Management Practices (i.e., fencing, exclusion zones, Mitigation Measure 2.H.1 and Best Management Practices in the Storm Water Pollution Prevention Plan (SWPPP)) shall be implemented adjacent to Alhambra Creek, the unnamed drainage, and any associated wetlands to prevent sediment from entering the drainages. If vegetation disturbance occurs, SPBPC and/or its contractor(s) shall stabilize exposed slopes and stream banks immediately upon completion of installation activities. Beds and banks shall be restored in a manner that encourages vegetation to reestablish to its pre-project condition and reduces the effects of erosion on the drainage system.

### **Botanical Resources**

- SPBPC shall install flagging and/or fencing to protect wetland and riparian habitat within the project area to exclude construction equipment and prevent impacts to the area through avoidance to the extent feasible.
- If preconstruction surveys to map the project replacement pipeline easement determine that wetland vegetation cannot be avoided and will be disturbed or removed during construction, a qualified botanist shall conduct pre-construction species-specific surveys for special-status plant species (soft bird's beak, Mason's lilaeopsis, Suisun marsh aster, Delta tule

pea, Delta mudwort, California seablite, Point Reyes bird's beak, rose-mallow, hairless popcorn-flower, and saline clover) in all areas that may provide suitable habitat during the period of identification for each species. Results of the survey shall be included in the project administrative record. If special-status plant species are found, then these species shall be avoided. In the event that it is infeasible to avoid, then SPBPC shall compensate for the loss of special-status plant species and their habitat at a 2:1 ratio (or potentially larger ratio as agreed to by the permitting agencies) within the project vicinity by creating, restoring, or enhancing special-status species habitat or by contributing in-lieu funds to an existing or new restoration project preserved in perpetuity. Compensation for both individual special-status plants and acreage of habitat lost is likely to be required. If the proposed project would result in potential impacts to listed plant species, consultation with USFWS and CDFG shall be initiated to determine whether further action is required.

- If wetland or riparian habitat will be removed during construction, a revegetation plan shall be developed and implemented.<sup>3</sup> The plan shall require replacement of wetland and/or riparian habitat at a ratio of at least 2:1 and implementation of a 5-year monitoring program with the following success criteria: establishing an 80 percent survival rate of restoration plantings native to local watershed; absence of invasive plant species; absence of erosion features; and a functioning and self-sustainable wetland system. If a portion of the restoration area fails to meet the specified criteria, then SPBPC will implement additional measures as approved by oversight agencies, including but not necessarily limited to re-planting, monitoring, and maintenance until the restoration goals and performance criteria are achieved. Following site surveys during the monitoring period, corrective actions will be taken, if necessary, to correct deficiencies in the establishment of the revegetated area. An analysis of the cause of site failures will be made and remedial actions taken to remedy the problem if performance criteria or final criteria are not met.
- Previously vegetated areas that would be cleared during construction activities shall be revegetated with appropriate species, as required.

### Wildlife and Fisheries Resources

Construction activities shall avoid aquatic habitat for special-status fish
and northwestern pond turtle by utilizing trenchless construction
techniques to cross Alhambra Creek and the unnamed drainage.
Mitigation Measure 2.H.1 and Best Management Practices in the Storm
Water Pollution Prevention Plan (SWPPP), including bentonite spill
containment and cleanup measures or other techniques approved by the

<sup>&</sup>lt;sup>3</sup> Potential impacts to wetlands considered jurisdictional by the Corps under Section 401 of the Clean Water Act are discussed in section (b) below. This section discusses impacts to wetlands that provide habitat for special-status species.

- applicable governmental agencies, shall be implemented to prevent impacts to aquatic habitat.
- If construction activities occur within wetland or riparian habitat with the potential to support California clapper rail, California black rail, and/or California red-legged frog, prior to construction, surveys shall be performed by a qualified biologist for these species to determine their presence or absence within the project area. California clapper rail and California black rail surveys should be conducted between January 15 and March 31. California red-legged frog surveys should be conducted between May 1 and November 1. If the project will impact wetland or riparian habitat for any of these listed species (California clapper rail, California black rail, California red-legged frog, and/or salt marsh harvest mouse) formal consultation and preparation of a Biological Assessment and Biological Opinion (required by the federal Endangered Species Act) shall occur. Specific measures to protect these species during construction shall be determined in consultation with USFWS, CDFG, and NOAA Fisheries and may include exclusion fencing, seasonal construction windows, biological monitoring, and compensatory mitigation and restoration for habitat disturbance or loss. The proposed project will comply will all measures included in applicable USFWS/NOAA Fisheries Biological Opinions for the project.
- Construction shall be timed to the extent possible to avoid the nesting period for raptors and other special-status birds (February 1 through August 31).
- If construction is scheduled to occur during the nesting season of raptors or other special-status birds, no more than two weeks before construction preconstruction surveys shall be conducted to identify active nests in the project area. No-disturbance buffer zones shall be created around active nests during the breeding season or until a qualified biologist determines that all young have fledged.
- Construction within 1/2 mile of an active raptor nest shall not begin until the young have fledged from the nest. Buffer zone size may be adjusted in coordination with CDFG based on site-specific conditions.

**Significance After Mitigation:** Less than significant.

## **PIPELINE OPERATION**

Operation of the Pipeline would have less than significant impacts on special-status species. Although the Pipeline passes through substantial areas of federally-protected wetlands with potential habitat for special-status species such as California clapper rail, California black rail and salt marsh harvest mouse, its operation would not alter special-status species in those areas because it would not require removal, filling, or hydrological

interruption, or other actions affecting those wetlands and the plant and wildlife species within them. Access to the Pipeline for routine maintenance would occur on railway easement and other established disturbed corridors and would not disturb natural habitat.

An accidental pipeline spill would have the potential to adversely impact special-status species through hazardous materials contamination of Alhambra Creek and other wetland and water resources in the project area. This contamination could result in wetland habitat loss and degradation, loss of wildlife breeding success, and direct mortality of special-status plant and wildlife species. However, the existing Pipeline has been subject to frequent maintenance and inspection. This includes using a smart pig every five years to detect and measure pipe-wall deterioration, and to hydro-statically test the line for possible leaks. According to PG&E, the most recent test using a smart pig, as well as the latest hydrostatic test, indicated that the Pipeline is sound and can be re-activated without the need for repair or modification. Although the evidence indicates that the Pipeline is safe to operate, in order to convert the Pipeline to active status, SPBPC will have to conduct additional smart pig and hydrostatic testing prior to operation. These results would be submitted to the State Fire Marshal for its review in considering a request for "active status."

To minimize any impacts of a possible pipeline leak, a leak detection system was incorporated into the system design. A possible leak would be detected through a loss in pressure, and remotely controlled isolation valves would respond rapidly to minimize oil loss. The isolation valves would be inspected every six months to insure proper function. Existing shut-off valves nearest to Martinez are at Crockett, approximately 0.5 miles east of the sugar plant along the railway, and at the Shore Terminal station, approximately one mile east of the Shell Refinery. In addition, **Mitigation Measure 2.G-3** requires the installation of block valves along the Pipeline at each end of the Martinez Shoreline Park to protect Alhambra Creek and its associated wetlands from petroleum spill impacts. Therefore, there is an extremely low probability for a spill to occur that could cause significant effects on special-status species, so, this potential impact is considered less than significant.

b)

## 5,500-FOOT REPLACEMENT PIPELINE SEGMENT

Sensitive natural communities in the replacement pipeline project area include wetland and riparian communities associated with Alhambra Creek and its wetlands and the unnamed drainage. Pipeline construction would avoid disturbance to these habitats by crossing these drainages using trenchless techniques and locating bore entry/exit pits outside of sensitive habitat. However, there is a potential that construction activities would disturb wetland habitat along Alhambra Creek within the revegetation area during construction adjacent to the drainage (see Impact 2.D-2 below).

### **PIPELINE OPERATION**

Operation of the Pipeline would have less than significant impacts on wetlands and other sensitive natural communities. Although the Pipeline passes through substantial areas of federally-protected wetlands with potential habitat for special-status species, its operation would not alter sensitive natural communities in these areas because it would not require removal, filling, or hydrological interruption, or other actions affecting those wetlands and the plant and wildlife species within them. Access to the Pipeline for routine maintenance would occur on railway easement and other established disturbed corridors and would not disturb natural habitat.

An accidental pipeline spill would have the potential to adversely impact wetlands through hazardous materials contamination of Alhambra Creek and other wetland and water resources in the project area. This contamination could result in wetland habitat loss and degradation. As discussed in section (a) above, the existing pipeline has been subject to frequent maintenance and inspection and would be tested further prior to operation with the results sent to the State Fire Marshal for approval. In addition, **Mitigation Measure 2.G-3** requires the installation of block valves along the Pipeline at each end of the Martinez Shoreline Park to protect Alhambra Creek and its associated wetlands from petroleum spill impacts. Therefore, there is a low probability for a spill to occur that could cause significant effects on wetlands, so, this potential impact is considered less than significant.

c)

### 5,500-FOOT REPLACEMENT PIPELINE SEGMENT

Project design by boring would avoid the channels and instream wetlands of Alhambra Creek and the unnamed drainage. However, potentially jurisdictional wetland habitat adjacent to the east side of Alhambra Creek within the revegetation area may be located within the construction corridor and may be impacted during construction. Direct impacts to these potential jurisdictional wetlands are considered short-term and minimal because the disturbances are relatively short in duration and would not substantially alter wetland hydrologic functions. In addition, disturbance to the unnamed drainage could be minimized by constructing the crossing during the dry season. Natural landscape contours would be restored to pre-project conditions. Additionally, as discussed above, SPBPC would implement measures during replacement pipeline installation to minimize disturbance of jurisdictional wetlands (i.e., fencing, exclusion zones, Mitigation Measure 2.H.1 and Best Management Practices in the Storm Water Pollution Prevention Plan (SWPPP)).

Impact 2.D-2: Construction activities associated with the 5,500-foot replacement pipeline segment in Martinez could contribute to a short-term disturbance of waters

of the United States, including wetlands. This would be a less than significant impact with implementation of Mitigation Measures 2.D-2a through 2.D-2c.

Mitigation Measure 2.D-2a: SPBPC and/or its contractor(s) shall avoid disturbance to or fill of potential jurisdictional wetlands in the project area to the extent feasible as determined by CPUC staff by using trenchless construction techniques for the crossings of Alhambra Creek and the unnamed drainage or other techniques approved by the applicable governmental agencies. The CPUC mitigation monitor shall monitor compliance with such measures during construction.

Mitigation Measure 2.D-2b: SPBPC and/or its contractor(s) shall implement Mitigation Measure 2.H-1 and Best Management Practices in the Storm Water Pollution Prevention Plan (SWPPP), to prevent sedimentation and erosion within jurisdictional wetlands and/or Waters of the U.S.

Mitigation Measure 2.D-2c: If it is infeasible to avoid filling and excavating potentially jurisdictional wetlands, then SPBPC shall conduct a formal wetland delineation and have it verified by the U.S. Army Corps of Engineers (Corps) and confirmed by Regional Water Quality Control Board (RWQCB) and California Department of Fish and Game (CDFG). If the Corps and/or CDFG determine that the potentially affected water-associated features are jurisdictional, then SPBPC shall obtain appropriate wetland permits and implement all conditions contained in the Section 404 Clean Water Act permit from the Corps, Section 1601 Streambed Alteration Agreement from CDFG, and/or Section 401 water quality certification from the RWQCB (i.e., compensation for loss of wetlands, dry season construction, etc.). SPBPC shall compensate for the loss of waters of U.S. at a minimum 3:1 ratio (or potentially larger ratio as agreed to by the permitting agencies) within the project area through implementation of the wetland revegetation and monitoring plan as described in Mitigation Measure 2.D-1 above. Copies of wetland permits shall be submitted to the CPUC as evidence of compliance with these regulations.

**Significance After Mitigation:** Less than significant.

## **PIPELINE OPERATION**

Operation of the Pipeline would have less than significant impacts on federally-protected wetlands. Although the Pipeline passes through substantial areas of federally-protected wetlands, its operation would not alter jurisdictional wetlands in these areas because it would not require removal, filling, or hydrological interruption, or other actions affecting those wetlands and the plant and wildlife species within them. Access to the Pipeline for routine maintenance would occur on railway easement and other established disturbed corridors and would not disturb natural habitat.

An accidental pipeline spill would have the potential to adversely impact federally-protected wetlands through hazardous materials contamination of Alhambra Creek and other wetland and water resources in the project area. This contamination could result in wetland habitat loss and degradation. As discussed in section (a) above, the existing pipeline has been subject to frequent maintenance and inspection and would be tested further prior to operation with the results sent to the State Fire Marshal for approval. In addition, Mitigation Measure 2.G-3 requires the installation of shut-off valves along the Pipeline at each end of the Martinez Shoreline Park to protect Alhambra Creek and its associated wetlands from petroleum spill impacts. Therefore, there is a low probability for a spill to occur that could cause significant effects on federally-protected wetlands, so, this potential impact is considered less than significant.

d)

## 5,500-FOOT REPLACEMENT PIPELINE SEGMENT

Construction activities associated with the 5,500-foot replacement pipeline segment in Martinez would result in a less than significant impact to common resident and migratory fish and wildlife species and their habitats. The construction of this new pipeline segment would occur within upland habitat used for migration and nursery of native resident and migratory species noted above. Although the Pipeline lies adjacent to valuable migratory and nursery habitat associated with downstream reaches of Alhambra Creek, it is unlikely that any wildlife species makes substantial direct use of the upland habitat affected by the project due to its low habitat value. Pipeline installation would not affect potential movement of fishes or other aquatic organisms in Alhambra Creek because the pipeline would be installed beneath the streambed and installation methods would avoid significant sedimentation of Alhambra Creek or other indirect effects. Potential impacts to vegetation adjacent to Alhambra Creek would be temporary. Installation of the replacement pipeline segment would not affect passage of upland wildlife because of the low quality nursery habitat within the pipeline corridor and the adjacent roadways, railroad tracks, and industrial development, to which wildlife would not require access. Thus, the 5,500-foot replacement pipeline segment in Martinez would result in a less than significant impact to common wildlife species.

## **PIPELINE OPERATION**

Operation of the Pipeline would have less than significant impacts on resident and migratory fish and wildlife species and their habitats. Although the Pipeline passes through and adjacent to substantial areas of federally-protected wetlands with potential fish and wildlife habitat, its operation would not alter habitat in these areas because it would not require removal, filling, or hydrological interruption, or other actions affecting those habitats and the plant and wildlife species within them. Access to the Pipeline for

routine maintenance would occur on railway easement and other established disturbed corridors and would not disturb natural habitat.

An accidental pipeline spill would have the potential to adversely impact common fish and wildlife species through hazardous materials contamination of Alhambra Creek and other wetland and water resources in the project area. This contamination could result in wetland habitat loss and degradation, loss of wildlife breeding success and direct mortality of plant and wildlife species. As discussed in section (a) above, the existing pipeline has been subject to frequent maintenance and inspection and would be tested further prior to operation with the results sent to the State Fire Marshal for approval. In addition, **Mitigation Measure 2.G-3** requires the installation of block valves along the Pipeline at each end of the Martinez Shoreline Park to protect Alhambra Creek and its associated wetlands from petroleum spill impacts. Therefore, there is a low probability for a spill to occur that could cause significant effects on native fish and wildlife species, so, this potential impact is considered less than significant.

e)

# 5,500-FOOT REPLACEMENT PIPELINE SEGMENT

Installation of the new 5,500-foot replacement pipeline segment would require some work adjacent to, and beneath, Alhambra Creek. The proposed 5,500-foot alignment is not within any area subject to the jurisdiction of the Contra Costa County tree protection and preservation ordinance. This work would potentially conflict with EBRPD's goal of restoration and enhancement of Alhambra Creek and its associated tidal wetlands. The proposed project would not conflict with the remaining goals of the marsh restoration project because the Pipeline would be located underground. Implementation of mitigation measures would reduce this potential temporary impact to a less than significant level.

Impact 2.D-3: Construction activities associated with the 5,500-foot replacement pipeline segment in Martinez could temporarily conflict with East Bay Regional Park District marsh restoration goals at the potential construction site, and adjacent marshlands within the Martinez Shoreline Park. This would be a less than significant impact with implementation of Mitigation Measures 2.D-3a and 2.D-3b.

Mitigation Measure 2.D-3a: Prior to commencing construction activities, SPBPC shall contact the East Bay Regional Park District (EBRPD), the sponsor of marsh restoration activities at the Martinez Shoreline Park, to reach agreement on how to coordinate pipeline installation plans with marsh restoration goals. SPBPC shall implement a trenchless crossing of Alhambra Creek and the unnamed drainage. Additional measures to avoid conflicts, such as timing of work, agreements on revegetation or replacement of habitat, shall be included in this agreement. The agreement between SPBPC and the

EBRPD shall be formalized in writing and submitted to CPUC staff for review and approval prior to construction.

Mitigation Measure 2.D-3b: Prior to commencing construction activities, SPBPC shall apply for and obtain all necessary encroachment permits (i.e. EBRPD, BCDC) required for pipeline replacement in Martinez and comply with the provisions of these permits. Copies of these permits shall be submitted to CPUC as evidence of compliance.

Significance After Mitigation: Less than significant.

### **PIPELINE OPERATION**

Operation of the Pipeline would have less than significant impacts on marsh habitat restored by East Bay Regional Park District and adjacent marshlands within the Martinez Shoreline Park wetlands. Although the Pipeline passes through substantial areas of marsh habitat, its operation would not alter such habitat in these areas because it would not require removal, filling, or hydrological interruption, or other actions affecting those habitats and the plant and wildlife species within them. Access to the Pipeline for routine maintenance would occur on railway easement and other established disturbed corridors and would not disturb natural habitat.

An accidental pipeline spill would have the potential to adversely impact marsh habitat and East Bay Regional Park District restoration goals through hazardous materials contamination of Alhambra Creek and other wetland and water resources in the project area. This contamination could result in habitat loss and degradation. As discussed in section (a) above, the existing pipeline has been subject to frequent maintenance and inspection and would be tested further prior to operation with the results sent to the State Fire Marshal for approval. In addition, **Mitigation Measure 2.G-3** requires the installation of block valves along the Pipeline at each end of the Martinez Shoreline Park to protect Alhambra Creek and its associated wetlands from petroleum spill impacts. Therefore, there is a low probability for a spill to occur that could cause significant effects on restored marsh habitat, so, this potential impact is considered less than significant.

f)

## 5,500-FOOT REPLACEMENT PIPELINE SEGMENT

Although there are no federal or state Habitat Conservation Plans that apply to the project area, the 5,500-foot pipeline replacement segment area is located within the EBRPD Master Plan area in which restoration activities have been undertaken in accordance with the Master Plan. Construction of the 5,500-foot replacement pipeline segment would

occur adjacent to, and within the Martinez Shoreline Park, in which marsh restoration activities have occurred within the pipeline corridor. Without coordination and adoption of measures to minimize or avoid effects to marsh restoration activities or results, construction activities associated with pipeline installation may conflict with EBRPD's plans. Of greatest concern would be timing of the project to avoid disruption of the wildlife habitat value of the restored marsh. Implementation of mitigation measures would reduce this potential impact to a less than significant level.

Impact 2.D-4: Construction activities associated with the 5,500-foot replacement pipeline segment in Martinez could conflict with the EBRPD Master Plan administered by the East Bay Regional Park District for the Martinez Shoreline Park adjacent to the proposed construction corridor.

Mitigation Measure 2.D-4: Implement Mitigation Measures 2.D-3a and 2.D-3b.

**Significance After Mitigation:** Less than significant.

# **REFERENCES** – Biological Resources

- Bay Conservation and Development Commission, *San Francisco Bay Plan*, <a href="http://www.bcdc.ca.gov/commlib/bayplan/ld1\_TOC.htm">http://www.bcdc.ca.gov/commlib/bayplan/ld1\_TOC.htm</a>, accessed October 1, 2004.
- California Burrowing Owl Consortium, *Burrowing Owl Survey Protocol and Mitigation Guidelines*, 1997.
- California Department of Fish and Game (CDFG), Staff Report on Burrowing Owl Mitigation, California Department of Fish and Game, Sacramento, CA, September 25, 1995.
- CDFG, List of California Terrestrial Natural Communities Recognized by the California Natural Diversity Data Base, May 2002.
- CDFG, California Natural Diversity Data Base (CNDDB) printout for U.S.G.S. 7.5 minute topographic quadrangles: Benicia and Vine Hill, dated July 2004.
- California Native Plant Society (CNPS), CNPS Electronic Inventory for Contra Costa County and U.S.G.S. 7.5 minute topographic quadrangles: Benicia and Vine Hill, dated May 2003.
- City of Martinez, City of Martinez General Plan, as amended January 1995.
- Contra Costa County, Contra Costa County General Plan, July 1996.
- Contra Costa County, *Tree Protection and Preservation Ordinance*, *Contra Costa County Code Chapter 816-6*, April 2004.
- East Bay Regional Park District (EBRPD), *Master Plan 1997*, Resolution Number 1996-12-349. adopted December 17, 1996.

- Federal Register, Designated Critical Habitat: Critical Habitat for 19 Evolutionary Significant Units of Salmon and Steelhead in Washington, Oregon, Idaho, and California Final Rule. Vol. 65, No. 32, February 16, 2000.
- Federal Register, Endangered and Threatened Wildlife and Plants: Final Determination of Critical Habitat for the California Red-legged Frog in Alameda, Butte, Contra Costa, El Dorado, Fresno; Kem, Los Angeles, Marin, Mariposa, Merced, Monterey, Napa, Plumas, Riverside, San Benito, San Diego, San Joaquin, San Luis Obispo, San Mateo, Santa Barbara, Santa Clara, Santa Cruz, Solano, Sonoma, Stanislaus, Tehama, Toulumne, and Ventura Counties, California: Final Rule. Vol. 66, No. 49, March 13, 2001.
- Haug, E.A., B.A. Millsap, and M.S. Martell, *Burrowing owl (Speotyto cunicularia)*, In The Birds of North America, No. 61 (A. Poole and F. Gill, eds.), Philadelphia, The Academy of Natural Sciences; Washington, D.C., The American Ornithologists Union, 1993.
- Holland, Dan C., Goodman, Robert H. Jr., *Clemmys marmorata* (western pond turtle) Terrestrial habitat use. Herpetological Review. 27(4): 198-199. 1996.
- Holland, R.F., *Preliminary Descriptions of the Terrestrial Natural Communities of California*, Department of Fish and Game, Sacramento, California, 1986.
- Jennings, M. and M. Hayes, *Amphibian and Reptile Species of Special Concern in California*, California Department of Fish and Game, Rancho Cordova, California, 1994.
- Olson, Brad, Environmental Programs Manager, East Bay Regional Park District, personal communication, September 22, 2004.
- Pacific Gas and Electric Company, Supplement to Proponents Environmental Assessment to Establish Market Value for and Sell its Richmond-to-Pittsburg Fuel Oil Pipeline and Hercules Pump Station Pursuant to Public Utilities code Section 367 (B) and 851. Application Number 00-05-035, May 2004.
- Sawyer, J.O., and T. Keeler-Wolf, *A Manual of California Vegetation*. Sacramento: California Native Plant Society, 1995.
- Stebbins, R.C., Field Guide to Reptiles and Amphibians, Houghton Mifflin Company, Boston, MA, 1985.
- U.S. Fish and Wildlife Service (USFWS), Federal Endangered and Threatened Species that may be affected by projects in Contra Costa County, available online at <a href="http://sacramento.fws.gov">http://sacramento.fws.gov</a>, database last updated August 11, 2004, accessed October 2004.

Issue	Issues (and Supporting Information Sources):		Potentially Significant Impact	Potentially Significant Unless Mitigation Incorporated	Less Than Significant Impact	No Impact
Е.	CULTURAL RESOURCES – Would the project:					
	a)	Cause a substantial adverse change in the significance of a historical resource as defined in §15064.5?		$\boxtimes$		
	b)	Cause a substantial adverse change in the significance of a unique archaeological resource pursuant to §15064.5?				
	c)	Directly or indirectly destroy a unique paleontological resource or site or unique geologic feature?				
	d)	Disturb any human remains, including those interred outside of formal cemeteries?		$\boxtimes$		

## **SETTING**

There is significant archaeological evidence that Contra Costa County has been inhabited for at least the last 5,000 years. At the time of European contact, the Costanoans occupied western Contra Costa County, while the Bay Miwoks resided in the eastern portion, of the county and the Northern Valley Yokuts were in the southern portions of the County. Prehistoric remains are abundant with over 600 archaeological sites countywide having been recorded with the Archaeological Inventory (PG&E, 2004). The Pipeline alignment and associated structures travel through coastlines, wetlands, and stream courses, all likely areas for archaeological sites, especially shell mounds or middens, sweat houses, cultural utensils, and hunting equipment (PG&E, 2004).

Lengthy segments of the alignment are adjacent to the bayshore environments that would have provided attractive locales for food and other resource procurement during the prehistoric period. Numerous shell mound sites initially identified by Nelson (1909) occur along the alignment. A majority of the pipeline alignment traverses through urbanized areas, which have been previously disturbed by the construction of railroad tracks, spurs, underground pipelines, and a variety of other urban-related construction activities, such as grading, filling, etc. Previous construction of the existing railroad and utility lines presumably disturbed many prehistoric sites, since these sites are often located near major travel routes, such as the Union Pacific Railroad corridor.

## ARCHAEOLOGICAL RESOURCES

Currently, the only element of the proposed project that includes activity that could potentially impact cultural resources is the proposed 5,500-foot replacement pipeline segment. ESA reviewed site records and literature at the Northwest Information Center (Sonoma State University) relating to the proposed 5,500 foot replacement pipeline segment. These searches

E. CULTURAL RESOURCES

included a review of the National Register of Historic Places (NRHP) listings, the State of California Historic Landmarks registers and county and city registers for historic sites. Results of the listed historic and prehistoric archaeological sites are indicated below for the pipeline alignment.

Although sites have been recorded near the study area, no prehistoric or historic resources have been previously recorded within the footprint of the proposed alignment. Portions of the alignment were previously surveyed during the Pipeline's initial construction. For the purposes of assessing the cultural resource impacts for the pipeline replacement project, Basin Research Associates (2000) conducted a pedestrian (foot) survey of the project area using linear transects on either side of the 5,500-foot replacement pipeline segment alignment. The survey was limited because portions the proposed alignment are located on the Union Pacific Railroad (UPRR) right-of-way and ground visibility remained low due to the presence of ballast and fill gravels, as well as, the presence of several railroad tracks and associated signals and engineered fill. In areas where native soils were present or where building did not completely mask the ground surface, and locations which had not been previously surveyed, were more closely inspected during the Basin Research Associates survey.

Native American consultation for this project is an ongoing process. ESA sent Letters to the Native American Heritage Commission (NAHC) requesting a search of their Sacred Lands files. No sacred lands were identified by the NAHC within the project area. In an effort to obtain additional information regarding cultural resources in the project area, letters were sent to Native American contacts recommended by NAHC for this project area. No responses have been received as of the writing of this document.

The following are discussions of the archival results from each segment along the entire Pipeline route.

## City of Richmond

Remains from the prehistoric Costanoan culture exist in a number of archaeological sites that tend to be clustered along creeks, marshlands, and bayside coves. Artifacts located along the Pipeline route within the city of Richmond include a minor shell midden site that was recorded near San Pablo Creek during pipeline construction. However, due to previous disturbance and lack of additional artifacts, no mitigation was recommended. The Pipeline also crosses Wildcat Creek and Rheem Creek; however areas within Richmond that are typically considered archaeologically sensitive tend to be located along San Pablo Bay, west of the Pipeline (City of Richmond, 1994).

By 1850, the Richmond area had changed from being a gathering center for prehistoric Native Americans to a European settlement. The oldest historical areas in the city are located in Point Richmond, which is south of the Pipeline. Point Richmond began as the westernmost terminus of the Santa Fe Railway Company. Other industries later included oil and brick production, and wine exporting. Six sites in Point Richmond and the shipyards of Richmond are listed in the

National Register of Historic Places, the closest of which is located approximately 1/2 mile southwest of the existing Pipeline alignment.

## City of Pinole

Mainly Spanish settlers displaced the Costanoan populations in the City of Pinole by the early 1800s (City of Pinole, 1995). Now the area is largely developed and the Contra Costa County General Plan lists, no sensitive prehistoric resource areas in Pinole. No prehistoric sites were reported in Pinole during original archaeological investigations for the original proposal to transfer the Pipeline (PG&E, 2000). However, the route follows the shoreline and crosses Pinole Creek, so the potential exists for discovery of subsurface prehistoric deposits during ground-disturbing activities near the shoreline and Pinole Creek.

The City of Pinole was established around an early trading facility that was founded by a Portuguese immigrant on the shore of San Pablo Bay, known as the Fernandez Mansion (City of Pinole, 2000). This historic landmark still exists today and is located at the end of Tennent Avenue, which is just south of the Pipeline and Union Pacific Railroad.

## **City of Hercules**

Similar to Pinole, the land area encompassing the City of Hercules was inhabited by the Costanoans prior to European contact (City of Hercules, 1998). The Pipeline follows the shoreline and crosses Refugio Creek, where prehistoric deposits may exist; however no sites were discovered during the initial construction of the Pipeline.

In 1881, the California Powder Works started operation in Hercules, originally producing black powder for dynamite and then other explosive substances during World War II. The historical district known as "Hercules Village" is located just to the south of the Pipeline at Railroad Avenue (City of Hercules, 1998).

## City of Martinez

Martinez is located at the base of the rolling hills to the south along the banks of the Carquinez Straits, near the mouth of Alhambra Creek, which once flowed into an ecologically diverse estuary. Native Americans tribes most likely took advantage of the location. An archaeological survey was performed along the northwest end of town near the old town cemetery when the Pipeline was initially installed, however, no evidence of any archaeological site was found. It is assumed that there is low potential for Native American sites along the Pipeline corridor in this area, due to it being inundated during historical time (City of Martinez, 1995).

The city was originally utilized as a trading post in 1849, and by the turn of the century, abundant activity was occurring in the vicinity of the Pipeline route, including railroad construction and the development of a fishing and shipping port. John Muir established a home in Martinez, which

has been designated a national historic site. Four other sites are listed with the National Register of Historic Places, but none are located within a close proximity to the Pipeline alignment (Northwest Information Center, 2000).

# 5,500 Foot Replacement Pipeline Segment

The immediate vicinity surrounding the 5,500-foot replacement pipeline segment was examined in more detail, due to the potential for ground disturbing activities during construction of the replacement pipeline segment. A field inventory performed by Basin Research Associates found no evidence of significant historic or prehistoric archaeological resources within the existing pipeline alignment, which has been disturbed by railroad tracks and prior construction activities. The cultural resource investigation did not cover the northern end of the replacement pipeline segment, which extends approximately 300 feet north of the study area to the Martinez Regional Shoreline Park. This portion of the replacement segment is largely developed with paved roadways and commercial facilities, thereby making it highly unlikely that any intact cultural deposits would be encountered. Native American sites are unlikely north of the railroad tracks because the area was an inundated marshland in prehistoric times. The central portion (Alhambra Avenue to Ferry Street) of the replacement segment was previously investigated for the Martinez Intermodal Station project and no cultural resources were identified within the area of potential effect (City of Martinez, 1994).

No local, state, or federal historically or architecturally significant structures, landmarks, or points of interest have been identified within or adjacent to the existing Pipeline right-of-way (Northwest Information Center, 2000). No archaeological sites have been previously recorded within the study area of the 5,500 foot replacement segment. Two historic resources were reported within 0.25 mile of Grangers' Wharf and the Southern Pacific Railroad Depot, but they are not within a close proximity of the proposed replacement pipeline segment (Northwest Information Center, 2000).

#### City of Pittsburg

The Pipeline terminates at the western end of the City of Pittsburg, which is recognized as one of the earliest industrial centers in Contra Costa County. Coal, steel, and canning contributed to the city's early development. A historical district is located at the core of downtown Pittsburg, known as the New York Landing (City of Pittsburg, 1988). The district is located over a half mile east of the Pipeline termination point.

## UNINCORPORATED AREAS OF CONTRA COSTA COUNTY

# **Point Pinole Regional Shoreline Park**

This area consists of sections of shoreline between Richmond and Pinole. It represents a potential location for prehistoric sites, due to the intact shoreline. An archaeological site located 0.5 mile west of Pinole at the water's edge was investigated during the initial proposal to transfer the Pipeline (PG&E, 2004). During the course of the inspection of the area at that time, the location

was described as recently disturbed by machinery and no surface evidence of archaeological materials were identified (PG&E 2004).

# **El Sobrante**

El Sobrante is listed as sensitive for archaeological resources in the Contra Costa County General Plan with known archaeological sites. However, the existing pipeline is located approximately 2 miles from any areas that may contain known archaeological sites.

# San Pablo Bay Regional Shoreline Park

This shoreline area is located along the southern end of San Pablo Bay within the cities of Pinole and Hercules. The easternmost section is near the Hercules Village historic landmark described above under the City of Hercules. No prehistoric sites were discovered during Pipeline installation, and it is not considered to be a particularly sensitive cultural resource area according to the County Archaeological Sensitivity Map (PG&E, 2000 and Contra Costa County, 1996).

## Rodeo/Crockett

The unincorporated towns of Rodeo and Crockett are situated at the mouth of the Carquinez Strait, approximately 3-miles east of Hercules. According to the PG&E (2000) Proponent Environmental Assessment, two archaeological sites were investigated during initial pipeline installation. One site was located at Lone Tree Point in Rodeo, near the mouth of Rodeo Creek. A remnant of the site was found on the northern side of the railroad tracks; however, no remains were visible on the inland side where the Pipeline route is located (PG&E, 2000). Construction of the railroad and pre-existing utility lines most likely destroyed a portion of the site. The other archaeological site was located in the town of Crockett, east of the Carquinez Bridge. For the most part, this site was buried by the freeway interchange and industrial complex that occupies the area, though a trace of a shell midden was found well outside the Pipeline route (PG&E, 2004).

With respect to paleontological resources, the PG&E (2000) PEA asserts that the only paleontological deposits recorded near the Pipeline in the original investigations were also located on the shore, south of Lone Tree Point. These deposits were not disturbed by installation of the Pipeline and are considered to be intact. The area along the coast west of Interstate 80, all the way to the Tosco Corporation property is listed in the Contra Costa County General Plan as extremely sensitive, with known archaeological sites (Contra Costa County Planning Department, 1989).

# Carquinez Strait Regional Shoreline Park

The Carquinez Strait Regional Shoreline Park encompasses approximately 2,795 acres of bluffs and shoreline between Crockett and the City of Martinez. According to the PG&E (2000) PEA, one prehistoric site was investigated during the initial Pipeline installation, and is located just east of a T-shaped dock approximately one-mile west of Martinez. This area is described as highly

sensitive, with known archaeological sites. On the basis of the original recorded location for the site, no surface evidence of the site was found; however, PG&E (2000) stated that the original investigators suspected that the site is actually located somewhat inland along an intermittent stream. The western portion of the park is not considered as sensitive; however, there is a possibility of cultural resources existing in the area, due to the lack of urbanization. At the northwestern edge of the Shoreline Park lie remnants of former brickworks, a grain wharf, and a resort, which all date back to the turn of the century (Contra Costa County, 1996).

#### **Port Costa**

The existing Pipeline alignment traverses the shoreline through this unincorporated town and county lands to the east. No sites were mentioned in the original Pipeline cultural resource investigation, but it is considered as a highly sensitive area with known archaeological sites documented in the Contra Costa County General Plan. Port Costa is one of the oldest towns in Contra Costa County and in the mid-1850's it was the largest port in the world for the export of farm goods.

## Avon

This area is largely urbanized, and includes an operating oil refinery and chemical production plant. The pipeline alignment crosses through Pacheco Creek/Slough and other altered waterbodies, however, this area is not considered a sensitive area, as development most likely has disturbed any archaeological sites.

# Port Chicago/Nichols

The Pipeline passes through the U.S. Naval Weapons Station (Port Chicago), approximately a half-mile inland from the shoreline. No sites were observed along the Pipeline route during its initial installation. Military bases often have land that has remained undeveloped; therefore this area could potentially contain sites associated with the various waterways and wetlands in the area.

# **Bay Point**

Bay Point is located to the east of the U.S. Naval Weapons Station. The majority of the area in which the Pipeline passes through was noted as sensitive for prehistoric cultural resources in the City of Pittsburg General Plan. Considering the industrial history of Pittsburg, there is a high possibility of finding historical resources somewhere in the vicinity of the Pipeline; however, the Pipeline travels through mainly marshland up to the Pittsburg Power Plant. One historic site is situated near the north end of Broadway Avenue. According to PG&E (2004), the original investigation conducted for the installation of the Pipeline did not identify cultural resources in the Bay Point segment of the Pipeline.

## PALEONTOLOGICAL RESOURCES

Paleontologists consider all vertebrate fossils to be of significance. Fossils of other types are considered significant as well if they represent a new record, new species, an oldest occurring species, the most complete specimen of its kind, a rare species worldwide, or a species helpful in the dating of formations. However, even a previously designated low potential site may yield significant fossils. The Contra Costa County Planning Department has prepared a general sensitivity map for the County and that mapping was used for the current study.

Paleontological information was obtained from available geologic maps, a review of previous environmental studies, and examination of records at Sonoma State University. Other resources considered in the determination of paleontologic potential are regional geologic reports, and site-specific field surveys. Geologic maps (available through the U.S. Geological Survey [USGS] or California Division of Mines and Geology [CDMG]) show the surface expression of geologic formations along with other geologic features such as faults, folds, and landslides.

Geologic formations in which fossils are found range in thickness from a few feet to hundreds of thousands of feet. Even though a geologic formation may be known to contain fossils, the fossils are not usually distributed uniformly. If the fossils were part of a bay environment, for example, a scattered layer of shells may be preserved over large areas. If, on the other hand, a whale died in this bay, fossilized whalebones might only be found in one small area of less than a few hundred square feet. In addition, fossil-bearing formations are frequently discontinuous. Although sedimentary formations are initially deposited one atop the other, much like a layer cake, over time the layers are squeezed, tilted, folded, cut by faults and vertically and horizontally displaced, so that today, any one rock unit does not usually extend in a simple horizontal layer. In addition, because paleontological resources usually are deeply buried, their presence in an area is difficult to predict from surface inventories and existing geological maps. Even in cases where a fossil-bearing formation is found in a surface outcrop, the fossil-bearing unit may occur at the surface for only a short distance and from this evidence its depth or lateral extent would be difficult to predict. The following types of paleontological resources are known to exist in California:

- <u>True Fossils</u>. Lithified or replaced remains of plants and animals preserved in a rock matrix (e.g., microfossils, shells, animal bones and skeletons, and whole tree trunks);
- <u>Trace Fossils</u>. Molds, casts, tracks, trails and burrow impressions made in soft clays and muds which subsequently were turned to stone, preserving the images of past life (e.g., shells, footprints, leaf prints, and worm tubes);
- <u>Breas</u>. Seeps of natural petroleum that trapped extinct animals and preserved and fossilized their remains.

The only potential for the project to disturb paleontological resources is during construction of the replacement segment in Martinez. The entire replacement pipeline segment would be constructed

on intertidal bay deposits. As indicated above, these types of geological formations are not conducive to the formation of true fossils, trace fossils, or breas.

## REGULATORY SETTING

#### FEDERAL REGULATORY OVERSIGHT

Federal regulations and policies pertain to those actions that involve federal funding, federal licensing, or federal permitting. Examples may include federal grants or licensing (FERC and ICC) and federal permits associated with vegetation and wetlands (U.S. Army Corps of Engineers [Corps] Section 404 permits). For example, if it is determined that the 5,500-foot replacement pipeline segment will require a U.S. Army Corps of Engineers permit, compliance with Section 106 of the National Historic Preservation Act may be necessary.

#### Section 106 Review

Section 106 of the National Historic Preservation Act (NHPA), and its amendments effective June 1999, requires federal agencies, or those they fund or permit, to consider the effects of their actions on properties that are eligible for listing or are listed in the National Register of Historic Places (36 CFR Part 800). Review under Section 106 is designed to ensure that historic properties are considered throughout the various stages of federal project planning and execution. Under Section 106, historic properties are those prehistoric and historic resources that are listed or eligible for listing in the National Register of Historic Places (16 USC 470 et seq.). The review process is administered by the Advisory Council on Historic Preservation and the State Historic Preservation Officer (SHPO). Recent changes to the Section 106 process have somewhat increased the role and authority of the SHPO and reduced the role of the Advisory Council.

#### STATE REGULATORY OVERSIGHT

With the CPUC as the lead agency, California policies and regulations are the primary source of regulations and guidelines for the project.

# **State Historical Building Code**

In California, the State Historical Building Code (SHBC) provides some degree of flexibility to owners of historic structures towards meeting building code requirements. The SHBC standards and regulations are performance-oriented—that is, the SHBC is applied in concert with design and historical disciplines—rather than more prescriptive housing codes, which are mostly devoted to maintaining life-safety standards. Jurisdictions must use the SHBC when dealing with qualified historical buildings, structures, sites, or resources in permitting repairs, alterations and additions necessary for the preservation, rehabilitation, relocation, related reconstruction, change of use, or continued use of a historic property. The State Historical Building Safety Board has adopted the following definition for a qualified historical house or resource:

A qualified historical building or structure is any structure, collection of structures, and their associates sites, deemed of importance to the history, architecture or culture of an area by an appropriate local, state, or Federal governmental jurisdiction. This should include designated structures declared eligible or listed on official national, state, or local historic registers or official inventories such as the National Register of Historic Places, State Historic Landmarks, State Points of Historical Interest, and officially adopted city or county registers or inventories of historical or architecturally significant sites, places, or landmarks.

Under the provisions of the SHBC, new construction or modifications, such as placing a generating station or other fiber optic facility in a historic building must conform to prevailing codes, although the SHBC requires enforcing agencies to accept any reasonable alternatives to the regular code when dealing with qualified historical buildings. The alternative building standards and regulations encompassed by the SHBC are intended to facilitate the renovation in a manner that assists in the preservation of original or restored architectural elements and features, encourages energy conservation, provides a cost-effective approach to preservation, and ensures the safety of occupants.

#### LOCAL REGULATORY OVERSIGHT

The policies and regulations of the various counties as they apply to historical resources in the project area are limited. Each affected county has policies (ordinances and General Plans) that mimic CEQA and also reflect local policy on the preservation and enhancement of cultural resources.

## **Contra Costa County General Plan**

The Contra Costa County General Plan (1996) addresses policies and procedures to mitigate impacts to prehistoric and historic cultural resources. These policies and procedures were intended to provide direction in the event of the discovery of archaeological resources during development or construction activities. The Contra Costa County General Plan outlines the following policies, which pertain to historic and archaeological resources located within the county:

- <u>Policy 9-28</u>: Areas which have identifiable and important archaeologic or historic significance shall be preserved for such uses, preferably in public ownership.
- <u>Policy 9-29</u>: Buildings or structures that have visual merit and historic value shall be protected.
- Policy 9-30: Development surrounding areas of historic significance shall have compatible and high quality design in order to protect and enhance the historic quality of the area.

• Policy 9-31: Within the Southeast County area, applicants for subdivision or for land use permits to allow non-residential uses shall provide information to the County on the nature and extent of the archaeological resources that exist in the area. The County Planning Agency shall be responsible for determining the balance between the multiple uses of the land with the protection of resources (Contra Costa County, 1996).

## City of Richmond

The City of Richmond General Plan contains a set of policies within the Conservation Element that provides guidance for the preservation of local historical and archaeological resources. Policies that would be applicable to the Proposed Project include:

- <u>Policy OSC-E.1</u>: Require archaeology reconnaissance surveys for all projects within an archaeological sensitivity area. When cultural resources are located, measures to deal with the historic resource shall be recommended by a qualified archaeologist (Archaeological Sensitivity areas are identified on the Archaeology map prepared by the California Archaeological consultant, 1981, and is on file in the Planning Department).
- <u>Policy OSC-E.2</u>: Protect notable historic, archaeological, and cultural sites from destruction (City of Richmond, 1994).

## **City of Hercules**

The City of Hercules General Plan contains a set of polices related to the preservation of local historical and archaeological resources. Policies that would be applicable to the proposed project include:

• Policy 12a: Prehistoric Resources shall be identified and preserved to the extent feasible. If previously unknown subsurface cultural resources are discovered during excavation activities on identified parcels or elsewhere in the study area, excavation would be temporally halted and an archaeologist consulted as to the importance of the resources. Should the archaeologist determine that the resources are important; the project sponsor would follow the procedures described in Program 12a.2, outlined in the Parks and Open Space Element of the General Plan (City of Hercules, 1998).

The City of Hercules Zoning Ordinance identifies an Historic Town District, which contains specific design standards for the district, however, after further evaluation, it has been determined that the Pipeline alignment does not pass through this district.

## East Bay Regional Park District

Shoreline Regional Park is within the East Bay Regional Park District. The East Bay Regional Park District's Ordinance 38 provides the regulatory framework to govern park uses within each of the parks under its jurisdiction. Chapter VIII of Ordinance 38 outlines policies for the protection of Important Park Features. Section 806 of Chapter VIII pertains specifically to

Archaeological Features within park boundaries. Section 806 specifically states that: "No person shall damage, injure, collect or remove any object of paleontological, archaeological or historical interest or value located on District parklands. In addition, any person who willfully alters, damages, or defaces any object of archaeological or historical interest or value or enters a fenced and posted archaeological or historical site shall be arrested or issued a citation pursuant to Penal Code Section 622-1/2."

# **City of Martinez**

Chapter 22.47 of Title 22 of the City of Martinez Zoning Code pertains to the preservation of structures and districts, which significantly contribute to the cultural and architectural heritage of the City. The ordinance bestows the Martinez Planning Commission with the responsibility of preserving the architectural heritage of the City of Martinez. It gives the Commission the authority to conduct surveys of structures, maintain a register of cultural and historic resources, and adopt guidelines for the designation of such resources. The ordinance requires the Commission to adopt prescriptive standards to be used in reviewing applications for permits to alter, remove, or destroy historic or cultural resources, or contributing structure to a historic district. From available maps, the project alignment does not intersect with any local historic district and as indicated in the Basin and Associates Report, no historic structures reside within project alignment. Consequently, Chapter 22.47 of the City of Martinez Zoning Code would not apply to this project.

# CULTURAL RESOURCE IMPACT DISCUSSION

The primary potential impacts to cultural resources and, more specifically, to archaeological and paleontological resources in the ground, would occur as a result of construction-related activities from trenching operations involved with the installation of the 5,500-foot replacement pipeline segment in the city of Martinez and other ground-disturbing activities. Because the proposed change to the use of the Pipeline for transport of crude oil, black oils, and refined petroleum product would not materially change the surrounding subsurface and surface features, this is not expected to adversely affect cultural resources. In addition, the Pipeline would be maintained and safety procedures would be implemented to mitigate damage from oil spills, which could cause adverse effects to known or unknown cultural resources. Excavation into a significant resource could compromise the significance of an historic or archaeological site, disturb the integrity and context, unearth human remains, impair the scientific value of the resource, or otherwise damage non-renewable resources. However, ground-disturbing activities associated with placement of the Pipeline would be linear and relatively narrow within the 50-foot construction easement

The original cultural resource investigation conducted for the Pipeline in 1974 concluded, "no archaeological values of significance would be affected by the proposed pipeline." Moreover, the location of the replacement pipeline segment was investigated by Basin Research Associates (2000) and it was determined that the replacement would not adversely effect known cultural resources. Ground disturbance, however, can uncover buried sites that were not visible during the original investigation.

a) The definition of "historical resource" includes archaeological resources listed in or formally determined eligible for listing in the California Register and, by reference, the National Register of Historic Places, California Historical Landmarks, Points of Historical Interest, and local registers (Sections 5020.1(j) and 5024.1 of the Public Resources Code). Two historic land grants were found within the vicinity of the Pipeline alignment, the Rancho Las Juntas east of the Arroyo Del Hambre and the Rancho Canada Del Hambrey Las Bolsas to the west of the 5,500-foot replacement segment. However, no historical archaeological sites or historic structures have been previously recorded in the project area.

Historic maps dating 1870 to 1883 indicate that areas to the east and west of the Martinez Intermodal Station are considered to be highly sensitive for both surface and buried historic cultural resources based on the abundance of activity historically, including construction of the railroad, nearby Grangers' Wharf, and land reclamation. However, most of the pipeline construction would be within areas previously disturbed by construction of the railroad and paved roads. The archaeological field inventory conducted by Basin Research Associates, which included a pedestrian survey, concluded that no evidence of prehistoric or historically significant archaeological resources was observed within the disturbed railroad rights-of-way and paved roadways adjacent to the railroad (Basin Research Associates, 2000). As a result of the development in the area, traditional foot (or pedestrian) survey methods is an unreliable method for identifying subsurface cultural resources. Under such circumstances, construction monitoring by qualified archaeological monitors may be substituted for survey, augering or test pitting, or pre-construction data recovery.

As currently proposed, no standing historical resources (buildings or structures) would be directly affected by the proposed project.

Impact 2.E-1: Construction of the 5,500-foot replacement pipeline segment may cause substantial adverse changes to the significance of currently unknown cultural resources. This would be a less than significant impact with implementation of Mitigation Measures 2.E-1a, 2.E-1b, and 2.E-1c.

Mitigation Measure 2.E-1a: SPBPC shall appoint an environmental monitor for this project who shall consult with a cultural resources specialist, or specialists, to monitor archaeological issues which may arise during the course of ground disturbing activities. The environmental monitor shall be appointed at least 30 days prior to the start of project-related ground disturbance and grading, site or project mobilization, site preparation or excavation activities, implementation of erosion control measures, or movement or parking of heavy equipment or other vehicles onto or over unpaved or natural areas. At that time, SPBPC shall also confirm in writing to CPUC staff that the environmental monitor consulted with an approved cultural resources specialist(s) and that the environmental monitor will be available at the start of the project and is prepared to implement the mitigation measures.

SPBPC shall provide CPUC staff with the name(s) and statement of qualifications of its designated cultural resources specialist(s) with whom the environmental monitor consulted at least 30 days prior to the start of construction. The CPUC staff shall review the qualifications and approve or disapprove of the environmental monitor and the designated cultural resource specialist(s). The statement of qualifications must be sufficient to substantiate that the specialist(s) meets the Secretary of the Interior's proposed Historic Preservation Qualification Standards as published in the Federal Register (United States Department of the Interior, 1997). The assigned cultural resource monitor shall determine the period and duration of the monitoring schedule based both on site conditions and professional judgment regarding the probability of encountering cultural resources during construction.

Mitigation Measure 2.E-1b: In the event that prehistoric, historic, or paleontological resources are encountered during construction, all work shall immediately stop within 100 feet of the resource. In the event of a paleontological find, the environmental monitor shall notify a qualified paleontologist of unanticipated discoveries in order to evaluate the find. The paleontologist shall notify the CPUC monitor and the CPUC staff to determine procedures that would be followed before construction is allowed to resume at the location of the find. In the event the find is cultural in nature, the project cultural resource specialist(s) shall follow accepted professional standards in recording any find including submittal of the standard Department of Parks and Recreation (DPR) Primary Record forms (Form DPR 523) and locational information to the California Historical Resources Information Center office (Northwestern Information Center). The environmental monitor shall also consult with a project cultural resource specialist to evaluate such resources for significance per California Register of Historical Resources eligibility criteria (Public Resources Code Section 5024.1: Title 14 CCR Section 4852). If the specialist(s) determines that the find does not meet the CEQA standards of significance, construction shall proceed. In the case of both paleontologic and cultural resources, if the specialist(s) determines that further information is needed to evaluate significance, the SPBPC and the CPUC staff shall be notified and a data recovery plan shall be prepared.

The Data Recovery Plan shall delineate a plan and timetable for evaluating the find. The Plan shall also emphasize the avoidance, if possible, of significant impacts to archaeological or paleontological resources. If avoidance or preservation is not possible, the acquisition of data from the site or salvage through excavation that produces qualitative and quantitative data sets of scientific value may be considered an effective mitigation measure for damage to or destruction of the deposit (Public Resources Code Section 21083.2 (d); Society of Vertebrate Paleontology 1991). Upon approval of this Plan by the CPUC staff, the Plan shall be implemented prior to reactivation of any project activities within 100 feet of the resources' boundary.

Mitigation Measure 2.E-1c: Prior to the commencement of construction or ground distributing activities, all construction personnel shall receive

environmental training in a manner that will inform all personnel of the possibility of encountering cultural resources.

All construction personnel involved in activities that may uncover prehistoric resources shall be trained in the identification of prehistoric resources, which could include flaked stone, projectile points, mortars, pestles, and soil containing shell and bone, or human burials. Historic resources could include stone or adobe foundations or walls, structures and remains with square nails, and refuse deposits. Construction personnel shall also be informed of the potential to uncover paleontological resources, which could include true fossils, trace fossils, and/or breas. The level of training for construction activities shall be sufficient such that the workers will know when to call their supervisors to investigate objects that may be a cultural resource. Supervisors shall receive sufficient training to determine when a cultural resources specialist should be contacted to identify any found objects. If cultural resources are encountered during construction, the construction crew shall halt work in the area and not collect or disturb the materials until the environmental monitor, appointed under Mitigation Measure 2.E-1a, has evaluated the location and determined an appropriate mode of action.

# Significance After Mitigation: Less than significant.

b) Section 21083.2 of the of the Public Resources Code defines an archaeological resource as a archaeological artifact, object, or site, which it can be clearly demonstrated that, without merely adding to the current body of knowledge, there is a high probability that it: (1) contains information needed to answer important scientific research questions and there is a demonstrable public interest in that information; (2) has a special and particular quality such as being the oldest of its type or the best available example of its type; or (3) is directly associated with a scientifically recognized important prehistoric or historic event or person. Appendix K of the CEQA Guidelines goes beyond Section 21083.2, suggesting additional criteria to guide the Lead Agency in making a determination of uniqueness. These include that the resource be at least 100 years old and possess "substantial stratigraphic integrity" (i.e., is substantially undisturbed); and the resource involves "important" research questions that historical research has shown can be answered only with archaeological methods.

As mentioned above, the area of primary concern regarding impacts to cultural resources involves construction of the 5,500-foot replacement pipeline segment. According to the records research conducted by the Northwest Information Center (File No. 00-454) for the purposes of the Basin Research Associates (2000) report, two recorded archaeological sites, a lithic scatter and a bedrock milling site, are located on the slopes to the southwest of the project site, and a large habitation reported along the banks of the arroyo to the south in the vicinity of Martinez City Hall. However, based on historic reconstructions of the bayshore and marsh margins, the project area was inundated during prehistoric times. Given this environmental setting, there is less probability for encountering substantial

archaeological resources in the project area. In addition, Basin Research Associates (2000) concluded that on the basis of the archival review and field survey, the proposed pipeline replacement will not cause a significant impact to archaeological resources. Nevertheless, this does not preclude the possible existence of subsurface cultural resources within the replacement pipeline segment project area.

Impact 2.E-2: Construction of the replacement pipeline may cause substantial adverse changes to the significance of currently unknown archaeological resources. This impact would be less than significant with application of Mitigation Measure 2.E-2.

Although the previously conducted surveys revealed no new cultural resources (Basin Research 2000), this does not conclusively demonstrate the nonexistence of subsurface cultural resources on the project site. Traditional foot survey methods are constrained due to variation in the natural landscape, such as railway built settings that can obscure surface evidence. If historical resources, unique archaeological resources, or traditional cultural properties do indeed exist on the project site, grading and other construction related activities could cause significant impacts to the scientific value of those resources.

Mitigation Measure 2.E-2: Implement Measures 2.E-1a, 2.E-1b, and 2.E-1c.

**Significance After Mitigation:** Less than significant.

c) The 5,500-foot replacement pipeline project site contains recent artificial fill and possibly elements of unconsolidated alluvial fan and fluvial deposits (Helley and Graymer 1997). Artificial fill contains man made deposits of various materials. Alluvial fan deposits are brown or tan, medium dense to dense, gravely sand or sandy gravel that generally grades upward to sandy or silty clay. In both cases, these sediments are not likely to contain fossiliferous elements. In addition, installation of the 5,500-foot replacement pipeline segment would involve shallow excavations primarily in pre-disturbed soils within the UPRR easement and urbanized areas. Given the relatively young geomorphic characteristics of this area, the probability of encountering paleontological resources is substantially reduced. Because significant fossil discoveries can be made even in areas designated as having low potential, excavation activities for the Pipeline could possibly unearth significant paleontological resources contained within intertidal sedimentary deposits.

Impact 2.E-3: Construction of the replacement pipeline may damage or degrade unidentified paleontological remains. This would be a less than significant impact with implementation of Mitigation Measure 2.E-1b and 2.E-1c.

Mitigation Measure 2.E-3: Implement Measures 2.E-1b, and 2.E-1c.

Significance After Mitigation: Less than significant.

d) Impact 2.E-4: Trenching, boring, or other subsurface excavation involved with the project could potentially disturb or destroy human remains from both prehistoric and historic time periods, including those interred outside of formal cemeteries. This is considered a potentially significant impact. This would be a less than significant impact with implementation of Mitigation Measure 2.E-4.

Mitigation Measure 2.E-4: If discovery of human remains occurs during construction, the following provisions shall be followed:

In the event of the accidental discovery or recognition of any human remains in any location other than a dedicated cemetery, the following steps should be taken:

- (1) There shall be no further excavation or disturbance of the site or any nearby area reasonably suspected to overlie adjacent human remains until:
  - (A) The coroner of the county in which the remains are discovered must be contacted to determine that no investigation of the cause of death is required, and
  - (B) If the coroner determines the remains to be Native American:
    - 1. The coroner shall contact the Native American Heritage Commission within 24 hours.
    - 2. The Native American Heritage Commission shall identify the person or persons it believes to be the most likely descended from the deceased Native American.
    - 3. The most likely descendent may make recommendations to the landowner or the person responsible for the excavation work, for means of treating or disposing of, with appropriate dignity, the human remains and any associated grave goods as provided in Public Resources Code Section 5097.98, or
- (2) Where the following conditions occur, SPBPC or its authorized representative shall rebury the Native American human remains and associated grave goods with appropriate dignity on the property in a location not subject to further subsurface disturbance.
  - (A) The Native American Heritage Commission is unable to identify a most likely descendent or the most likely descendent

failed to make a recommendation within 24 hours after being notified by the commission.

- (B) The descendant identified fails to make a recommendation; or
- (C) The landowner or his authorized representative rejects the recommendation of the descendant, and the mediation by the Native American Heritage Commission fails to provide measures acceptable to the landowner.

Upon the completion of the relevant measures above, the cultural resources specialist(s) shall implement Mitigation Measure 2.E-1b.

Significance After Mitigation: Less than significant.

## REFERENCES

Basin Research Associates, Archaeological Resources Assessment – Pipeline Replacement Project North of the City Limits of the City of Martinez, Contra Costa County, 2000.

City of Hercules, City of Hercules General Plan, 1998.

City of Martinez, Martinez Intermodal Station Project Draft Environmental Impact Report, 1994.

City of Martinez, Martinez General Plan, 1995.

City of Pinole, City of Pinole General Plan, 1995.

City of Pittsburg, Pittsburg General Plan, 1988.

City of Richmond, Richmond General Plan, 1994.

Contra Costa County, Contra Costa County General Plan 1995-2010, 1996.

Contra Costa County Planning Department, *Historic Resources Inventory, Contra Costa County*, 1989.

Halley, E.J. & R.W. Greymer. *Geology of Contra Costa County California, and Surrounding Areas.* United States Geologic Survey, Open File Report 97-98.

Treadway, Debbie, California Native American Heritage Commission, personal communication, June 21, 2001.

- National Register of Historic Properties Database, <a href="http://www.cr.nps.gov/nr/research/nris.htm">http://www.cr.nps.gov/nr/research/nris.htm</a>, 2000.
- Northwest Information Center, *Cultural Resource Record Search for the Pipeline along the Union Pacific Railroad in Martinez*, Contra Costa County, 2000.
- Pacific Gas and Electric Company, Proponents Environmental Assessment to Establish market Value for and Sell its Richmond-to-Pittsburg Fuel Oil Pipeline and Hercules Pump Station Pursuant to Public Utilities code Section 367 (B) and 851. Application Number 00-05-035, 2000.
- Pacific Gas and Electric Company, Supplement to Proponents Environmental Assessment to Establish Market Value for and Sell its Richmond-to-Pittsburg Fuel Oil Pipeline and Hercules Pump Station Pursuant to Public Utilities code Section 367 (B) and 851. Application Number 00-05-035, May 2004.
- Society of Vertebrate Paleontology. *Conformable Impact Mitigation Guidelines Committee*. The Society of Vertebrate Paleontology, Policy and Position Statements, 1991.

Issue	es (and	d Sup	pporting Information Sources):	Potentially Significant Impact	Potentially Significant Unless Mitigation Incorporated	Less Than Significant Impact	No Impact
F.	GEOLOGY AND SOILS – Would the project:						
	a)	Expose people or structures to potential substantial adverse effects, including the risk of loss, injury, or death involving:					
		i)	Rupture of a known earthquake fault, as delineated on the most recent Alquist-Priolo Earthquake Fault Zoning Map issued by the State Geologist for the area or based on other substantial evidence of a known fault? Refer to Division of Mines and Geology Special Publication 42.				
		ii)	Strong seismic ground shaking?		$\boxtimes$		
		iii)	Seismic-related ground failure, including liquefaction?		$\boxtimes$		
		iv)	Landslides?			$\boxtimes$	
	b)		sult in substantial soil erosion or the loss of soil?				
	c)	or t pro land	located on geologic unit or soil that is unstable, hat would become unstable as a result of the ject, and potentially result in on- or off-site dslide, lateral spreading, subsidence, uefaction, or collapse?				
	d)	Tab	located on expansive soil, as defined in ole 18-1-B of the Uniform Building Code (1994), ating substantial risks to life or property?				
	e)	use dis <sub>l</sub>	we soils incapable of adequately supporting the of septic tanks or alternative wastewater posal systems where sewers are not available for disposal of wastewater?				

# **SETTING**

## **GEOLOGIC SETTING**

In general, geologic materials consisting of inter-tidal marshland deposits, recent, unconsolidated alluvium, and older, more consolidated bedrock underlie the existing Pipeline corridor. The estuarine sediments found along the shorelines of Contra Costa County are soft, water-saturated mud, peat, and loose sands. The organic, soft, clay-rich sediments along the San Francisco and San Pablo Bays are referred to locally as Bay mud and can present a variety of engineering challenges due to its inherent low strength, compressibility, and saturated conditions. Bay mud and peat are subject to differential settlement under load and can cause slumping and landslides in sloped areas. Under seismically-induced stress, Bay mud can fail by settlement or compression

and result in lateral displacement. In some cases, especially in areas underlain by saturated sand deposits or artificial fill, intertidal areas underlain by Bay mud are susceptible to ground failure associated with liquefaction. Alluvium, eroded from the upland areas adjacent to the Bay margin, is generally interfingered with or adjacent to the intertidal marshland deposits and consists of consolidated and unconsolidated coarse-grained sediments and finer-grained silts and clays. The areas of the Pipeline that are located on Bay mud intertidal deposits extend from Richmond to Hercules and from southern Port Costa to the Mirant Pittsburg Power Plant.

The portions of the Pipeline between Hercules and Crockett are located on bedrock formations consisting of sandstone, conglomerate, and claystone. The Hercules Pump Station is supported on engineered artificial fill and bedrock formations consisting of sandstone, conglomerate, and claystone.

The Pipeline segment from Crockett to Port Costa (unincorporated areas) is underlain by marine mudstone, sandstone, and conglomerate that are part of the Great Valley Sequence. The inherent strength and stability of the Great Valley Sequence bedrock units provides suitable foundation material with stable slopes; however, this bedrock is susceptible to landsliding in certain areas where the bedrock is excessively weathered, sheared, fractured, or contorted.

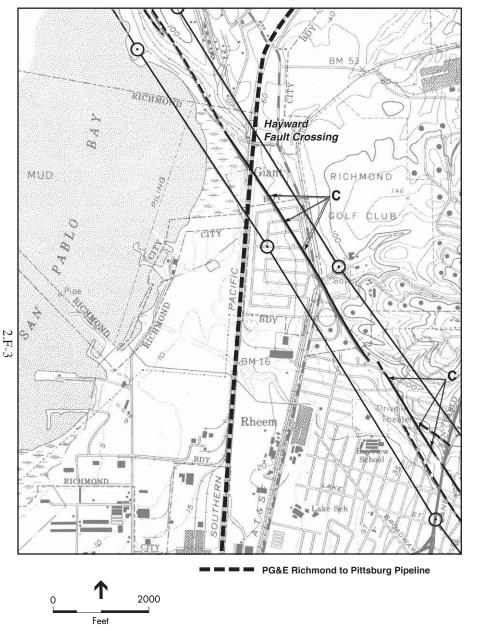
The 5,500-foot replacement pipeline segment in Hercules is located on alluvial deposits. Through Pittsburg, the Pipeline generally runs along the border between the intertidal marshland and alluvial materials.

### SEISMICITY

The Pipeline is located in the San Francisco Bay Area, a region containing both active and potentially active faults and intense seismic activity. The 1997 Uniform Building Code (UBC) locates the entire Bay Area within Seismic Risk Zone 4. Areas within Zone 4 are expected to experience maximum magnitudes and damage in the event of an earthquake (Lindenburg, 1998). The U.S. Geological Survey (USGS) Working Group on California Earthquake Probabilities has evaluated the probability of one or more earthquakes of Richter magnitude 6.7 or higher occurring in the San Francisco Bay Area within the next 30 years. The result of the evaluation indicated a 70 percent likelihood that such an earthquake event will occur in the Bay Area between 2000 and 2030 (USGS, 2003).

## REGIONAL FAULTS

The Pipeline crosses the active Hayward and Concord faults northwest of the City of San Pablo and east of the City of Martinez, respectively (**Figure 2.F-1**). The combined southern and northern segments of the Hayward fault, as well as the San Andreas fault and Calaveras fault, are considered by the USGS to pose the greatest threat of generating at least one earthquake within the next 30 years (USGS, 2003).



Concord Fault Crossing Malt

Alquist-Priolo Fault Rupture Zones

These are delineated as straight line segments that connect encircled turning points so as to define earthquake fault zone segments. Fault traces are delineated by a solid line where accurately located, long dash where approximately located, short dash where inferred, dotted where concealed; query (?) indicates additional uncertainty. Evidence of historical offset indicated by C for displacement by creep or possible creep.

PG&E Richmond-to-Pittsburg Pipeline Divestiture (A.00-05-035 and A.00-12-008) / 204015

**Figure 2.F-1** Alquist-Priolo Fault Rupture Zones

The Pipeline is also located near other active faults, such as the Clayton segment of the Greenville fault located 5 miles south, the West Napa fault located 7 miles north, and the San Andreas fault located 20 miles west. In addition, the existing Pipeline and the proposed 5,500-foot replacement pipeline segment cross or are located immediately adjacent to numerous potentially active faults such as the Franklin, Pinole, and Southampton faults.

#### GEOLOGIC HAZARDS

#### Landslides

A landslide occurs when a mass of rock, soil, and debris is dislodged and displaced down-slope. The susceptibility of land to slope failure is dependent on the slope and geology as well as the amount of rainfall, excavation, or seismic activities. Steep slopes and down-slope creep of surface materials characterize areas most susceptible to landsliding. Landslides are least likely in topographically low alluvial fans and at the margin of the San Francisco Bay.

#### Soil Erosion

Soil erosion is the process whereby soil materials are worn away and transported to another area either by wind or water. Rates of erosion can vary depending on the soil material and structure, placement and human activity. The erosion potential for soils is variable throughout the project area. Soil containing high amounts of silt can be easily erodible while sandy soils are less susceptible to erosion. Excessive soil erosion can eventually lead to damage of building foundations, roadways, and dam embankments. Erosion is most frequently encountered on sloped areas with exposed soil; especially where unnatural slopes are created by cut and fill activities. Soil erosion rates can therefore be higher during the construction phase.

## **Expansive Soils**

Expansive soils possess a "shrink-swell" characteristic. Shrink-swell is the cyclic change in volume (expansion and contraction) that occurs in fine-grained clay sediments from the process of wetting and drying. Structural damage may occur over a long period of time, usually the result of inadequate soil and foundation engineering or the placement of structures directly on expansive soils.

## SEISMIC HAZARDS

## **Surface Fault Rupture**

Seismically induced ground rupture is defined as the physical displacement of surface deposits in response to an earthquake's seismic waves. The magnitude, sense, and nature of fault rupture can vary for different faults or even along different strands of the same fault. Future faulting is generally expected along different strands of the same fault (CDMG, 1997). Ground rupture is considered more likely along active faults, which are referenced above. Lateral movement of a fault trace that is not associated with an earthquake is known as tectonic creep (also referred to as

slip). Under certain conditions, tectonic creep can result in measurable displacement across a fault and eventual damage to structural features placed across the fault trace.

# **Ground Shaking**

Ground movement intensity during an earthquake can vary depending on the overall magnitude, distance to the fault, focus of earthquake energy, and type of geologic material. Areas that are underlain by bedrock tend to experience less ground shaking than those underlain by unconsolidated sediments such as artificial fill. The composition of underlying soils in areas located relatively distant from faults can intensify ground shaking. As the majority of the Pipeline is located in unconsolidated estuarine and alluvial sediments, ground-shaking effects would be amplified during an earthquake.

## Liquefaction

Liquefaction is a phenomenon whereby unconsolidated and/or near saturated soils lose cohesion and are converted to a fluid state as a result of severe vibratory motion. The relatively rapid loss of soil shear strength during strong earthquake shaking results in the temporary fluid-like behavior of the soil. Soil liquefaction causes ground failure that can damage roads, pipelines, underground cables, and buildings with shallow foundations. Liquefaction can occur in areas characterized by water-saturated, cohesionless, granular materials at depths less than 40 feet (ABAG, 1996). In addition, liquefaction can occur in unconsolidated or artificial fill sediments such as those located in reclaimed areas along the margin of San Francisco Bay. The depth of groundwater influences the potential for liquefaction in this area: the shallower the groundwater, the higher potential for liquefaction potential is highest in areas underlain by Bay fills, interstitial sand lenses within the Bay mud, and unconsolidated alluvium.

## **Seismically-Induced Landslides**

As with landslides that occur due to static forces (described above), earthquakes can generate slope failures due to seismic ground motion dislodging slope material. The susceptibility of land (slope) failure during an earthquake is dependent on the level of ground shaking, underlying geology, thickness of alluvial material, and degree of saturation.

#### REGULATORY SETTING

# ALQUIST-PRIOLO EARTHQUAKE FAULT ZONING ACT

The Alquist-Priolo Earthquake Fault Zoning Act (formerly the Alquist-Priolo Special Studies Zone Act), signed into law December 1972, requires the delineation of zones along active faults in California. The purpose of the Alquist-Priolo Act is to regulate development on or near fault traces to reduce the hazard of fault rupture and to prohibit the location of most structures for human occupancy across these traces. Cities and counties must regulate certain development projects within the zones, which includes withholding permits until geologic investigations

demonstrate that development sites are not threatened by future surface displacement (Hart, 1997). Surface fault rupture is not necessarily restricted to the area within an Alquist-Priolo Zone.

#### SEISMIC HAZARDS MAPPING ACT

The Seismic Hazards Mapping Act was developed to protect the public from the effects of strong ground shaking, liquefaction, landslides, or other ground failure, and from other hazards caused by earthquakes. The Act requires the State Geologist to delineate various seismic hazard zones and requires cities, counties, and other local permitting agencies to regulate certain development projects within these zones. Before a development permit is granted for a site within a seismic hazard zone, a geotechnical investigation of the site must be conducted and appropriate mitigation measures incorporated into the project design. The California Geological Survey has not yet completed a preliminary Seismic Hazards Map for the project area.

#### CALIFORNIA BUILDING CODE

The California Building Code is the body of regulations known as the California Code of Regulations (CCR), Title 24, Part 2, which is a portion of the California Building Standards Code (CBSC, 1995). Title 24 is assigned to the California Building Standards Commission, which, by law, is responsible for coordinating all building standards. Under state law, all building standards must be centralized in Title 24 or they are not enforceable (Bolt, 1988).

Published by the International Conference of Building Officials, the Uniform Building Code is a widely adopted model building code in the United States. The California Building Code incorporates by reference the Uniform Building Code (UBC) with necessary California amendments. About one-third of the text within the California Building Code has been tailored for California earthquake conditions (ICBO, 1997).

#### GEOLOGY AND SOILS IMPACTS DISCUSSION

a-i) Portions of the Pipeline are located within an Alquist-Priolo Earthquake Fault Zone, as defined by the California Geological Survey (CGS) (see Figure 2.F-1). The Pipeline crosses the active Hayward and Concord-Green Valley faults northwest of the city of San Pablo and east of the city of Martinez, respectively. The potentially active Franklin, Pinole, and Southampton faults are not zoned as Earthquake Fault Hazard Zones under the Alquist-Priolo Act. Although these faults are susceptible to displacement, especially as secondary movement triggered by a nearby active fault, they are considered less of a seismic hazard than other active Bay Area faults because of their lower probability of activity and low potential to generate surface fault rupture.

In the event of an earthquake on the Hayward fault, sudden offset is expected to be approximately 5 feet of overall horizontal displacement (lateral offset of 3 feet and compression of 4 feet) as estimated by Harding-Lawson Associates (HLA) in 1974. HLA

F. GEOLOGY AND SOILS

determined that lateral fault offset during an event on the Concord-Green Valley fault would be approximately 2 feet with negligible vertical component of movement. Where the Pipeline crosses the Hayward and Concord-Green Valley faults, it is contained within an over-sized, reinforced concrete conduit to provide unrestrained movement for the pipe, thereby reducing overstress caused by sudden offset. Sufficient clearance for the pipe is provided so the pipe can move without being constrained by the walls of the conduit. With this design, the Pipeline is subjected to horizontal and vertical displacements of the conduit but is not directly subjected to ground deformation (Bette, 1974).

The Pipeline crosses the Hayward and Concord-Green Valley faults at angles less than 90 degrees. Because these faults exhibit relative lateral movement, axial elongation or compression can occur as the pipeline is stretched or compressed by surface displacements during an earthquake. The Pipeline is designed to compensate for axial elongation or compression through flexibility provided by a U-shaped pipe configuration. Appropriate stress and strain evaluations were also incorporated into the design of the Pipeline and conduit to ensure that the pipe would withstand dynamic loads from lateral offset of the faults.

The maximum estimated tectonic creep across the northern Hayward fault is 9 (+/- 1) millimeters (0.354 inches) per year (USGS and CDMG, 1996). Tectonic creep on the Hayward fault was estimated by HLA (in 1974) at approximately 3 inches in 10 years of both lateral offset and compression. Tectonic creep on the Concord-Green Valley fault is estimated to creep at 6 millimeters per year. The Concord-Green Valley fault could result in 4 inches of lateral offset in 10 years with 1 inch in 10 years of elongation. Design features of the Pipeline that compensate for displacement, axial elongation, or compression caused by tectonic creep. These features include U-bends and speciallydesigned concrete conduit encasement of the Pipeline to compensate for seismicallyinduced displacement. In addition, the Pipeline employs remote control isolation valves on either side of the Concord-Green Valley fault crossing, and immediately northwest of the Hayward fault crossing to stop the flow of product through the Pipeline in the event that an earthquake causes the Pipeline to displace and rupture. When the control system detects a significant loss of pressure, as would be the case during a pipeline rupture, these isolation valves would activate and close, thus reducing the fuel oil loss at the rupture. HLA recommended that tectonic creep rate and deformation at the Hayward and Concord-Green Valley fault crossings be monitored regularly as creep rates could increase or decrease significantly in the future. PG&E found no documents that provide a record of past tectonic creep monitoring. Although PG&E reports no problems attributable to creep, the Pipeline's present ability to withstand future offset generated by tectonic movement or sudden earthquake displacement cannot be fully determined, because the amount of Pipeline distortion from historical creep is unknown. For example, if tectonic creep on the Hayward fault was to occur at the estimated 9 millimeters per year, it is conceivable that since the Pipeline construction in 1975, this fault segment could have undergone up to 9 inches of displacement. As of 1974, street

curbs built across the Concord-Green Valley fault in the City of Concord were observed to have moved 15 centimeters (6 inches) since 1949 (SFBCDC, 1974).

Impact 2.F-1: The Pipeline may not withstand future offset generated by tectonic movement or sudden earthquake displacement because the amount of pipeline distortion from historical creep is unknown. This would be a less than significant impact with implementation of Mitigation Measure 2.F-1.

Mitigation Measure 2.F-1: Prior to operation of the Pipeline, SPBPC shall perform an evaluation of the effect of tectonic creep on the Pipeline at the Hayward and Concord fault crossings. A civil or geotechnical engineer licensed by the State of California, with expertise in seismic design and structural seismic response, shall conduct this evaluation. The evaluation shall include a review of available geotechnical, engineering, and construction design and testing information to determine original Pipeline bending and compression/elongation capabilities at the fault crossings. The evaluation shall also include an inspection of the Pipeline. The evaluation shall determine the degree to which the Pipeline has been affected by tectonic creep along the Hayward and Concord fault crossings since its installation in the 1970s. This evaluation shall be submitted to the CPUC staff for review of the analysis and recommend actions. Should this evaluation determine that the Pipeline is unable to withstand a major seismic event on the Hayward or Concord fault, or to withstand the further tectonic creep expected along the two faults during the expected operating lifetime of the Pipeline, SPBPC shall undertake necessary repairs or modifications of the Pipeline as recommended by the consulting engineers, and submit documentation to the CPUC staff showing these necessary repairs or modifications, i.e., strengthening sections of the Pipeline or other design modifications to the Pipeline have been completed. In accordance with federal regulations (Title 49, Section 195), the Pipeline shall be inspected on a regular basis, and immediately following a seismic event or any other event that may effect the safety of the Pipeline. The findings of these inspections shall be reported to the State Fire Marshal, which in California assumes responsibility for enforcement of the above regulations for the U.S. Department of Transportation.

**Significance After Mitigation:** Less than significant.

a-ii) In the event of an earthquake on any of the aforementioned faults, the Pipeline would be subject to strong ground shaking. Segments of the Pipeline that extend over intertidal marshland sediments, such as Bay Mud, would likely experience the strongest movement because these soft, saturated sediments tend to amplify the ground movement. For example, during similar seismic events, the pipeline segment that crosses Hastings Slough is likely to experience greater peak ground acceleration than the segment supported by bedrock. The tendency for soft, saturated sediments to amplify ground shaking was observed during the 1989 Loma Prieta earthquake where measured peak ground acceleration in the soft Bay mud and artificial fill sediments near the San Francisco Airport was 0.3 g while the bedrock on Yerba Buena Island measured peak

F. GEOLOGY AND SOILS

ground acceleration of 0.06 g. The maximum peak ground acceleration recorded during the Loma Prieta event was 0.64 g at the epicenter.

HLA's 1974 geotechnical and seismic study evaluated potential seismic ground motion that could be generated in Bay mud and peat materials underlying Hastings Slough during a major Bay Area earthquake. HLA computed peak ground surface accelerations as high as 0.68 g in the Hastings Slough and recommended that the trestle supporting the Pipeline be founded on friction piers driven to depths below the loosely consolidated sediments into more competent and denser sediments. As a result, the segment of the Pipeline crossing Hastings Slough, which is most susceptible to amplified ground shaking, is supported by several 65-foot long, 10-inch square precast, prestressed, concrete piles spaced 55 feet apart. This design is expected to tolerate peak ground acceleration and ground movement generated by a characteristic earthquake on the primary active Bay Area faults. In addition, the existing Pipeline's design meets the American Petroleum Institute (API) and industry standards that consider effects of seismic ground shaking in the design parameters of fuel and oil facilities. In any major seismic event, ground motion could be excessive and generate movement beyond what some structural elements could tolerate, resulting in minor structural damage such as broken welds, loosened anchoring structures or minor linear distortions to the Pipeline itself. This type of damage would be detected during post-earthquake pipeline inspections and repaired in a timely manner to avoid extended delays in pipeline service or in the worse case, pipeline leakage. As mentioned above, remote control isolation valves are installed on either side of the Concord fault crossing, and immediately northwest of the Hayward fault crossing to stop the flow through the Pipeline in the event of a major leak caused by earthquake damage. Considering original seismic and geotechnical evaluation, resulting original 1975 design and construction of the Pipeline and support structures, and safety elements such as isolation valves and routine inspections, the impacts related to potential pipeline rupture due to earthquake ground shaking is less than significant. Furthermore, Mitigation Measure 2.F-1 ensures that the existing pipeline will be evaluated for the effects of tectonic creek and modified or repaired as necessary to keep potential seismic impact less than significant.

The 5,500-foot replacement pipeline segment would be located in an area subject to strong seismic ground shaking. Similar to the existing pipeline segments and facilities described above, the 5,500-foot replacement segment could be subjected to damage occurring as a result of a major seismic event. Significant damage resulting in pipeline rupture or long-term service interruptions could occur if the seismic event generated ground motions exceeding what the Pipeline and support structure could tolerate. While complete pipeline failure is not anticipated, seismic ground motion could cause damage requiring temporary service disruption, and post-earthquake inspections. Damage could include broken welds or minor linear distortion. Seismic ground shaking along the 5,500-foot replacement segment is unavoidable but appropriate site evaluation,

F. GEOLOGY AND SOILS

engineering analysis, and structural design, as addressed in **Mitigation Measure 2.F-2**, could reduce the potential for damage caused by earthquakes.

Impact 2.F-2: The 5,500-foot replacement pipeline segment could be subjected to strong ground shaking during a seismic event, potentially resulting in pipeline rupture or long-term service interruption. This would be a less than significant impact with implementation of Mitigation Measure 2.F-2.

Mitigation Measure 2.F-2: Prior to commencing construction activities for the 5,500-foot replacement pipeline segment, SPBPC shall prepare a geotechnical analysis for the 5,500-foot replacement pipeline route in Martinez. The geotechnical analysis shall include an analysis of ground shaking effects, liquefaction potential, earthquake-induced settlement, and other seismic hazards and provide recommendations to reduce these hazards. The geotechnical and seismic evaluation shall be conducted by a Californiaregistered geotechnical engineer and shall include appropriate evaluation of anticipated ground motion using currently accepted seismic parameters and methods. Subsurface exploration and soil testing, where appropriate, shall be conducted to assess the soil and bedrock conditions along the proposed 5,500foot replacement pipeline segment. Where applicable, structural and seismic design parameters shall conform to the current Uniform Building Code (UBC) and the API standards. The geotechnical evaluation shall be submitted to the CPUC staff for review of the analysis and recommendations such as modifications to the proposed design to strengthen sections of the Pipeline. Based on the geotechnical analysis, recommendations of the geotechnical engineer on issues such as, seismic and corrosion concerns under two water crossings, shall be incorporated into the design and construction of the 5,500foot replacement pipeline segment. In addition to complying with all applicable local, state, and federal policies, codes, and regulations, SPBPC shall submit documentation to the CPUC staff showing these recommendations were implemented.

**Significance After Mitigation:** Less than significant.

a-iii) The Pipeline is likely to be susceptible to liquefaction hazards in locations where the Pipeline crosses estuarine soils with high water table conditions, such as through portions of Richmond and in Hastings Slough. Liquefaction of sediments could result in settlement or distortion of the Pipeline causing it substantial damage, particularly in Hastings Slough where the Pipeline crosses through marshland. As mentioned above, liquefaction occurs when ground motion suddenly decreases the strength of cohesionless saturated sediments (i.e. sand) by collapsing the grain structure. Hastings Slough is underlain by saturated Bay mud with scattered locations of cohesionless sand that were found to be shallow and somewhat dense, therefore, ground failure due to liquefaction was not considered probable at Hastings Slough (Bechtel, 1974). Review of the soil exploration logs provided in the 1974 HLA report supports the finding that although cohesionless materials are present at relatively shallow depths in the slough, they are

underlain by progressively denser cohesive clays (older Bay mud) to the maximum depth explored of about 55 feet. However, if liquefaction were to occur in localized areas in Hastings Slough, it is unlikely to cause ground failure capable of damaging the Pipeline because the Pipeline is supported by driven piles which extend through the loose, saturated Bay mud and peat deposits, and penetrate the underlying stiff, consolidated clays. The denser cohesive clays provide the friction necessary to support the piers. Given that the Pipeline support piers are deep enough not to be affected by liquefaction, impacts related to liquefaction ground failure are considered less than significant.

Impact 2.F-3: The 5,500-foot pipeline replacement pipeline segment in Martinez would be subject to liquefaction hazards. This would be a less than significant impact with implementation of Mitigation Measure 2.F-3.

Mitigation Measure 2.F-3: Implement Mitigation Measure 2.F-2.

Significance After Mitigation: Less than significant.

- a-iv) Although the majority of the Pipeline is located in flat areas along the shoreline, several parts of Richmond, Pinole, Hercules, Rodeo, Martinez, and Pittsburg are filled reclaimed areas with high landslide potential. In addition, many parts of Crockett and Port Costa are over 26 percent in slope and have inherent slope instability. An assessment of the Pipeline route was conducted by HLA prior to pipeline construction in 1975 for the purpose of identifying areas of potential slope instability. Recommendations were then provided by HLA for relocation of the pipeline to avoid or minimize pipeline susceptibility to slope failure hazards. These recommendations were incorporated into final pipeline routing in 1975. In most cases, the Pipeline easement is situated on a flat slope cut bench (i.e. railroad right of way) and the Pipeline placed at sufficient distance from the slope to avoid potential damage. Appropriate engineering evaluation and the subsequent rerouting of the pipeline away from potentially unstable slopes reduced potential landslide impacts to a less than significant for the original Pipeline alignment.
- b) Operation of the Pipeline would not result in substantial erosion or the loss of topsoil. Construction activities associated with installation of the replacement pipeline segment would involve trenching or boring, and could potentially result in soil erosion if exposed soils were subject to heavy winds or rains. The use of construction best management practices such as, erosion fences and hay wattles, typically implemented as part of construction would ensure that potential soil erosion remains at a less than significant level.
- c) See a-iii and a-iv, above.
- d) Expansive soil conditions underlying the existing pipeline do not pose a concern because site geologic investigation and site preparation completed prior to construction of the Pipeline was sufficient to eliminate or correct soil conditions that would have the

tendency to harm the Pipeline. Incorporation of geotechnical recommendations for the new 5,500-foot replacement pipeline segment would reduce potential impacts associated with expansive soils.

Impact 2.F-4: Portions of the 5,500-foot replacement pipeline segment may be located in areas with expansive soils. This would be a less than significant impact with implementation of Mitigation Measure 2.F-4.

Mitigation Measure 2.F-4: Implement Mitigation Measure 2.F-2.

Significance After Mitigation: Less than significant.

e) The project would not include the installation of septic tanks or other alternative wastewater disposal systems.

# REFERENCES – Geology and Soils

- Association of Bay Area Governments (ABAG), *Excerpts from CDMG DRAFT Study Guidelines* <a href="http://www.abag.ca.gov/Bayarea/eqmaps/liquefac/lqguide.html">http://www.abag.ca.gov/Bayarea/eqmaps/liquefac/lqguide.html</a>, 1996.
- Bechtel, *Concord Fault, Hastings Slough Fuel Oil Pipeline Crossings*, Prepared for Pacific Gas and Electric Company, 1974.
- Bolt, B., Earthquakes, W.H. Freeman and Company, New York, New York, 1988.
- California Building Standards Commission, California Building Code, Title 24, Part 2, 1995.
- California Department of Conservation, Division of Mines and Geology, *Geologic Map of the Santa Rosa Quadrangle*, Regional Geologic Map Series, Map No. 2A, Scale 1:250,000, second Printing, 1999.
- California Department of Conservation, Division of Mines and Geology, *The Loma Prieta (Santa Cruz Mountains) California, Earthquake of 17 October 1989* Special Publication 104, 1990.
- California Department of Conservation, Division of Mines and Geology, in cooperation with the United states Geological Survey, *Probabilistic Seismic Hazard Assessment for the State of California*, CDMG Open-File Report 96-08 and USGS Open-file Report 96-706, 1996.
- Ellen, S.D., Wentworth, C.M., *Hillside Materials and Slopes of the San Francisco Bay Region, California*, U.S. Geological Survey Professional Paper 1357, 1995.
- Harding Lawson Associates, Summary Report: Point Richmond Antioch Fuel Oil Pipeline, Pacific Gas and Electric Company, Contra Costa County, California, November 12, 1974.
- Hart, E.W., Fault Rupture Hazard Zones in California: Alquist-Priolo Special Studies Zones Act of 1972 with Index to Special Studies Zones Maps, California Division of Mines and Geology, Special Publication 42, 1990, revised and updated, 1997.

- Helley, E.J., LaJoie, K.R., *Flatland Deposits of the San Francisco Bay Region, California*. U.S. Geological Survey Professional Paper 943, 1979.
- International Conference of Building Officials, Uniform Building Code, ICBO, Whittier, California, 1994, updated, 1997.
- Lindeburg, M., Seismic Design of Building Structures: A Professional's Introduction to Earthquake Forces and Design Details, Professional Publications Inc., 1998.
- Pacific Gas and Electric Company, Supplement to Proponents Environmental Assessment to Establish Market Value for and Sell its Richmond-to-Pittsburg Fuel Oil Pipeline and Hercules Pump Station Pursuant to Public Utilities code Section 367 (B) and 851. Application Number 00-05-035, May 2004.
- San Francisco Bay Conservation and Development Commission, *Engineering Criteria Review Board* minutes, Pacific Gas and Electric Company Fuel Oil Pipeline, Richmond to Antioch, BCDC Application no. 2-74, February 26, 1974.
- U.S. Geological Society (USGS) Working Group on California Earthquake Probabilities (WG02), *Is a Powerful Quake Likely to Strike in the Next Thirty Years?*, USGS Fact Sheet 039-03, 2003.

Issue	Issues (and Supporting Information Sources):			Potentially Significant Unless Mitigation Incorporated	Less Than Significant Impact	No Impact
G.	HAZARDS AND HAZARDOUS MATERIALS – Would the project:					
	a)	Create a significant hazard to the public or the environment through the routine transport, use, or disposal of hazardous materials?				
	b)	Create a significant hazard to the public or the environment through reasonably foreseeable upset and accident conditions involving the release of hazardous materials into the environment?				
	c)	Emit hazardous emissions or handle hazardous or acutely hazardous materials, substances, or waste within one-quarter mile of an existing or proposed school?				
	d)	Be located on a site which is included on a list of hazardous materials sites compiled pursuant to Government Code Section 65962.5 and, as a result, would it create a significant hazard to the public or the environment?				
	e)	For a project located within an airport land use plan or, where such a plan has not been adopted, within two miles of a public airport or public use airport, would the project result in a safety hazard for people residing or working in the project area?				
	f)	For a project within the vicinity of a private airstrip, would the project result in a safety hazard for people residing or working in the project area?				
	g)	Impair implementation of or physically interfere with an adopted emergency response plan or emergency evacuation plan?				
	h)	Expose people or structures to a significant risk of loss, injury or death involving wildland fires, including where wildlands are adjacent to urbanized areas or where residences are intermixed with wildlands?				

# **SETTING**

# **DEFINITIONS**

For purposes of this analysis, materials and waste may be considered hazardous if they are poisonous (toxic), can be ignited by an open flame, corrode other materials, or react violently, explode or generate vapors when mixed with water (reactivity). The term "hazardous material" is defined in law as any material that, because of quantity, concentration, or physical or chemical characteristics, poses a significant present or potential hazard to human health and safety or to the

environment.<sup>1</sup> Hazardous materials have been and are commonly used in commercial, agricultural, and industrial applications as well as in residential areas to a limited extent.

A hazardous waste is any hazardous material that is discarded, abandoned, or recycled. The criteria that render a material hazardous also make a waste hazardous (California Health and Safety Code Section 25151). If improperly handled, hazardous materials and wastes can result in public health hazards if released to the soil or groundwater or through airborne releases in vapors, fumes, or dust. Soil and groundwater that have concentrations of constituents higher than certain regulatory levels must be handled and disposed of as hazardous waste when excavated or pumped from an aquifer. The California Code of Regulations, Title 22, Sections 66261.20-24 contains technical descriptions of characteristics that could cause soil or groundwater to be classified as hazardous waste.

#### PIPELINE HISTORY AND EXISTING CONDITIONS

# **Pipeline Design and Fuel Transport**

The Pipeline was originally designed to deliver fuel oil at a pumping rate between 1,200 to 3,000 gallons per minute (gpm). Fuel oil is a viscous petroleum product that is used to generate steam in commercial power plants as well as to heat residential buildings. To efficiently transport fuel oil, the viscosity of the fuel oil is lowered by heating it in a process heater to temperatures that range from 150 to 200 degrees Fahrenheit prior to pumping.

Regular transportation of fuel oil through the Pipeline ceased in 1982.<sup>2</sup> The Pipeline was then operated on an as needed basis; the last shipment of fuel oil occurred in 1991 when quantities of cutter stock were occasionally moved through the Pipeline to verify its integrity. Then, in 1998, a 4,000-foot segment of the Pipeline in Martinez was capped, filled, and isolated to allow for installation of two additional railroad tracks and relocation of the Martinez Intermodal Rail Station (PG&E, 2004).

# **Pipeline Maintenance**

Since a portion of the Pipeline was capped, filled, and isolated in 1998, PG&E has continued to maintain the remaining 35 miles of Pipeline. Cleaning plugs, commonly called "pigs," were run through the Pipeline in 1998 and 1999 to remove residual oil. To minimize pipeline corrosion, portions of the Pipeline that are above the water table were then filled with an inert gas<sup>3</sup> and portions of the Pipeline that are below the water table were filled with water treated with corrosion inhibitors.<sup>4</sup> The Pipeline is also equipped with cathodic protection devices that protect against galvanic rust and corrosion. To ensure the cathodic protection devices remain effective,

<sup>1</sup> State of California, Health and Safety Code, Chapter 6.95, Section 25501(o).

<sup>&</sup>lt;sup>2</sup> Fuel oil and cutter stock is still stored in aboveground storage tanks at the Hercules Pump Station.

<sup>&</sup>lt;sup>3</sup> Mostly nitrogen and air.

<sup>&</sup>lt;sup>4</sup> When the Pipeline is returned to service the release of the inert gas to the atmosphere will not cause any impacts and SPBPC will be required to address disposal of the treated water per existing discharge permits.

readings are taken weekly. Pipeline control and communications equipment as well as the entire length of the Pipeline are checked bimonthly.

In addition to routine maintenance, the Pipeline is periodically hydrostatically tested and checked with a smart pig device. A smart pig measures the thickness of the pipe wall and can detect deterioration of the strength of the pipe wall. The Pipeline was most recently tested with a smart pig in 1995. Based on maintenance procedures and the results of the most recent smart pig test, the physical integrity of the Pipeline is judged to be sound.

#### **Leak Detection**

The Pipeline also incorporates a leak detection system. Leak detection sensors, located along the Pipeline, measure drops in pressure. When the leak detection sensors detect reduced pressure, and thus, the location of a potential pipeline leak, this information is sent to the control room. Under the proposed project, SPBPC would operate the Pipeline and if a leak is detected by the leak detection sensors, a signal would be sent to SPBPC's control room.<sup>5</sup> Pipeline leaks can be minimized by closing remote control isolation valves which are located no more than 10 miles apart along the length of the Pipeline. These valves are currently inspected once every six months, as required by the California Health and Safety Code, to insure proper function.

# Other Pipelines in the PG&E Pipeline Corridor

Within the corridor traversed by the Pipeline, there are several other petroleum product pipelines. These pipelines are parallel and in close proximity to the Pipeline for short distances and occasionally cross the Pipeline route. Several Kinder-Morgan petroleum product pipelines are parallel to the Pipeline segment between Richmond and Martinez. The Pipeline is also crossed by several Chevron petroleum and natural gas lines in northern Richmond. In the vicinity of the Pump Station, the Pipeline is the only one in close proximity to the Pump Station property, although several Chevron pipelines pass less than one-mile south of the Pump Station. Several natural gas lines owned by Shell's affiliates and Tesoro parallel the Pipeline between Martinez and Bay Point. Just west of Pittsburg, several Chevron, Shell-affiliate, and Kinder-Morgan petroleum liquid and/or natural gas lines parallel the Pipeline route. Because these other pipelines are within close proximity to the Pipeline, there is the potential for cumulative impacts to occur during future operation of the Pipeline. These potential cumulative impacts are discussed in Section 2.Q, *Mandatory Findings of Significance*.

### PIPELINE REPLACEMENT

As described above, in 1998, PG&E capped, filled, and isolated a 4,000-foot segment of the pipeline in Martinez to allow for installation of two additional railroad tracks and relocation of the Martinez Intermodal Rail Station. Because this segment was isolated, the entire length of the Pipeline cannot currently be used to transport product, although product movements could still be achieved between points on either side of the isolated pipeline segment in Martinez. PG&E has

<sup>&</sup>lt;sup>5</sup> Currently, all of Shell's pipelines are operated from a control center in Houston, Texas.

obtained a 20-foot permanent easement from the City of Martinez and East Bay Regional Park District to allow for the installation of a 5,500-foot replacement pipeline segment. According to information supplied by SPBPC, the 5,500-foot replacement pipeline segment will be designed to the latest American Petroleum Institute Standard (APIS) and the size and grade of the pipe would be consistent with the extant section (16-inch outside diameter, 0.281-inch wall thickness, and material grade X-46). To minimize potential disturbance by the general public, the replacement pipeline segment would be located a minimum of 42-inches below ground. SPBPC would follow standard construction procedures for below ground utility work, such as notifying Underground Service Alert (USA) to minimize the potential for damage to existing underground utilities, and obtain encroachment permits from both the City of Martinez and the East Bay Regional Park District for construction activities.

The proposed route for the 5,500-foot replacement pipeline segment in Martinez has not yet been assessed for the potential to encounter hazardous materials during construction, although a portion of the replacement segment would be located near the new Martinez Intermodal Station, which was previously assessed prior to its construction in the late 1990s. The *Martinez Intermodal Station Project Environmental Impact Report* (City of Martinez, 1994) identified several contaminated areas within the vicinity of the Martinez Intermodal Station. These included the Union Pacific Railroad Corporation Yard, which was contaminated from a diesel tank removal in 1987 and the City of Martinez Corporation Yard (underground waste oil contamination in 1987). However, both of these locations are south of the Union Pacific Railroad tracks and are not directly adjacent to the 5,500-foot replacement pipeline segment (PG&E, 2004).

### **SCHOOLS**

Schools near the existing Pipeline were built either prior to construction of the Pipeline and Hercules Pump Station or while the Pipeline and Pump Station were in operation. There are no schools within 1/4 mile of the proposed route for the 5,500-foot replacement pipeline segment in Martinez. However, there are eight schools within 1/4 mile of other portions of the Pipeline. The impacts of the Pipeline on the schools are described below in the *Hazards and Hazardous Materials Impacts Discussion*.

## REGULATORY SETTING

#### PIPELINE SAFETY

The U.S. Department of Transportation Office of Pipeline Safety (OPS) has primary responsibility for safety oversight of pipeline operations. In California, OPS has delegated the responsibility for periodic safety inspections of oil pipelines to the California Office of the State Fire Marshal. The California Health and Safety Code (Section 51010-51019.1) requires certain practices and procedures for pipeline maintenance and operation. The State Fire Marshal currently classifies the Pipeline as "inactive." Before a pipeline is returned to active service for

transporting petroleum products, the State Fire Marshal requires that the new operator submit a request to change the status of the pipeline from "inactive" to "active," including documentation of pipeline testing and inspection and updated documents, such as the operator's inspection, maintenance, improvement, and replacement assessment for all segments of the pipeline. The State Fire Marshal then verifies that the pipeline materials of construction are chemically compatible with the petroleum products that are proposed to be transported prior to granting the request to return the pipeline to active status. Both the Code of Federal Regulations<sup>6</sup> (CFR) and the California Health and Safety Code require periodic testing of pipelines.

The State Fire Marshal inspects all active-status pipelines in the State, although the exact period between inspections depends on staffing schedule and on the priority placed on the pipeline. The State Marshal requires the operator of the pipeline to keep accurate records of the materials transported in the pipeline and records of routine and special maintenance. These records are audited during the inspections.

#### HAZARDOUS WASTE HANDLING

The California Environmental Protection Agency (Cal EPA), Department of Toxic Substances Control (DTSC) regulates the generation, transportation, treatment, storage, and disposal of hazardous waste. In Contra Costa County, the Contra Costa County Health Department's local oversight program (LOP) oversees investigation or remediation of contaminated sites. The LOP oversees sites in cooperation with the San Francisco Bay Region Regional Water Quality Control Board (RWQCB) and Cal EPA.

Site remediation or development may also be subject to regulation by other agencies. For example, if dewatering of a site were required during construction activities associated with installation of the 5,500-foot replacement pipeline segment, subsequent discharge to the stormwater or sewer system could require a permit from the RWQCB or the Contra Costa Sanitary District, respectively.

#### **WORKER SAFETY**

Federal and state laws contain occupational safety standards to minimize worker safety risks from both physical and chemical hazards in the work place. The federal Occupational Safety and Health Administration (OSHA) and the California Occupational Safety and Health Administration (Cal OSHA) are the agencies responsible for assuring worker safety in the workplace. Cal OSHA assumes primary responsibility for developing and enforcing standards for safe workplaces and work practices. For construction of pipelines at sites known to be contaminated, a Site Safety Plan must be prepared to protect workers. The Site Safety Plan establishes policies and procedures to protect workers and the public from exposure to potential hazards at the contaminated site (National Institute for Occupational Safety and Health, 1985).

<sup>&</sup>lt;sup>6</sup> (CFR) Title 49 Part 186-199

#### **SCHOOLS**

Title 5 of the California Code of Regulations states that new school sites shall not be near an above-ground water or fuel storage tank or within 1,500 feet of the easement for an above or below-ground pipeline that can pose a safety hazard as determined by a risk analysis study, conducted by a competent professional, which may include certification from a local public utility commission.

# **Contra Costa County**

The Contra Costa County Hazardous Waste Management Plan is the primary planning document for hazardous waste produced by facilities within the county. This Plan outlines the procedures that county regulatory and responsible agencies use for managing, monitoring, containing, and removing hazardous materials from the site of an actual or threatened accidental release. The Plan also identifies agencies within the county that are responsible for the effective management of produced or generated hazardous materials. In addition, the Contra Costa County Office of Emergency Services (OES) has prepared emergency and disaster plans and procedures. Applicable Contra Costa County General Plan policies regarding hazardous materials include:

- <u>Policy 10-61</u>: Hazardous waste releases from both private companies and from public agencies shall be identified and eliminated.
- Policy 10-62: Storage of hazardous material and wastes shall be strictly regulated.
- <u>Policy 10-64</u>: Industrial facilities shall be constructed and operated in accordance with up-to-date safety and environmental protection standards.
- <u>Policy 10-67</u>: To the greatest possible extent, new fuel pipelines should not be routed through centers of population nor should they cross major disaster evacuation routes.
- <u>Policy 10-68</u>: When an emergency occurs in the transportation of hazardous materials, the OES shall be notified as soon as possible.
- <u>Policy 10-69</u>: Industry should be encouraged to utilize underground pipelines, rail, and water transportation of hazardous materials to the greatest extent feasible to take advantage of the greater separation from the general public provided by these modes of transportation. (Contra Costa County, 1996)

# HAZARDS AND HAZARDOUS MATERIALS IMPACTS DISCUSSION

SPBPC proposes to transport other petroleum products in addition to the fuel oil previously transported by PG&E; these include crude oil<sup>7</sup>, black oils<sup>8</sup>, and refined petroleum products. The

<sup>&</sup>lt;sup>7</sup> Crude oil is a naturally-occurring petroleum mixture that is pumped from wells. Crude oil is the basic petroleum feedstock that is processed at a refinery and it contains many different hydrocarbon molecules representing many potential products such as propane, butane, gasoline, jet fuel, diesel oil, fuel oil, wax, and asphalt. Because crude

G. HAZARDS AND HAZARDOUS MATERIALS

petroleum products are limited to gasoline, jet fuel, diesel, and fuel oil<sup>9</sup> products of refining crude oil. SPBPC has also indicated that it does not plan to transport liquefied petroleum products<sup>10</sup> or natural gas. Even though crude oil contains a wider range of petroleum compounds than fuel oil, the physical properties and characteristics of crude oil in pipelines are generally equivalent to that of fuel oil, although some crude oils may contain substances that are more volatile than fuel oil. These substances are classified by the Code of Federal Regulations (49 CFR part 195, App C, Table 4) as more combustible than fuel oil. Depending on the crude oil transported through the Pipeline, some constituents may also be classified as more toxic than constituents of the fuel oil transported historically by PG&E. These constituents can include benzene or dissolved toxic gases, such as hydrogen sulfide.

Some of the petroleum products that SPBPC has indicated could be transported in the Pipeline are more volatile than fuel oil. For example, gasoline and some jet fuels have physical properties that place them in a more hazardous flammability category than fuel oil. This more hazardous flammability category would represent a change from the existing baseline conditions of the Pipeline (see Section 1, *Project Description*). The Code of Federal Regulations states that some crude oils are classified as toxic because of the levels of hydrogen sulfide they contain. Gasoline and the more volatile jet fuels are classified as more flammable than fuel oil because they have lower flashpoints<sup>11</sup>.

As described in Section 1, *Project Description*, under the proposed project, the Hercules Pump Station would be abandoned. In the future, the Pump Station will be demolished, which will be the subject of a separate environmental review by the City of Hercules. In addition, the 44.2-acre Pump Station property will be remediated under the regulatory oversight of the California Department of Toxic Substances Control and will then be developed (most likely with residential or commercial uses), which will be the subject of a separate environmental review by the City of Hercules. After the Pump Station is abandoned, in order to operate the Pipeline, SPBPC would need to site and construct a new pump station along the Pipeline route; the new pump station could possibly have product heating capability. A separate environmental review will be required at the time that SPBPC determines a site and submits finalized plans for the new pump station.

oil is a natural product, there is a wide variation in the characteristics of a crude depending mostly on the wells from which it is obtained. To contrast crude oil with fuel oil (the product historically transported by the Pipeline), fuel oil is a residual oil derived from crude oil after various other oils have been removed.

<sup>&</sup>lt;sup>8</sup> Black oils are refined or partially-refined crude oils and have similar properties to crude oil.

<sup>&</sup>lt;sup>9</sup> Fuel oil is a residual oil derived from crude oil after various other oils have been removed. PG&E typically used low sulfur fuel oil in its historical operations.

<sup>&</sup>lt;sup>10</sup> Liquefied petroleum products are gases at normal pressures and temperatures, such as butane, propane, or methane.

<sup>11</sup> The flashpoint of a fuel is the lowest temperature at which it can form an ignitable mix with air. At this temperature the vapor may cease to burn when the source of ignition is removed. A slightly higher temperature, the fire point, is defined as the point at which the vapor continues to burn after being ignited. Neither of these parameters is related to the temperatures of the ignition source or of the burning fuel, which are much higher.

### a) Construction

Pipeline construction activities associated with the 5,500-foot replacement pipeline segment in Martinez would require the use of certain hazardous materials such as fuels, oils, solvents, and glues. Inadvertent release of large quantities of these materials into the environment could adversely impact soil, surface waters, or groundwater quality. However, the on-site storage and/or use of large quantities of materials capable of impacting soil and groundwater are not typically required for a project of the size and type proposed for this project. The use of construction best management practices typically implemented as a condition of building and encroachment permits issued by local jurisdictions for construction would also minimize the potential negative effects to groundwater and soils. State and Federal regulations governing the construction of hazardous liquid pipelines require that the Pipeline be designed and constructed to meet the latest accepted industry standards. These regulations and industry standards specify the depth and the spacing that must be maintained in order to safely construct and operate pipelines. Construction of the replacement pipeline segment must follow these regulations and industry standards.

Impact 2.G-1: Construction activities associated with the 5,500-foot replacement pipeline segment in Martinez would require the use of certain materials such as fuels, oils, solvents, and glues that, in large quantities, could pose a potential hazard to the public or the environment if improperly used or inadvertently released. This would be a less than significant impact with implementation of Mitigation Measure 2.G-1.

Mitigation Measure 2.G-1: SPBPC and/or its contractor(s) shall implement construction best management practices including but not limited to the following:

- Follow manufacturer's recommendations on use, storage and disposal of chemical products used in construction;
- Avoid overtopping construction equipment fuel gas tanks;
- During routine maintenance of construction equipment, properly contain and remove grease and oils; and
- Properly dispose of discarded containers of fuels and other chemicals.

The CPUC mitigation monitor shall monitor compliance with these measures during construction.

**Significance After Mitigation:** Less than significant.

G. HAZARDS AND HAZARDOUS MATERIALS

# **Pipeline Operation**

With safety oversight and regulation by the State Fire Marshal, potential hazards to the public caused by any future operation of the Pipeline would be less than significant. To minimize the consequences of a possible leak and/or accidental spill, the Leak Detection and Supervisory Control and Data Acquisition System (SCADA) system for the Pipeline would be incorporated into the system adopted by Shell for their other pipeline operations in the United States. The Shell pipeline system consists of about 13,000 miles of pipeline of which about 1,100 miles are in California. Shell's SCADA system monitors the pipelines on a real-time basis from its control center located in Houston, Texas. The control sensors measure field pressure, temperature, flow level, density, and other parameters and store them in the Remote Terminal Unit (RTU). The RTU is constantly polled via leased telephone lines or satellite communication by the master control center. The master control center allows the operators to issue both routine operational commands and/or corrective commands (as needed) to allow the system to operate safely. Based on operations of other SCADA systems operated by Shell on similar pipelines, the Pipeline's SCADA system would be capable of identifying leaks from the Pipeline within 2-3 minutes. The Pipeline's SCADA system would activate block valves (shut off valves) to stop the flow within 1-2 minutes after a leak is detected.

To the extent that the existing leak detection system does not satisfy the applicable requirements or cannot be integrated with the new operator's SCADA system, the necessary upgrades would be made. This may involve the installation of new equipment on the Pipeline that does not currently exist and replacing key components of the SCADA system. Before the Pipeline is returned to operation, it must be upgraded in order to be compatible with the operator's SCADA system and to comply with the applicable laws and regulations. The State Fire Marshal must check that these tasks are completed prior to approving the Pipeline for operation.

b) Implementation of the proposed project could result in an increase in the types of petroleum products, which would be transported through the Pipeline. The addition of crude oil, black oils and refined petroleum products could result in additional risks to public safety when compared to baseline conditions of transporting only fuel oil through the Pipeline. Risk to the public is measured in terms of two main factors, which are, 1) the likelihood or probability of an accident, and 2) the severity of the consequences of an accident. Both factors must be considered when evaluating the significance of an accident. For example, if there is a likelihood that a certain accident might occur over the foreseeable future is reasonably high, but the consequence of such an accident on the public or biota is minor, the impact of such an accident would be less than significant. Also, if a certain accident would result in severe consequences to the environment, but is highly unlikely to occur in the foreseeable future, the impact would be considered to be less than significant. Only accidents that are likely to occur with damage to the environment would be considered to be a significant impact.

The Pipeline can transport large volumes of petroleum products, which could be classified as flammable or may contain acutely toxic components, such as hydrogen sulfide. Accidents that involve these substances could result in public exposure to fire or to acutely hazardous airborne chemicals. In its application, SPBPC has stated that possible products to be considered would include gasoline, jet fuel, crude oil, black oils, and fuel oil. Of these substances, gasoline and some jet fuels are classified as highly flammable. Fires, which are caused by ignition of these flammable materials, can result in public exposure to heat radiation, which could result in severe burns, smoke inhalation or death. Although the heat from these fires would decrease rapidly with distance from the flame, the impacts near such an event could be severe. Explosion can occur if the flammable mixture is released at high temperatures when combustible vapors are present. In order for such an accident to occur, an ignition source would have to be present. This could be from a heater that would be used to lower viscosity of the product being shipped, or from another ignition source near an accidental release, such as an internal combustion engine on a truck. The proposed project does not include a heating system (product heater) for lowering the viscosity of the product before it is shipped in the pipeline. At this time, it is unknown whether a product heater would be needed in a future configuration of the Pipeline. Without a product heater, the likelihood of an ignition would be reduced. However, if a product heater is included in future configurations of the Pipeline, the risk of explosion should be determined in future hazard assessments for the additional equipment added to the Pipeline at that time. The use of a product heater, as it relates to the Pipeline would be regulated by the State Fire Marshal, and air emissions from the heaters would be regulated by the BAAQMD and would need an air permit.

Some crude oils contain hydrogen sulfide, a toxic, corrosive gas with an irritating odor. Airborne exposure to hydrogen sulfide could occur if it were released from the Pipeline. A release can pose a threat if a harmful concentration of the gas occurs at receptors.

Impact 2.G-2: If a product heater is included in future configurations of the Pipeline, the risk of explosion could be potentially significant. This would be a less than significant impact with implementation of Mitigation Measure 2.G-2.

Mitigation Measure 2.G-2: If a product heater is included in future configurations of the Pipeline, SPBPC shall conduct a hazard assessment that shall determine the risk of explosion for the additional equipment added to the Pipeline. At the time that a hazard assessment is completed, SPBPC shall submit it to the CPUC staff, BAAQMD, and the State Fire Marshal for review and approval. SPBPC shall ensure that operation of the product heater will not cause a significant risk of explosion and demonstrate this to the CPUC staff and State Fire Marshal. SPBPC shall comply with all recommendations and conditions of approval of the CPUC staff, BAAQMD, and the State Fire Marshal for operation the product heater.

# **Significance After Mitigation:** Less than significant.

This assessment of the potential for accidental leaks and spills to the environment that could result from the operation of the Pipeline does not consider other future pipeline infrastructure that would be needed to move product through the Pipeline, such as a future pump station. Historical information on hazardous liquid pipelines in California indicates that, over a ten year period, the rate of accidental leaks of over 5 barrels from liquid petroleum pipelines has been about 5.3 incidences per 1,000 miles per year (California State Fire Marshal, 1993). This incident rate was observed for 7,500 miles of pipeline in California, and includes all pipelines that carry hazardous liquids. Assuming this incident rate, the estimated accident rate for the entire length of the Pipeline (35) miles) would be approximately 0.186 incidents per year or one incident every 5.4 years. 12 The estimated accident rate for portions of the pipeline near sensitive receptors (about half of the length of the Pipeline), would be approximately 0.093 incidents per year, or one incident every 10.8 years. 13 Thus, there is a potential for a leak to occur during the life of the Pipeline. Accidents that involve a small spill, such as 5 or less barrels, may have significant consequences at the point where the Pipeline crosses a watercourse that leads to the San Francisco Bay. To minimize such an impact, Mitigation Measure 2.G-2 requires that remotely-operated block valves be installed on the 5,500-foot replacement segment where it crosses Alhambra creek and an unnamed drainage near Ferry Street.

If the volume of petroleum products involved in an accident were greater than five barrels, the consequence would be greater. However, the probability of occurrence of such an accident would be much lower than a small spill, because a much larger break in the line would have to occur. Statistics reported in the State Fire Marshal Report on past accidents, indicates that the probability of occurrence of larger spills is much lower than smaller spills and is not expected to occur in the foreseeable future.

Impact 2.G-3: An accidental spill could occur at the crossing of Alhambra Creek, near the Bay. This would be a less than significant impact with implementation of Mitigation Measure 2.G-3.

Mitigation Measure 2.G-3: SPBPC and/or its contractor(s) shall install remotely activated block valves (shut off valves) on the replacement pipeline segment at locations designed to provide optimum protection against spills near Alhambra Creek and the unnamed drainage near Ferry Street as approved by the applicable governmental agencies. The CPUC mitigation

\_

Number of incidents ≈ 5.3 incidences/1000 mile-years, or 0.0053 incidents per mile per year; Incidences for the entire length of the Pipeline ≈  $(0.0053 \text{ incidents per mile per year}) \times (17.5 \text{ miles}) \approx 0.186 \text{ incidents per year, or } 1 / 0.0928 \text{ incidents per year} \approx \text{ one incident every } 5.4 \text{ years.}$ 

Number of incidents  $\approx 5.3$  incidences/1000 mile-years, or 0.0053 incidents per mile per year; Incidences for the Pipeline near sensitive receptors  $\approx (0.0053$  incidents per mile per year) x (17.5 miles)  $\approx 0.093$  incidents per year, or 1/0.0928 incidents per year  $\approx$  one incident every 10.8 years.

monitor shall inspect this pipeline segment to ensure that the block valves are installed at the approved locations prior to operation of the Pipeline.

**Significance After Mitigation:** Less than significant.

There is also the possibility of a major accident that could cause injury from an explosion, or fire. The throughput rate for the pipeline is not expected to change significantly from baseline conditions, and continued use of the pipeline to transport fuel oil would not result in a major fire or explosion, since it is not a highly flammable substance. However, if there is a change in product from fuel oil to more flammable substances (gasoline or jet fuel), the conditions needed to result in an explosion or fire could occur. Such an explosion or fire would require an ignition source near an accidental release of highly flammable product. Based on pipeline accident data for the State (California State Fire Marshal, 1993), these types of pipeline accidents have been very infrequent (about 0.5 incidents per 1,000 miles per year), or once every 50 years for this pipeline length. In addition, for accidents that could result in a death, the probability of such an event would be even lower (0.042 fatalities per thousand miles per year). Because of this extremely low probability, the impact would be less than significant.

If the pipeline project is not completed, then other modes of transportation would be needed to ship product to and from the refineries and to other destinations, and it would most probably be by truck. The U.S. General Accounting Office (GAO) conducted a review of pipeline accidents that have occurred over a ten year period (GAO, 2000), and these accidents were compared with other modes of transportation of hazardous liquids. The GAO report stated that, over the ten year period, pipeline transport was the safest of the alternatives, and accidents resulting in injury and/or fatality were significantly less than for other modes. Truck transport resulted in 232 times as many incidences. Thus, the potential for accidents from the pipeline would be much less than if product were shipped by other modes.

c) There are no schools within 1/4 mile of the 5,500-foot replacement pipeline segment in Martinez. However, the Pipeline would operate within 1/4 mile of one school in Richmond (Verde Elementary School), two schools in Crockett (John Swett High School and Carquinez Middle School), three schools in San Pablo (Lake Elementary School, Montalvin Manor Elementary School and Seaview Elementary School), and two schools in Rodeo (Garretson Heights School and St. Patrick's School). During normal operations, no leaks or emissions would occur from the Pipeline and therefore, none of these schools would be subject to significant impacts. Therefore hazardous materials impacts to schools, during normal operations, would be less than significant.

If there is an accidental spill or an accidental emission of a toxic substance at a portion of the Pipeline near one of the schools, the impact on that school could be significant. However, the probability that such an accident could occur on a portion of the Pipeline that is near one of the eight schools is much lower than the probability for an accident

G. HAZARDS AND HAZARDOUS MATERIALS

over the entire length of the Pipeline. The total combined length of portions of the Pipeline that are near a school is conservatively estimated to be approximately 10 miles of the Pipeline. Therefore, the estimated accident rate for portions of the Pipeline that are near schools would be approximately 0.053 incidents per year or one incident every 18.9 years. <sup>14</sup> Because of the expected low probability of occurrence, the impact would be less than significant.

In order to minimize the impact of an accidental spill, the new pipeline operators will have to adopt a spill prevention and containment plan. The most recent plan held by the previous owners focused mainly on the Pump Station and the piping near that station (PG&E, 2003), because the remainder of the pipeline had been inactive for a number of years. SPBPC will need to submit a new spill prevention and containment plan covering the entire length of the pipeline to the CPUC staff for review and approval.

Impact 2.G-4: Accidental spills could occur at any point along the Pipeline. SPBPC will need to develop a specific spill and containment plan specific to their future operations. Without such a plan this could be a potentially significant impact. This would be a less than significant impact with implementation of Mitigation Measure 2.G-4.

Mitigation Measure 2.G-4: SPBPC shall submit a new spill prevention and containment plan covering the entire length of the pipeline to the Department of Fish and Game and CPUC staff for review and approval prior to restoring the Pipeline operation.

**Significance After Mitigation:** Less than significant.

d) The Pipeline passes through or is adjacent to sites that are included on the list of hazardous materials sites compiled pursuant to Government Code Section 65962.5 (the California Department of Toxic Substances Control Hazardous Waste and Substances Site List, or Cortese list). In October 2004, ESA searched the Cortese List for areas along the Pipeline. The Cortese list is a compilation of information from various sources listing potential and confirmed hazardous waste and hazardous substances sites in California. **Table 2.G-1** shows results of ESA's Cortese list search.

Number of incidents = 5.3 incidences/1000 mile-years, or 0.0053 incidents per mile per year; Incidences for the Pipeline near schools =  $(0.0053 \text{ incidents per mile per year}) \times (10 \text{ miles}) \approx 0.053 \text{ incidents per year}$ , or  $1 / 0.053 \text{ incidents per year} \approx \text{one incident every } 18.9 \text{ years}$ .

# TABLE 2.G-1 CORTESE LIST SEARCH RESULTS FOR AREAS ALONG THE PIPELINE

Site Name	Site Address
Southern Pacific Pipelines	1156 Castro Street, Richmond 94804
Cooper Chemical	2801 Giant Road, Richmond 94806
Dennison Eastman Corp.	3541 Collins Street., Richmond 94801
Reaction Products	840 Morton Avenue, Richmond 94804
Hercules Properties, Ltd.	560 Railroad Avenue, Hercules 94547
American Standard Products	3002 Giant Road, San Pablo 94806

Movement of product through the Pipeline would not affect any contaminated materials reported on properties in the vicinity of the Pipeline, and the approval of the project would not create a hazard to the public or the environment from materials that may still be present at these listed sites. However, construction activities associated with the 5,500-foot replacement pipeline segment would have the potential to encounter unknown hazardous materials contamination.

Impact 2.G-5: Construction activities associated with the 5,500-foot replacement pipeline segment in Martinez could encounter soil or groundwater contaminated by previous activities in the area. Excavation or extraction of contaminated soil and/or groundwater could expose construction workers and the public to potentially hazardous conditions. This would be a less than significant impact with implementation of Mitigation Measures 2.G-5a and 2.G-5b.

Mitigation Measure 2.G-5a: SPBPC shall conduct a Phase I Environmental Site Assessment along the length of the proposed 5,500-foot replacement pipeline alignment to ascertain the potential for construction activities to encounter impacted soil and/or groundwater. SPBPC shall submit the Phase I Environmental Site Assessment to CPUC staff for review and approval. If the Phase I indicates that construction of the 5,500-foot replacement pipeline segment would likely disturb impacted materials, a Phase II Environmental Site Assessment shall be conducted to quantify levels of contamination along the replacement pipeline alignment and to establish appropriate measures to protect construction workers and the general public from exposure to impacted materials. If a Phase II is conducted, SPBPC shall submit the Phase II Environmental Site Assessment to the CPUC staff for review and approval. In addition, if the Phase I or Phase II Environmental Site Assessments determine that construction activity would involve trenching or tunneling through potentially impacted areas, SPBPC shall prepare an environmental

site health and safety plan to address worker safety hazards. The plan shall comply with all applicable OSHA regulations regarding worker safety. The Phase I, Phase II (if necessary) and the environmental site health and safety plan (if necessary) shall be submitted to CPUC staff for review and approval.

Mitigation Measure 2.G-5b: SPBPC and/or its contractor(s) shall ensure that impacted soil generated by construction activities be contained on-site and sampled prior to disposal at an appropriate facility, or potential re-use at the project site. Impacted groundwater generated during construction dewatering shall be contained and transported off-site for disposal at an appropriate facility, or treated prior to discharge into the storm drain or sanitary sewer to levels which are acceptable to the RWQCB or Contra Costa Sanitary District, respectively. The CPUC mitigation monitor shall monitor compliance with this measure.

SPBPC and its contractor(s) would be required to comply with all applicable OSHA regulations regarding worker safety. The OSHA-specified method of compliance will be dependent upon the severity of impact to soil or groundwater (if any), as determined by the Phase I and/or Phase II Environmental Site Assessments.

**Significance After Mitigation:** Less than significant.

- e,f) The project is not located within two miles of a public airport or public use airport and is not located in the vicinity of a private airstrip.
- No emergency response plan or evacuation plan has been identified for the project area; however, construction activities associated with the 5,500-foot replacement pipeline segment could restrict exit routes from the adjacent Martinez Regional Shoreline Park. SPBPC would be required to obtain necessary encroachment permits from the City of Martinez and the East Bay Regional Park District prior the start of construction. In addition, SPBPC would consult with the City of Martinez Fire Department regarding any proposed road closures or detours to minimize access disruption, as discussed in Section 2.O, Traffic and Transportation.

Impact 2.G-6: Construction activities associated with the 5,500-foot replacement pipeline segment in the City of Martinez could temporarily restrict evacuation of the Martinez Regional Shoreline Park. This would be a less than significant impact with implementation of Mitigation Measure 2.G-6.

Mitigation Measure 2.G-6: Implement Mitigation Measure 2.O-1b.

**Significance After Mitigation:** Less than significant.

h) Construction activities associated with 5,500-foot replacement pipeline segment would occur within an urbanized area of Martinez. Most of the underground pipeline is within

city streets and the Union Pacific Railroad right-of-way. Future operation of the Pipeline would comply with Contra Costa hazardous materials policies and regulations set forth by the State Fire Marshal and therefore, would not expose people or structures to wildland fires.

# REFERENCES – Hazards and Hazardous Materials

- Biagi, Allen, Fire Marshal, Rodeo-Hercules Fire Department, telephone conversation, March 15, 2001.
- Department of Toxic Substances Control (DTSC), DTSC's Hazardous Waste and Substances Site List (Cortese List), <a href="http://www.dtsc.ca.gov/database/Calsites/Cortese\_List.cfm">http://www.dtsc.ca.gov/database/Calsites/Cortese\_List.cfm</a>, accessed October 21, 2004.
- California State Fire Marshal, *Hazardous Liquid Pipeline Risk Assessment*, March 1993.
- City of Martinez Community Development Department, Martinez Intermodal Station Project Draft Environmental Impact Report, 1994.
- Contra Costa County, Contra Costa County General Plan 1995-2010, July 1996.
- General Accounting Office (GAO), Report on Pipeline Safety to the Ranking Minority Member, Committee on Commerce, House of Representatives, May 2000.
- National Institute for Occupational Safety and Health and Occupational Safety and Health Administration, *Occupational Safety and Health Guidance Manual for Hazardous Waste Site Activities*, October 1985.
- Pacific Gas and Electric Company (PG&E), Spill Prevention Control and Countermeasure Plan (SPCC Plan), January 2003.
- Pacific Gas and Electric Company, Supplement to Proponents Environmental Assessment to Establish Market Value for and Sell its Richmond-to-Pittsburg Fuel Oil Pipeline and Hercules Pump Station Pursuant to Public Utilities code Section 367 (B) and 851. Application Number 00-05-035, May 2004.

Issu	es (an	d Supporting Information Sources):	Potentially Significant Impact	Potentially Significant Unless Mitigation Incorporated	Less Than Significant Impact	No Impact
I.		AND USE AND PLANNING – ould the project:				
	a)	Physically divide an established community?			$\boxtimes$	
	b)	Conflict with any applicable land use plan, policy, or regulation of an agency with jurisdiction over the project (including, but not limited to the general plan, specific plan, local coastal program, or zoning ordinance) adopted for the purpose of avoiding or mitigating an environmental effect?				
	c)	Conflict with any applicable habitat conservation plan or natural community conservation plan?				$\boxtimes$

### SETTING

#### **EXISTING CONDITIONS**

The Pipeline is located primarily either within the Union Pacific Railroad right-of-way or within public street rights-of-ways, and passes through the cities of Richmond, Hercules, Pinole, and Martinez, and unincorporated areas of Contra Costa County, including Rodeo and Crockett. The Pipeline ranges in size from 12 inches to 16 inches.

The proposed project consists of the sale of the Pipeline and Pump Station that have not been in regular use for approximately 22 years, although the Pipeline has been maintained to provide standby capability and has been used for emergency transmissions. In addition, the construction of a 5,500-foot replacement pipeline segment by SPBPC would be a reasonably foreseeable activity that would occur as a result of the CPUC's approval of PG&E's and SPBPC's applications.

#### APPLICABLE LAND USE PLANS AND POLICIES

### City of Richmond General Plan

The 1994 Richmond General Plan is the community's long-range planning document that contains goals and policies intended to guide development within the City. A segment of the Pipeline runs through the city of Richmond, originating in an area west of Castro Street and traveling along Castro Street to the Richmond Parkway, where it moves north, crosses Castro Street, and enters the Union Pacific Railroad right-of-way. The Pipeline initially passes through land designated by the Richmond General Plan as *Heavy Industry*. The General Plan describes *Heavy Industry* as a land use that "accommodates a wide variety of industrial uses including, but not limited to, oil refining, contractors' storage yards, warehouses, machine shops, co-generation plants, and other 'heavy' industrial type uses.

As the Pipeline crosses Richmond Parkway and enters the Union Pacific Railroad right-of-way, it enters land designated by the General Plan as *Light Industry*, which permits industrial office/flex uses, and "warehousing, distribution centers, commercial nurseries and related establishments which have limited external impact on the surrounding area" (City of Richmond, 1994). Moving further to the north, for a short period, the Pipeline borders lands designated *Low Density Residential*, or lands to be used for single-family residences, townhouses, and duplexes near the North Richmond area. However, the Pipeline and the railroad right-of-way remain primarily in lands designated for either *Light Industry* use or *Heavy Industry* use until crossing Rheem Creek (City of Richmond, 1994).

At Rheem Creek, the land use designations become more diverse and as the Pipeline and the railroad right-of-way move northward and then northeastward, adjacent land uses include:

- *Industrial/Office Flex*,
- Light Industry,
- Low Density Residential (Parchester Village area),
- Preservation/Resource Area, Recreation Lands (Pt. Pinole Regional Shoreline Park),
- Public & Institutional (West County Detention Facility), and
- Regional Office/Shopping (with lands designated for Light Industry and Heavy Industry on the south side of the tracks).

The General Plan includes the following specific goal that is applicable to the proposed project:

• Goal SF-B: Minimize the risks to people, property and the environment due to fire hazards and the use and storage of hazardous materials.

### North Richmond Shoreline Specific Plan

For just over a mile, in a northern section of the city of Richmond, the Union Pacific Railroad right-of-way and the Pipeline form the western boundary of the North Richmond Shoreline Specific Plan area. Adopted in June 1993, the North Richmond Shoreline Specific Plan's land use goals are intended to "provide fuller utilization of the plan area for a range of land uses, with emphasis given to employment-generating uses, recreational uses, and preservation of natural resource areas." The Plan's relevant objectives and policies include the following:

- Objective 1: Encourage the continuation of those existing industrial and commercial uses
  in the plan area which contribute to the achievement of city and county land uses and
  economic goals.
- <u>Objective 3</u>: Protect existing and new land uses by providing adequate buffer zones that avoid or mitigate conflicts in land use (Brady and Associates, 1993).

The railroad right-of-way and the Pipeline border lands designated by the Specific Plan as:

- Heavy Industrial (southern portion of Specific Plan area, below Richmond Parkway),
- Office/Industrial Flex (mid-portion of the Specific Plan area near the railroad tracks, including a portion of Rheem Creek), and
- Natural Conservation Area (northern portion of the Specific Plan area, including Giant Marsh, the Model Airplane Field and the southern portion of the Point Pinole Regional Park).

# **City of Richmond Zoning Ordinance**

The City of Richmond's Zoning Ordinance, most recently adopted in 1997, and containing revisions through April 1999, regulates land use and development of land within the city of Richmond. The Zoning Ordinance includes identification of allowed land uses, development standards (e.g., lot size, building height, setbacks, etc.), parking requirements, and the placement of signs.

The Pipeline passes through or is adjacent to the following City of Richmond zoning districts:

- *SFR-3 Single Family Low Density* (north of the intersection of Richmond Parkway and Castro Street; south of the North Richmond area);
- *M-3 Heavy Industrial* (east and west of the tracks north of Maas Avenue; northern tip of the City of Richmond);
- *M-2 Light Industrial* (east of the tracks bordering the City of San Pablo);
- *M-1 Industrial/Office Flex* (west of the tracts, also north of Maas Avenue; and north of Rheem Creek);
- *CRR Community & Regional Recreational* (west of the tracks, near Rheem Creek; west of Parchester Village; and the Point Pinole Regional Shoreline Park area);
- *C-3 Regional Commercial* (adjacent to the Richmond Parkway, between the west side of the tracks and the Point Pinole Regional Shoreline Park area); and
- PA Planned Area (northern tip of the City of Richmond, south side of the tracks).

The City of Richmond considers a pipeline to be a conditional use; PG&E currently has a Conditional Use Permit for the Pipeline. Section 15.04.910.070 of the Zoning Ordinance states that a Conditional Use Permit and its conditions must be recorded by the applicant and those conditions must continue to run with the land. An endorsed copy of the recorded CUP must be kept on file at the Planning Department.

### City of Pinole General Plan

The Pinole General Plan, adopted in 1995, governs land use designations in the City of Pinole. The Pipeline runs along the western edge of the City of Pinole, outside of the Union Pacific

Railroad right-of-way, and parallel to Cypress Avenue. The Pipeline re-enters the Union Pacific Railroad right-of-way along the eastern edge of Wilson Point Park and continues east through the northern edge of the City of Pinole. The Pipeline passes through lands designated by the City of Pinole's General Plan as:

- *Public Facilities* (Seaview Elementary School, located south of the City of Pinole, within Pinole's sphere of influence on the inland side of the tracks);
- Low Density Residential (located on the inland side of the tracks; includes residential development and treatment plants);
- Parks and Recreation and San Pablo Bay Conservation Area (Wilson Point Park, located
  on both sides of the tracks, along the eastern side of the City of Pinole within the Pinole
  sphere of influence; San Pablo Bay Regional Park, in northern Pinole, mostly on the Bay
  side of the tracks; Bayfront Park, located in northwestern Pinole on the Bay side of the
  tracks).

The Pinole General Plan contains policies that guide development in the City of Pinole. The following policies are relevant to the Pipeline segment that runs through the city of Pinole.

- Policy LU7.8, Use of Railroad Right-of-Way: Ensure that new land uses will be designed to be compatible with potential future use of the railroad corridor as a more heavily used transitway through noise attenuation, setbacks, and appropriate access. Evaluate surplus right-of-way for appropriate uses that are compatible with being located near the railroad right-of-way.
- <u>Policy LUIP-22, Coordination with the Railroads</u>: Contact the Atchison Topeka and Santa Fe and Southern Pacific railroads about the potential to develop unused railroad right-of-way and modify the land use map to reflect desired land use designations (City of Pinole, 1995).

# **City of Pinole Zoning Ordinance**

The City of Pinole's Zoning Ordinance replicates the land uses designated by the General Plan; none of the land uses specifically permit a pipeline. However, it is anticipated that the Pipeline would likely be considered under Zoning Ordinance Section 17.36.020, *Special Uses*, which states that applications "for uses not specified in any land use district shall be made to the planning commission in the regular manner" (Dowswell, 2001). The City of Pinole granted a use permit (U-74-7) in April 1974 for the Pipeline.

# **City of Hercules General Plan**

The City of Hercules General Plan governs land use designations within the city of Hercules. A segment of the Pipeline runs through the City of Hercules and the Pump Station property is also located within the city of Hercules along the east side of San Pablo Avenue. The Pipeline enters the city of Hercules from the city of Richmond in the Union Pacific Railroad right-of-way until it leaves the right-of-way, and runs underground in a southeast direction through developed and undeveloped lands, crossing Linus Pauling Drive and Alfred Nobel Drive to the Pump Station.

The Pipeline passes alongside lands designated as *Public-Park* (San Pablo Bay Regional Park), *Waterfront Commercial*, *General Commercial*, and *Planned Office – Research and Development*.

The Pump Station is also located in the city of Hercules, in an area designated by the City of Hercules General Plan as *Industrial*, and is adjacent to an area designated *Planned Commercial Industrial* encompassed by the New Pacific Properties Specific Plan, which identifies land uses primarily for residential development. From the Pump Station, the Pipeline is located underground within the San Pablo Avenue right-of-way, passing areas on the west side of San Pablo Avenue that are designated *General Commercial*, *Planned Office – Research and Development*, and *Industrial*. Industrial uses are "intended to accommodate heavy industrial uses, refineries, and storage facilities along with light manufacturing use and other light industrial uses related to evolving technologies, research and development, communications, and information processing." The General Plan also states: "The designation is to provide an opportunity for industrial uses to concentrate for the efficiency of larger industries and to allow for buffers from sensitive residential and public uses in a manner that does not expose residents to significant environmental risk" (City of Hercules, 1990).

The City of Hercules issued a limited use permit for the Pump Station and the Pipeline in August 1976. The permit states that "[s]torage of liquids other than residual fuel oil and displacement oil as described in the project Environmental Impact Report must be approved by the City Council of the City of Hercules" (City of Hercules, 1976). When SPBPC is ready to commence operations of the Pipeline with a wider range of products (see Section 1, *Project Description*) some modification of this permit may be necessary.

The General Plan contains the following policy relevant to the proposed project:

• <u>Policy 13A</u>: Create a transition between residential neighborhoods and commercial/industrial areas, except where such mixed uses are desirable (e.g. live/work space and other designated areas). Land uses must minimize adverse impacts, and those that would not negatively impact adjoining properties should be encouraged.

#### **City of Hercules Zoning Ordinance**

The overall purpose of the Hercules Zoning Ordinance is to promote the public health, safety, and welfare and general prosperity with the aim of preserving a wholesome, serviceable, and attractive community. Under the Hercules Zoning Ordinance, specific purposes of the Industrial district are to:

- Reserve appropriately located areas for heavy and light industrial uses consistent with the General Plan and the character of Hercules.
- Provide an opportunity for industrial uses to concentrate for the efficiency of larger industries and to allow for buffers from sensitive residential and public uses in a manner that does not expose residents to significant environmental risk.

- Strengthen the City's economic base and provide for economic diversity, employment, and an adequate daytime population within the city.
- Allow for new light industrial uses related to evolving technologies, research and development, communications, and information processing.

### **Contra Costa County General Plan**

The Contra Costa County General Plan, as amended in 1995, governs land use designations in unincorporated areas of the County. After the Pipeline leaves the city of Hercules, it enters unincorporated areas of Contra Costa County and the community of Rodeo via Parker/San Pablo Avenue. The Pipeline continues in the Parker/San Pablo Avenue right-of-way to Crockett, where it passes under Crockett streets along the Carquinez Strait. As San Pablo Avenue crosses I-80, the Pipeline re-enters the Union Pacific Railroad right-of-way. The Union Pacific Railroad tracks and the Pipeline follow the Bay shoreline through the Carquinez Strait Regional Shoreline Park, through Port Costa, to the city of Martinez. After it leaves the city of Martinez, the Pipeline passes under I-680 (at the Benicia Bridge) and into the city of Pittsburg.

The Contra Costa County General Plan designates the following land uses in unincorporated areas, including Rodeo, Crockett, Port Costa, and the Port Chicago area:

- *CO Commercial* (as San Pablo Avenue enters Rodeo from Hercules);
- *SH Single Family Residential, 5 to 7.2 units per acre* (as San Pablo Avenue enters Rodeo from Hercules, throughout Rodeo);
- *PS Public/Semi-Public* (along San Pablo Avenue near the Library; near the intersection of San Pablo Avenue and I-80);
- *PR Parks and Recreation* (near the northeastern edge of the Lone Tree Point Regional Shoreline; Carquinez Strait Trail at Cummings Skyway; Carquinez Strait Regional Shoreline Park; the Martinez Regional Shoreline Park; the Point Edith State Wildlife Area);
- *MH Multiple Family Residential, High, 21 to 29.9 units per acre* (Rodeo, as San Pablo Avenue curves to the east; Crockett);
- AL Agricultural Lands (south of San Pablo Avenue in western Crockett);
- OS Open Space (north of San Pablo Avenue in western Crockett; areas along the shoreline between Crockett and Port Costa; areas northeast of Benicia along the shoreline; the Port Chicago area; the Bay Point Wetlands area near the Port Chicago Highway).

Contra Costa County permits underground pipelines in unincorporated street right-of-ways with an encroachment permit. Underground pipelines are permitted in the railroad right-of-way. SPBPC would be required to submit a hazardous materials business plan to the Contra Costa County Health Services Department for its approval, a hazardous materials business plan, which

would disclose the types and amounts of hazardous materials that would be used during operation of the Pipeline.

# City of Martinez General Plan

The Martinez General Plan, as amended in January 1995, governs land use designations in the city of Martinez and in adjacent lands within its sphere of influence. Through the city of Martinez, the Pipeline is located within the Union Pacific Railroad right-of-way through or adjacent to lands designated by the General Plan, as follows:

- Open Space/Conservation Use Land (including the Carquinez Strait Regional Shoreline Park; and the Martinez Waterfront/Regional Shoreline Park);
- Industrial (lands located along the shoreline between Shell Dock and I-680); and
- *Retail and Services* (lands located inside the northwestern boundary) (City of Martinez, 1995).

# **City of Martinez Zoning Ordinance**

The Pipeline and the Union Pacific Railroad right-of-way pass through several zoning districts, governed by the City of Martinez Zoning Ordinance, including the following:

- OS-P, Open Space Prezoned District (along the eastern boundary of the City of Martinez, within the City's sphere of influence);
- *M OS/RF, Mixed Use District Open Space/Recreational Facilities* (areas along the shoreline in northern Martinez; area along Alhambra Creek);
- OS, Open Space (cemetery south of the tracks in northeastern Martinez;
- L-1, Light Industrial (areas immediately adjacent to the tracks in northeastern Martinez);
- *H-1, Heavy Industrial* (areas adjacent to the tracks in areas northwest of Martinez, within its sphere of influence);
- ECD-H-1, Environmental Conservation District-Heavy Industrial (areas adjacent to the tracks northwest of Martinez, within its sphere of influence).

# City of Pittsburg General Plan

The 2020 Pittsburg General Plan, adopted in October 2004, addresses issues related to physical development, growth, and conservation of resources in the City's Planning Area. The General Plan:

• Outlines a vision of long-range physical and economic development and hillside and resource conservation that reflects the aspirations of the community;

- Provides strategies and specific implementing actions that will allow this vision to be accomplished;
- Establishes a basis for judging whether specific development proposals and public projects are in harmony with Plan policies and standards;
- Allows City departments, other public agencies, and private developers to design projects
  that will enhance the character of the community, preserve and enhance critical
  environmental resources, and minimize hazards; and
- Provides the basis for establishing and setting priorities for detailed plans and implementing programs, such as the Zoning Ordinance, specific plans, and the Capital Improvement Program.

The Union Pacific Railroad right-of-way and the Pipeline enter the City of Pittsburg's sphere of influence and skirts the northeastern perimeter of the City of Pittsburg, ending in an area just north of the City of Pittsburg and southwest of the Pittsburg Power Plant. Through the city of Pittsburg, the Pipeline traverses through land designated by the General Plan as *Utility/ROW*, which is intended to designate land area dedicated to utilities, infrastructure or road right-of-way. In addition, the Pipeline runs adjacent to lands designated as *Industrial*, *Open Space*, *Business Commercial*, *Medium Density Residential*, *Low Density Residential*, and *Service Commercial* by the General Plan. The Mirant Pittsburg Power Plant is located in the *Northeast River Planning* area of the city.

The following relevant policies are contained within the 2020 Pittsburg General Plan:

- <u>Policy 2-P-37</u>: Ensure that development in Northeast River is limited to industrial activities and supporting business and service uses.
- <u>Policy 2-P-38</u>: During project review, ensure that all industrial development along public streets and in areas adjacent to Downtown maintain at least a 25 foot wide landscaped buffer (using trees and shrubs for screening) along the street.
- <u>Policy 2-P-45</u>: Pursue opportunities for a multi-use trail along the waterfront as industrial properties are redeveloped and remediated (City of Pittsburg, 2004).

#### San Francisco Bay Plan

The San Francisco Bay Plan is maintained and administered by Bay Conservation and Development Commission (BCDC) as part of the McAteer-Petris Act adopted in 1969. The objectives of the Bay Plan are to "[p]rotect the Bay as a great natural resource for the benefit of present and future generations" and to "[d]evelop the Bay and its shoreline to their highest potential with a minimum of Bay filling." BCDC's jurisdiction extends to all areas in the San Francisco Bay subject to tidal action; all shoreline areas within 100-feet of the Bay; all diked

salt pond or managed wetlands maintained between 1966 and 1969; and specific waterways. In addition, BCDC controls all dredging and fill in the San Francisco Bay (BCDC, 2003).

The San Francisco Bay Plan states that "[p]ipeline terminal and distribution facilities near the Bay should generally be located in industrial areas but may be located elsewhere if they do not interfere with, and are not incompatible with, residential, recreational, or other public uses of the Bay and shoreline." The Plan also states: "Types of development that could not use the Bay as an asset (and therefore should not be allowed in shoreline areas) include: (a) refuse disposal (except as it may be found to be suitable for an approved fill); (b) use of deteriorated structures for low-rent storage or other nonwater-related purposes; and (c) junkyards" (BCDC, 2003).

The Pipeline appears to be within BCDC's jurisdiction in areas of North Richmond (also subject to the North Richmond Shoreline Plan), Crockett (unincorporated Contra Costa County), in the City of Martinez and in areas near the Pittsburg Power Plant (unincorporated Contra Costa County). In the North Richmond area, the Pipeline passes through lands designated by the San Francisco Bay Plan as Waterfront, Park, Beach and Tidal Marsh. Land in the Crockett and Martinez area appears to be subject to tidal action.

#### OTHER PLANNING CONSIDERATIONS

# San Francisco Bay Trail

The Bay Trail is a planned recreational corridor that, when complete, will encircle San Francisco and San Pablo Bays with a continuous 400-mile network of bicycling and hiking trails. It will connect the shoreline of all nine Bay Area counties, link 47 cities, and cross the major toll bridges in the region. To date, approximately 210 miles of the route, or slightly more than half the Bay Trail's ultimate length, has been completed (ABAG, 2004).

The proposed alignment of the Bay Trail appears to either cross or share the right-of-way with the Pipeline in the Hercules and Pinole areas. In the cities of Hercules and Pinole, the proposed alignment of the Bay Trail follows San Pablo Avenue, as well as the Union Pacific Railroad right-of-way. In addition, a portion of a planned Bay Trail alignment is currently under construction in the immediate vicinity of the 5,500-foot replacement pipeline segment corridor (see Section 2.M, *Public Services* for additional information).

# **East Bay Regional Parks District Easements**

In September 2000, a Memorandum of Understanding MOU) was entered into by EBRPD and the City or Martinez to address easement issues at the Martinez Regional Shoreline Park. This MOU was entered into, partly to address the City of Martinez's desire to relocate that portion of PG&E's underground Pipeline (to facilitate construction of the Martinez Intermodal Rail Station) located within the Park between Ferry Street and the turnaround for the Horse Arena, to a new location within the Park. In addition, the City desired to relocate a different portion of the Pipeline that was located outside of the Park, into a new easement within the Park.

In February 2001, EBRPD granted PG&E an easement to "excavate for, install, replace (of the initial size or any other size), maintain and use" the Pipeline for the purposes of "conveying fuel oil, with the necessary and proper valves and other appliances..." The easement area that has been granted to PG&E consists of a 15-foot wide strip of land through a portion of the Martinez Regional Shoreline Park. Under the easement agreement, PG&E must provide written notification to EBRPD's Land Acquisition Manager at least 48 hours in advance of any construction activities, unless such activities are performed under emergency conditions (Contra Costa County Recorder Office, 2001).

#### West Contra Costa Unified School District

The West Contra Costa Unified School District (WCCUSD) was in the process of siting a new school to the west of the Pump Station property along San Pablo Avenue near the Pipeline route in the city of Hercules. However, as of the date of publication of this Draft MND, WCCUSD has decided not to further pursue this specific site for a new school (Mandell, 2004).

### LAND USE IMPACT DISCUSSION

- a) The Pump Station and the Pipeline are existing structures that have been maintained in standby condition since 1982, and used generally for emergency purposes although the Pipeline is still currently classified by the State Fire Marshal as "inactive". Under the proposed project, SPBPC would abandon the Pump Station and remove it from public utility service. The property would then be transferred to SCVHG. SPBPC's abandonment of the Pump Station and removal from public utility service would not, by itself, result in any physical changes and therefore, would not result in any land use impacts.
  - The existing Pipeline runs through or adjacent to several residential areas along the public right-of-way, and along the Union Pacific Railroad right-of-way throughout Contra Costa County. Recommencement of Pipeline operations would not constitute a physical barrier to established or contemplated communities. Therefore, the proposed project would have a less than significant impact to the physical division of an established community.
- b) The Pipeline would not substantially conflict with land uses designated by local General Plans and Zoning Ordinances. The Pipeline is an existing use that has not been used on a daily basis, but has been used intermittently and has been regularly maintained in standby condition. In general, the path of the existing Pipeline was designed to skirt existing development as much as possible, and is located within an existing right-of-way. The proposed 5,500-foot replacement pipeline segment in Martinez skirts development completely, and its construction is compatible with adopted local plans and zoning ordinances. However, the City of Martinez is currently in the process of developing a specific plan for the downtown area which could change the existing zoning of several properties south of the replacement segment alignment (Pearson, 2004). This proposed specific plan is still under development and has not been published as of the publication of this Draft MND. In general, the existing Pipeline and the proposed 5,500-foot replacement

pipeline segment pass through industrial and open space areas. When the Pipeline does briefly pass through residential areas, these residential areas are also located in close proximity to existing storage tanks and/or refineries (as in Crockett and unincorporated areas of Contra Costa County, outside of Hercules and Pinole).

Residential and retail structures have recently been constructed near the Hercules Pump Station property. In addition, the West Contra Costa Unified School District is in the process of siting a new school in the same area. Under the proposed project, the Pump Station facility would be abandoned, which would result in a beneficial land use impact to adjacent residential land uses.

BCDC would likely require SPBPC to obtain a permit for construction of the replacement section, and would require a construction period that would protect endangered species, measures to prevent non-native species, a site restoration and monitoring plan, and adequate safety measures.

Construction of the 5,500-foot replacement pipeline segment in the city of Martinez could result in adverse land use impacts such as restricted access to the Bay Trail. Impacts to the Bay Trail associated with the 5,500-foot replacement pipeline segment as well as from operation of the Pipeline are discussed in further detail in Section 2.M, *Public Services*. Mitigation measures are provided in Section 2.M, *Public Services* to address these impacts. Temporary aesthetics impacts associated with construction activities are addressed in Section 2.A, *Aesthetics* and appropriate mitigation measures are provided.

In light of the above, the proposed project would not conflict substantially with applicable land use plans and policies adopted for the purpose of avoiding or mitigating an environment effect.

c) As discussed in Section 2.D, *Biological Resources*, the proposed project would not conflict with any adopted federal or state Habitat Conservation Plans. However, as discussed in Section 2.D, *Biological Resources*, the installation of the 5,500-foot replacement pipeline segment could conflict with the EBRPD Master Plan for the Martinez Shoreline Park.

Mitigation Measure 2.D-4 ensures that this impact will remain less than significant.

# REFERENCES – Land Use and Planning

Allen, Donna, Planner, Contra Costa County, personal communication, March 19, 2001.

Association of Bay Area Governments, *San Francisco Bay Trail*, <a href="http://www.abag.ca.gov/bayarea/baytrail/baytrail.html">http://www.abag.ca.gov/bayarea/baytrail/baytrail.html</a>, accessed October 11, 2004.

Bay Conservation and Development Commission (BCDC), *San Francisco Bay Plan*, August 2002, as amended 2003.

City of Hercules, City Council Resolution, August 9, 1976.

City of Hercules, Hercules General Plan, 1990.

City of Hercules, Zoning Ordinance, October 13, 1998, as amended January 5, 2004.

City of Martinez, General Plan, as amended January 1995.

City of Martinez, City of Martinez Zoning Ordinance, [no date].

City of Pinole, City of Pinole General Plan, 1995.

City of Pinole, City of Pinole Zoning Ordinance, as amended 1998.

City of Pittsburg, Pittsburg General Plan, October 2004.

City of Richmond, City of Richmond Zoning Ordinance, January 1, 1997, as amended April 1999.

City of Richmond, North Richmond Shoreline Specific Plan, June 1993.

City of Richmond, Richmond General Plan, August 1994.

Contra Costa County, Contra Costa County General Plan, July 1996.

Dowswell, David, City Planner, City of Pinole Planning Department, personal communication, March 7, 2001.

Contra Costa County Recorder Office, Agreement Modifying an Easement, February 8, 2001.

Impact Sciences Inc., New Pacific Properties Specific Plan Draft Environmental Impact Report, December 1999.

Mandell, Michael D., Archer Norris (Attorneys for West Contra Costa Unified School District), written communication, November 18, 2004.

PBR, New Pacific Properties Specific Plan, April 11, 2000.

Pearson, Richard, Community Development Director, City of Martinez, Meeting notes, September 22, 2004.

Issues (and Supporting Information Sources):		Potentially Significant Impact	Potentially Significant Unless Mitigation Incorporated	Less Than Significant Impact	No Impact	
J.	MINERAL RESOURCES - Would the project:					
	a)	Result in the loss of availability of a known mineral resource that would be of value to the region and the residents of the state?				
	b)	Result in the loss of availability of a locally- important mineral resource recovery site delineated on a local general plan, specific plan or other land use plan?				

### **SETTING**

#### CONTRA COSTA COUNTY

Within unincorporated Contra Costa County, the only existing mineral resource near the Pipeline is located near Port Costa, approximately one mile west of the Pipeline. This area has a long history of mining, which began at the turn of the century and included mining to support a brick manufacturing operation. Mining and brick production have been continuous from 1905 to the present, under several ownerships. A lightweight shale aggregate facility was also constructed in 1966. This operation is unique to the county and is one of only a few in the state. The mining area is still in use and is now surrounded by the Carquinez Strait Regional Shoreline Park (Contra Costa County, 1996).

### CITY OF RICHMOND

Three unidentified parcels in west Richmond have been recognized in the Richmond General Plan as having mineral resources of statewide or regional significance. The mineral deposits on these parcels consist of sandstone and shale. Materials from this type of deposit can be used as construction material, such as Portland cement concrete, asphaltic concrete (blacktop), railroad ballast, stucco, and fill. The Pipeline is not located on or adjacent to any of these resources (City of Richmond, 1994).

#### CITIES OF PINOLE AND MARTINEZ

No mineral resources have been identified in the Pinole and Martinez areas, including the area surrounding the 5,500-foot replacement section (City of Martinez, 1995 and City of Pinole, 1995).

#### CITY OF HERCULES

No significant mineral deposits have been identified by the California Department of Conservation, Division of Mines and Geology for the Hercules area or in the vicinity of the Hercules Pump Station. However, Hercules does have areas that have been identified as containing mineral deposits with a significance that cannot be evaluated from available data (these types of deposits are labeled "MRZ-3 zones"). According to the *Hercules General Plan*, the guidelines provided by the Surface Mining and Reclamation Act of 1975 state that for MRZ-3 zones:

"Prior to permitting a use which would threaten the potential to extract minerals classified by the State Geologist as MRZ-3, the lead agency may cause to be prepared an evaluation of the area in order to ascertain the statewide or regional significance of the mineral deposits known or inferred to be located therein. The results of such an evaluation shall be transmitted to the State Geologist and to the State Mining and Geology Board for review and comment (City of Hercules, 1998)."

MRZ-3 zones have been mapped for the hills to the north and south of Highway 4, east of Interstate 80 (I-80) (approximately two to three miles east of the pipeline), and the hillside area north of John Muir Parkway to the west of I-80 (on the north side of the Hercules Pump Station). However, according to the *Hercules General Plan*, "there is no information to suggest that these areas have extractable minerals of commercial value such that existing and planned land uses would be of less benefit to the community and region" (City of Hercules, 1998).

#### CITY OF PITTSBURG

According to the Pittsburg General Plan, the Division of Mines and Geology maintains data regarding current mineral resources in the San Francisco Bay Area. In Pittsburg, the Pipeline is located in an area where reliable information has determined that no significant mineral deposits are present, or the resources have been judged unlikely to contain significant deposits (City of Pittsburg, 1988).

### REGULATORY SETTING

### **State Regulatory Oversight**

The primary State law concerning conservation and development of mineral resources is the California Surface Mining and Reclamation Act (SMARA) of 1975, as amended to date. SMARA is found in the California Public Resources Code (PRC), Division 2, Chapter 9, Sections 2710, *et seq*.

Depending on the region, natural resources can include geologic deposits of valuable minerals used in manufacturing processes and the production of construction materials. The Surface Mining and Reclamation Act (SMARA) was enacted in 1975 to limit new development in areas with significant mineral deposits. SMARA calls for the state geologist to classify the lands within California based on mineral resource availability. In addition, the California Health and Safety Code requires the covering, filling, or fencing of abandoned shafts, pits and excavations (Cal. Health & Safety Code §§ 24400-03.). Furthermore, mining may also be regulated by local

government, which has the authority to prohibit mining pursuant to its general plan and local zoning laws.

SMARA states that the extraction of minerals is essential to the continued economic well-being of the State and to the needs of society, and that reclamation of mined lands is necessary to prevent or minimize adverse effects on the environment and to protect the public health and safety. The reclamation of mined lands will permit the continued mining of minerals and will provide for the protection and subsequent beneficial use of the mined and reclaimed land. Surface mining takes place in diverse areas where the geologic, topographic, climatic, biological, and social conditions are significantly different, and reclamation operations and the specifications therefore may vary accordingly. (Cal. Pub. Res. Code § 2711.)

### **Local Regulatory Oversight**

#### Contra Costa County

Contra Costa County has established mineral resource policies to ensure the continued viability of mineral extraction operations while minimizing impacts on surrounding land uses and the environment. The applicable policies are as follows:

- Policy 8-56: Incompatible land uses shall not be permitted within the mineral resource impact areas identified as containing significant sand and gravel deposits. Incompatible uses are defined as land uses inherently incompatible with mining and/or uses that require a high public or private investment in structures, land improvements, and landscaping that prevent mining because of higher economic value of the land and its improvements (Contra Costa County, 1996).
- <u>Policy 8-57</u>: Future development in the vicinity of valuable mineral resource zones shall be planned and designed to minimize disturbance to residential areas or other sensitive land uses, and to permit the safe passage of quarry trucks (Contra Costa County, 1996).

### City of Richmond

The City of Richmond's General Plan contains the following policy relevant to the extraction of locally important mineral resource:

• <u>Policy OSC-D4</u>: Protect the mineral resources, which have been classified and/or designated mineral resources from urban encroachment and development incompatible with mining (City of Richmond, 1994).

# City of Pittsburg

The City of Pittsburg, through its General Plan and Zoning Ordinance permits mining and mineral processing in Open Space districts. The city requires that a use permit be acquired prior to any mineral resource extraction and processing (City of Pittsburg, 2004).

### MINERAL RESOURCES IMPACT DISCUSSION

According to available Division of Mines and Geology and Contra Costa General Plan Maps three areas located in Port Costa, the City of Richmond, and Hercules (near the existing Hercules Pump Station) have been identified as occupying significant or potentially significant mineral resources that are of value for both the state and the region. Each of these areas lies outside of the existing Pipeline alignment and access to them would not be impaired as a result of the sale of the Pipeline. Additionally, no mineral resources are mapped in the vicinity of the 5,500-foot replacement pipeline segment. Therefore, the sale of the Pipeline would not result in the loss of availability of a locally important mineral resource recovery site delineated on a local General Plan Maps. Furthermore, the sale of the Pipeline would not result in the loss of availability of a known mineral resource classified MRZ-3 by the State Geologist. As a result, no impact to existing mineral resources is expected through the sale and future operation of the Pipeline.

### REFERENCES – Mineral Resources

City of Hercules, City of Hercules General Plan, 1998.

City of Martinez, Martinez General Plan, 1995.

City of Pinole, City of Pinole General Plan, 1995.

City of Pittsburg, Pittsburg General Plan, 2004.

City of Richmond, Richmond General Plan, 1994.

Contra Costa County, Contra Costa County General Plan 1995-2010, 1996.

California Surface Mining and Reclamation Act (SMARA) of 1975, California Public Resources Code (PRC), Division 2, Chapter 9, Sections 2710, *et seq*.

Cal. Pub. Res. Code § 3000 et seq. California Public Resources code Section 3000.

Issue	es (and	d Supporting Information Sources):	Potentially Significant Impact	Potentially Significant Unless Mitigation Incorporated	Less Than Significant Impact	No Impact
K.	N(	DISE – Would the project result in:				
	a)	Exposure of persons to or generation of noise levels in excess of standards established in the local general plan or noise ordinance, or applicable standards of other agencies?				
	b)	Exposure of persons to or generation of excessive groundborne vibration or groundborne noise levels?				
	c)	A substantial permanent increase in ambient noise levels in the project vicinity above levels existing without the project?				
	d)	A substantial temporary or periodic increase in ambient noise levels in the project vicinity above levels existing without the project?				
	e)	For a project located within an airport land use plan or, where such a plan has not been adopted, within two miles of a public airport or public use airport, would the project expose people residing or working in the project area to excessive noise levels?				
	f)	For a project within the vicinity of a private airstrip, would the project expose people residing or working in the project area to excessive noise levels?				

### **SETTING**

Noise is defined as unwanted sound. Sound, traveling in the form of waves from a source, exerts a sound pressure level (referred to as sound level) which is measured in decibels (dB), with zero dB corresponding roughly to the threshold of human hearing and 120 to 140 dB corresponding to the threshold of pain. Pressure waves traveling through air exert a force registered by the human ear as sound. Human response to noise is subjective and can vary greatly from person to person. Factors that can influence individual response include intensity, frequency, and time pattern of the noise; the amount of background noise present prior to the intruding noise; and the nature of work or human activity that is exposed to the noise. The adverse effects of noise include interference with concentration, communication, and sleep. At the highest levels, noise can induce hearing damage.

Environmental noise is usually measured in A-weighted decibels (dBA). Environmental noise typically fluctuates over time, and different types of noise descriptors are used to account for this variability. Typical noise descriptors include maximum noise level ( $L_{max}$ ), the energy-equivalent

A decibel (dB) is a unit of sound energy intensity. Sound waves, traveling outward from a source, exert a sound pressure level (commonly called "sound level") measured in dB. An A-weighted decibel (dBA) is a decibel corrected for the variation in frequency response to the typical human ear at commonly encountered noise levels.

noise level ( $L_{\rm eq}$ ), and the day-night average noise level (DNL).<sup>2</sup> The noise level experienced at a receptor depends on the distance between the source and the receptor, presence or absence of noise barriers and other shielding features, and the amount of noise attenuation (lessening) provided by the intervening terrain.

### **EXISTING NOISE LEVELS**

Transportation sources, such as automobiles, trucks, trains, and aircraft, are the principal sources of ambient noise. Industrial and commercial equipment and operations also contribute to the ambient noise environment in their vicinities. The approximately 35-mile underground pipeline is located in Contra Costa County between the cities of Richmond and Pittsburg. The Pipeline follows the San Francisco Bay shoreline and traverses the jurisdictions of the cities of Richmond, Pinole, Hercules, Martinez and Pittsburg. Between Richmond and Hercules the Pipeline is located within or in close proximity to the Union Pacific Railroad right-of-way. The major source of noise in this section of the Pipeline is the sound of passing trains. According to the Contra Costa General Plan, noise levels generated by rail activities are approximately 70 to 77 dB at 100 feet from the railway centerline. At the Hercules Pump Station, the noise environment is mainly influenced by traffic on nearby I-80 and San Pablo Avenue, both of which are characterized as major noise sources in the Contra Costa County General Plan. A noise measurement study conducted in Hercules in December 1996 showed a DNL of 65 dBA and L<sub>eq</sub> of 61 dBA at a metering station located 90 feet from the centerline of San Pablo Avenue near Linus Pauling Drive, adjacent to the Pump Station. Traffic on San Pablo Avenue was the main source of noise.

#### SENSITIVE RECEPTORS

The Pipeline alignment would cross though primarily non-residential land uses along its length. Some construction noise could be expected from the 5,500-foot replacement pipeline segment in Martinez and from day-to-day maintenance activities along the Pipeline. Construction of the replacement pipeline segment would occur within land uses designated for industrial uses, open space and recreational uses. There are no residential land uses adjacent to the construction area.

### REGULATORY SETTING

As a general matter, federal and state agencies regulate mobile noise sources and local agencies regulate stationary noise sources and activities. Federal and state agencies regulate noise from mobile sources by establishing and enforcing noise standards on vehicle manufacturers. Local agencies regulate noise through three principal means: enforcement of local noise ordinances;

The maximum noise level ( $L_{max}$ ) refers to the highest instantaneous noise level observed in a given period.  $L_{eq}$ , the energy-equivalent noise level (or "average" noise level), is the equivalent steady-state continuous noise level which, in a stated period of time, contains the same acoustic energy as the time-varying sound level that actually occurs during the same period. DNL, the day-night average noise level, is a weighted 24-hour noise level. With the DNL descriptor, average noise levels (in terms of  $L_{eq}$ ) between 10:00 p.m. and 7:00 a.m. are adjusted upward by 10 dBA to take into account the greater annoyance of highttime noise as compared to daytime noise. All  $L_{max}$ ,  $L_{eq}$  and DNL values reported herein reflect A-weighted decibels unless stated otherwise.

implementation of noise-related policies contained in the local general plan, such as noise / land use compatibility guidelines; and enforcement of noise-related conditions on permit approvals.

The sale of the Pipeline, by itself, would not result in any changes to the ambient noise environment. However, following completion of the sales transaction, SPBPC is expected to return the Pipeline to active service. Construction hour limitations and construction equipment noise standards, as specified by the Martinez General Plan Noise Element and Noise Ordinance would be applicable to construction activities associated with the 5,500-foot replacement pipeline segment. Routine maintenance of the Pipeline, along its entire length, would involve some minor and temporary noise sources; however, it would not raise any long-term issues related to conflicts with local noise ordinance standards or general plan policies. The relevant standards and policies for the applicable jurisdictions are provided below.

### **Contra Costa County**

The Contra Costa County General Plan Noise Element does not have established noise standards for new projects. The County uses the State of California Land Use Noise Compatibility Matrix as shown in **Table 2.K-1** for land use planning. The normally acceptable maximum noise level varies from a CNEL of 60 dBA for residential areas to 75 dBA for industrial land uses. After a detailed noise analysis has been conducted and required insulation features are included in the project design, the maximum conditionally acceptable noise level could be as high as 70 dBA for residential areas and 80dBA for industrial areas. Construction activities are required to be concentrated during daytime hours of the working day to provide relative quiet during the more sensitive evening and early morning periods.

### City of Richmond

The City of Richmond's General Plan has also adopted the State of California Land Use Noise Compatibility Matrix as a standard for reviewing projects. The matrix is shown in Table **2.K-1**. The City's noise ordinance restricts construction activities to daytime hours between 7:00 a.m. to 7:00 p.m. on weekdays and 8:30 a.m. to 6:00 p.m. on weekends and legal holidays. The Ordinance also establishes maximum acceptable exterior noise levels, which range from 60 dBA for residential areas to 75 dBA for heavy industrial land uses, as measured at the property line, within the city of Richmond.

#### **City of Pinole**

The City of Pinole General Plan also uses the State of California Land Use Noise Compatibility Matrix (shown in **Table 2.K-1**) as a standard for reviewing projects. The goal for maximum outdoor and indoor noise levels in residential areas are a DNL of 60 dBA and 45 dBA respectively.

# TABLE 2.K-1 STATE OF CALIFORNIA LAND USE NOISE COMPATIBILITY MATRIX

Land Use Category	Community Noise Exposure Ldn or CNEL, dB
Residential – Low Density Single Family, Duplex, Mobile Homes	50 to 60 = Normally acceptable 55 to 70 = Conditionally acceptable 70 to 75 = Normally unacceptable 75 to 85 = Clearly unacceptable
Residential – Multifamily	50 to 65 = Normally acceptable 60 to 70 = Conditionally acceptable 70 to 75 = Normally unacceptable 75 to 85 = Clearly unacceptable
Transient Lodging – Motels, Hotels	50 to 65 = Normally acceptable 60 to 70 = Conditionally acceptable 70 to 80 = Normally unacceptable 80 to 85 = Clearly unacceptable
Schools, Libraries, Churches, Hospitals, Nursing Homes	50 to 70 = Normally acceptable 60 to 70 = Conditionally acceptable 70 to 80 = Normally unacceptable 80 to 85 = Clearly unacceptable
Auditoriums, Concert Halls, Amphitheaters	50 to 70 = Conditionally acceptable 65 to 85 = Clearly unacceptable
Sports Arena, Outdoor Spectator Sports	50 to 70 = Conditionally acceptable 70 to 85 = Clearly unacceptable
Playgrounds, Neighborhood Parks	50 to 70 = Normally acceptable 67.5 to 75 = Normally unacceptable 72.5 to 85 = Clearly unacceptable
Golf Courses, Riding Stables, Water Recreation, Cemeteries	50 to 75 = Normally acceptable 70 to 80 = Normally unacceptable 80 to 85 = Clearly unacceptable
Office Buildings, Business, Commercial and Professional	50 to 70 = Normally acceptable 67.5 to 77.5 = Conditionally acceptable 75 to 85 = Normally acceptable
Industrial, Manufacturing, Utilities, Agriculture	50 to 75 = Normally acceptable 70 to 80 = Conditionally acceptable 75 to 85 = Normally acceptable

SOURCE: California Governor's Office of Planning and Research (2003)

# **City of Hercules**

The City of Hercules General Plan uses a DNL of 60 dBA as the maximum acceptable outdoor noise level in residential areas. **Table 2.K-2** shows the Land Use Compatibility Matrix for Community Noise Environments in the City of Hercules.

TABLE 2.K-2 LAND USE COMPATIBILITY MATRIX FOR COMMUNITY NOISE ENVIRONMENTS IN THE CITY OF HERCULES

Land Use Category	Exterior Noise Exposure Ldn or CNEL, dB
Residential, Hotels, and Motels	50 to 60 dBA = Normally Acceptable 60 to 75 dBA = Conditionally Acceptable 75 to 85 dBA = Unacceptable
Outdoor Sports and Recreation, Neighborhood Parks and Playgrounds	50 to 65 dBA = Normally Acceptable 65 to 80 dBA = Conditionally Acceptable 80 to 85 dBA = Unacceptable
Schools, Libraries, Museums, Hospitals, Personal Care, Meeting Halls, Churches	50 to 60 dBA = Normally Acceptable 60 to 75 dBA = Conditionally Acceptable 75 to 85 dBA = Unacceptable
Office Buildings, Business Commercial and Professional	50 to 70 dBA = Normally Acceptable 70 to 80 dBA = Conditionally Acceptable 80 to 85 dBA = Unacceptable
Auditoriums, Concert Halls, Amphitheaters	50 to 70 dBA = Conditionally Acceptable 70 to 85 dBA = Unacceptable
Industrial, Manufacturing, Utilities, and Agriculture	50 to 70 dBA = Normally Acceptable 70 to 85 dBA = Conditionally Acceptable
SOURCE: City of Hercules (1990)	

# **City of Martinez**

The City of Martinez does not have a General Plan noise element. There are no specific construction-related noise standards in the Noise Ordinance. Therefore, the State of California Land Use Noise Compatibility Matrix as shown in **Table 2.K-1** would be used as a standard for reviewing this project.

# **City of Pittsburg**

The City of Pittsburg uses the State of California Land Use Noise Compatibility Matrix (shown in **Table 2.K-1**) as a standard for reviewing projects. Stationary noise sources in Pittsburg are regulated through conditions of approval for local permits. With respect to noise / land use compatibility, the City recognizes 65 DNL as the maximum level of noise that is normally

acceptable for residential uses and parks (City of Pittsburg, 2004). The City seeks to minimize noise impacts by protecting residential and park uses from new noise sources that would increase noise by 3 DNL or generate 60 DNL or more at the property line, excluding ambient noise levels.

### NOISE IMPACT DISCUSSION

a) The proposed project would produce temporary construction noise sources. Construction of the 5,500-foot replacement pipeline segment in Martinez would occur within land uses designated for industrial uses, open space and recreational uses. There are no residential land uses adjacent to the construction area. During the construction period, noise levels generated by operation of construction equipment would vary depending on the particular type, number, and duration of use of various pieces of construction equipment. The types of equipment that would be used include jackhammers, pneumatic tools, front-end loaders, hydraulic backhoes and excavators, air compressors, and off-road trucks. Such equipment typically generates between 75 and 90 dBA at 50 feet (U.S. Department of Transportation, 1995) and would have a significant impact on the ambient noise environment. However, at any one location along the construction route, the duration of noise impacts would be relatively brief, given that construction would proceed in a linear fashion along the route.

As discussed earlier, the City of Martinez, in which the 5,500-foot replacement pipeline segment would occur, does not have specific construction-related noise standards. However, under the requirements of **Mitigation Measure 2.K-1** below, SPBPC would require its contractors to limit construction activity to the hours of 7:00 a.m. to 7:00 p.m., Monday through Friday. Given compliance with this and other mitigation measures described below, the impact would be mitigated to a less than significant level and project construction would not expose persons to or generate noise levels in excess of standards established in local general plans or noise ordinances, or applicable standards of other agencies.

Over the long-term, when SPBPC resumes operation of the Pipeline with a new pump station located somewhere along the pipeline route, noise from equipment at a future pump station could result in potential noise impacts. However, as discussed in Section 1, *Project Description*, the location of the future pump station and the characteristics of its associated equipment is unknown and will be the subject of additional environmental review in the future.

Impact 2.K-1: Short-term construction activities for the 5,500-foot replacement pipeline segment could expose people to or generate noise levels in excess of standards described in Table 2.K-1 as normally acceptable. This would be a less than significant impact with implementation of Mitigation Measure 2.K-1.

Mitigation Measure 2.K-1: During construction of the 5,500-foot replacement pipeline segment in Martinez, SPBPC shall implement the following construction noise reduction measures:

- Require construction contractors to limit construction activity to the hours of 7:00 a.m. to 7:00 p.m., Monday through Friday, or as otherwise specified by the City of Martinez.
- Conduct regular equipment maintenance on all construction equipment and install mufflers on all engine-powered equipment to control noise.
- Shield and orient compressors and other small stationary equipment such that equipment exhaust would face away from noise sensitive buildings and land uses.
- Use existing natural and manmade features (e.g., landscaping, fences) to shield construction noise whenever possible.

The CPUC's mitigation monitor shall ensure compliance with the above measures during construction by direct inspection during construction.

Significance After Mitigation: Less than significant.

- b) The proposed project would involve temporary sources of ground borne vibration and ground borne noise during construction of the 5,500-foot replacement pipeline segment from operation of heavy equipment. Construction activities, which would involve operation of heavy equipment, would generate localized ground borne vibration and ground borne noise that could be perceptible at any sensitive uses in the immediate vicinity of the construction route. However, because construction of the replacement pipeline segment would take place in an area designated for industrial uses or as open space where there are no nearby receptors, and because the duration of impact at any one location would be brief and would occur during less sensitive daytime hours, the impact from construction-related ground borne vibration and ground borne noise would not be significant.
- c) Because the Pipeline is primarily underground and because oil pipelines do not create audible sound during operations, noise at other locations along the existing Pipeline would not increase as a result of recommencing operation of the Pipeline. Therefore, the impact would be less than significant and no mitigation is required.
- d) The proposed project would result in temporary and intermittent noise increases due to construction of the 5,500-foot replacement pipeline segment in Martinez. The effect of this noise would depend upon the amount of noise that would be generated by the equipment, the distance between construction activities and the nearest noise-sensitive uses, and the existing noise levels at those sensitive uses. Project construction would involve use of equipment that would typically generate noise levels in the 75 to 90 dBA range within 50 feet. The 5,500-foot replacement pipeline segment would be located in areas designated for industrial uses and as open space.

With implementation of **Mitigation Measure 2.K-1** above, appropriate engine-powered construction equipment would have mufflers installed to control noise impacts and the

residual impact of project construction would occur only during the less sensitive daylight hours, and thus would not disrupt sleep. In addition, there are no noise sensitive receptors adjacent to the proposed construction site. This mitigation would reduce the potential to create a substantial temporary or periodic increase in ambient noise levels to a less than significant level.

Impact 2.K-2: Construction-related activities would lead to a temporary increase in the ambient noise levels in the project vicinity above existing levels. This would be a less than significant impact with implementation of Mitigation Measure 2.K-2.

Mitigation Measure 2.K-2: Implement Mitigation Measure 2.K-1.

Significance After Mitigation: Less than significant.

- e) The project is not located within two miles of a public airport and is not within an airport land use plan area.
- f) The project is not located in the vicinity of a private airstrip.

# **REFERENCES – Noise**

California Governor's Office of Planning and Research, 2003 General Plan Guidelines, 2003.

City of Hercules, Hercules General Plan, 1990.

City of Pittsburg, Pittsburg General Plan, October 2004.

Issue	Issues (and Supporting Information Sources):		Potentially Significant Impact	Potentially Significant Unless Mitigation Incorporated	Less Than Significant Impact	No Impact
L.		DPULATION AND HOUSING – ould the project:				
	a)	Induce substantial population growth in an area, either directly (for example, by proposing new homes and businesses) or indirectly (for example, through extension of roads or other infrastructure)?				
	b)	Displace substantial numbers of existing housing, necessitating the construction of replacement housing elsewhere?				
	c)	Displace substantial numbers of people necessitating the construction of replacement housing elsewhere?				

# **SETTING**

# **Population**

Every two years, the Association of Bay Area Governments (ABAG) produces a demographic forecast for the Bay Area known as *Projections*. *Projections* 2003 estimates that population growth in Contra Costa County from 2000 to 2010, will increase from approximately 361,110 to 418,870 (approximately 17 percent). From 2010 to 2020, population growth is projected to slow, reaching approximately 476,520 (approximately 14 percent) and from 2020 to 2030, population growth is projected to slow even further, reaching 536,410 (approximately 13 percent) (ABAG, 2002). Population growth in areas where the Pipeline traverses is shown in **Table 2.L-1**.

TABLE 2.L-1 PROJECTED POPULATION GROWTH IN THE PIPELINE AREAS

Area	2000 Population	2010 Population	% Change 2000-2010	2020 Population	% Change 2010-2020	2030 Population	% Change 2020-2030
Hercules	19.488	22,500	15.5%	29,700	32.0%	30.600	3.0%
Martinez	35,866	37,800	5.4%	40,100	6.1%	42.300	5.5%
Pinole	19,039	20,200	6.1%	22,000	8.9%	22,800	3.6%
Pittsburg	56,769	67,700	19.3%	85,000	25.6%	99,200	16.7%
Richmond	99,216	107,200	8.0%	118,400	1.0%	127,200	7.4%
Contra Costa	948,816	1,071,700	13.0%	1,185,200	10.6%	1,257,300	6.1%
County							
SOURCE: ABAC	G (2002)						
BOOKEL. TIBITE	3 (2002)						

# Housing

*Projections 2003* estimated that there were approximately 344,129 housing units in Contra Costa County in 2000 and projected that there will be approximately 364,910 housing units in 2005. There are currently an estimated 353,983 housing units in Contra Costa County, with 34,625 housing units (approximately 9.5 percent in Richmond). The cities of Hercules, Martinez, Pinole, Pittsburg, and Richmond combined contain an estimated 79,832 housing units in 2000, or 23 percent of the housing stock in Contra Costa County (ABAG, 2002). The average vacancy rate for Contra Costa County is approximately 2.9 percent. Vacancy rates for the cities of Hercules, Martinez, Pinole, Pittsburg, and Richmond range from 1.2 percent in Pinole to 3.9 percent in Richmond (U.S. Census Bureau, 2000).

# POPULATION AND HOUSING IMPACTS DISCUSSION

a) In most areas through which the Pipeline passes, anticipated population growth is less than growth anticipated for the county as a whole. Anticipated growth in both Hercules and Pittsburg will keep pace with or exceed population growth rates throughout the county. Growth in the areas through which the Pipeline passes are limited by local and regional General Plans and other land use documents, which limit land density and the uses for which land can be put to use.

The Pipeline is an existing structure that has in the past and would in the future be used to transport crude oil and other black oils as well as refined petroleum products. While the Pipeline has not been in regular use since 1982, it has been maintained to provide stand-by capability in case of natural gas supply interruptions or similar situations. The most recent movement of oil was in 1991. Following 1991, use of the Pipeline has been limited to maintaining its integrity. In addition, PG&E staff has remained at the Hercules Pump Station for testing and maintenance.

Therefore, the sale and future operation of the Pipeline would not, of itself, induce population growth, directly or indirectly; rather, it would most likely be used to meet current and anticipated future demand for crude oil and other black oils as well as refined petroleum products.

b) The existing Pipeline currently passes underground, alongside existing residential areas in the Richmond, Pinole, Rodeo and Crockett areas. In addition, in the city of Hercules, the Pump Station is located adjacent to a recently-developed residential community, where additional residential and commercial uses and a new school are also planned.

However, the Pipeline is located primarily within existing Union Pacific Railroad and street rights-of-way. Although the Pipeline may be used on a more regular basis, the Pipeline would be one of several located within public rights-of-way, and would be set back from residential uses in the railroad right-of-way. The Pipeline does not run under any space currently occupied by residential structures. Areas in which the Pipeline is not within an

L. POPULATION AND HOUSING

existing right-of-way (particularly in Hercules where the Pipeline leaves the railroad right-of-way and enters the Pump Station) are not designated for nor occupied by residential uses. Therefore, operation of the Pipeline would not displace any existing housing.

Only minor changes to the Pipeline are anticipated as a result of the proposed project. The project would require construction in the city of Martinez to replace a 4,000-foot missing segment of the pipeline; however, the 5,500-foot replacement pipeline segment would be replaced along an easement that runs through the Martinez Regional Shoreline Park. No housing would be displaced by the 5,500 replacement pipeline segment.

Therefore, operation of the Pipeline and construction of the 5,500-foot replacement pipeline segment would not result in the displacement of any existing housing.

c) See discussion for 2.L(a), above. No persons occupy structures located over the Pipeline or along the 5,500-foot replacement segment that would be replaced by SPBPC. Therefore, the proposed project would not result in either the displacement of residential structures or displacement of people.

# **REFERENCES** – Population and Housing

Association of Bay Area Governments, *Projections 2003*, December 2002.

City of Hercules, Hercules General Plan, 1990.

U.S. Census Bureau, *Census 2000*, <a href="http://factfinder.census.gov/home/saff/main.html?\_lang=en">http://factfinder.census.gov/home/saff/main.html?\_lang=en</a>, 2000.

Issues (and Supporting Information Sources):		Potentially Significant Impact	Potentially Significant Unless Mitigation Incorporated	Less Than Significant Impact	No Impact		
M.	PU	J <b>BL</b>	IC SERVICES				
	a)	phy new nee faci sign mai or o	build the project result in substantial adverse resical impacts associated with the provision of or physically altered governmental facilities, d for new or physically altered governmental ilities, the construction of which could cause inficant environmental impacts, in order to intain acceptable service ratios, response times, other performance objectives for any of the olic services:				
		i)	Fire protection?				
		ii)	Police protection?			$\boxtimes$	
		iii)	Schools?				$\boxtimes$
		iv)	Parks?		$\boxtimes$		
		v)	Other public facilities?				$\boxtimes$

# **SETTING**

## FIRE PROTECTION AND EMERGENCY MEDICAL RESPONSE

The Pipeline and Pump Station are located in areas served by several fire protection and emergency medical response service providers.

# **Contra Costa County Fire Protection District**

The Contra Costa County Fire Protection District (CCFPD) is governed by the Contra Costa County Board of Supervisors and provides fire protection services to Antioch, Briones Hills, Clayton, Concord, Lafayette, the Mt. Diablo Area, Martinez, Oakley, Pittsburg, Pleasant Hill, San Pablo, Walnut Creek, and nearby unincorporated areas. The CCCFPD has over 30 stations; each station averages two to four engines and three firefighters, one of which is a paramedic. Stations in the vicinity of the Pipeline include Stations 12, 13 and, 14, which are located in the city of Martinez, and Station 70, which is located in the city of San Pablo.

# **Crockett-Carquinez Fire Protection District**

The Crockett-Carquinez Fire Protection District is governed by the Contra Costa County Board of Supervisors and provides fire protection and emergency medical response services in the Crockett area, including the Port Costa area. The Port Costa fire station is located at 746 Loring Avenue in Crockett.

M. PUBLIC SERVICES

#### **Rodeo-Hercules Fire Protection District**

The Rodeo-Hercules Fire Protection District (RHFPD) provides fire protection and emergency medical response services to the City of Hercules and the unincorporated County area of Rodeo. RHFPD staffs two stations: Station No. 76 located at 1680 Refugio Valley Road in Hercules and Station No. 75 located at 326 Third Street in Rodeo (RHFD, 2004).

# **City of Pinole Fire Department**

The City of Pinole Fire Department (PFD) provides fire protection and emergency medical response services to the City of Pinole and the County area of Tara Hills. PFD also provides back up for the adjacent cities of Hercules, Crockett, Rodeo, San Pablo, and Richmond. The PFD staffs two stations: Station No. 73 located at 880 Tennent Avenue and Station No. 74 located at 3700 Pinole Valley Road (PFD, 2004).

# **City of Richmond Fire Department**

The Richmond Fire Department (RFD) provides fire protection and emergency medical response services to the City of Richmond and automatic mutual aid to the cities of El Cerrito, San Pablo, Pinole, and El Sobrante. The RFD provides firefighting and emergency medical services to the incorporated areas of the City and employs 114 sworn and civilian employees assigned to five divisions: Administration, Operations, Fire Prevention, Support Services, and the Office of Emergency Services. The Department's headquarters are located at 330 – 25<sup>th</sup> Street in Richmond (RFD, 2004).

#### **POLICE PROTECTION**

**Table 2.M-1** lists police jurisdictions that the Pipeline and Pump Station site are located within.

#### **SCHOOLS**

In Contra Costa County, public education for kindergarten through 12th grades is administered by 18 school districts in 232 schools that serve approximately 154,000 students. In addition, over 80 private schools offer primary and/or secondary education to students.

The Pipeline passes near several schools, listed below in **Table 2.M-2**. The school nearest to the Pipeline is Seaview Elementary School, which is located at 2000 Southwood Drive in unincorporated Contra Costa County.

# TABLE 2.M-1 POLICE PROTECTION JURISDICTIONS

Agency	Local Address	Jurisdiction	Approximate Staffing Levels
Richmond Police Department (RPD)	401 – 27 <sup>th</sup> Street Richmond	City of Richmond and sphere of influence	199 officers
Pinole Police Department (Pinole PD)	880 Tennent Avenue Pinole	City of Pinole and sphere of influence	20 officers and personne
Hercules Police Department (HPD)	111 Civic Drive Hercules	City of Hercules and sphere of influence	20 personnel
Martinez Police Department (MPD)	525 Henrietta Street Martinez	City of Martinez and sphere of influence	25 personnel
Pittsburg Police Department (Pittsburg PD)	65 Civic Avenue Pittsburg	City of Pittsburg and sphere of influence	70 personnel
Military Traffic Management Command	U.S. Naval Weapons Station	Port Chicago	Unknown
California Highway Patrol (CHP)	1501 Blum Street Martinez (Part of Golden Gate Communications Center)	Statewide: traffic law information on freeways; dignitary protection; protection of State property	Unknown
Contra Costa County Sheriff (CCC Sheriff)	651 Pine Street Martinez	Unincorporated Contra Costa County	657 personnel
East Bay Regional Park District Police Department (EBRPDPD)	17930 Lake Chabot Road Castro Valley	1,600 square miles of District parks in Contra Costa and Alameda Counties	62 officers

 $SOURCES: \ RPD\ (2004); \ Pinole\ PD\ (2004); \ HPD\ (2004); \ MPD\ (2004); \ Pittsburg\ PD\ (2004); \ CHP\ (2004); \ CCC\ Sheriff\ (2004); \ EBRPDPD\ (2004)$ 

# TABLE 2.M-2 PROJECT VICINITY SCHOOLS

School	Location	Approximate No. of Students	School District	Approximate Closest Point to Pipeline
Lake Elementary School	2700 – 11th Street San Pablo	456	West Contra Costa Unified School District	0.25 miles
Peres Elementary School	719 – 5th Street Richmond	651	West Contra Costa Unified School District	0.40 miles
Seaview Elementary School	2000 Southwood Dr. San Pablo	290	West Contra Costa Unified School District	0.10 miles
Montalvin Manor Elementary School	300 Christine Drive San Pablo	323	West Contra Costa Unified School District	0.20 miles
Verde Elementary School	907 Giaramita Street Richmond	320	West Contra Costa Unified School District	0.19 miles
John Swett High School	1098 Pomona Street Crockett	700	John Swett Unified School District	0.21 miles
Carquinez Middle School	1098 Pomona Street Crockett	598	John Swett Unified School District	0.21 miles
Garretson Heights School (currently in use for special programs only)	Garretson Avenue Rodeo	Varies	John Swett Unified School District	0.19 miles
St. Patrick School	907 – 7th Street Rodeo	280	Private School	0.17 miles
St. Catherine of Siena School	604 Mellus Street	270	Private School	0.33 miles
St. Peter Martyr School	425 West 4th Street Pittsburg	325	Private School	0.33 miles

SOURCES: Bay Area Private Schools (2004); Ed-Data (2004)

## **PARKS**

The Pipeline passes through and/or is adjacent to the public parks and recreational facilities listed below in **Table 2.M-3**. In addition, **Table 2.M-3** lists public parks and recreational areas that are in the vicinity (within 0.5 miles) of but are not adjacent to or traversed by the Pipeline.

# TABLE 2.M-3 PUBLIC PARKS AND RECREATIONAL FACILITIES ALONG THE PIPELINE

Park	Location (Jurisdiction)	Size	Pipeline's Location Relative to Park	Recreational Facilities
<b>Bay Point Wetlands</b>	Contra Costa County (near Port Chicago) (EBRPD)	131 acres	Adjacent to the southern boundary	Not open to the public (tidal marsh)
Pt. Edith State Wildlife Area	Contra Costa County (near Port Chicago) (California Department of Fish and Game)	760 acres	Adjacent to the southern boundary	None
Carquinez Strait Regional Shoreline Park	Contra Costa County (Crockett) (EBRPD)	2,795 acres	Adjacent to the western boundary of one portion of the park; through northern edge of second section of the park	Trails (hiking, bicycle, horseback riding)
Lone Tree Point Regional Park	Contra Costa County (Rodeo) (EBRPD)	10 acres	Adjacent to the southeastern tip	Picnic facilities, open space
Martinez Regional Shoreline Park	Martinez (EBRPD)	344 acres	Adjacent to the southern boundary	Trails, marina, recreational facilities, play fields
Pt. Pinole Regional Shoreline Park	Pinole, Richmond and San Pablo (EBRPD)	2,315 acres	Through the southwestern area, and adjacent to the southern boundary	Trails (hiking, bicycle, horseback riding, fishing pier)
San Pablo Bay Regional Shoreline Park	Contra Costa County, Pinole, Hercules (EBPRD)	212 acres	Through three unconnected portions of the park	Open space
Shell Marsh	Contra Costa County (EBRPD)	202 acres	Adjacent to the northern boundary	Not open to the public
Wilson Point Regional Park	Contra Costa County (near Pinole) (EBRPD)	Less than 30 acres	Through the southern portion of the park, parallel to Cypress Avenue	Trails, beach
Lefty Gomez Ballfield Complex	Contra Costa County	Less than 20 acres	Adjacent to the western boundary	Playing fields
Montara Bay Park and Community Center	Contra Costa County	Less than 20 acres	Adjacent to the western boundary	Community center, play are

SOURCE: ESA (2004)

# TABLE 2.M-4 PUBLIC PARKS AND RECREATIONAL FACILITIES IN THE VICINITY OF THE PIPELINE

Park	Location	Description
Shields Park and Community Center	1410 Kelsey and Gertrude, Richmond (0.10 miles west of pipeline)	Includes community center
North Richmond Ballfield Complex	Filbert Street and Brookside Drive North Richmond, CA (0.40 miles west of pipeline)	Play fields
Parchester Park and Community Center	900 Williams Drive Richmond, CA (0.20 miles east of pipeline)	Includes community center
Montalvin Park	Lettia Road (between Richmond and Pinole] (Less than 0.10 east of pipeline)	Include play fields
Mamie Joseph Park	California Street Rodeo, CA (0.10 miles east of the pipeline)	Small recreational park
Rithet Park	Between Loring Avenue and Winslow Street Crockett, CA (0.005 miles south of pipeline)	Small recreational park
Alexander Park	Pomona Street Crockett, CA (0.10 miles south of pipeline)	Includes a pool and community center
Campfire Girls Park	Winslow Street Crockett, CA (0.005 miles south of pipeline)	Small recreational park
Willow Cove School Park	Hanlon Way Bay Point, CA (0.20 miles south of pipeline)	Linear park
DeAnza Park	Trident Drive Bay Point, CA (0.20 miles south of pipeline)	Small recreational park
California Seasons Park	Seasons Way Bay Point, CA (0.005 miles southeast of pipeline)	Small recreational park

For a discussion regarding the East Bay Regional Park District, the Contra Costa County Public Works Department, and the San Francisco Bay Trail as they relate to recreation in the project area, refer to Section 2.N, Recreation. **Figure 2.M-1** shows the proposed Bay Trail alignment within the vicinity of the 5,500-foot replacement pipeline segment.

# PUBLIC SERVICES IMPACTS DISCUSSION

a) **Fire and Emergency Medical Response.** The Pipeline would not require additional fire protection services. The Pipeline passes through fire protection districts that have established mutual aid agreements with nearby districts. All fire stations are within a few miles of the Pipeline. Operation of the Pipeline would not require the expansion of fire protection facilities or construction of new fire protection facilities.

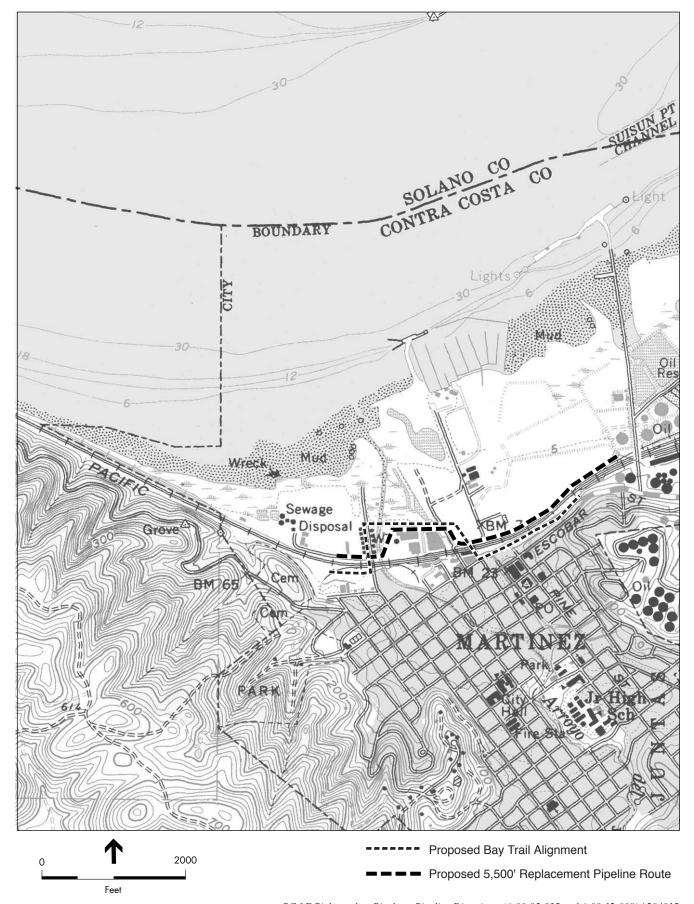
**Police.** The Pipeline would not require additional police protection. The Pipeline is underground and therefore, it is unlikely that the Pipeline would be subject to any significant vandalism occurrences that would require action from local police departments. Operation of the Pipeline would not require the expansion of police protection facilities or construction of new police protection facilities.

**Schools.** The Pipeline passes near several existing schools, the closest of which is Seaview Elementary School, located in unincorporated Contra Costa County, within the City of Pinole's sphere of influence. Seaview Elementary School is a year-round school with approximately 290 students in kindergarten through 6th grades (Ed-Data, 2004). However, the Pipeline is within the Union Pacific Railroad right-of-way and is set back from the school by approximately 500 feet. The safety of the Pipeline is addressed in Section 2.G, *Hazards and Hazardous Materials*.

Operation of the Pipeline would not require the construction of a new or expanded school. Most employees that would be hired as a result of the acquisition and future operation of the Pipeline would most likely already live in the Bay Area and, therefore, a new school would not be required for school-age children of potential new employees.

**Parks.** Temporary alteration of parks, recreation areas, or designated open space areas due to the project (i.e., construction of the 5,500-foot replacement pipeline segment) would not likely constitute a substantial adverse physical impact to the provision of or need for new or physically altered public parks. Nevertheless, implementation of mitigation measures specified below would lessen the potential impacts of temporary alterations to public parks, recreation areas, and open space areas to a less than significant level.

Impact 2.M-1: Operation of the Pipeline may require maintenance in public parks, recreation areas, or designated open space areas, which may result in temporary impacts to public parks. In addition, construction activities associated with the 5,500-foot replacement segment of the Pipeline could result in temporary adverse impacts to the Martinez Regional Shoreline and portions of the Bay Trail within the Martinez



— PG&E Richmond-to-Pittsburg Pipeline Divestiture (A.00-05-035 and A.00-12-008) / 204015 ■ Figure 2.M-1

Proposed Bay Trail Alignment

SOURCE: Environmental Science Associates

Regional Shoreline Park. This would be a less than significant impact with implementation of Mitigation Measures 2.M-1a through 2.M-1e.

Mitigation Measure 2.M-1a: Implement Mitigation Measures 2.A-1a, and 2.A-1b.

Mitigation Measure 2.M-1b: Construction activities associated with the 5,500-foot replacement pipeline segment shall only occur during the weekdays or as otherwise permitted by the City of Martinez and the EBRPD and the SPBPC and/or its contractor(s) shall ensure that the Bay Trail is fully accessible during weekends, as well as any holidays observed by the City of Martinez. SPBPC shall prepare a work plan to implement this and other construction-related measures and shall provide the work plan to CPUC staff for approval prior to the start of construction. Compliance with this measure shall be monitored by the CPUC mitigation monitor.

Mitigation Measure 2.M-1c: SPBPC shall provide signage that alerts bicyclists to walk their bicycles through the construction area. SPBPC shall also provide notices to local residents (properties within 1 mile of the Martinez Regional Shoreline Park). The notices and signage shall include the following details:

- Expected dates of Bay Trail and/or Martinez Regional Shoreline Park disruption.
- Description and map of temporary relocation of park facilities.
- Name and phone numbers of persons to contact at SPBPC, EBRPD, ABAG Bay Trail, and the City of Martinez.

The notices shall be sent to residents and signage posted at least 14 days in advance of any planned construction activities associated with the 5,500-foot replacement pipeline segment. The CPUC mitigation monitor shall verify the posting of signage and notification prior to construction.

Mitigation Measure 2.M-1d: SPBPC and/or its contractor(s) shall ensure that emergency fencing is erected and flagpersons are present when construction work occurs within roadways or when heavy construction equipment is in operation. Compliance with this measure shall be monitored by the CPUC mitigation monitor.

Mitigation Measure 2.M-1e: For all pipeline maintenance activities that could disrupt use or enjoyment of the San Francisco Bay Trail, SPBPC shall coordinate such maintenance efforts with the Association of Bay Area Governments (ABAG), the EBRPD, the City of Martinez, and the City of Pinole. SPBPC shall ensure that access to the Bay Trail remains open to the maximum extent possible, and that if necessary, a clearly marked, comparable alternative route is provided on a temporary basis. SPBPC shall inform the CPUC staff of

# such coordination prior to starting such maintenance actions which could disrupt the San Francisco Bay Trail.

**Significance After Mitigation:** Less than significant.

Other than police, fire, schools, and parks, described above, no other public facilities would be potentially affected by the proposed project.

## REFERENCES – Public Services

- Association of Bay Area Governments (ABAG), Bay Trail, <a href="http://baytrail.abag.ca.gov/">http://baytrail.abag.ca.gov/</a>, accessed September 23, 2004.
- Bay Area Private Schools, *On-Line Guide to Bay Area Private Schools*, <a href="http://www.baprivateschools.com">http://www.baprivateschools.com</a>, accessed September 23, 2004.
- California Highway Patrol, www.chp.ca.gov, accessed September 23, 2004.
- City of Hercules, <a href="www.ci.hercules.ca.us/New/Police">www.ci.hercules.ca.us/New/Police</a>, accessed September 23, 2004.
- City of Hercules, New Pacific Properties Specific Plan Draft Environmental Impact Report, December, 1999.
- City of Hercules, New Pacific Properties Specific Plan Environmental Impact Report Comments and Responses, March 6, 2000.
- City of Martinez Police Department (MPD), <a href="http://www.cityofmartinez.org/depts/police/default.asp">http://www.cityofmartinez.org/depts/police/default.asp</a>, accessed September 23, 2004.
- City of Pinole Fire Department (PFD), <a href="http://www.ci.pinole.ca.us/fire/">http://www.ci.pinole.ca.us/fire/</a>, accessed September 23, 2004.
- City of Pinole Police Department (Pinole PD), <a href="http://www.ci.pinole.ca.us/police/">http://www.ci.pinole.ca.us/police/</a>, accessed September 23, 2004.
- City of Pittsburg Police Department (Pittsburg PD),
  <a href="http://www.ci.pittsburg.ca.us/Pittsburg/Government/Departments/Police/">http://www.ci.pittsburg.ca.us/Pittsburg/Government/Departments/Police/</a>, accessed September 23, 2004.
- City of Richmond Fire Department (RFD), <a href="http://www.ci.richmond,ca.us">http://www.ci.richmond,ca.us</a>/fire, accessed September 23, 2004.
- City of Richmond Police Department (RPD), <a href="http://www.rpdonline.net/main/home.htm">http://www.rpdonline.net/main/home.htm</a>, accessed September 23, 2004.

- Contra Costa County Sheriff (CCC Sheriff), <a href="http://www.cocosheriff.org">http://www.cocosheriff.org</a>, accessed September 23, 2004.
- East Bay Regional Park District Police Department (EBRPDPD), <a href="http://www.ebparks.org/Police/about.htm">http://www.ebparks.org/Police/about.htm</a>, accessed September 23, 2004.
- Ed-Data, <a href="http://www.ed-data.k12.ca.us">http://www.ed-data.k12.ca.us</a>, accessed September 23, 2004.
- Olsen, Brad, Environmental Programs Manager, East Bay Regional Park District, personal communication, October 12, 2004.
- Pacific Gas and Electric Company, Supplement to Proponents Environmental Assessment to Establish Market Value for and Sell its Richmond-to-Pittsburg Fuel Oil Pipeline and Hercules Pump Station Pursuant to Public Utilities code Section 367 (B) and 851. Application Number 00-05-035, May 2004.
- Rodeo-Hercules Fire Protection District (RHFPD), <a href="http://www.rhfd.org/">http://www.rhfd.org/</a>, accessed September 23, 2004.

Issue	es (and	d Supporting Information Sources):	Potentially Significant Impact	Potentially Significant Unless Mitigation Incorporated	Less Than Significant Impact	No Impact
N.	RI	ECREATION				
	a)	Would the project increase the use of existing neighborhood and regional parks or other recreational facilities such that substantial physical deterioration of the facility would occur or be accelerated?				
	b)	Does the project include recreational facilities or require the construction or expansion of recreational facilities which might have an adverse physical effect on the environment?				

## **SETTING**

Please see Section 2.M., *Public Services*, for a description of parks and recreational areas adjacent to the Pipeline or through which the Pipeline passes. The City of Richmond oversees over 45 parks, 10 community centers, and a marina; the City of Pinole manages three city parks; the City of Hercules manages six city parks, two community centers, and an amphitheater; the City of Martinez manages over fourteen parks, several community centers, and a marina; and the City of Pittsburg manages over ten city parks. In addition, the communities of Rodeo and Crockett, as well as other unincorporated areas of Contra Costa County include parks and recreational areas managed by the County.

See **Tables 2.M-2** and **2.M-3** in Section 2.M, *Public Services* for a list of public parks and recreational facilities that are adjacent to or within the general vicinity of the Pipeline.

# East Bay Regional Park District

Alameda and Contra Costa counties encompass 1,745 square miles on the eastern side of San Francisco Bay. The East Bay Regional Park District (EBRPD) manages over 95,000 acres of parkland, including 65 regional parks, recreation areas, wilderness, shorelines, preserves, and land bank areas; 29 regional inter-park trails; 1,150 miles of trails within parklands; 11 freshwater swimming areas, boating and/or stocked fishing lakes and lagoons, and a disabled-accessible swimming pool; 40 fishing docks; 3 bay fishing piers; 235 family campsites; 42 youth camping areas; 2 golf courses; 2,082 family picnic tables; 1,707 reservable group picnic tables; 9 interpretive and education centers; 18 children's play areas; and wedding, meeting, and banquet facilities. Ninety percent of EBRPD lands are protected and operated as natural parklands.

# Contra Costa County Public Works Department

The Contra Costa County Public Works Department (CCCPW) is responsible for the administration and maintenance of 18 county parks including the MonTaraBay Community Center and Ballfield Complex and Lefty Gomez Recreation Building and Ballfield Complex, which are located adjacent to the Pipeline route (CCCPW, 2004).

N. RECREATION

# San Francisco Bay Trail

The Bay Trail is a planned recreational corridor that, when complete, will encircle San Francisco and San Pablo Bays with a continuous 400-mile network of bicycling and hiking trails. It is planned to connect the shoreline of all nine Bay Area counties, link 47 cities, and cross the major toll bridges in the region. To date, approximately 240 miles of the alignment—over half the Bay Trail's ultimate length—have been completed (ABAG, 2004). **Figure 2.M-1** shows the location of existing and under construction segments of the Bay Trail in relationship to the proposed location of the 5,500-foot replacement pipeline segment in the city of Martinez. There is a portion of the Bay Trail that is currently under construction through the Martinez Regional Shoreline Park; this portion of the Bay Trail will be 12 feet wide with 2 foot shoulders on either side when completed (Olsen, 2004).

#### RECREATION IMPACTS DISCUSSION

a, b) This section addresses recreation impacts that would be associated with an increased use of existing recreational facilities and/or inclusion of recreational facilities as part of the proposed project. The proposed project would not increase the use of existing recreational facilities nor would it include recreational facilities or require the construction or expansion of recreational facilities. Section 2.M, *Public Services* identifies potentially significant impacts to parks and recreational facilities that could result from construction of the 5,500-foot replacement pipeline segment and from periodic maintenance of the Pipeline as well as mitigation measures to reduce the impacts to a less than significant level.

# **REFERENCES** – Recreation

Contra Costa County Public Works Department (CCCPW), <a href="http://www.co.contracosta.ca.us/depart/pw/">http://www.co.contracosta.ca.us/depart/pw/</a>, accessed September 23, 2004.

Olsen, Brad, Environmental Programs Manager, East Bay Regional Park District, personal communication, October 12, 2004.

Issue	s (and	d Supporting Information Sources):	Potentially Significant Impact	Potentially Significant Unless Mitigation Incorporated	Less Than Significant Impact	No Impact
О.		RANSPORTATION / TRAFFIC— ould the project:				
	a)	Cause an increase in traffic which is substantial in relation to the existing traffic load and capacity of the street system (i.e., result in a substantial increase in either the number of vehicle trips, the volume-to-capacity ratio on roads, or congestion at intersections)?				
	b)	Exceed, either individually or cumulatively, a level of service standard established by the county congestion management agency for designated roads or highways?				
	c)	Result in a change in air traffic patterns, including either an increase in traffic levels or a change in location that results in substantial safety risks?				
	d)	Substantially increase hazards due to a design feature (e.g., sharp curves or dangerous intersections) or incompatible uses (e.g., farm equipment)?				
	e)	Result in inadequate emergency access?		$\boxtimes$		
	f)	Result in inadequate parking capacity?				
	g)	Conflict with adopted policies, plans, or programs supporting alternative transportation (e.g., bus turnouts, bicycle racks)?				

# **SETTING**

The Pipeline generally traverses the Union Pacific Railroad (UPRR) right-of-way between Chevron's Richmond Refinery and the Mirant Pittsburg Power Plant. Along the way, the Pipeline crosses two major interstate highways, numerous arterials, local roads, rail right-of-way, and bikeways. The conditions of these travel paths are greatly influenced by the employment centers in Contra Costa County, Alameda County, and San Francisco with the major highways and arterials tending to be congested during morning and late afternoon commute periods.

## INTERSTATE HIGHWAYS

# **Interstate 80/Carquinez Bridge**

Interstate 80 (I-80) is a major six-lane, north-south freeway that traverses the cities of Richmond, Pinole, Hercules, Martinez, and western Contra Costa County. The Pipeline crosses the I-80 right-of-way at the south end of the Carquinez Bridge. I-80 provides a direct route to Sacramento to the north, and San Francisco and Oakland to the south. According to the State Department of

Transportation (Caltrans), the average daily traffic volume on I-80 at the Carquinez Bridge is approximately 128,000 vehicles per day (vpd), with peak-hour traffic averaging 8,500 vehicles.

#### Interstate 680

Interstate 680 (I-680) is a major six-lane, north-south freeway that traverses the City of Martinez and central Contra Costa County. I-680 provides a direct route to Concord, Walnut Creek, and San Jose to the south, and Benicia and Fairfield to the north. The Pipeline crosses the I-680 right-of-way near the Waterfront Road on-ramp/off-ramp in Martinez. According to Caltrans, average daily traffic at this interchange is about 117,000 vpd, with peak-hour traffic averaging 9,100 vehicles.

## State Route 4

State Route (SR) 4 is a four-lane freeway extending east from I-80 in Hercules through Contra Costa County. SR 4 runs along the southern perimeter of the Hercules Pump Station property. According to Caltrans, average daily traffic east of I-80 is about 34,500 vpd, increasing to approximately 89,000 vpd west of I-680, with peak-hour traffic averaging 3,300 to 8,500 vehicles, respectively.

## **ROADS**

The existing Pipeline crosses or runs within approximately 26 road rights-of-way (not including the highways mentioned above). Although several of these roads are arterials or collector roads, some are low-speed, low-capacity roadways that only provide circulation within neighborhoods and access to adjacent land. The affected roads are discussed by geographic location below.

#### Richmond to I-80

Between Chevron's Richmond Refinery and I-80, the Pipeline traverses the cities of Richmond, Hercules, Pinole, and unincorporated areas of Contra Costa County. The Pipeline enters into 17 road rights-of-way, including five major arterial and collector roads:

- Richmond Parkway a north-south arterial that provides access between I-580 and I-80 in Richmond
- San Pablo Avenue/Parker Avenue a north-south arterial that provides access through the cities of Richmond, San Pablo, Pinole, and Hercules
- Market Street an east-west collector road that provides access from western Richmond to San Pablo Avenue
- Parr Boulevard an east-west collector road that provides access from the Richmond Parkway to Giant Road in San Pablo
- Tennent Avenue a north-south arterial that provides access between western Hercules and Pinole to I-80

#### I-80 to I-680

Between I-80 and I-680 the Pipeline traverses unincorporated areas of Contra Costa County and the City of Martinez. The Pipeline enters into four road rights-of-way, including one major arterial road, Marina Vista, in Martinez. Marina Vista is a two-way, east-west arterial road that provides access between I-680 and downtown Martinez.

# I-680 to the Mirant Pittsburg Power Plant

Between I-680 and the Mirant Pittsburg Power Plant, the Pipeline traverses unincorporated areas of Contra Costa County, the cities of Martinez and Pittsburg, and the U.S. Naval Weapons Station (Port Chicago). The Pipeline enters into five road rights-of-way, including three major arterial roads:

- Waterfront Road an east-west arterial road that provides access between I-680 and the U.S. Naval Weapons Station (Port Chicago)
- Port Chicago Highway a north-south and east-west road that provides access between SR 4 and the U.S. Naval Weapons Station
- Willow Pass Road/West 10<sup>th</sup> Street an east-west arterial that provides access between Port Chicago Highway and western Pittsburg

# **Proposed 5,500-Foot Replacement Pipeline Segment**

The proposed 5,500-foot replacement pipeline segment would cross or be located in parts of Berrellessa Street, Embarcadero, Ferry Street, North Court Street and Joe DiMaggio Drive in the City of Martinez. In the project vicinity, Berrellessa Street is a two-lane roadway providing access across the UPRR tracks and terminating at the Martinez Regional Shoreline Park. Embarcadero is a two-lane local roadway extending approximately one-quarter mile west from Berrellessa Street, parallel to and north of the UPRR tracks. Ferry Street is a two-lane roadway that provides access across the UPRR railroad tracks, terminating just east of Alhambra Creek. The maximum posted speed limit on Ferry Street north of the UPRR tracks ranges between 10 and 15 miles per hour (mph). North Court Street extends east and north of Ferry Street, providing access through the Martinez Regional Shoreline and terminates at the Martinez Marina. The maximum posted speed limit on North Court Street is 25 mph. Joe DiMaggio Drive is a two-lane roadway extending east from North Court Street through Martinez Waterfront Park, terminating at Joe DiMaggio Fields. The maximum posted speed limit on Joe DiMaggio Drive is 15 mph.

Access to the 5,500-foot replacement pipeline segment project vicinity from SR 4 is made via Alhambra Avenue, Berrellessa Street, Escobar Street and Marina Vista, or from I-680, via Marina Vista and Escobar Street. These streets are all designated routes in the City of Martinez. South of Marina Vista, Alhambra Avenue (northbound) and Berrellessa Street (southbound) operate as a one-way couplet. West of its connection with Escobar Street, Marina Vista (westbound) and

Escobar Street (eastbound) operate as a one-way couplet. East of Escobar Street, Marina Vista is a four-lane divided arterial.

Table 2.O-1, below, present's available daily traffic volumes on roadways in the vicinity of the 5,500-foot replacement pipeline segment.

TABLE 2.O-1
DAILY TRAFFIC VOLUMES ON ROADWAYS IN THE
VICINITY OF THE 5,500-FOOT REPLACEMENT PIPELINE SEGMENT

Roadway	Location	Daily Traffic Volume
Ferry Street	north of UPRR tracks	2,510 (two-way)
North Court Street	north of Ferry Street	1,650 (two-way)
Marina Vista	west of Escobar Street	3,860 (one-way westbound)
	west of I-680	10,200 (two-way)
Escobar Street	east of Ferry Street	4,600 (two-way)
Berrellessa Street	south of Escobar Street	3,100 (one-way southbound)
Alhambra Avenue	south of Escobar Street	3,100 (one-way northbound)

SOURCE: Martinez Public Works Department, 24-hour counts, 1988-1996.

#### RAIL

Two railroad lines carry freight within the Pipeline vicinity. The majority of the Pipeline parallels the UPRR line which is a high-speed double track line between Richmond and Martinez, carrying the most freight traffic of all the railroad corridors in Contra Costa County. The Burlington Northern and Santa Fe (BNSF) railroad corridor roughly parallels the UPRR line between Richmond and Hercules. The BNSF then turns inland toward Martinez where it again closely parallels the UPRR to Pittsburg. In addition, daily Amtrak passenger service uses the UPRR rail system.

#### **BIKEWAYS**

The Pipeline crosses approximately 10 bikeways in Contra Costa County. County bikeways include both on-road and off-road paths that are maintained by the county, the various cities, and the East Bay Regional Park District. All of these bikeways are primarily utilized by recreational users and are not widely used for commute purposes.

In the vicinity of the 5,500-foot replacement pipeline segment, Alhambra Avenue, Escobar Street and Marina Vista contain Class II bike lanes (striped lanes separate from motor vehicles). Ferry Street contains Class II bike lanes north of the UPRR tracks and Class III bike routes (no striped lane, bicyclists share the road with motor vehicles) south of the UPRR tracks.

O. TRANSPORTATION / TRAFFIC

In addition, the Bay Trail is available for bicycle use in the Martinez Regional Shoreline Park. **Figure 2.M-1** shows the location of existing and under construction segments of the Bay Trail in relationship to the proposed location of the 5,500-foot replacement pipeline segment in the city of Martinez. There is a portion of the Bay Trail that is currently under construction through the Martinez Regional Shoreline Park; this portion of the Bay Trail will be 12 feet wide when completed (Olsen, 2004).

#### **PUBLIC TRANSPORTATION**

## **Alameda Contra Costa Transit District (AC Transit)**

The Pipeline route crosses numerous Alameda Contra Costa Transit District's bus routes. AC Transit is the primary public bus system serving 13 cities and adjacent unincorporated communities along the eastern shores of San Francisco and San Pablo bays. The Pipeline crosses AC Transit bus routes on public streets in Richmond and El Sobrante.

## **Amtrak**

Amtrak operates trains that provide daily intercity rail passenger service to parts of Contra Costa County. Amtrak trains run along the UPRR lines between Oakland and Martinez into the Sacramento Valley. A combination of UPRR and BNSF tracks run from Martinez to the Central Valley and points south. Passenger stations are located at 401 Ferry Street in Martinez and 16th Street at MacDonald Avenue in Richmond.

# **Bay Area Rapid Transit District (BART)**

BART is the primary public mass transit system in Contra Costa County. BART is a 95-mile, rapid transit system serving Alameda, Contra Costa, San Francisco, and northern San Mateo counties. The Pipeline does not cross, and does not run adjacent to, any BART tracks or stations.

# **Central Contra Costa Transit Authority (County Connection)**

The County Connection provides public bus services within central Contra Costa County. The County Connection serves the cities of Clayton, Concord, Danville, Lafayette, Martinez, Moraga, Orinda, Pleasant Hill, San Ramon, Walnut Creek, and unincorporated areas of the central county. Within the area of the Pipeline, the County Connection serves only the City of Martinez. No bus routes cross the Pipeline.

In the vicinity of the replacement pipeline project, County Connection routes that extend through downtown include Routes 108, 116, and 118; Route 308 also operates in downtown, but only on Sundays.

# Western Contra Costa Transit Authority (WestCAT)

WestCAT has bus routes through Pinole, Hercules, and El Sobrante and operates demandresponse Dial-a-Ride service in Pinole, Hercules, Rodeo, and Crockett. WestCAT supports the Martinez Link express bus service, which connects western Contra Costa County with Martinez. The Pipeline crosses one WestCAT bus route on San Pablo Avenue in Rodeo.

#### PLANS AND POLICIES

The general plans of the cities of Richmond, Pinole, Martinez, and Pittsburg contain no transportation plans or policies relevant to the proposed project.

## **Contra Costa County**

The Contra Costa County General Plan contains the following relevant goals and policies:

- <u>Goal 5-V</u>: To protect the existing railroad right-of-way in the county for continued railroad use, utility corridors, roads, transit facilities, trails and other public purposes.
- Policy 5-73: Encroachments into railroad right-of-way by urban uses that would impact current rail operations or preclude future use of the corridors for trails or other public purposes shall be limited.

# **City of Hercules**

The City of Hercules General Plan discusses the possibility of building a new rail station. However, no specific plans for the station are proposed in the document. The following relevant policy is contained in the General Plan:

• <u>Policy g</u>: Major transmission and fuel lines should be reviewed to ensure compatibility with affected General Plan elements.

## TRANSPORTATION/TRAFFIC IMPACT DISCUSSION

## **CONSTRUCTION**

a) Construction Vehicle Trip Generation. A 5,500-foot replacement pipeline segment of the Pipeline would be constructed in Martinez by SPBPC. It is assumed that the replacement pipeline section would be constructed using standard trenching and boring methods. Traffic related to pipeline replacement installation would consist of the daily arrival and departure of construction workers to the work site; trucks hauling equipment and materials to the work site; and the hauling of excavated spoils from, and import of new fill to, the work site. Based on estimates of manpower per task, it is estimated there would be up to 15 personnel at any one time along the alignment site during construction. Assuming that each worker would travel in his/her own vehicle to and from the site, and

O. TRANSPORTATION / TRAFFIC

that some midday trips would occur, this would result in up to about 20 worker vehicle round trips per day (40 one-way trips).

It is assumed the trench size for open-cut installation would be approximately three feet wide by seven feet deep. It is expected that open trench construction would occur at approximately 100 linear feet (approximately 160 cubic feet of excavated materials) per workday, depending on location and conditions. Material excavated from the trench would be stockpiled and could be used as backfill, if of proper quality. However, as a worst-case assumption, for purposes of this analysis, it is assumed that all excavated trench spoils would be hauled off-site, and replaced with imported engineered fill. Using an average haul load of 10 cubic yards (CY) per truck, and assuming no backhauling, this would amount to up to 16 truck haul round trips (32 one-way trips) generated per work day. Accounting for the delivery of pipe and other construction components (which would be shipped on demand to the project site throughout the construction period), the total number of off-site construction truck trips would be approximately 20 round trips (40 one-way trips) per work day.

The proposed Pipeline alignment as shown on Figures I-3 through I-6, would parallel Joe DiMaggio Drive east of North Court Street, North Court Street between Joe DiMaggio Drive and Ferry Street, and Ferry Street north of the UPRR tracks, and would parallel or be constructed in Embarcadero, west of Berrellesa Street. It would cross three roadways: Berrellesa Street, Ferry Street and North Court Street. The estimated construction right-of-way width, within which all construction activity would occur, would be 50 feet (a 15- to 20-foot permanent easement plus an additional 30-foot temporary easement).

Impact 2.O-1: Construction of the 5,500-foot replacement pipeline segment within or across streets would reduce the number of, or the available width of, travel lanes on roads, resulting in temporary disruption of traffic flows and increases in traffic congestion. This would be a less than significant impact with implementation of Mitigation Measures 2.O-1a and 2.O-1b:

Mitigation Measure 2.O-1a: Prior to commencing construction activities, SPBPC shall obtain and comply with local and state road encroachment permits, and railroad encroachment permits. SPBPC shall submit all local and state road encroachment permits obtained for the replacement pipeline segment to CPUC. The CPUC mitigation monitor shall monitor compliance with these permits during construction activities.

Mitigation Measure 2.O-1b: Prior to commencing construction activities, the construction contractor shall prepare a traffic control plan in accordance with professional engineering standards. The traffic control plan shall include the following requirements:

- Identify all roadway locations where special construction techniques (e.g., directional drilling or night construction) would be used to minimize impacts to traffic flow.
- Develop circulation and detour plans to minimize impacts to local street circulation. This may include the use of signing and flagging to guide vehicles through and/or around the construction zone.
- Schedule truck trips outside of peak morning and evening commute hours.
- Limit lane closures during peak hours to the extent possible.
- Use haul routes minimizing truck traffic on local roadways to the extent possible.
- Include detours for bicycles and pedestrians in all areas potentially affected by project construction.
- Include provisions for temporary alternative dedicated parking spaces when construction activities would prevent access to existing on- and off-site parking.
- Cover open trenches subject to vehicular or pedestrian traffic with metal plates capable of accommodating traffic at the end of each work day.
- Install traffic control devices as specified in the California Department of Transportation Manual of Traffic Controls for Construction and Maintenance Work Zones.
- Install safety fencing where needed, to protect pedestrians from construction areas.
- At a minimum, maintain the UPRR safety and engineering guidelines when
  installing pipeline within the railroad right-of-way. Train construction
  crews and project personnel on UPRR safety guidelines prior to
  commencing work in the railroad right-of-way.
- Prohibit construction vehicles and equipment from crossing the tracks except at established public crossings or as specified by UPRR.
- Develop and implement access plans for highly sensitive land uses such as police and fire stations, transit stations, hospitals and schools. Develop in advance (at least 2 weeks prior to start of construction) the access plans in consultation with the facility administrator. To minimize disruption of emergency vehicle access, the access plans shall inform the facility administrator of the timing, location, and duration of construction activities and the locations of detours and lane closures.
- Store construction materials only in designated areas.
- Coordinate with local transit agencies for temporary relocation of routes or bus stops in works zones, as necessary.

Restore all roads disturbed during construction to their preconstruction condition.

The traffic control plan shall be submitted to CPUC staff, the EBRPD, and the City of Martinez Public Works Department for review and approval. Copies of the approved plan shall be submitted to CPUC.

Significance After Mitigation: Less than significant.

b) Construction-generated traffic would be temporary and therefore would not result in any long-term degradation in operating conditions or level of service on any project roadways. The primary off-site impacts from the movement of construction trucks would include short-term and intermittent lessening of roadway capacities due to slower movements and larger turning radii of the trucks compared to passenger vehicles. The majority of the proposed replacement pipeline segment is located within relatively close proximity to major arterials, state routes and freeways. The use of these routes would minimize the project's effects on traffic flow in the vicinity of the project sites.

As discussed under Construction Vehicle Trip Generation, above, installation of the replacement pipeline segment could generate up to 20 off-site construction worker vehicle round-trips (40 one-way trips) and 20 off-site truck round trips (40 one-way trips) per day. Traffic would temporarily increase by three percent or less on Ferry Street, Escobar Street, Marina Vista, Alhambra Avenue and Berrellessa Avenue south of Escobar Street. These project-generated trips would not be substantial relative to background traffic conditions, and would fall within the daily fluctuations of traffic for these roadways. The traffic generated by construction activities would be felt the most on Berrellessa Avenue north of the UPRR tracks and the Embarcadero; however, given the very low existing traffic activity on these roadways, the temporary increase in trips would not substantially affect traffic flow and operations. The temporary increase in daily traffic on freeways serving the project area, including SR 4 and I-680, would not be substantial (0.1 percent increase).

Level of service standards for roadways that are part of a county Congestion Management Program (CMP) are intended to regulate long-term traffic increases from operation of new development, and do not apply to temporary construction projects. As such, the proposed project would not exceed level-of-service standards established by the applicable Congestion Management Agency for designated CMP roadways.

Impact 2.O-2: Construction-generated traffic could cause a temporary impact to operating conditions or level of service on local roadways. This would be a less than significant impact with implementation of Mitigation Measure 2.O-2.

The hours of construction for the replacement pipeline segment would be limited to Monday through Friday, 7:00 a.m. to 7:00 p.m. or as otherwise permitted by the City of

Martinez and the EBRPD (see **Mitigation Measure 2.K-1**). Most project-related hauling and deliveries would be dispersed throughout the day, thus lessening the effect on peak-hour traffic. Project truck traffic occurring weekdays during the hours of 7:00 to 9:00 a.m. and 4:00 to 6:00 p.m. would coincide with peak-period traffic, and therefore, would have the greatest potential to impede traffic flow.

As specified under **Mitigation Measure 2.O-1a**, above, SPBPC shall obtain all necessary local and state road encroachment permits, and railroad encroachment permits, prior to construction and would comply with all the applicable conditions of approval. As specified under **Mitigation Measure 2.O-1b**, the construction contractor would prepare a traffic control plan in accordance with professional engineering standards prior to construction. Examples of specific requirements that shall be included in the traffic control plan are identified under **Mitigation Measure 2.O-1b**.

# Mitigation Measure 2.O-2: Implement Mitigation Measures 2.O-1a and 2.O-1b.

Significance After Mitigation: Less than significant.

- c) There would be no impact to air traffic patterns or increase in safety risks as a result of the proposed project.
- d) Heavy equipment operating adjacent to or within a road right-of-way would increase the risk of accidents. Construction-generated trucks on project area roadways would interact with other vehicles. Potential conflicts also could occur between construction traffic and bicyclists and pedestrians, particularly in the urban areas and residential neighborhoods.

Impact 2.O-3: Heavy equipment operating adjacent to or within a road right-of-way could increase the risk of accidents. This would be a less than significant impact with implementation of Mitigation Measure 2.O-3.

As specified under **Mitigation Measure 2.O-1a**, above, SPBPC would obtain all necessary local and state road encroachment permits, and railroad encroachment permits, prior to construction and would comply with all the applicable conditions of approval. As specified under **Mitigation Measure 2.O-1b**, the construction contractor would prepare a traffic control plan in accordance with professional engineering standards prior to construction, including compliance with roadside safety protocols, so as to reduce the risk of accident. Examples of specific requirements that shall be included in the traffic control plan are identified under **Mitigation Measure 2.O-1b**. Thus, implementation of **Mitigation Measures 2.O-1a and 2.O-1b** would ensure temporary increases in the potential for accidents would be mitigated to a less than significant level.

Mitigation Measure 2.O-3: Implement Mitigation Measures 2.O-1a and 2.O-1b.

Significance After Mitigation: Less than significant.

e) As discussed in items a) and b) above, the proposed project would have temporary effects on traffic flow, particularly within road right of ways. Pipeline installation within or across streets and temporary reduction in travel lanes could result in delays for emergency vehicle access in the vicinity of the work sites.

Impact 2.O-4: Pipeline installation within or across streets and temporary reduction in travel lanes could result in delays for emergency vehicle access in the vicinity of the work sites. This would be a less than significant impact with implementation of Mitigation Measure 2.O-4.

As specified under Mitigation Measure 2.O-1a, SPBPC would obtain all necessary local and state road encroachment permits, and railroad encroachment permits, prior to construction and would comply with all the applicable conditions of approval. As specified under Mitigation Measure 2.O-1b, the construction contractor shall prepare a traffic control plan in accordance with professional engineering standards prior to construction. The traffic control plan shall require the construction contractor to establish methods for maintaining traffic flow in the project vicinity and minimizing disruption to emergency vehicle access to land uses along the alignment. Specific requirements that shall be included in the traffic control plan are identified under Mitigation Measure 2.O-1b. Implementation of Mitigation Measures 2.O-1a and 2.O-1b would ensure potential impacts associated with temporary effects on emergency access would be mitigated to a less than significant level.

Mitigation Measure 2.O-4: Implement Mitigation Measures 2.O-1a and 2.O-1b.

Significance After Mitigation: Less than significant.

f) The proposed project would create limited new, temporary parking demand for construction workers and construction vehicles as crews move along the installation alignment. As discussed in item a) and b) above, the project would not generate a substantial number of construction workers at any one location along the alignment; therefore, the amount of parking required would not be significant. Construction along the alignment could also temporarily prevent access to on- and off-street parking adjacent to the alignment, including Waterfront Park and Joe DiMaggio Fields. However, given the proposed rate of new pipeline installation, impacts to access to parking would be relatively brief at any one location along the alignment.

Impact 2.O-5: Construction of the 5,500-foot replacement pipeline segment could temporarily prevent access to on- and off-street parking adjacent to the proposed replacement segment route, including Waterfront Park and Joe DiMaggio Fields. This would be a less than significant impact with implementation of Mitigation Measure 2.O-5.

As specified under **Mitigation Measure 2.O-1a**, above, SPBPC would obtain all necessary local and state road encroachment permits, and railroad encroachment permits, prior to construction, and would comply with all the applicable conditions of approval. As specified under **Mitigation Measure 2.O-1b**, the construction contractor shall prepare a traffic control plan in accordance with professional engineering standards prior to construction. The traffic control plan shall require the construction contractor to establish methods for minimizing construction effects on parking. Examples of specific requirements that shall be included in the traffic control plan are identified under **Mitigation Measure 2.O-1b**. Implementation of **Mitigation Measures 2.O-1a and 2.O-1b** would ensure potential impacts associated with potential temporary displacement of on-street parking would be mitigated to a less than significant level.

Mitigation Measure 2.O-5: Implement Mitigation Measures 2.O-1a and 2.O-1b.

Significance After Mitigation: Less than significant.

g) The proposed project would not have any lasting impact on demand for alternative transportation or on alternative transportation facilities. The County Connection provides bus service within the area of the proposed project, but no bus routes operate on, or cross, the Pipeline alignment. Thus, there would be no impact to bus service as a result of the proposed project.

#### **OPERATION**

a-g) Operation of the proposed project would not change existing transportation facilities nor would it create a substantial increase in new traffic. Occasional maintenance activity along the Pipeline alignment would be required, which would generate a temporary source of traffic. However, this would be infrequent and of limited duration, and therefore, would not result in any long-term traffic impacts.

# REFERENCES – Transportation / Traffic

Alameda Contra Costa Transit District, <a href="http://www.actransit.dst.ca.us/">http://www.actransit.dst.ca.us/</a>, accessed October 11, 2004.

San Francisco Bay Area Rapid Transit District, <a href="http://www.bart.gov/">http://www.bart.gov/</a>, accessed October 11, 2004.

California Department of Transportation,

http://www.dot.gov/hq/traffops/saferesr/trafdata/2003all.html, accessed October 11, 2004.

City of Hercules, City of Hercules General Plan, 1998.

City of Martinez, Martinez General Plan, 1995

O. TRANSPORTATION / TRAFFIC

City of Martinez Community Development Department, Martinez Intermodal Station Project Draft Environmental Impact Report, 1994.

City of Pinole, City of Pinole General Plan, 1995.

City of Pittsburg, Pittsburg General Plan, 2004.

City of Richmond Planning Department, Richmond General Plan, 1994.

Contra Costa County, Contra Costa County General Plan, 1996.

County Connection, http://www.cccta.org/, accessed October 11, 2004.

Olsen, Brad, Environmental Programs Manager, East Bay Regional Park District, personal communication, October 12, 2004.

Pacific Gas and Electric Company (PG&E), Richmond-Antioch Fuel Oil Pipeline Applicant's Environmental Impact Report, 1974.

Thomas Brothers, *The Thomas Guide: Alameda and Contra Costa County Street Guide and Directory*, 1999.

U.S. Department of Transportation and the City of Martinez, *Martinez Intermodal Station Project Final Environmental Assessment*, 1996.

Union Pacific Railroad, http://www.uprr.com/, accessed 2000.

Issue	es (and	d Supporting Information Sources):	Potentially Significant Impact	Potentially Significant Unless Mitigation Incorporated	Less Than Significant Impact	No Impact
Р.	UTILITIES AND SERVICE SYSTEMS – Would the project:					
	a)	Exceed wastewater treatment requirements of the applicable Regional Water Quality Control Board?				
	b)	Require or result in the construction of new water or wastewater treatment facilities or expansion of existing facilities, the construction of which could cause significant environmental effects?				
	c)	Require or result in the construction of new storm water drainage facilities or expansion of existing facilities, the construction of which could cause significant environmental effects?				
	d)	Have insufficient water supplies available to serve the project from existing entitlements and resources, or are new or expanded entitlements needed?				
	e)	Result in a determination by the wastewater treatment provider which serves or may serve the project that it has inadequate capacity to serve the project's projected demand in addition to the provider's existing commitments?				
	f)	Be served by a landfill with insufficient permitted capacity to accommodate the project's solid waste disposal needs?				
	g)	Comply with federal, state, and local statutes and regulations related to solid waste?				
	h)	Contact and/or disturb underground utility lines and/or facilities during construction activities?				

# **SETTING**

The Pipeline parallels numerous public utility and service system corridors, including water lines, sewer lines, electric lines, natural gas lines, and telecommunications lines. Several service providers operate these utilities and service systems and provide these resources to residents and businesses in the vicinity of the Pipeline.

## **WATER SERVICE**

Water service in Contra Costa County is provided by the East Bay Municipal Utility District (EBMUD) and the Contra Costa Water District (CCWD). EBMUD provides water to the Hercules Pump Station

# **East Bay Municipal Utility District**

EBMUD currently obtains its water from the Mokelumne River watershed. The water passes through Pardee Reservoir, into the Mokelumne aqueduct delivery system and then into the Briones, Chabot, Lafayette, San Pablo, and Upper San Leandro storage/terminal reservoirs. EBMUD also has a contract with the U.S. Bureau of Reclamation to obtain water from the Sacramento River, but facilities have yet to be built because of litigation opposing further diversions from the Sacramento River Delta. EBMUD has water rights and facilities to divert up to a maximum of 325 million gallons per day (mgd) from the Mokelumne River, subject to the availability of Mokelumne River runoff and the prior water rights of other users. EBMUD's position in the hierarchy of Mokelumne River water users is determined by a variety of agreements between Mokelumne River water right holders, the appropriative water rites permits and licenses that have been issued by the state, pre-1914 rights, and riparian rights. Conditions that restrict EBMUD's ability to use its 325 mgd entitlement include:

- upstream water use by prior right holders;
- downstream water use by riparian and senior appropriators and other downstream obligations, including protection of public trust resources;
- drought, or less than normal rainfall for more than a year; and/or
- emergency outage (EBMUD, 2000).

During periods of drought, runoff from the Mokelumne River is insufficient to supply the 325 mgd entitlement. EBMUD's system storage generally allows it to continue serving its customers during dry-year events. EBMUD imposes rationing based on the projected storage at the end of September. By imposing rationing in the early years of potentially long drought periods, EBMUD attempts to minimize rationing in subsequent years if a drought persists while continuing to meet its current and subsequent-year fishery flow release requirements and obligations to downstream agencies. EBMUD's Water Service Regulations, which all customers must comply with, provide for special restrictions on water use during a water shortage emergency.

#### Contra Costa Water District

CCWD serves approximately 430,000 people throughout north, central, and east Contra Costa County. Its customers also include 10 major industries, 36 smaller industries, and approximately 50 agricultural users. CCWD operates raw water distribution facilities, water treatment plants, and treated water distribution facilities. CCWD's treated water service area encompasses all or part of the cities and communities of Concord, Clayton, Clyde, Pleasant Hill, Walnut Creek, Martinez, and Port Costa. Treated water for this service area is provided from the District's Bollman Water Treatment Plant in Concord. Also, some treated water (under a contract) is delivered to the Southern California Water Company from the Bollman Water Treatment Plant. The Bollman facility has a capacity of 75 million gallons per day (mgd) and uses chlorination for pre-oxidation and intermediate ozonation.

P. UTILITIES AND SERVICE SYSTEMS

CCWD is almost entirely dependent on the Delta for its water supply. CCWD's primary source of water is the U.S. Bureau of Reclamation's (USBR) Central Valley Project (CVP). CVP water consists of unregulated flows and regulated flows from storage releases from Shasta, Folsom, and Clair Engle reservoirs into the Sacramento River. Other sources include the San Joaquin River and Mallard Slough (CCWD, 2000).

#### SANITARY SEWER SERVICE

There are eight service districts that manage sanitary sewer service along the Pipeline corridor. Currently, sewage from the Pump Station's control room restroom drains into a 1,200-gallon septic tank. A pump truck service drains the septic tank as needed.

# **Central Contra Costa Sanitary District**

The Central Contra Costa Sanitary District (CCCSD) is an independent local utility that provides wastewater collection and treatment services for about 440,000 residents and businesses in all the cities and unincorporated areas of central Contra Costa County from Martinez to San Ramon. Approximately 45 mgd of treated wastewater is piped from the treatment plant in Concord, north into Suisun Bay daily (CCCSD, 2004).

# **Crockett-Valona Sanitary District**

The Crockett-Valona Sanitary District (CVSD) provides wastewater collection and transport services for approximately 3,200 customers in the unincorporated area of Crockett. The sewage is treated at the Joint Treatment Plant, which is partly owned by the CVSD and managed and operated by the C&H Sugar Company. The plant discharges treated effluent into the Carquinez Strait.

#### **Delta Diablo Sanitation District**

The Delta Diablo Sanitation District (DDSD) was formed in 1976 to protect the health of the public and environment by collecting and effectively treating wastewater in the region. DDSD serves an estimated 184,000 residents and businesses in Antioch, Bay Point, and Pittsburg. In 2002, average dry weather flow into the treatment plant was 13.9 mgd. Treated effluent is discharged into New York Slough, a section of the San Joaquin River (DDSD, 2004).

# **East Bay Municipal Utility District**

EBMUD wastewater system treats domestic, commercial, and industrial wastewater for approximately 600,000 people in an 83-square-mile area of Alameda and Contra Costa counties along the bay's east shore, extending from Richmond on the north, southward to San Leandro. Each of these communities operates sewer collection systems that discharge into one of five EBMUD intercepting sewers. The 29 miles of interceptors collect wastewater from approximately 1,400 miles of sewers. EBMUD provides secondary treatment for a maximum flow of 168 mgd. Primary treatment can be provided for up to 320 mgd. Storage basins provide

plant capacity for a short-term hydraulic peak of 415 mgd. The average annual flow is currently 80 mgd (EBMUD, 2004).

# Mt. View Sanitary District

The Mt. View Sanitary District (MVSD) provides wastewater collection and treatment services to approximately 20,000 residents in the unincorporated areas east of the city of Martinez. The MVSD treats an average daily wastewater flow of 1.7 mgd.

# **West County Wastewater District**

The West County Wastewater District (WCWD) operates a sewage treatment plant for the City of San Pablo, parts of Richmond, El Sobrante, Pinole, and other unincorporated areas of western Contra Costa County. The WCCSD treatment plant has the capacity to treat approximately 12.5 mgd; flow is currently at 7.8 mgd (WCWD, 2004).

# City of Richmond Public Services Department

The City of Richmond Public Services Department serves the central portion of the city of Richmond. The Department's treatment plant is located in the City of Richmond at 601 Canal Boulevard. The City's wastewater collection system consists of underground pipelines and pump stations which bring wastewater from Richmond residents and businesses to the Water Pollution Control Plant which is operated by US Filter. The treatment plant's dry weather capacity is approximately 12.5 mgd; flow is currently at approximately 6 to 7 mgd. Wet weather flows are currently about 8 to 9 mgd but can be as high as 48 mgd during the rainy season.

# City of Pinole Utilities and Services Department

The City of Pinole operates the municipally-owned Pinole-Hercules Treatment Plant, which treats effluent from both the Pinole and Hercules municipal collection systems. The Plant serves a combined population of approximately 34,000, with an average flow of 2 million gallons of wastewater per day (City of Pinole Utilities and Services Department, 2004).

#### ELECTRIC AND NATURAL GAS SERVICE

PG&E provides electric service to residents and businesses in the cities of Hercules, Martinez, Pinole, Pittsburg, Richmond, and the unincorporated areas of Contra Costa County, including to facilities associated with the Pipeline.

#### CABLE SERVICE

Comcast provides cable service to residents and businesses in the cities of Hercules, Martinez, Pinole, Pittsburg, Richmond, and the unincorporated areas of Contra Costa County.

#### TELEPHONE SERVICE

SBC provides telephone service and access to local and long distance carriers to the all of the jurisdictions crossed by the Pipeline.

## GARBAGE AND RECYCLING SERVICE

The following companies provide garbage and/or recycling services to areas through which the Pipeline traverses:

- Browning Ferris Industries serves Rodeo, Pleasant Hill, Martinez, and west Pittsburg.
- The Crockett Garbage Company serves Crockett and Port Costa.
- Richmond Sanitary Service provides garbage and recycling services to the cities of Richmond, Hercules (including the Hercules Pump Station), and Pinole.
- Pittsburg Disposal provides garbage and recycling services to the City of Pittsburg.
- Pleasant Hill Bay Shore Disposal provides garbage and recycling services to the City of Martinez.
- Numerous providers serve the remaining unincorporated areas of Contra Costa County.

# UTILITIES AND SERVICE SYSTEMS IMPACTS DISCUSSION

a, e) As described in d), below, the primary use of water during operation of the Pipeline would be for the purpose of hydrostatic testing. Once the hydrostatic testing is completed, the water would be drained from the Pipeline and disposed of in accordance with all applicable regulatory laws. The water would either be treated by a refinery connected to the Pipeline and discharged in accordance with that refinery's discharge permits or it would be drained into vacuum trucks or other suitable containers and then transported to a treatment facility and discharged in accordance with that treatment facility's permits (PG&E, 2004a). Because the water used during hydrostatic testing would be re-used for each segment of the Pipeline, the amount of water that would require treatment and disposal required by operation of the Pipeline would be minimal.

Construction activities associated with the 5,500-foot replacement pipeline segment would also require the use of minimal amounts of water, which would require wastewater treatment services. Any water used during the construction period of the replacement pipeline segment in Martinez would be minimal and would not result in a determination by a wastewater treatment provider that it has inadequate capacity to serve the project's projected demand in addition to the provider's existing commitments. In addition, the project would not exceed wastewater treatment requirements of the San Francisco Bay Regional Water Quality Control Board.

- b) As described more fully in d), below, water use and wastewater that would be generated by operation of the Pipeline and during construction of the 5,500-foot replacement pipeline segment would be minimal and therefore, the proposed project would not require or result in the construction of a new or expanded water or wastewater treatment plant facilities.
- c) During construction of the 5,500-foot underground replacement pipeline segment and operation of the Pipeline, no permeable ground would be permanently covered. Since the proposed project would not increase the amount of impervious surfaces, it would not increase runoff nor create additional runoff water. Therefore, the proposed project would not require or result in the construction of a new or expanded storm water drainage facility.
- d) The primary use of water during operation of the Pipeline would be for the purpose of hydrostatic testing. During hydrostatic testing, a segment of Pipeline would be filled with water and then pressurized to 125 percent of its maximum allowable operating pressure. The quantity of water that would be required for hydrostatic testing would equal the volume of the segment of the Pipeline that is being tested (between existing block valves). After a segment is tested, the test water from that segment would then be displaced into the next pipeline segment until the entire length of the Pipeline is tested. Hydrostatic testing of the Pipeline is conservatively estimated to require at the most approximately 551,500 gallons of water. Hydrostatic testing would be performed as necessary to comply with applicable laws and is not anticipated to occur on a regular basis. Water used for hydrostatic testing would normally be purchased from a local water utility, but it can also be purchased from refineries that are connected to the Pipeline (PG&E, 2004a). Because the water used during hydrostatic testing would be re-used for each segment of the Pipeline and because hydrostatic testing would most likely be performed no more than one time per year, the amount of water required by operation of the Pipeline would be minimal.

Construction activities associated with the 5,500-foot replacement pipeline segment would also require the use of minimal amounts of water. Any water used during the construction period of the replacement pipeline segment in Martinez would be available from existing municipal water sources and would not require local water providers to obtain additional water entitlements.

f, g) Construction activities associated with the 5,500-foot replacement pipeline segment would result in the generation of construction waste material. Existing landfills would have adequate capacity for the disposal of this construction waste. As a result, solid wasterelated impacts would be less than significant.

\_

Assuming a 10-mile segment (maximum distance between block valves) of a 16-inch diameter pipeline segment, the approximate quantity of water is estimated to be [pipeline radius (8 inches = .667 feet)] <sup>2</sup> x [π (~3.14159)] x [distance (10 miles = 52,800 feet)] = 73,707 cubic feet. Because there are approximately 7.48 gallons per cubic foot of liquid, 73,707 cubic feet = 551,367 gallons. Therefore, 551,367 gallons would be the most water that would be needed for hydrostatic testing since this represents the largest segment of the Pipeline from which water would be moved to the next segment.

- h) Construction activities associated with the 5,500-foot replacement pipeline segment could inadvertently contact underground utility lines and/or facilities during underground construction, possibly leading to short-term utility service interruptions.
  - Impact 2.P-1: Construction activities associated with the 5,500-foot replacement pipeline segment could inadvertently contact underground utility lines and/or facilities during underground construction, possibly leading to short-term utility service interruptions. In addition, construction workers could be exposed to live, overhead electric lines. This would be a less than significant impact with implementation of Mitigation Measures 2.P-1a and 2.P-1b.

Mitigation Measure 2.P-1a: SPBPC shall ensure that Underground Service Alert is notified at least 14 days prior to initiation of construction of the 5,500-foot replacement pipeline segment. Underground Service Alert verifies the location of all existing underground utilities and alerts the other utilities to mark their facilities in the area of anticipated construction activities. Compliance with this measure shall be verified by the CPUC mitigation monitor.

Mitigation Measure 2.P-1b: Where the replacement pipeline segment crosses or is adjacent to live, overhead electric lines, SPBPC shall install signs warning construction workers of the presence of the line(s). Compliance with this measure shall be verified by the CPUC mitigation monitor.

**Significance After Mitigation:** Less than significant.

# REFERENCES – Utilities and Service Systems

- Central Contra Costa Sanitary District (CCCSD), <a href="http://www.centralsan.org/aboutcentralsan/whoweare.html">http://www.centralsan.org/aboutcentralsan/whoweare.html</a>, accessed October 8, 2004.
- City of Pinole Utilities and Services Department, <a href="http://www.ci.pinole.ca.us/publicworks/treat\_plant.html">http://www.ci.pinole.ca.us/publicworks/treat\_plant.html</a>, accessed October 8, 2004.
- Contra Costa Water District (CCWD), Contra Costa Water District Urban Water Management Plan, December 2000.
- Delta Diablo Sanitation District (DDSD), <a href="http://www.ddsd.org/info.html#history">http://www.ddsd.org/info.html#history</a>, accessed October 8, 2004.
- East Bay Municipal Utility District (EBMUD), Urban Water Management Plan, 2000.
- East Bay Municipal Utility District (EBMUD), <a href="http://www.ebmud.com/wastewater/treatment/default.htm">http://www.ebmud.com/wastewater/treatment/default.htm</a>, accessed October 8, 2004.
- Pacific Gas and Electric Company, Supplement to Proponents Environmental Assessment to Establish Market Value for and Sell its Richmond-to-Pittsburg Fuel Oil Pipeline and Hercules Pump Station Pursuant to Public Utilities code Section 367 (B) and 851. Application Number 00-05-035, May 2004.

## 2. ENVIRONMENTAL CHECKLIST & EXPANDED EXPLANATION

P. UTILITIES AND SERVICE SYSTEMS

Pacific Gas and Electric Company (PG&E), Response to Completeness Review No. 2, dated July 21, 2004 and the Supplement to Completeness Review No. 2 dated July 26, 2004, A.00-05-035 and A.00-12-008, August 4, 2004a.

West County Wastewater District, <a href="http://www.wcwd.org/">http://www.wcwd.org/</a>, accessed October 8, 2004.

<u>Issue</u>	es (and	d Supporting Information Sources):	Potentially Significant Impact	Potentially Significant Unless Mitigation Incorporated	Less Than Significant Impact	No Impact
Q.		ANDATORY FINDINGS OF GNIFICANCE				
	a)	Does the project have the potential to degrade the quality of the environment, substantially reduce the habitat of a fish or wildlife species, cause a fish or wildlife population to drop below self-sustaining levels, threaten to eliminate a plant or animal community, substantially reduce the number or restrict the range of a rare or endangered plant or animal or eliminate important examples of the major periods of California history or prehistory?				
	b)	Does the project have impacts that are individually limited, but cumulative considerable? ("Cumulative considerable" means that the incremental effects of a project are considerable when viewed in connection with the effects of past projects, the effects of other current projects, and the effects of probable future projects)?				
	c)	Does the project have environmental effects which will cause substantial adverse effects on human beings, either directly or indirectly?				

## DISCUSSION OF MANDATORY FINDINGS OF SIGNIFICANCE

The proposed project involves the sale of the Pipeline and Pump Station to SPBPC. SPBPC would operate the Pipeline as a CPUC-regulated utility, and as part of the proposed project, would construct a 5,500-foot replacement pipeline segment in the city of Martinez to be able to fully operate the Pipeline. The Pipeline would be limited to the transport of crude oil, black oils, and refined petroleum products unless SPBPC seeks and gains approval from the CPUC and/or other relevant agencies for other additional uses.

a) As discussed in the Aesthetics, Air Quality, Biological Resources, Cultural Resources, Geology and Soils, Hazards and Hazardous Materials, Hydrology and Water Quality, Land Use and Planning, Noise, Public Services, and Transportation/Traffic sections of this Initial Study, the proposed project would result in potentially significant temporary impacts associated with the construction of the 5,500-foot replacement pipeline segment that would have the potential to degrade the quality of the environment. However, implementation of mitigation measures described in this Draft MND would reduce these individual impacts to less than significant levels.

As discussed in Section 2.B, *Biological Resources*, the project would not have the potential to substantially reduce the habitat of a fish or wildlife species, cause a fish or wildlife population to drop below self-sustaining levels, nor does it threaten to eliminate a plant or animal community, or substantially reduce the number or restrict the range of a

rare or endangered plant or animal. Section 2.E, *Cultural Resources*, concluded that the project could impact historical or archaeological resources; however, **Mitigation Measures 2.E-1a, 2.E-1b, 2.E-1c, 2.E-2, 2.E-3, and 2.E-4**) would reduce such impacts to a less than significant level.

b) CEQA Guidelines Section 15130(a) requires a discussion of the cumulative impacts of a project when the cumulative impact is significant and the project's incremental effect is "cumulatively considerable." "Cumulatively considerable" means that the incremental effects of an individual project are considerable when viewed in connection with the effects of past projects, the effects of other current projects, and the effects of probably future projects. The CEQA Guidelines note that the cumulative impacts discussion does not need to provide as much detail as is provided in the analysis of project impacts and should be guided by the standards of practicality and reasonableness.

In addition, CEQA Guidelines Section 15130(b) states that the following three elements are necessary for an adequate cumulative analysis:

- A list of past, present, and reasonably anticipated future projects producing related or cumulative impacts, including those projects outside the control of the Lead Agency; or a summary of projections contained in an adopted General Plan or related planning document designed to evaluate regional or area-wide conditions. This information is provided in Tables 2.Q-1 and 2.Q-2.
- A summary of expected environmental effects to be produced by those projects. The summary must include specific reference to additional information that states where that information is available.
- A reasonable analysis of the cumulative impacts of the relevant projects and an examination of reasonable options for mitigating or avoiding any significant cumulative effects of a proposed project.

The cumulative projects considered in this analysis are provided in **Tables 2.Q-1 and 2.Q-2**. These projects fall into two categories: [1] projects in the vicinity of the 5,500-foot replacement pipeline segment (because the effects of any cumulative pipeline projects would fall off rapidly with distance, a conservative distance of 1 mile was used for a radius of effect for purposes of this analysis) are identified in **Table 2.Q-1** and [2] other fuel pipeline projects located in the vicinity of the entire Pipeline are identified in **Table 2.Q-2** and Section 2.G, *Hazards and Hazardous Materials*. The construction projects are examined in light of their potential to contribute to short-term, construction-related effects as well as long-term operation effects in conjunction with the proposed project. While the planned fuel pipeline projects in the region may contribute to short-term construction-related effects, they are primarily examined for their possible contribution to long-term operational effects.

#### TABLE 2.Q-1 CUMULATIVE PROJECTS WITHIN 1 MILE OF THE 5,500-FOOT REPLACEMENT PIPELINE SEGMENT

Project	Address/Location	Description
Wickland Oil Company subdivision	2701 Waterfront Avenue, Martinez	Minor subdivision to divide a parcel into two parcels (72.76 acres and 1.32 acres)
Shell Oil Products Pipeline Pump Replacement	10 Mococo Road, Martinez	Pipeline pump replacement for gasoline pipeline tenders
Shore Terminals fuel storage tank	2801 Waterfront Avenue, Martinez	Construction of a fuel storage tank, measuring 166 ft. in diameter and 58 ft. in height
Mike Cleary Horticultural Facility	2701 Waterfront Road, Martinez	Construction of a new horticultural office, storage, and yard facility
SOURCES: City of Martinez (20	004) and ESA (2004)	

#### TABLE 2.Q-2 REGIONAL CUMULATIVE PIPELINE PROJECTS

Project	Location	Description
Concord to Sacramento Petroleum Products Pipeline Project	From Concord to West Sacramento (State Lands Commission)	Santa Fe Pacific Partners, LP, an operating partnership of Kinder Morgan Energy Partners, L.P., proposes to construct a 70-mile 20-inch gasoline and jet and diesel fuel pipeline from Concord to West Sacramento
Shore Terminals, LLC, Marine Oil Terminal Lease Renewal	Martinez (State Lands Commission)	A new 20-year lease of California sovereign lands to Shore Terminals, LLC. The lease, if granted, would allow Shore Terminals to continue to operate its marine terminal. Continued operations include oil transfer operations at the marine terminal and vessel transit shipping. Shore Terminals proposes to continue operation of the marine terminal with no expansion or change in use of the existing facility for the duration of the proposed 20-year lease.

SOURCES: California Governor's Office of Planning and Research (2004), Chambers Group (2004), and Aspen Environmental Group (2003)

#### SHORT-TERM CONSTRUCTION-RELATED EFFECTS

Several short-term construction-related cumulative impacts may occur as a result of construction of the 5,500-foot replacement pipeline segment. These include potential impacts to aesthetics, air quality, cultural resources, hazards and hazardous materials, hydrology and water quality, noise, and transportation impacts. Each impact area is described in further detail below.

#### **Aesthetics**

Construction activities associated with the 5,500-foot replacement pipeline segment, as described in Section 1, *Project Description*, could have a temporary impact (i.e., while construction activities are underway on the underground replacement pipeline segment) on scenic vistas and overall visual quality of the area (Martinez Regional Shoreline Park). In conjunction with the other local construction projects in **Table 2.Q-1**, it is possible that these construction activities could contribute to a significant cumulative aesthetic impact. Mitigation measures specified in Section 2.A, *Aesthetics*, which include development and implementation of an aesthetic resources plan during construction would ensure that the project's aesthetic impacts would be less than cumulatively considerable (i.e., because the project will mitigate its fair share of the significant cumulative impact). As a result, the project would not have a significant cumulative aesthetic impact.

#### **Air Quality**

Construction activities associated with the 5,500-foot replacement pipeline segment, as described in Section 2.C, *Air Quality*, could have a temporary impact on local air quality through temporary increases in NOx and PM-10 emissions which could be cumulatively significant when combined with other projects described in **Table 2.Q-1**. **Mitigation Measure 2.C-1** would ensure that the project's temporary air quality construction impacts would be less than cumulatively considerable (i.e., because the project will mitigate its fair share of the significant cumulative impact). As a result, the project would not have a significant cumulative air quality impact.

#### **Cultural Resources**

Construction activities associated with the 5,500-foot replacement pipeline segment, as described in Section 2.E, *Cultural Resources*, would have the potential to result in the disturbance of unknown cultural resources. In conjunction with the other local construction projects in **Table 2.Q-1**, it is possible that these construction activities could contribute to a significant cumulative cultural resources impact. It is unlikely, however, that the trenching associated with the construction of the 5,500-foot replacement pipeline segment would uncover a unique cultural resource. Nonetheless, **Mitigation Measure 2.E-1a** would require that SPBPC appoint a cultural resources specialist to conduct archaeological monitoring during construction activities. In addition, in the event that archaeological or historic resources are encountered during construction, **Mitigation** 

Measure 2.E-1b would require SPBPC and/or its contractor(s) to immediately stop work within 100 feet of the resource and require the project cultural resource specialist to evaluate such resources for significance per California Register of Historical Resources eligibility criteria (Public Resources Code SS5024.1 Title 14 CCR, Section 4852) and prepare and conduct a data recovery plan, as necessary. It is likely that the other projects identified in Table 2.Q-1 would have similar requirements imposed. Mitigation measures identified in this Draft MND will ensure that the project's cultural resources impacts would be less than cumulatively considerable (i.e., because the project will mitigate its fair share of any significant cumulative impact). As a result, the project would not have a significant cumulative impact to cultural resources.

#### **Hazards and Hazardous Materials**

Construction activities associated with the 5,500-foot replacement pipeline segment would require the use of certain materials such as fuels, oils, solvents, and glues that, in large quantities, could pose a potential hazard to the public or the environment if improperly used or inadvertently released. However, the onsite storage, or disposal of large quantities of potentially hazardous materials is not anticipated for project construction activities. In addition, the use of best management practices typically implemented as part of construction would minimize any potential negative cumulative impacts to groundwater and soils. **Mitigation Measures 2.G-1, 2.G-5a and 2.G-5b** require SPBPC and/or its contractor(s) to implement construction best management practices for the replacement segment to address proper storage and handling of chemicals during construction and proper treatment disposal of hazardous soil or groundwater encountered during construction.

In addition, it is likely that other projects would implement the Best Management Practices identified above. Mitigation measures identified in this Draft MND will ensure that the project's hazardous materials impacts would be less than cumulatively considerable (i.e., because the project will mitigate its fair share of any significant cumulative impact). As a result, the project would not have a significant cumulative hazards impact..

#### **Hydrology and Water Quality**

During construction of the 5,500-foot replacement pipeline segment, erosion and sedimentation of storm water originating from the construction site could occur. When combined with spills and leaks of oils or petroleum hydrocarbons from construction equipment, impacts to storm water quality could occur. In conjunction with the other local construction projects in **Table 2.Q-1**, it is possible that these construction activities could contribute to a significant cumulative water quality impact. **Mitigation Measure 2.H-2** requires SPBPC to manage erosion and storm water impacts, which would ensure that the project's construction-related water quality impacts would be less than cumulatively considerable (i.e., because the project will mitigate its fair share of any significant

cumulative impact). As a result the project would not have a significant cumulative impact to hydrology and water quality.

#### **Noise**

Equipment used during construction of the 5,500-foot replacement pipeline segment would temporarily increase short-term noise levels in the project area. The proposed project, in conjunction with the other projects listed on **Table 2.Q-1** would have the potential to contribute to a cumulative impact of noise levels in the project area. Mitigation measures specified in Section 2.Q, *Noise*, would ensure that the project's construction-related noise impacts would be less than cumulatively considerable (i.e., because the project will mitigate its fair share of the significant cumulative impact). As a result the project would not have a significant cumulative noise impact.

#### **Transportation**

Construction activities associated with the 5,500-foot replacement pipeline segment, as described in Section 2.O, *Transportation/Traffic*, could have a temporary construction-related impact on local traffic within Martinez and access to the Martinez Regional Shoreline Park. In conjunction with the other local construction projects in **Table 2.Q-1**, it is possible that these construction-related traffic impacts could contribute to a temporary significant cumulative traffic impact. **Mitigation Measures 2.O-1a and 2.O-1b** would reduce the significant traffic effects associated with the proposed project to a less than cumulatively considerable level (i.e., because the project will mitigate its fair share of the significant cumulative impact). Thus, the project would not have a significant cumulative impact to traffic.

#### LONG-TERM OPERATIONAL EFFECTS

In conjunction with the proposed project, long-term operational cumulative impacts may occur. The areas of primary potential impact include hazards and hazardous materials and noise.

#### **Hazards and Hazardous Materials**

Operation of the Pipeline, in combination with operation of other existing pipelines within one half mile of the proposed SPBPC Pipeline (see Section 2.G, *Hazards and Hazardous Materials*), as well as future cumulative pipeline projects near the SPBPC Pipeline (**Table 2.Q-2**), would result in an overall increase in the probability of accidental spills in the region. These other pipelines are, for CEQA purposes, part of the existing baseline, and they may individually contribute to the potential for accidental spills. Historical information on hazardous liquid pipelines in California indicates that, over a ten year period, the rate of accidental leaks of over 5 barrels from liquid petroleum pipelines has been about 5.3 incidences per 1,000 miles per year (California State Fire Marshal, 1993). Even an accident involving a small spill, such as 5 barrels, may have significant

consequences if it occurs at the point where pipelines cross a watercourse that leads to San Francisco Bay. **Mitigation Measure 2.G-3** requires SPBPC and/or its contractor(s) to install remotely activated block valves on the replacement pipeline segment near Alhambra Creek. This measure would ensure that the project's impacts would be less than cumulatively considerable (i.e., because the project will mitigate its fair share of any significant cumulative impact). These measures are also likely to be imposed on related pipeline projects. In addition, the California Office of the State Fire Marshal has regulatory responsibility for conducting periodic safety inspections of all oil pipelines in California. With this safety oversight regime in place the project would not have a significant cumulative hazards impact from spills.

When returned to operation, the Pipeline would transport petroleum products, some of which could be classified as flammable or may contain acutely toxic components, such as hydrogen sulfide. Accidents that involve these substances could result in public exposure to fire or airborne exposure of acutely hazardous chemicals. In its application, SPBPC has stated that possible petroleum products to be considered would include gasoline, jet fuel, crude oil, black oils, and fuel oil. Gasoline and some jet fuels are classified as flammable. Fires, which are caused by ignition of flammable materials, can result in public exposure to heat radiation. However, the heat from such fires decreases rapidly with distance from the flame. Explosions of flammable mixtures can occur if the flammable mixture is released at high temperatures. For the proposed project, no heat is planned to be transferred to the petroleum products in the Pipeline. At this time, it is unknown whether a product heater would be included in the future configuration of the Pipeline. Without a product heater, there would only be a very slight probability of a pipeline-related explosion. However, if a product heater is included in future configurations of the Pipeline, risk of explosion should be determined in future hazard assessments for the additional equipment added to the Pipeline at that time. Mitigation Measure 2.G-2 requires that a hazards assessment be preformed by SPBPC and reviewed by the CPUC and the State Fire Marshal should a process heater be required for future operations. As a result, the project would not have a significant cumulative hazards impact.

#### **Noise**

Operational noise (long-term increases in the ambient noise level) associated with the operation of the Pipeline, as described in Section 2.K, *Noise*, was determined to be less than significant because the Pipeline is primarily underground and because oil pipelines do not create audible sound during operations. Likewise, the other cumulative pipeline projects identified in **Table 2.Q-2** and Section 2.G, *Hazards and Hazardous Materials* are unlikely to increase the ambient noise level in the vicinity of this project. The cumulative impact of long-term noise levels is therefore determined to be less than significant.

c) With the mitigation measures imposed in this document, the proposed sale of the Pipeline and its operation by SPBPC would not have environmental effects that could cause substantial adverse effects on human beings, either directly or indirectly. As discussed in b) above, some of the possible petroleum products which may be transported by the pipeline are classified as flammable. Fires, which are caused by ignition of flammable materials, can result in exposure to heat. For the proposed project, no heat is planned to be transferred to the petroleum products in the Pipeline but SPBPC may in the future add a product heater to the future configuration of the Pipeline. Without a product heater, there would only be a very slight probability of a pipeline-related explosion. However, if a product heater is included in future configurations of the Pipeline, risk of explosion should be determined in future hazard assessments for the additional equipment added to the Pipeline at that time. **Mitigation Measure 2.G-2** requires that a hazards assessment be preformed by SPBPC and reviewed by the CPUC and the State Fire Marshal should a process heater be required for future operations. As a result, the project would not have a significant cumulative hazards impact. Therefore, the project's potential to cause adverse effects on humans is related largely to the accidental spills that could result if the Pipeline ruptured.

If the project is approved, SPBPC intends to construct the missing 5,500-foot pipeline segment in Martinez and operate the Pipeline in accordance with established laws, ordinances, regulations, and standards applicable to the construction and operation of oil pipelines. Prior to installing the 5,500-foot replacement pipeline segment in Martinez, SPBPC would conduct geotechnical studies and design the project to applicable standards to prevent ruptures during earthquakes. SPBPC would conduct periodic safety inspections of the Pipeline under the supervision of the California Office of the State Fire Marshal.

The proposed project could include some potential to affect human health because of temporary air quality effects during construction of the 5,500-foot replacement pipeline segment; but **Mitigation Measure 2.C-1** imposed in Section 2.C, *Air Quality* would reduce this potential to a less than significant level.

#### REFERENCES – Mandatory Findings of Significance

Aspen Environmental Group, Concord to Sacramento Petroleum Products Pipeline Project Draft Environmental Impact Report, June 2003.

California Governor's Office of Planning and Research, State Clearinghouse, *CEQAnet Database*, <a href="http://www.ceqanet.ca.gov/">http://www.ceqanet.ca.gov/</a>, accessed October 19, 2004.

California State Fire Marshal, *Hazardous Liquid Pipeline Risk Assessment*, March 1993.

Chambers Group, Shore Terminals, LLC, Marine Oil Terminal Lease Renewal Draft Environmental Impact Report, May 18, 2004.

City of Martinez, Planning Department,

http://www.cityofmartinez.org/depts/community/planning/pending.asp, accessed October 5, 2004.

## **ENVIRONMENTAL DETERMINATION**

## **ENVIRONMENTAL DETERMINATION**

On the	basis of this initial evaluation:
	I find that the proposed project COULD NOT have a significant effect on the environment, and a NEGATIVE DECLARATION will be prepared.
	I find that although the proposed project could have a significant effect on the environment, there will not be a significant effect in this case because revisions in the project have been made by or agreed to by the project proponent. A MITIGATED NEGATIVE DECLARATION will be prepared.
	I find that the proposed project MAY have a significant effect on the environment, and an ENVIRONMENTAL IMPACT REPORT is required.
	I find that the proposed project MAY have a "potentially significant impact" or "potentially significant unless mitigated" impact on the environment, but at least one effect 1) has been adequately analyzed in an earlier document pursuant to applicable legal standards, and 2) has been addressed by mitigation measures based on the earlier analysis as described on attached sheets. An ENVIRONMENTAL IMPACT REPORT is required, but it must analyze only the effects that remain to be addressed.
	I find that although the proposed project could have a significant effect on the environment, because all potentially significant effects (a) have been analyzed adequately in an earlier EIR or NEGATIVE DECLARATION pursuant to applicable standards, and (b) have been avoided or mitigated pursuant to that earlier EIR or NEGATIVE DECLARATION, including revisions or mitigation measures that are imposed upon the proposed project, nothing further is required.
0	illin Ellandul  November 23, 2004
Signatu	Date Date

Billie C. Blanchard, Public Utilities Regulatory Analyst V
Printed Name

# REPORT AUTHORS, PUBLIC AGENCY OUTREACH MEETINGS AND CONSULTATIONS

## REPORT AUTHORS AND PUBLIC AGENCY OUTREACH MEETINGS AND CONSULTATIONS

#### 4.1 REPORT AUTHORS

#### 4.1.1 LEAD AGENCY

#### California Public Utilities Commission

Billie C. Blanchard, Environmental Project Manager Diana Lee, CPUC Attorney

#### 4.1.2 CONSULTANTS

Environmental Science Associates 225 Bush Street, Suite 1700 San Francisco, CA 94104

Dail Miller Project Director

Tim Morgan Project Manager, Project Description, Air Quality, Noise Heidi Vonblum Deputy Project Manager, Project Description, Aesthetics,

Agricultural Resources, Hydrology and Water Quality, Land Use and

Planning, Mineral Resources, Population and Housing, Public Services, Recreation, Utilities and Service Systems, Mandatory

Findings of Significance

Christine O'Rourke Gaber Biological Resources

Peter Hudson, R.G. Geology and Soils, Hydrology and Water Quality

Deborah Kirtman

Dean Martorana

Jack Hutchison

Tom Roberts, C.W.B.

Land Use and Planning

Cultural Resources

Traffic and Transportation

Biological Resources

Robert Vranka, Ph.D. Hazards and Hazardous Materials

#### Cassidy, Shimko & Dawson – Legal Review

Anna Shimko, Esq., Partner

Matthew Francois

**IES** – Hazards and Hazardous Materials Dave Powell – Chemical Engineer

#### Public Affairs Management – Public and Agency Outreach

Linda Weil – Senior Project Manager Hanna Doerr – Project Coordinator

## 4.2.1 PUBLIC AGENCY OUTREACH MEETINGS AND CONSULTATION

The CPUC conducted five meetings to provide government agencies opportunities to discuss the proposed pipeline sale and future operation of the Pipeline and identify significant environmental issues that should be considered in the preparation of the Draft Mitigated Negative Declaration. Each meeting is listed below.

Date	Agencies Involved	Location
June 17, 2004	City of Hercules	City of Hercules Offices 111 Civic Drive, Hercules
July 15, 2004	West Contra Costa Unified School District	West Contra Costa Unified School District Facilities Operation Center 1108 Bissell Avenue, Richmond
July 29, 2004	Department of Toxic Substances Control	Department of Toxic Substances Control Offices 700 Heinz Avenue Suite 200, Berkeley
September 1, 2004	East Bay Regional Park District	East Bay Regional Park District Offices 2950 Peralta Oaks Court, Oakland
September 22, 2004	City of Martinez	Cit of Martinez Offices 525 Henrietta Street, Martinez

## COMMENTS AND RESPONSES

### **CHAPTER 5**

#### **COMMENTS AND RESPONSES**

#### 5.1 INTRODUCTION

A total of eight comment letters were received from various agencies and organizations in response to the Draft Mitigated Negative Declaration (MND) for Pacific Gas and Electric Company's (PG&E) Richmond-to-Pittsburg Pipeline Divestiture (Application Numbers 00-05-035 and 00-12-008).

#### 5.2 LIST OF COMMENT LETTERS RECEIVED

The comment letters received on the Draft MND are listed below in order of their arrival. Each comment letter has been assigned a corresponding alphabet letter designation. The agencies, organizations, and individuals that sent letters are listed below in **Table 5-1**. In addition to the comment letters on the Draft MND, there were three letters received from the State Lands Commission, the East Bay Regional Park District, and Best Best & Krieger (PG&E) regarding follow up information related to the Draft MND comments (see Appendix D). Further, confirmation correspondence was received from the Contra Costa County Clerk and the Governor's Office of Planning and Research State Clearinghouse (see Appendix E).

#### TABLE 5-1 LIST OF COMMENTERS

Letter #	Commenter	Date
A	Louis M. Meunier	December 4, 2004
В	East Bay Regional Park District	December 15, 2004
C	California Department of Toxic Substances Control	December 17, 2004
D	City of Martinez	December 20, 2004
E	Best Best & Krieger for Pacific Gas & Electric Company, ConocoPhillips Company, Santa Clara Valley Housing Group, and Shell Pipeline Company LP	December 23, 2004
F	Pillsbury Winthrop for Chevron U.S.A. Inc.	December 27, 2004
G	San Francisco Bay Conservation and Development Commission	December 27, 2004
Н	State of California Department of Transportation	January 6, 2005

#### 5.3 RESPONSES TO COMMENTS

This section contains responses to all of the substantive comments received on the Draft MND up to the date of publication of this Final MND (the official public review period extended from November 24, 2004 through December 27, 2004). Each comment letter was assigned a letter according to the system identified previously (i.e. A, B, etc.). Each comment addressed within each letter was assigned a number (i.e. A-1, A-2, etc.). Responses are provided to each written comment number within the letter. Where a response to a similar comment has been provided in another response, the reader is referred to the other response.

All changes to the MND are described in the response and referred by the page number on which the original text appears in the MND. Added text is <u>underlined</u>; deleted text is <u>stricken</u>. Added and deleted text is also shown in Section 2, *Environmental Checklist & Expanded Explanation*.

Several comments regarding the project description were raised repeatedly in the comment letters. Rather than address them in each of the letters, one consolidated master response (see below) was prepared and is referred to in the relevant responses.

#### MASTER RESPONSE FOR PROJECT DESCRIPTION

Certain commenters have expressed concerns that the Mitigated Negative Declaration (MND) does not analyze the potential environmental impacts associated with possible residential and/or commercial development of the Hercules Pump Station property. Some commenters also contend that the MND should analyze as part of the project studied in the MND possible tie-in points or pumping station(s) that may be needed in connection with future pipeline operations. As explained in this Master Response neither of these potential future activities is proposed as part of the project and, in order for either of them to proceed, additional discretionary land use approvals and associated CEQA review processes would be required by agencies other than the CPUC. Further, given the uncertainties surrounding these possible future actions (i.e., whether they will occur, where they will be located, and when and how they would proceed), such activities cannot credibly be considered a reasonably foreseeable consequence of the project. Moreover, any environmental review of such activities at this point would be speculative and provide no meaningful information. Environmental review will be undertaken by the appropriate agencies at the appropriate time, i.e., if and when such activities are proposed.

In summary, the possible redevelopment of the Hercules Pump Station and construction of the tiein points and pumping station(s) are not proposed as part of the project and cannot be considered a reasonably foreseeable consequence of the project. Further, any environmental analysis of such development at this time would be speculative and provide no meaningful information. Environmental review will be undertaken at the appropriate time by the appropriate agencies if and when such activities are proposed, and any of these possible future activities would require review and approval by agencies other than the CPUC if and when they are proposed.

#### SCOPE OF ANALYSIS

The "project" that is the subject of the current environmental review consists of the sale of PG&E's heated Richmond to Pittsburg Fuel Oil Pipeline (Pipeline) to the San Pablo Bay Pipeline Company (SPBPC). The project also includes SPBPC's proposal to own and operate the Pipeline as a common carrier pipeline corporation and to amend the Certificate of Public Convenience and Necessity (CPCN) governing use and operation of the Pipeline to restrict the products that could be transported in the Pipeline to crude oils, black oils, and refined petroleum products. The CPCN currently authorizes use of the Pipeline to transport oil, petroleum, or derivative oil or petroleum products.

Thus, the focus of the MND is on the potential environmental impacts associated with SPBPC's future operation and maintenance of the Pipeline, including the change in environmental conditions from using the Pipeline for the transport of fuel oil and cutter stock (per PG&E's historical use of the Pipeline) to SPBPC's proposed more expansive use of the Pipeline for the transport of crude oils, black oils, and refined petroleum products. The MND also examines the construction of a 5,500-foot replacement pipeline segment since such replacement is plainly a reasonably foreseeable consequence of the sale of the Pipeline assets, it is an integral component of Pipeline operations, and it may have potential environmental effects different from or in addition to the direct impacts of the sale and use of the Pipeline assets.

The proposed sale of the Pipeline includes the transfer of ownership of the Hercules Pump Station and related lands (comprising approximately 44 acres) located within the City of Hercules. Under the terms of the transfer, SPBPC would abandon the Pump Station and remove it from public utility service. While "abandonment" of the Pump Station would not involve any physical changes to the Pump Station, SPBPC's abandonment of the Pump Station does signify that it would no longer use the Pump Station. It is anticipated that the Hercules Pump Station and associated lands would subsequently be transferred by SPBPC to the Santa Clara Valley Housing Group (SCVHG).

#### POTENTIAL DEVELOPMENT OF HERCULES PUMP STATION PROPERTY

SCVHG has indicated that it is interested in demolishing the Pump Station and remediating the land on which Pump Station is located in order to reuse the land for residential and/or commercial uses. The site is currently zoned by the City of Hercules for industrial land use. In order to use the land for anything other than industrial land uses (i.e., for residential and/or commercial uses), SCVHG would need, at minimum, approval by the City of Hercules of a General Plan amendment and rezoning, among other discretionary land use entitlements. When such entitlements are sought, environmental review under CEQA will be required. In addition, environmental remediation (under the regulatory jurisdiction of the Department of Toxic Substances Control and/or the San Francisco Regional Water Quality Control Board) would be needed in order to reuse the Pump Station land. Since the requirements for remediation depend on the intended use of the property, the nature and extent of remediation will not be known until the intended use is finally determined. As of the publication date of this document, no application

or plans have been submitted to the City of Hercules for development of the Pump Station property.

Since the details associated with future development of the Pump Station property are largely unknown at this point, such development is properly excluded from the project analyzed in this MND. Not only is the future use of the Pump Station property uncertain (i.e., it could be used for residential and/or commercial uses or alternatively for industrial uses in accordance with the site's existing zoning), but the density and configuration of any future development of the Pump Station property — essential information needed in order to meaningfully analyze, among others, traffic impacts, air quality impacts, noise impacts, etc. — are also unknown at this point in the process. Thus, this case is not analogous to the facts of Laurel Heights Improvement Association v. Regents of the University of California, 47 Cal.3d 376 (1988), cited by some commenters. The EIR at issue in *Laurel Heights* had only examined the impacts of the University's plan to devote a small portion of an office building located in a residential neighborhood to laboratory facilities, even though there was "credible and substantial evidence" in the record of the University's intent eventually to occupy the entire building with biomedical research laboratories. The court held that the EIR was inadequate because it failed to discuss the clearly anticipated future uses of the building and the environmental effects of those uses. Here, by contrast, there is no evidence in the record of either the particular land use likely to be proposed by SCVHG (e.g., residential, commercial, industrial, open space or some combination) or the likely configuration or density (e.g., single-family homes versus apartment buildings) of such possible future land use. Whereas in Laurel Heights, the University itself was preparing an EIR on its own readily foreseeable plans for the building, in this case, it would be presumptuous and meaningless for the CPUC to speculate on SCVHG's eventual proposed use of the Pump Station property.

Moreover, the potential environmental impacts associated with possible remediation and redevelopment of the Pump Station property would be fully analyzed in an environmental document prepared by the City of Hercules if and when such a proposal is submitted for City review. The City of Hercules would serve as the lead agency for such a project. In a June 2004 meeting with CPUC staff, the City indicated that in the event it was asked to review a proposal to change the land use of the Pump Station site or otherwise develop the site, it would likely prepare an EIR. The City is the proper entity to conduct such a review since it is the primary permitting agency for the land use entitlements needed for such a project. In addition, feasible mitigation measures and a reasonable range of alternatives will be explored for any significant environmental impacts in accordance with CEQA. The critical point is that the impacts of the remediation and redevelopment will be addressed in detail at the appropriate time, and mitigated as appropriate, through the project-level environmental document to be prepared by the City of Hercules if and when an actual development plan is devised and proposed.

#### POTENTIAL TIE-IN POINTS AND PUMPING STATIONS

Commenters have also expressed concerns that the MND does not address the environmental impacts associated with potential tie-in points and pumping station(s). As with the uncertainty surrounding, and remote nature of, development of the Pump Station property, the details

associated with potential tie-in points or pumping stations are largely unknown. SPBPC has not applied for permission to construct any such facilities. Instead, after the transfer of ownership of the Pipeline to SPBPC, and after transfer of SPBPC to Shell, SPBPC has indicated that it intends to determine how to adapt and use the Pipeline and which particular crude oils, black oils, and refined petroleum products would be transported through the Pipeline. This process is projected to entail a comprehensive, comparative evaluation of the overall technical, economic, and commercial feasibility of use of the Pipeline for transporting various potential products. The need for and location of facilities such as tie-in points and pumping station(s) will not be known until SPBPC has completed this detailed evaluation process and determined what specified products it intends to transport in the Pipeline. Indeed, it is possible that no pumping station facilities would be needed at all. For instance, the Pipeline could be operated without the use of a pump station if it is connected to an existing pump station located at one of the refineries at either end of the Pipeline or if it is connected with another pipeline to which the existing pump station is connected.

Until SPBPC has completed its intended, comprehensive evaluation process and determined what specific products it intends to transport in the Pipeline, the analysis of tie-in points and future pump station(s), if any, would be too speculative and meaningless to evaluate under CEQA. The facts of this case are analogous to the facts of National Parks and Conservation Association v. County of Riverside, 42 Cal.App.4<sup>th</sup> 1505 (1996). In National Parks, the court rejected claims that an EIR for a regional solid waste landfill was inadequate for failing to analyze the impacts of solid waste transfer stations that would sort, recycle, and compact the solid waste before sending it to the landfill. The court reasoned that, similar to the tie-in points and pumping station(s) at issue here, obtaining more information on the transfer stations was not meaningfully possible since the location and operators of the facilities were unknown. 42 Cal. App.4<sup>th</sup> at 1519. Thus, the EIR was not required to contain an analysis of such facilities. The reasoning of the National Parks case applies with equal force to the tie-in points and pumping station facilities at issue here since whether such facilities are needed, where they would be located, and their size and other construction details, are unknown at this point. As such, the MND is not required to speculate as to the impacts associated with such facilities. If the ultimate use of the Pipeline requires the construction of such facilities, SPBPC will be obligated by law to seek the necessary approvals if and when it seeks to develop any such facilities. At that time, the environmental impacts associated with the location, size, and use of such facilities can and will be adequately analyzed. SPBPC would likely need discretionary approvals from at least the following agencies in order to construct tie-in points or pumping station(s): Contra Costa County, the Bay Area Air Quality Management District, and the State Fire Marshal.

December 2, 2004


Heidi Vonblum Richmond-to-Pittsburg Pipeline Divestiture c/o Evenvironmental Sciene Associates 225 Bush Street, Suite 1700 San Francisco, CA 94104

Dear Ms. Vonblum:

The recent explosion of the gas line in downtown Walnut Creek would give one to pause on any divestiture, transfer or sale of the PG&E's pipeline from Richmond to Pittsburg. So, I would object | A-1 to that divestiture and would insist on a full Environmental Impact Report in any and all circumstances.

M. Meunier 428 Loring Ave. Crockett, CA 94525 (510) 787-2711

Reference: (CPUC Application Numbers A.00-05-035 and A.00-12-008)



#### LETTER A – LOUIS M. MEUNIER

Response A-1 The commenter objects to the proposed project and requests that an EIR be prepared for the project.

For projects that are subject to CEQA, a mitigated negative declaration is required when the initial study identifies potentially significant effects but:

- Revisions in the project plans or proposals made by or agreed to by the applicant before a proposed mitigated negative declaration and initial study are released for public review would avoid the effects or mitigate the effects to a point where clearly no significant effects would occur, and
- 2) There is no substantial evidence, in light of the whole record before the agency, that the project as revised may have a significant effect on the environment (CEQA Guidelines Section 15070).

While it was determined that the proposed project could result in potentially significant environmental effects, mitigation measures were identified that would reduce those impacts to a less than significant level. The mitigation measures were agreed to by the project applicants prior to the release of the MND for public review. The MND determined that the proposed project, as revised with the identified mitigation measures, would result in a less than significant effect on the environment. Therefore, a mitigated negative declaration is the appropriate CEQA document for this project.

The commenter cites a recent explosion that occurred in Walnut Creek as a reason for its objection to the proposed project. It is assumed that the commenter is referring to an explosion and fire that occurred on November 9, 2004 during replacement of an East Bay Municipal Utility District (EBMUD) water pipeline near a Kinder-Morgan gasoline pipeline. Details of this accident are currently under review and therefore, no official conclusions from state or federal agencies regarding the accident are currently available. However, following is a summary of the currently known facts about the incident:

- A gasoline fire resulted when a contractor crew was excavating a trench to install a new water line for EBMUD.
- The exact cause of the fire is not known.
- EBMUD was installing a water line along the same right-of-way as the Kinder-Morgan pipeline.

- No one from Kinder-Morgan was present during the excavation.
- Kinder-Morgan has stated that they were not notified of the excavation (which conflicts with safety guidelines for excavating near gasoline pipelines).
- The construction firm that was excavating the trench for EBMUD stated that Kinder-Morgan inaccurately marked the path of the gasoline pipeline and failed to account for a bend in the gasoline pipeline that brought it nearer to the excavation.
- Kinder-Morgan contends that the construction firm was warned of the bend in the gasoline pipeline and that this bend appears on the contractor maps.
- The construction crew that was excavating the trench for EBMUD was operating a backhoe, whose bucket may have ruptured the gasoline pipeline.
- The EBMUD contractor may have been welding when the gasoline pipeline ruptured.
- The fire resulted in the death of five contractor employees.

There is no official final report and the CPUC is not privy to the full details of the incident. The summary of facts above, suggest that the incident may have nevertheless been caused by the failure to comply with applicable safety requirements and utility construction protocols. By comparison, SPBPC would comply with applicable safety requirements and mitigation measures described in the MND to prevent a similar incident from occurring. To ensure that no such similar event occurs during construction of the 5,500-foot replacement pipeline segment, SPBPC would also work in accordance with Shell's Technical Specifications for on-shore pipelines (Lacourciere, 2005), which meet or exceed applicable regulatory safety requirements and industry standards. Mitigation Measure 2.P-1a requires SPBPC to notify the local office of Underground Service Alert (USA) at least 14 days prior to initiation of construction of the 5,500-foot replacement pipeline segment in Martinez. USA verifies the location of all existing underground utilities and alerts the other utilities to mark their facilities in the area of anticipated construction activities<sup>1</sup>. Similarly, any future underground utility project that is planned near any portion of the Pipeline would also be required to notify USA. USA would then notify SPBPC and SPBPC would be required to mark the

-

<sup>&</sup>lt;sup>1</sup> Until USA has identified the exact location of any subsurface utilities, contractors can only proceed with excavation with hand tools in such areas.

location of the Pipeline prior to commencement of any other nearby construction activities.

The MND identified Mitigation Measures 2.G-1 though 2.G-4 to address spill prevention reduction of hazards and Mitigation Measure 2.H-1, which requires inspection of the Pipeline with a smart pig to identify corroded or deteriorated locations. To further clarify this, the first full paragraph on MND page 2.G-8 is modified as follows:

Pipeline construction activities associated with the 5,500-foot replacement pipeline segment in Martinez would require the use of certain hazardous materials such as fuels, oils, solvents, and glues. Inadvertent release of large quantities of these materials into the environment could adversely impact soil, surface waters, or groundwater quality. However, the on-site storage and/or use of large quantities of materials capable of impacting soil and groundwater are not typically required for a project of the size and type proposed for this project. The use of construction best management practices typically implemented as a condition of building and encroachment permits issued by local jurisdictions for construction would also minimize the potential negative effects to groundwater and soils. State and Federal regulations governing the construction of hazardous liquid pipelines require that the Pipeline be designed and constructed to meet the latest accepted industry standards. These regulations and industry standards specify the depth and the spacing that must be maintained to safely construct and operate pipelines. Construction of the replacement pipeline segment must follow these regulations and industry standards.

Finally, Mitigation Measures 2.G-3 and 2.G-4 provide operational measures to limit impacts from accidental spills to a less than significant level.

### EAST BAY REGIONAL



## PARK DISTRICT

BOARD OF DIRECTORS

Doug Siden

President Ward 4

Jean Siri Vice-President

Beverly Lane Treasurer

Ward 6

Ward 3

Carol Severin Secretary

John Sutter Ward 2

Ayn Wieskamp Ward 5

Ted Radke Ward 7

Pat O'Brien
General Manager

December 15, 2004

Ms. Heidi Vonblum Richmond-to-Pittsburg Pipeline Divestiture C/o Environmental Science Associates 225 Bush Street, Suite 1700 San Francisco, CA 94104

Subject: Comments on MND for Richmond-to-Pittsburg Pipeline Divestiture Martinez Regional Shoreline

#### Dear Ms. Vonblum:

Thank you for providing the East Bay Regional Park District ("District") with a copy of the draft Mitigated Negative Declaration (MND) for the PG&E Richmond-to-Pittsburg Divestiture project. The following are the District's comments on this project.

B-1

The District has previously provided written and verbal comments on this project in which we raised concerns about number of potential impacts and other issues that we believe had not been adequately addressed by the CPUC in its review of the proposed sale of the pipeline. Most of these concerns have been addressed in the revised MND; however, the MND still does not provide adequate information about the status of the proposed pipeline easement through Martinez Regional Shoreline and it does not appear to make a commitment to install shut off valves at both ends of where the pipeline would cross through the Shoreline. Each of these concerns is discussed in more detail below.

B-2

#### Pipeline Easement

In September 2000, the Park District entered into an agreement with the City of Martinez and PG&E for the relocation of several easements within Martinez Regional Shoreline. This agreement included the proposed relocation of the 4000' section of the underground fuel oil pipeline. While the Park District did forward an executed easement document for the pipeline relocation to PG&E, neither PG&E nor the City has provided the compensation called for in the 2000 agreement. Therefore, the easement conveyed to PG&E for the 4000' section of pipeline within Martinez Shoreline is not valid.

B-3

Additionally, the 1976 legislation conveying the Martinez Shoreline property from the State to the Park District expressly prohibits the Park District from conveying any permanent property rights without prior approval of the State Lands Commission. No

such approval has been granted by State Lands. Again, therefore, PG&E has no valid easement through Martinez Regional Shoreline on which to construct the proposed replacement pipeline.

B-3 cont.

#### Pipeline Shutoff Valves

In our comment letter on the April 23, 2002, MND for this project, the District specifically requested that the proposed project include the installation of shut off valves at both ends of the pipeline where is passes through or adjacent to Martinez Regional Shoreline. We also reiterated this same request in our meeting of September 1, 2004, with CPUC staff and project consultants. In reviewing the current MND, we could find no reference to this request in the project description or proposed mitigation measures.

As noted during our September 1 meeting, the shut off valves were a requirement of our recent agreement with Kinder-Morgan Company for the CPUC-approved pipeline project through Waterbird Regional Preserve, also in Martinez. Kinder-Morgan currently operates a leak detection system in their existing pipeline similar to the SCADA system referenced on page 1-19 of the MND; however, this system failed to detect a recent leak in their pipeline at Suisun Marsh for more than 24 hours. Remote leak detection systems without additional shut off valves in sensitive areas will not be adequate to protect Martinez Regional Shoreline in the event of a similar leak in the PG&E pipeline.

As noted in the MND, PG&E and its successors will need to obtain an Encroachment Permit and reach other agreements with the District before this project could be constructed at Martinez Regional Shoreline. These permits will be in addition to the acquisition of a valid easement through the Shoreline on which to construct the pipeline. The District will require the installation of the additional shut off valves as a condition of these permits and agreements. This may require the acquisition of additional easements, permits or discretionary approvals that may delay construction of the replacement section of the pipeline. We strongly recommend that the CPUC make these shut off valves a condition of its approval, such that any additional environmental impacts can be addressed and fully mitigated now, and not result in delays in the future.

B-5

B-4

Please call me at (510) 544-2622 or Jim Townsend at (510) 544-2604 should you have any questions regarding this letter.

Sincerely,

Brad Olson

**Environmental Programs Manager** 

cc. Jim Townsend, EBRPD

Billie Blanchard, CPUC

Richard Postern City of Mortis

Richard Pearson, City of Martinez

#### LETTER B - EAST BAY REGIONAL PARK DISTRICT

Response B-1 This comment is a general statement and does not state a specific concern or question regarding a significant environmental impact or the adequacy of the MND. The comment states that the commenter has reviewed the MND and has comments, as discussed below.

Response B-2 The commenter states that although the CPUC has addressed most of its concerns in the MND, it still does not believe that the MND provides adequate information about the status of the proposed pipeline easement through Martinez Regional Shoreline Park. The conveyance of the easement is a transactional matter that does not implicate any environmental issues. The commenter states that no commitment has been made to install shutoff valves at both ends of where the Pipeline would cross through the Shoreline.

In the *Martinez Intermodal Amendment Memorandum of Understanding* between EBRPD and the City of Martinez, EBRPD agreed to convey a pipeline easement and an electrical line easement to PG&E in order to accommodate construction of the replacement pipeline segment. In exchange, EBRPD was to receive, through the City of Martinez, a surface trail easement over an adjacent property, as well as the quitclaim deeds to the nine other PG&E easements. Although EBRPD has not yet received the promised easements, PG&E is willing to cooperate and complete the transaction, conveying rights to the nine easements in question (Wenninger, 2005) (see Appendix D). However, because the easement has not yet been conveyed at this time, SPBPC would not be able to construct its 5,500-foot replacement pipeline segment. PG&E and SPBPC will need to take the necessary steps to secure the easement prior to any project construction activities.

Mitigation Measure 2.G-3 requires the installation of shut off valves to protect against spills in the shoreline area. However, to clarify, the text of Mitigation Measure 2.G-3 will be modified slightly as follows:

Mitigation Measure 2.G-3: SPBPC and/or its contractor(s) shall install remotely activated block valves (shut off valves) on the replacement pipeline segment at locations designed to provide optimum protection against spills near Alhambra Creek and the unnamed drainage near Ferry Street as approved by applicable governmental agencies.

Response B-3 The commenter discusses the easement agreement between its agency and PG&E and the City of Martinez. The commenter states that the easement for the 5,500-foot replacement pipeline segment in Martinez is not valid because

EBRPD has not received the required compensation for that easement. Please see Response B-2, above. In addition, the commenter states that the easement is also invalid because the State Lands Commission has not granted approval of the easement. However, in a letter from the State Lands Commission dated October 13, 2004, the State Lands Commission writes that the "area[s] over which the project will extend are located within the legislative grant to East Bay Regional Park District pursuant to Chapter 815 Statute of 1976, [and] therefore is not subject to the Commission's current leasing or permitting requirements" (Smith, 2004) (see Appendix D).

#### Response B-4

Regarding shut off valves, please see Response B-2, which refers the commenter to MND Mitigation Measure 2.G-3 requiring installation of shut off valves to protect against spills in the shoreline area.

With regard to the SCADA system, SPBPC has recently provided additional information regarding the system that would be used on this project (Lacourciere, 2005). To further clarify and define the proposed SCADA system, the description of Pipeline Operations on MND page 2.G-9 is revised as follows:

#### **Pipeline Operation**

With safety oversight and regulation by the State Fire Marshal, potential hazards to the public caused by any future operation of the Pipeline would be less than significant. To minimize the consequences of a possible leak and/or accidental spill, the existing Supervisory Control and Data Acquisition System (SCADA) system for the Pipeline would be upgraded by Shell and incorporated into Shell's SCADA system for their other pipeline operations in the United States. The Shell pipeline system consists of about 13,000 miles of pipeline of which about 1,100 miles are in California. Shell's SCADA system monitors the pipelines on a real-time basis from its control center located in Houston, Texas. The control sensors measure field pressure, temperature, flow level, density, and other parameters and store them in the Remote Terminal Unit (RTU). The RTU is constantly polled via leased telephone lines or satellite communication by the master control center. The master control center allows the operators to issue both routine operational commands and/or corrective commands (as needed) to allow the system to operate safely. Based on operations of other SCADA systems operated by Shell on similar pipelines, the Pipeline's SCADA system would be capable of identifying leaks from the Pipeline within 2-3 minutes. The Pipeline's SCADA system would activate block valves (shut off valves) to stop the flow within 1-2 minutes after a leak is detected. This type of response time minimizes a spill from a break in the line.

To the extent that the existing leak detection system does not satisfy the applicable requirements or cannot be integrated with the new operator's SCADA system, the necessary upgrades would be made. This may involve the installation of new equipment on the Pipeline that does not currently exist and replacing key components of the SCADA system. Before the Pipeline is returned to operation, it must be upgraded in order to be compatible with the operator's SCADA system and to comply with the applicable laws and regulations. The State Fire Marshal must check that these tasks are completed prior to approving the Pipeline for operation.

The MND further analyzed the probability of such a large break, based on historical data for California, and it was determined that the probability would be very low.

In summary, the SCADA system that would be installed on the Pipeline would be an upgrade to the existing Pipeline SCADA system, as it would incorporate the latest improved sensing and communication system that is not present on the existing system.

Response B-5

The commenter states that in addition to a valid easement through the Martinez Regional Shoreline Park, PG&E and its successors (SPBPC) will be required to obtain an encroachment permit and reach other agreements with the EBRPD. The commenter states that the EBRPD will make the installation of shut off valves a condition of approval of these permits and agreements and recommends that the CPUC also include the same conditions of approval. Please see Responses B-2 and B-4 regarding shut off valves. Regarding the need for an encroachment permit and easement, please see Responses B-2 and B-3. The need for an encroachment permit is acknowledged in Mitigation Measures 2.D-3a and 2.D-3b, and on MND page 1-27.





## **Department of Toxic Substances Control**



700 Heinz Avenue, Suite 200 Berkelev. California 94710-2721 Arnold Schwarzenegger Governor

December 17, 2004

Richmond-to-Pittsburg Pipeline Divestiture c/o Environmental Science Associates 225 Bush Street, Suite 1700 San Francisco, California 94104 Attn: Heidi Vonblum

Dear Mrs. Vonblum:

Thank you for the opportunity to comment on the Pacific Gas & Electric Company (PG&E)'s Richmond-to-Pittsburg Pipeline Divestiture Draft Mitigated Negative Declaration (Revised). As you may be aware, the California Department of Toxic Substances Control (DTSC) oversees the cleanup of sites where hazardous substances have been released pursuant to the California Health and Safety Code. Division 20. Chapter 6.8. As a Responsible Agency, DTSC is submitting comments to ensure that the environmental documentation prepared for this project to address the California Environmental Quality Act (CEQA) adequately addresses any required remediation activities which may be required to address any hazardous substances release.

C-1

The project background section states that PG&E's 42-mile long Richmond-to-Pittsburg pipeline and Hercules Pump Station was used to transport low sulfur fuel oil from the refinery in Richmond to power plants in Pittsburg from 1976 to 1982. The proposed project would transfer ownership of PG&E's Hercules Pump Station (Pump Station) and its associated 44.2 acres of property to the Santa Clara Valley Housing Group (SCVHG). The SCVHG would then "demolish the Pump Station and remediate the land on which the Pump Station is located in order to reuse it for residential and/or commercial uses." The 44-acre Pump Station property "will be remediated under the regulatory oversight of the California Department of Toxic Substances Control and will then be developed". Additional sampling may be necessary in order to adequately characterize the extent of impacted soil and / or groundwater that will need to be addressed prior to property development for residential or commercial uses.

C-2

DTSC can assist your agency in overseeing characterization and cleanup activities through our Voluntary Cleanup Program. A fact sheet describing this program is enclosed. We are aware that projects such as this one are typically on a compressed schedule, and in an effort to use the available review time efficiently, we request that DTSC be included in any meetings where issues relevant to our statutory authority are discussed.

C-3

Mrs. Heidi Vonblum December 17, 2004 Page 2

Please contact Ryan Miya at (510) 540-3775 if you have any questions or would like to schedule a meeting. Thank you in advance for your cooperation in this matter.

Sincerely,

Denise Tsuji,

**Unit Chief** 

Northern California - Coastal Cleanup

**Operations Branch** 

#### **Enclosures**

cc: without enclosures

Governor's Office of Planning and Research State Clearinghouse P.O. Box 3044 Sacramento, California 95814-3044

Guenther Moskat CEQA Tracking Center Department of Toxic Substances Control P.O. Box 806 Sacramento, California 95812-0806



## California Environmental Protection Agency Department of Toxic Substances Control



## The Voluntary Cleanup Program

The California Environmental Protection Agency's Department of Toxic Substances Control (DTSC) has introduced a streamlined program to protect human health, cleanup the environment and get property back to productive use. Corporations, real estate developers, local and state agencies entering into Voluntary Cleanup Program agreements will be able to restore properties quickly and efficiently, rather than having their projects compete for DTSC's limited resources with other low-priority hazardous waste sites. This fact sheet describes how the Voluntary Cleanup Program works.

Prior to initiation of the Voluntary Cleanup Program, project proponents had few options for DTSC involvement in cleaning up low-risk sites. DTSC's statutory mandate is to identify, prioritize, manage and cleanup sites where a release of hazardous substances has occurred. For years, the mandate meant that, if the site presented grave threat to public health or the environment, then it was listed on the State Superfund list and the parties responsible conducted the cleanup under an enforcement order, or DTSC used state funds to do so. Because of staff resource limitations, DTSC was unable to provide oversight at sites which posed lesser risk or had lower priority.

DTSC long ago recognized that no one's interests are served by leaving sites contaminated and unusable. The Voluntary Cleanup Program allows motivated parties who are able to fund the cleanup -- and DTSC's oversight -- to move ahead at their own speed to investigate and remediate their sites. DTSC has found that working cooperatively with willing and able project proponents is a more efficient and cost-effective approach to site investigation and cleanup. There are four steps to this process:

- / Eligibility and Application
- / Negotiating the Agreement
- / Site Activities
- / Certification and Property Restoration

The rest of this fact sheet describes those steps and gives DTSC contacts.

## The Voluntary Cleanup Program

### Step 1: Eligibility and Application

Most sites are eligible. The main exclusions are if the site is listed as a Federal or State Superfund site, is a military facility, or if it falls outside of DTSC's jurisdiction, as in the case where a site contains only leaking underground fuel tanks. Another possible limitation is if another agency currently has oversight, e.g., a county (for underground storage tanks). The current oversight agency must consent to transfer the cleanup responsibilities to DTSC before the proponent can enter into a Voluntary Cleanup Program agreement. Additionally, DTSC can enter into an agreement to work on a specified element of a cleanup (risk assessment or public participation, for example), if the primary oversight agency gives its consent. The standard application is attached to this fact sheet.

If neither of these exclusions apply, the proponent submits an application to DTSC, providing details about site conditions, proposed land use and potential community concerns. No fee is required to apply for the Voluntary Cleanup Program.

### Step 2: Negotiating the Agreement

Once DTSC accepts the application, the proponent meets with experienced DTSC professionals to negotiate the agreement. The agreement can range from services for an initial site assessment, to oversight and certification of a full site cleanup, based on the proponent's financial and scheduling objectives.

The Voluntary Cleanup Program agreement specifies the estimated DTSC costs, scheduling for the project, and DTSC services to be provided. Because every project must meet the same legal and technical cleanup requirements as do State Superfund sites, and because DTSC staff provide oversight, the proponent is assured that the project will be completed in an environmentally sound manner.

In the agreement, DTSC retains its authority to take enforcement action if, during the investigation or cleanup, it determines that the site presents a serious health threat, and proper and timely action is not otherwise being taken. The agreement also allows the project proponent to terminate the Voluntary Cleanup Program agreement with 30 days written notice if they are not satisfied that it is meeting their needs.

### Step 3: Site Activities

Prior to beginning any work, the proponent must have: signed the Voluntary Cleanup Program agreement; made the advance payment; and committed to paying all project costs, including those associated with DTSC's oversight. The project manager will track the project to make sure that DTSC is on schedule and within budget. DTSC will bill its costs quarterly so that large, unexpected balances will not occur.

Once the proponent and DTSC have entered into a Voluntary Cleanup Program agreement, initial site assessment, site investigation or cleanup activities may begin. The proponent will find that DTSC's staff includes experts in every vital area. The assigned project manager is either a highly-qualified Hazardous Substances Scientist or Hazardous Substances Engineer. That project manager has the support of well-trained DTSC toxicologists, geologists, industrial hygienists and specialists in public involvement.

The project manager may call on any of these specialists to join the team, providing guidance, review, comment and, as necessary, approval of individual documents and other work products. That team will also coordinate with other agencies, as appropriate, and will offer assistance in complying with other laws, such as the Resource Conservation and Recovery Act.

### Step 4: Certification and Property Restoration

When remediation is complete, DTSC will issue either a site certification of completion or a "No Further Action" letter, depending on the project circumstances. This means "The Site" is now property that is ready for productive economic use.

To learn more about the Voluntary Clear representative in the Regional office near		
Southern California Tina Pa Diaz 1011 i North Grandview Avenue Glendale, California 91201 (818) 551-2862	Central California Tim Miles 8800 Cal Center Drive Sacramento. CA 95826-3200 (916) 255-37 (0	
North Coast California Lynn Nakashima Uanet Naito 7.00 Heinz Avenue, Suite 200 Beikeley-Galifornia 94710-2737 (\$10) \$4023839 (\$10) \$4023833	Central California = Fresno Satellite Fom Kovac F5.15 Follhouse Road Glovis, California 93612 (209) 297-3939  (Rewsed 10/18/02)	

#### **VOLUNTARY CLEANUP PROGRAM APPLICATION**

The purpose of this application is to obtain information necessary to determine the eligibility of the site for acceptance into the Voluntary Cleanup Program. Please use additional pages, as necessary, to complete your responses.

Proponent Name				
·		•		
rincipal Contact Name		•	•	
·	·	Phone (	)	
ddress				
		•		·
roponent's relationship to site	<u>-</u>			
	is interested in DTS	C services related to site		
	is interested in DTC	O SOLVIOCO TOICLOU LO SILO		
rief statement of why the proponent				<del>-</del>
	· · · · · · · · · · · · · · · · · · ·			
	· · · · · · · · · · · · · · · · · · ·			
ECTION 2 SITE INFORM				
ECTION 2 SITE INFORM. s this site listed on Calsites?	ATION  □ Yes			
ECTION 2 SITE INFORM. s this site listed on Calsites?	ATION  □ Yes			
ECTION 2 SITE INFORM.  Is this site listed on Calsites?  Yes, provide specific name and num	ATION  □ Yes			
ECTION 2 SITE INFORM s this site listed on Calsites? Yes, provide specific name and num	ATION  ☐ Yes nber as listed	□ No		
ECTION 2 SITE INFORM this site listed on Calsites? Yes, provide specific name and num	ATION  ☐ Yes hber as listed	□ No		
ECTION 2 SITE INFORM this site listed on Calsites? Yes, provide specific name and num	ATION  ☐ Yes nber as listed	□ No		

SECTION 2 SITE INFORMATION (CONTIN	iuea)	·	
Current Owner			
Name			
Address			_
Phone ( )			
Background: Previous Business Operations			
Name			<del></del>
Type			_
Years of Operation		•	
If known, list all previous businesses operating on this p			
•			
	1		_
What hazardous substances/wastes have been associa	ated with the site?		
			_
What environmental media is/was/may be contaminated	<b>1?</b>		
□ Soil □ Air	☐ Groundwater ☐ S	Surface water	
Has sampling or other investigation been conducted?	□ Yes	□ No	
Specify			· 
			<del></del>
If Yes, what hazardous substances have been detected	Land what were their maximum	concentrations?	
TI Tes, what hazardous substances have been detected	Tana What Word their maximum		
	· · · · · · · · · · · · · · · · · · ·		- <del></del>
			<del></del>
	·		

## SITE INFORMATION (continued) SECTION 2 □ No ☐ Yes Are any Federal, State or Local regulatory agencies currently involved with the site? If Yes, state the involvement, and give contact names and telephone numbers Agency involvement Contact Name Phone What is the future proposed use of the site? \_\_\_\_\_\_ What oversight service is being requested of the Department? □ PEA ☐ RI/FS □ Removal Action □ Remedial Action □ RAP □ Certification ☐ Other (describe the proposed project) Is there currently a potential of exposure of the community or workers to hazardous substances at the site? If Yes, explain \_\_\_\_\_ ☐ Yes □ No **COMMUNITY PROFILE INFORMATION SECTION 3** Describe the site property (include approximate size) Describe the surrounding land use (including proximity to residential housing, schools, churches, etc \_\_\_\_\_\_ Describe the visibility of activities on the site to neighbors \_\_\_\_\_

SECTION 3 COMMUNITY PROFILE  What are the demographics of the community (e	E INFORMATION (conti	
considerations, etc.)?		nic composition, specific language
Local Interest		
Has there been any media coverage?	<u> </u>	
Past Public Involvement		
Has there been any past public interest in the si fact sheets, newsletters, etc.?		
Key Issues and Concerns		
Have any specific concerns/issues been raised l		ast operations or present activities at the
Are there any concerns/issues anticipated regar	ding site activities?	
Are there any general environmental concerns/is	ssues in the community relativ	re to neighboring sites?
Key Contacts Please attach a list of key contacts for this site, health department, local elected officials; and ar addresses and phone numbers.)	including: city manager; city ny other community members	planning department; county environmenta interested in the site. (Please include
SECTION 4 CERTIFICATION		
The signatories below are authorized represeding information is true to the best of	resentatives of the Projec of their knowledge.	t Proponent and certify that the
·		
		,
Proponent Representative	Date	Title

#### LETTER C – CALIFORNIA DEPARTMENT OF TOXIC SUBSTANCES CONTROL

Response C-1

This comment is a general statement and does not state a specific concern or question regarding a significant environmental impact or the adequacy of the MND. The comment notes that the commenter oversees the cleanup of sites where hazardous substances have been released pursuant to the California Health and Safety Code, Division 20, Chapter 6.8 and that it is submitting comments to ensure that the MND adequately discusses any required remediation activities that may be needed to address any hazardous substances release.

Response C-2

The commenter accurately describes the proposed project. The commenter also states that additional sampling may be necessary to adequately characterize the extent of impacted soil and/or groundwater that will need to be addressed prior to development of the Hercules Pump Station property for commercial or residential uses. Remediation and redevelopment of the Pump Station property is not part of the proposed project. However, if and when development is proposed, full environmental review will be conducted under the jurisdiction of the City of Hercules and the Department of Toxic Substances Control (DTSC) (please refer to Master Response for *Project Description*). As stated on MND page 1-20, "...environmental site remediation would likely occur under the regulatory oversight of the DTSC." The additional sampling that the commenter identifies as potentially necessary would be performed under the oversight of the DTSC as stated in the MND.

Response C-3

The commenter states that its agency can assist in overseeing characterization and cleanup activities through its Voluntary Cleanup Program. The commenter also requests that its agency be included in any meetings where issues relevant to their statutory authority are discussed. The CPUC met with DTSC in July 2004 to discuss this project. If and when redevelopment of the Pump Station property is proposed with the City of Hercules as Lead Agency, a remedial action plan would be submitted to DTSC and/or the San Francisco Bay Regional Water Quality Control Board for its review and approval.

525 Henrietta Street, Martinez, CA 94553-2394

DEC 2 3 2004 FRANKONMENTAL SCIENCE ASSOC.

December 20, 2004

Richmond-to-Pittsburg Pipeline Divestiture

C/o Environmental Science Associates 225 Bush Street, Suite 1700 San Francisco CA 94104

Attn: Heidi Vonblum

Dear Ms. Vonblum:

We have reviewed the Draft Mitigated Negative Declaration in regard to the proposed sale and reconstruction by PG&E of its old fuel oil line through Martinez. We believe that the document is deficient in the area of safety. The document notes that the proposed pipeline route crosses heavily used public parkland in Martinez. The document also notes on page 2.I-10 that the proposed pipeline encircles a current industrial use (Alhambra Industrial Park, west of the north end of Ferry Street), and that the City is considering changing the land use designation of this industrial property to residential. The document also notes on page 2.G-7 that the new pipeline owner plans to change the operation of the pipeline from fuel oil to all petroleum products, and that these may be more volatile or explosive. Although the document states that explosions are infrequent, we disagree that the resulting impact would be less than significant. Witness the recent accident involving a similar pipeline in Walnut Creek. That resulted from other utility work near the pipeline, not the operation of the pipeline itself. We would suggest that in urban areas, this risk is significant (as opposed to open or vacant areas). We request that a mitigation measure be included, such as directional boring of the line at a greater depth to increase the distance between the pipeline and other utilities and avoid such accidents. By using directional boring through Martinez, many of the other impacts noted in the document could be avoided entirely.

gradian and the common and a common common and the and the control of the second of the control of the ा स्थान है है । जो है के पूर्व के पूर्व के पूर्व के किए के माने के किए हैं के किए हैं कि एक किए हैं है । The time of the times on research to the time of the still still overed to a content of the To compressed begins the compressed free through a long or blood to a terminal consequence.

Sincerely,

Richard Pearson

Community Development Director

Rudard Pearson

D-1

### LETTER D – CITY OF MARTINEZ

Response D-1

The commenter states that it disagrees with the determination in the MND that a change in the use of the Pipeline would result in less than significant safety impacts. The commenter cites a recent explosion that occurred in Walnut Creek as a reason for its objection to the proposed project. Please refer to Response A-1.

#### BEST BEST & KRIEGER LLP

A CALIFORNIA LIMITED LIABILITY PARTNERSHIP INCLUDING PROFESSIONAL CORPORATIONS

INDIAN WELLS (760) 568-26 L I

ONTARIO (909) 989-8584 LAWYERS
3750 UNIVERSITY AVENUE
POST OFFICE BOX 1028
RIVERSIDE, CALIFORNIA 92502-1028
(951) 686-1450
(951) 686-3083 FAX
BBKLAW.COM

SAN DIEGO (619) 525-1300

ORANGE COUNTY (949) 263-2600

SACRAMENTO (916) 325-4000

JO LYNN LAMBERT (951) 826-8225 JOLYNN.LAMBERT@BBKLAW.COM FILE NO. 25414.00007

December 23, 2004

#### VIA FIRST-CLASS MAIL

Richmond-to-Pittsburg Divestiture c/o Environmental Science Associates 225 Bush Street, Suite 1700 San Francisco, CA 94104 Attn: Heidi Vonblum

Re:

Richmond-to-Pittsburg Pipeline Divestiture

Comments to Draft Mitigated Negative Declaration

(Revised) (A.00-05-035 and A.00-12-008)



I am writing on behalf of Pacific Gas and Electric Company ("PG&E"), ConocoPhillips Company, Santa Clara Valley Housing Group ("SCVHG"), and Shell Pipeline Company LP ("Shell") – all parties to the proposed transaction at issue here – to submit joint comments to the Draft Mitigated Negative Declaration (Revised) ("Draft MND") for Application Nos. 00-05-035 and 00-12-008.

E-1

First, we believe it is important to stress that this transaction offers tangible benefits to the public in several ways. The proposed transaction is beneficial not only to PG&E ratepayers, since the money from the sale will reduce the electric rate base, but also to the residents of the City of Hercules and the general viewing public, since the transaction would pave the way for removing the large storage tanks at the Hercules Pump Station so that the site can be used for something more compatible with the surrounding area. Finally, the transaction will begin the process of returning the existing pipeline to useful service, allowing the continued transport of petroleum products in the safest way reasonably possible.

E-2

We have reviewed the Draft MND and agree with the environmental conclusions set forth in the document. We support the decision to proceed with a Mitigated Negative Declaration as the appropriate environmental document for review of the impacts of this divestiture, rather than an Environmental Impact Report ("EIR"), especially considering that future environmental review will take place before any major physical changes to the properties will occur. We appreciate the opportunity to offer the following comments on this comprehensive document.

E-3

#### LAW OFFICES OF BEST BEST & KRIEGER LLP

Richmond-to-Pittsburg Divestiture December 23, 2004 Page 2

1. Figure 1-9 at page 1-17 does not accurately represent the sequence of this complicated transaction. The description below the first arrow states "PG&E Company sells assets to SPBPC." The description below the second arrow then states: "ConocoPhillips sells SPBPC to SCVHG." This sequence should be revised to show that, following Commission approval, the first step will be ConocoPhillips sells SPBPC to SCVHG. After that sale is completed, PG&E will sell the assets to SPBPC.

E-4

2. At page 2.G-11, the Draft MND states that fuel oil is "not highly flammable." While this is generally a true statement for stored fuel oil, fuel oil is highly viscous and must be heated to approximately 180 degrees prior to pumping so that it will move through the pipes. PG&E heated all fuel oil when it used the pipeline to transport fuel oil to its power plants. Heated fuel oil exhibits volatility characteristics similar to many crude oils that are shipped at much lower temperatures. When the Commission evaluates the incremental environmental risks associated with transporting crude oil, black oils and refined petroleum products, it should consider the flammability of heated fuel oil and PG&E's prior use.

E-5

3. At page 1.G-12, the Draft MND discusses schools located within ½ mile of the existing pipeline. In addition to PG&E's existing pipeline, there are also other existing pipelines within 1/4 mile of these schools, and in some cases other pipelines are closer to the schools than PG&E's | E-6 pipeline. These other pipelines, like PG&E's pipeline, have been in operation for many years. They are used to transport various petroleum products, including crude oil, gasoline and jet fuel.

4. At page 2.G-3, there is a reference to natural gas lines owned by Shell. This reference should be to natural gas lines owned by Shell's affiliates.

5. At page 6 of the Mitigation Monitoring and Reporting Program, under "General Reporting Procedures," there is a requirement that "Applicants" provide written quarterly reports to the CPUC on the progress of construction and related issues. Since SPBPC will be responsible for complying with all construction mitigation measures after consummation of the divestiture and related transfers, this language should be revised to specify that SPBPC, not other applicants, will be responsible for such reports.

E-8

In addition to these substantive comments, we have attached a list of minor errata.

### LAW OFFICES OF BEST BEST & KRIEGER LLP

Letter E continued

Richmond-to-Pittsburg Divestiture December 23, 2004 Page 3

Thank you again for the opportunity to provide comments.

Very truly yours,

Jo Lynn Lambert

for BEST BEST & KRIEGER LLP

Attorneys for Pacific Gas and Electric Company

JLL:lch

cc: Billie Blanchard (CPUC, Energy Division)

Peter W. Hanschen (ConocoPhillips and

San Pablo Bay Pipeline Company)

Paul C. Lacourciere (Shell Pipeline Company LP)
James D. Squeri (Santa Clara Valley Housing Group, Inc.)

Frank Nicoletti (Santa Clara Valley Housing Group, Inc.)

### LAW OFFICES OF BEST & KRIEGER LLP

Letter E continued

Richmond-to-Pittsburg Divestiture December 23, 2004 Page 4

### List of Errata

1.	November 24, 2004 cover letter to Interested Parties: "ConocoPhillips Corporation" should read "ConocoPhillips Company"	E-9
2.	Page S-2, Project Description, Line 10: change "abandonl" to "abandon"	E-10
3.	Generally, should capitalize "City," using "City of X" rather than "city of X"	E-11
4.	MMRP, p. 5, Dispute Resolution Process, last line: words seem to be missing.	E-12

# LETTER E – BEST BEST & KRIEGER (FOR PACIFIC GAS AND ELECTRIC COMPANY, CONOCOPHILLIPS COMPANY, SANTA CLARA VALLEY HOUSING GROUP, AND SHELL PIPELINE COMPANY LP)

- Response E-1 This comment is a general statement and does not state a specific concern or question regarding a significant environmental impact or the adequacy of the MND. The commenter states that it is submitting comments on the MND on behalf of Pacific Gas and Electric Company (PG&E), ConocoPhillips Company (ConocoPhillips), Santa Clara Valley Housing Group (SCVHG), and Shell Pipeline Company LP (Shell).
- Response E-2 The commenter states its belief that the proposed project would be beneficial to the public. This comment is a general statement and does not state a specific concern or question regarding a significant environmental impact or the adequacy of the MND.
- Response E-3 The commenter expresses support for the conclusions contained in the MND. This comment is a general statement and does not state a specific concern or question regarding a significant environmental impact or the adequacy of the MND.
- Response E-4 Figure 1-9 is revised per the commenter's remarks.
- Response E-5 The comment is correct that heated fuel oil can be considered flammable, because at its highest temperature in the Pipeline (180 degrees Fahrenheit (F)) it would exceed the flashpoint for fuel oil, which is 140 to 150 degrees F. The flashpoint is the lowest temperature at which a liquid gives off enough vapor to ignite if a source of ignition is present. Since the heated fuel oil would exceed its flashpoint, it can ignite if an ignition source is present. However, the future proposed use for the Pipeline is expected to transport a number of other petroleum products, such as gasoline, which have much lower flashpoints than fuel oil. Substances with lower flashpoints are more volatile and subsequently more flammable than heated fuel oil. The flashpoints of some of the refined petroleum products that are likely to be transported through the Pipeline are shown in **Table 5-2**. The table shows that gasoline is more volatile than heated fuel oil because of its flashpoint of minus 40 degrees F. Some of these other flammable products are also more volatile than fuel oil. The resulting evaporating liquid from a leak or an accidental spill could extend farther from a spill (than heated fuel oil) and thus would be more likely to encounter an ignition source. Consequently, the potential for a fire after a spill would be greater for these refined petroleum products than the existing condition for heated fuel oil. The MND analyzed the potential hazards associated with transporting refined petroleum products

and imposes necessary mitigation measures (see Mitigation Measures 2.G-1 through 2.G-4, 2.F-1, 2.F-2, and 2.H-1).

TABLE 5-2 FLASHPOINTS FOR VARIOUS PETROLEUM PRODUCTS

Product	Classification	Flash Point
Gasoline with ethanol	Flammable	-40 F
Mid range unleaded gasoline	Flammable	-49F
Jet Fuel JP-4		-10 F
Diesel Fuel no. 2	combustible liquid	52F
Fuel oil no 6	Combustible	150F
Fuel oil no 6		140F
Fuel oil - Cutter		>200F
Petroleum Crude Oil	Flammable	20 to 100F

SOURCE: ESA (2005) compiled from Material Safety Data Sheets (MSDS)

#### Response E-6

The commenter notes that while the Pipeline is in the vicinity of existing schools, there are other existing pipelines that are also in the vicinity of existing schools. The MND only discussed potential environmental impacts related to the future operation of the Richmond-to-Pittsburg Pipeline, and therefore, a discussion of potential risks to schools associated with other nearby pipelines was not included in this CEQA document.

#### Response E-7

In response to the comment, the fifth and sixth sentences of the third full paragraph of MND page 2.G-3 are changed to read:

Several natural gas lines owned by Shell's affiliates and Tesoro parallel the Pipeline between Martinez and Bay Point. Just west of Pittsburg, several Chevron, Shell-affiliate, and Kinder-Morgan petroleum liquid and/or natural gas lines parallel the Pipeline route.

#### Response E-8

In response to the comment, the fifth sentence of the first full paragraph on page 6 of MND Appendix C is changed to read:

The Applicants <u>SPBPC</u> shall provide the CPUC with written quarterly reports of the project, which shall include progress of construction, resulting impacts, mitigation implemented, and all other noteworthy elements of the project.

#### Response E-9

The commenter states that the Notice of Intent to Adopt a Mitigated Negative Declaration incorrectly referred to ConocoPhillips Company as ConocoPhillips Corporation. Any future notices regarding this project will include this correction.

Response E-10 In response to the comment, the fourth sentence of the first paragraph under Project Description of MND page S-2 is changed to read:

SPBPC has indicated that upon completion of the sale by PG&E, it would then abandon 1-1 the Pump Station and remove it from public utility service.

- Response E-11 The commenter states that the word "city" should be capitalized when using "City of X." When referring to a city as a general location, the word "city" is generally not capitalized. However, when referring to a city as a government body, the word "City" is generally capitalized. This grammatical rule was used during the preparation of the MND.
- Response E-12 In response to the comment, the second paragraph on page 5 of MND Appendix C is changed to read:

Parties may also seek review by the Commission through existing procedures specified in the Commission's Rules of Practice and Procedure for formal and expedited <u>dispute resolution</u>, <u>although a good faith effort should first be made to use the foregoing procedure</u>.



DEC 2 7 2004

50 FREMONT STREET SAN FRANCISCO, CA 94105-2228 415.983.1000 F: 415.983.1200 MAILING ADDRESS: P. O. BOX 7880 SAN FRANCISCO, CA 94120-7880

December 27, 2004

L. Elizabeth Strahlstrom Phone: 415.983.1240 lstrahlstrom@pillsburywinthrop.com

#### Hand-Delivered

Ms. Heidi Vonblum Environmental Science Associates 225 Bush Street, Suite 1700 San Francisco, CA 94104

Re: Comments on the Draft Mitigated Negative Declaration (Revised) for PG&E's Richmond-to-Pittsburg Pipeline Divestiture

Dear Ms. Vonblum:

We submit these comments on behalf of Chevron U.S.A. Inc. ("Chevron") regarding the draft Mitigated Negative Declaration (the "MND"), published November 24, 2004, for PG&E's application to sell its Richmond-to-Pittsburg Fuel Oil Pipeline (the "Pipeline") and the Hercules Pumping Station (the "Pumping Station") to the San Pablo Bay Pipeline Company ("SPBPC"), and the separate application by SPBPC requesting authority to own and operate the Pipeline as a common carrier pipeline corporation. 1

If the Commission approves the Application, the Pipeline will be used to transport crude oil, black oils, and refined petroleum products and the Pumping Station site will be developed for residential and commercial purposes. For the reasons set forth in these comments, the Commission is required to prepare an environmental impact report ("EIR") prior to considering the Application, rather than the MND, in order to comply with the California Environmental Quality Act ("CEQA"), Public Resources Code section 21000 et seq.

F-2

PG&E's Application (No. A.00-05-035) seeks authority under Public Utilities Code Section 851 from the California Public Utilities Commission (the "Commission" or "CPUC"), to sell the Pipeline and Pumping Station to SPBPC. In a separate application (A.00-12-008) (also analyzed as part of this project), SPBPC seeks authority from the CPUC to own and operate the Pipeline as a common carrier pipeline corporation and to amend the Certificate of Public Convenience and Necessity ("CPCN") to restrict the products that could be transported in the Pipeline to crude oil, black oils, and refined petroleum products. MND, p. 1-1. The consolidated applications are referred to herein as the "Application," and PG&E and SPBPC are referred to as the "Applicants."

### PILLSBURY WINTHROP...

Ms. Heidi Vonblum December 27, 2004 Page 2

There are a number of significant CEQA deficiencies associated with the MND. First, the Pipeline originates on property not owned by the Applicants and cannot be operated without the construction of tie-ins and new pumping station(s). However, the Application does not explain how the Pipeline will operate without these critical components, and the MND similarly fails to include them in the project description. As a result, there is no environmental analysis of any potential impacts associated with the origin of any materials to be placed in the Pipeline for transport to Pittsburg. Second, the MND improperly defers analysis of project impacts in a number of areas to future studies. However, these impacts must be studied in a current EIR prepared before the Commission may act on the Application, not deferred to a time after the Commission has approved the project.

F-3

F-4

Third, the MND improperly treats PG&E's prior operation of the Pipeline to transport fuel oil as the "baseline" under CEQA for the purposes of assessing environmental impacts, even though the Pipeline has been out of operation since 1982.

F-5

As a result of these and other deficiencies discussed below, the MND violates CEQA by failing to adequately address and mitigate the potentially significant environmental impacts of this project. Rather than demonstrating that the project will not result in any potentially significant environmental effects, the MND provides substantial evidence to support a fair argument that the project may result in significant impacts. Accordingly, the Commission is required to prepare and certify an EIR before considering the Application.

F-6

#### I. Background Information.

The Pipeline was originally certified in 1975 by the Commission (Decision No. 84448) as part of PG&E's electrical system. Its purpose at the time it was certified, built, and operated was to transport fuel oil from Chevron's Richmond Refinery to PG&E's Pittsburg and Contra Costa power plants. When PG&E ceased using fuel oil on a regular basis for its power plants, PG&E discontinued regular operation of the Pipeline. In the 29 years since it was initially certified, the Pipeline was used to transport fuel oil to power plants or was not in use at all. Regular use of the Pipeline ceased in 1982.

F-7

On December 12, 2000, PG&E filed an application under Public Utilities Code Section 851 to sell the Pipeline and Pumping Station to SPBPC, who in a separate application requested authority to "own and operate" the Pipeline pursuant to Public Utilities Code Sections 216 and 228. The consolidated application included a Proponent's Environmental Analysis ("PEA") which assumed that the Pipeline would continue to be

Ms. Heidi Vonblum December 27, 2004 Page 3

used for the same purpose for which it had historically and exclusively been used: the transportation of fuel oil. The Santa Clara Valley Housing Group, Inc. ("SCVHG") protested the Application due to the adverse effects that the operation of the Pumping Station would have upon its plans to develop adjacent property for residential and commercial uses.

The Application was amended in 2002 to request use of the Pipeline to transport all products allegedly permitted under the 1975 CPCN.<sup>2</sup> The 2002 proposal eliminated the Pumping Station, yet provided no information as to how SPBPC proposed to pump oil in and out of the pipeline. The 2002 proposal also provided for SCVHG's brief ownership of SPBPC in order to (1) transfer the Pumping Station property to itself or an affiliate for remediation and residential and commercial development, and (2) transfer its ownership interest in SPBPC to Shell.

On June 24, 2004, Chevron filed a Protest to the Application, on the ground that it failed to disclose how the Pipeline can be operated as a public utility in its current configuration, without a pumping station or tie-ins. The Protest also pointed out that the Commission's existing CEQA documentation, a "final" MND prepared in 2002 but not adopted (the "2002 MND"), failed to analyze the project as a whole or to consider SPBPC's proposed expanded use of the Pipeline beyond transporting fuel oil.

F-7 cont.

Following Chevron's Protest, in September, 2004, the Application was amended again. Instead of claiming that the proposed use of the Pipeline was permitted by the 1975 CPCN, the Application now concedes that the proposed use requires authorization for the "more expansive use of the Pipeline for the transport of crude oil, black oils, and refined petroleum products." MND at p. 1-3.

The Commission has prepared the MND to analyze the potential environmental effects of the project as proposed in the Application. The MND states that its focus is upon "the potential environmental impacts associated with SPBPC's future operation and maintenance of the Pipeline and the reconstruction of a 5,500-foot replacement pipeline segment to replace an isolated 4,000-foot pipeline section in Martinez, California." MND at p. S-1. However, like the 2002 MND, this document considers only pieces of

The Applicants relied upon a faulty "baseline" premised on the 1975 CPCN which allegedly permitted the Pipeline's use for the transport of "oil, petroleum and products thereof." Applicants reasoned that the change in ownership and operation would not result in any new environmental impacts requiring an EIR. In its Protest, Chevron pointed out that this 30-year old approval could serve as the baseline for CEQA purposes if it actually represented the existing environment, a requirement that is not met here.

### PILLSBURY WINTHROPUS

Ms. Heidi Vonblum December 27, 2004 Page 4

the project, and does so in vague terms without an adequate assessment of the existing environment and the project's reasonably foreseeable impacts. The MND also acknowledges that the Application will result in demolition of the existing Hercules Pumping Station and its development by one of the Applicants for residential or commercial use, yet fails to conduct even a general level CEQA analysis of this "part" of the project.

F-7 cont.

#### II. The MND Improperly Relies Upon an Inadequate Project Description.

The courts have held that "an accurate, stable and finite project description is the sin qua non of an informative and legally sufficient [CEQA document]." County of Inyo v. City of Los Angeles, 71 Cal. App. 3d 185, 193 (1977). The MND does not provide an adequate description of the future operation of the Pipeline or the construction of the new 5,500-foot segment. It fails to analyze key project components such as tie-ins along the pipeline route and "future pumping station(s)" required for the Pipeline's operation. MND at p. 1-19. The MND dismisses these features as "speculative" and defers their review under CEQA to an unspecified future date. The MND also fails to analyze at even a general level the effects of abandoning the Pumping Station though the future activities are described in adequate detail to allow some level of analysis at this time. MND at p. 1-20 - 1-23.

F-8

To facilitate the Commission's analysis of the environmental impacts associated with the Application,<sup>3</sup> the Applicants are required to provide the Commission with a description of the entire project to ensure that environmental review will consider the impacts of <u>all</u> project components. The First Amended Application describes a complicated series of transactions by which the Pipeline would be transferred to and owned and operated by Shell, and the Pumping Station property would be removed from Pipeline use and remediated for residential and commercial development. However, the Application provides little detail about these actions.<sup>4</sup> As a result, the MND's project description is inadequate for CEQA purposes due to the Applicants' failure to provide sufficient detail.

F-9

(... continued)

In reviewing a proposed sale under Public Utilities Code Section 851, the Commission is required to focus on "the usefulness of the property to the provision of utility service, the ratemaking treatment afforded the transaction, and the environmental consequences of the sale."

Rule 35 requires an application under Public Utilities Code Sections 851 through 854 to contain information sufficient to demonstrate (1) the character of the business performed and the territory served by each applicant; (2) a description of the property involved in the transaction, including any franchises,

Ms. Heidi Vonblum December 27, 2004 Page 5

#### A. Future Pipeline "Tie-Ins" and "Pumping Station(s)."

Presently, the Pipeline originates on Chevron's Richmond Refinery property unconnected to any supply source, and terminates at a location with no connected customers. The Applicants also propose dismantling the Hercules Pumping Station and adjacent fuel storage tanks. As a result, some form of "tie-ins" will be needed in order to place product into the Pipeline at its origin, yet no analysis is provided in the Application of how, where or with what environmental consequences these facilities may be developed. The MND obliquely references "future tie-in points and future pumping station(s)" that would be needed for either full or partial operation of the Pipeline, but does not include them as part of the project and therefore avoids any associated environmental effects. MND at p. 1-19.

According to the MND, "[t]ransport of product through the entire length of the Pipeline is currently not possible due to the 4,000-foot gap that exists in the Pipeline. It is said that prior to replacement of the 4,000-foot gap, segments of the Pipeline may be used by SPBPC to transport product between future tie-in points and future pumping station(s)." MND, pp. 1-18 – 1-19. While it is clear that approval of the Application will lead to construction of the tie-ins needed by Shell to "own and operate" the Pipeline, the MND excludes them from the project on the ground that their locations are "speculative." No effort is made to describe their possible size, number and operational characteristics.

F-10

However, the locations of the tie-ins are not too speculative to warrant review under CEQA. The need for the tie-ins and their probable location were identified in the 2002 MND, which stated that "the initial design of the pipeline anticipated future tie-ins by installing connection amenities for access to ship transportation at some of the refineries located along the shoreline between Richmond and Antioch." 2002 MND at p. 5-12. The 2002 MND noted the presence of such amenities on the "Hercules to Pittsburg section of the pipeline...adjacent to Tosco's Rodeo refinery," as well as amenities located "at the Shore Terminal Tank Farm facility in Martinez." 2002 MND at p. 5-12. It appears that the 2002 MND assumed that the tie-ins would be constructed at these locations, and that the Hercules Pumping Station would also be used. Id. Based upon this, the 2002 MND deferred environmental review of the pipeline tie-ins. With the removal of the Pumping Station, the location and description of the pipeline tie-ins is

<sup>(...</sup> continued)

permits, or operative rights and; (3) detailed reasons upon the part of each applicant for entering into the proposed transaction and all facts warranting the same.

### PILLSBURY WINTHROP...

Ms. Heidi Vonblum December 27, 2004 Page 6

even more critical to an understanding of the project the Applicants propose and the facilities it will require.

F-10 cont.

In addition, the MND does not describe any new proposed pumping facilities or explain how the Pipeline can be operated in the absence of those facilities. The MND acknowledges the need for "future pumping station(s)", stating that "In the future to return the Pipeline to full operation, SPBPC would need to locate and install a new pump station, as explained in Section 1, Project Description." MND at p. 2.C-4. Claiming that "[i]t is not known at this time where or when this new installation would occur," the MND excludes this critical component from its analysis. MND, pp. 2.C-4, 2.G-7. The MND could estimate the anticipated size of each pumping station based upon the existing Pumping Station as well as others utilized in the industry, from which potential impacts could be determined. It is no answer that the Commission will conduct environmental review of whatever new pumping facilities or tie-in connections it ultimately decides to allow; the reasonably foreseeable impacts of the Commission's approval of the entire project must be addressed at this time. CEQA Guidelines, § 15144. "CEQA places the burden of environmental investigation on government rather than the public." Sundstrom v. County of Mendocino, 202 Cal. App. 3d 296, 311 (1988).

F-11

As a result of the MND's deficient project description, potentially significant impacts on the 5,500-foot pipeline construction route, the points of product origin and delivery, and the sites of the future pumping station(s) are ignored, in violation of the CEQA requirement for a stable and complete project description.

F-12

B. Conversion of the Hercules Pumping Station to Residential and Commercial Use.

Once the Commission authorizes PG&E's sale of the assets, "but prior to the actual sale by PG&E," a complicated series of transactions will ensue with the end goal of giving sole ownership of the Pumping Station to SCVHG and ownership of the Pipeline to Shell. MND at p. 1-1. The MND states that "SCVHG would demolish the Pump Station and likely remediate the land on which the Pump Station is located in order to reuse it for residential and/or commercial uses. Any action proposed for the Pumping Station property by the SCVHG would be subject to a separate environmental review by the City of Hercules." MND at p. 1-2. The MND found that "[i]t would be speculative to

The Pipeline ultimately would be owned and operated by SPBPC, which would, pursuant to A.00-12-008, be operated as a subsidiary of Shell. MND at p. 1-2.

### PILLSBURY WINTHROP...

Ms. Heidi Vonblum December 27, 2004 Page 7

determine the density and configuration of any future development on the property and therefore, it would be speculative to analyze the environmental impacts that could result from the unknown potential future development of the Pump Station property." MND at p. 1-2.

As part of this project, the Pumping Station property will be severed from Pipeline operation for remediation and residential/commercial development. Even if SCVHG has not yet submitted an application the City of Hercules detailing the precise "density and configuration" of the residential/commercial project, the MND could readily analyze a residential - commercial mixed use project in general terms.

F-13 cont.

CEQA does not allow this type of piecemeal review of environmental impacts, but requires an analysis at the earliest possible time, when a CEQA document can serve as an informational and planning document which alerts decisionmakers and the public to environmental impacts when mitigation measures can still be imposed and alternatives considered. The project analyzed in the MND must include all key components, notwithstanding their characterization by the MND as "speculative," or the fact that a more detailed environmental review would occur at some point in the future.

In Laurel Heights Improvement Ass'n v. Regents of the Univ. of Cal., 47 Cal. 3d 376 (1988), the California Supreme Court rejected the Regents' claim that its EIR need not analyze the anticipated but unapproved future use and expansion of a medical research facility. Id. at 397. Despite the Regents' claimed lack of precise plans, the Court held that there was "telling evidence" that at the time the Regents prepared the EIR, they "had either made decisions or formulated reasonably definite proposals as to future uses of the building." Id. at 398. "The fact that precision may not be possible. . . does not mean that no analysis is required. Drafting an EIR involves some degree of forecasting. While foreseeing the unforeseeable is not possible, an agency must use its best efforts to find out and disclose all that it reasonably can." Id. at 398.

The MND states that "As of the publication date of this document, no application or plans have been submitted to the City of Hercules for development of the Pump Station property, which is currently zoned for industrial land uses. The specific future use of each portion of the property is unclear at this time as it could be used for industrial purposes as currently zoned, or it could be used for residential or commercial purposes, or a combination of both, if the zoning and General Plan designations are amended." MND at p. S-3.

F-15

### PILLSBURY WINTHROPLE

Ms. Heidi Vonblum December 27, 2004 Page 8

Moreover, regardless of the specific project developed on the Pumping Station property. its remediation will occur once the pumping facilities are dismantled. MND at p. 2.G-7. The MND indicates that the remediation and future development would be the subject of a future environmental review by the City of Hercules. Id. The sale of property which requires remediation has been deemed a project subject to CEQA whose effects must be considered at the time of the transfer, and not at some future date. In McOueen v. Board of Directors of the Midpeninsula Regional Open Space District, 202 Cal. App. 3d 1136, 1143 (1988), an open space district sought to defer CEOA review of its remediation and management of surplus federal property until after it had acquired the property. In treating the acquisition as exempt, the lead agency described the project in terms of the transfer of title rather than the acquisition of property which would be subject to a remediation plan due to its contaminated state. The court rejected this approach, explaining that, "An accurate project description is necessary for an intelligent evaluation of the potential environmental effects of a proposed activity. . . . A project is the 'whole of the action, which has a potential for resulting in a physical change in the environment, directly or ultimately,' including 'the activity which is begin approved and which may be subject to several discretionary approvals by governmental agencies. . . . Project is given a broad interpretation in order to maximize protection for the environment." Id. at 1143. Laurel Heights and McQueen confirm that the MND cannot completely ignore the impacts of transferring the contaminated Pumping Station property whose interim use could result in potentially significant environmental impacts, even if the ultimate use is not yet precisely known.

C. Fitness of Existing Pipeline for Expanded Use.

In addition to omitting key components required for the Pipeline to operate, the MND also fails to provide adequate information to determine whether its design can accommodate the wider range of products it will be used to transport. The record makes clear that the Pipeline was designed to transport fuel oil possessing specific characteristics. See 2002 MND, Responses to Comments, Response No. M22. The Pipeline "[was] constructed specifically to transport fuel oil and would require significant modification to be used for other purposes." 2002 MND at p. 1-19. The MND indicates that, "Some of the petroleum products that SPBPC has indicated could be transported in the Pipeline are more volatile than fuel oil," such as gasoline and some jet fuels. MND at p. 2.G-7. The MND briefly describes pipeline maintenance, but does not provide enough information to assess whether the Pipeline is adequate and safe for the proposed uses.

The MND also does not explain how SPBPC would gain access to property needed to conduct diagnostic and maintenance activities, such as the "smart pig" launcher/receiver

F-17

Ms. Heidi Vonblum December 27, 2004 Page 9

at Richmond located on Chevron's property, or which refinery would have to furnish the water treatment facility needed to facilitate the maintenance process. These project components have impacts which must be identified, analyzed and mitigated in accordance with CEOA.

F-17 cont.

According to the MND, it is only *after* the Commission approves the Application and ownership of the Pipeline is transferred to SPBPC that SPBPC would undertake the evaluation and analysis required to "determine how to adapt and use the Pipeline and which product(s) would be transported through the Pipeline." MND at p. 1-21. This process would involve the following steps:

- 1) Identification of potential uses for the Pipeline;
- 2) Selection of an engineering team to work on technical issues:
- 3) Collection of data to analyze the physical status of the assets;
- 4) Collection of data to evaluate the potential markets of possible uses;
- 5) Evaluation of the technical feasibility of each option;

6) Design of technical modifications to the Pipeline required for each option;

- 7) Estimation of costs to build and operate the complete system for each option;
- 8) Identification of potential customers for each option;
- 9) Evaluation of required tariffs or other fees required for the economic feasibility of each option, . . .
- 12) Comparison of the overall technical, economic, and commercial feasibility of all the options considered; and
- Adoption of a decision on the proposed use for the Pipeline. MND at pp. 1-21-1-22.

Ms. Heidi Vonblum December 27, 2004 Page 10

This exercise would be undertaken with the "oversight" of the State Fire Marshal and would occur "prior to returning the Pipeline to active operations." MND at p. 1-21. However, the MND does not describe any subsequent permit which would be required at the time SPBPC "adopts a decision on the proposed use for the Pipeline." As described in the MND, this decision would be made without input from the public, the Commission or other regulatory agencies with jurisdiction over potentially impacted resources. The process described by the MND is the type of analysis which should occur before the Commission approves the Application for SPBPC to "own and operate" the Pipeline.

F-19

### III. The MND Underestimates the Project's Impacts.

The MND claims to "focus" on the significant environmental impacts resulting from construction of the new 5,500 foot pipeline segment and the expanded use of the Pipeline for a broader array of products. However, the MND conducts only a cursory examination of the impacts of these project components.

F-20

As an initial matter, the MND assumes that the "baseline" for CEQA purposes constitutes the existing pipeline and its impacts. MND at p. 1-3. Under CEQA, the "baseline" is the existing physical environmental conditions at the time of the initial assessment of the project. CEQA Guidelines § 15125. While some leeway is allowed for unusual conditions, Section 15125 cannot be stretched to mean a pipeline which has not been operated for over 20 years. In this case, the relevant "baseline" for Pipeline operation does not include its use for the transport of "crude oil, black oils, and refined petroleum products" as the MND suggests. MND at p. 1-3. These uses never occurred, have not been permitted, and must be evaluated as a new project in an environment in which no pipeline currently operates. To the extent that any of the potential impacts have been reduced by taking "credit" for an existing baseline based on pipelines operations over twenty years ago, that is inconsistent with CEQA. The project must be assessed at this time without regard to any baseline associated with those older operations.

The Pipeline has not been permitted for the uses proposed by SPBPC. The MND assumes that the Pipeline "has the capability to transport and was granted a license per its 1975 CPCN to transport 'oil, petroleum, and products thereof' (Decision No. 84448 [May 20, 1975])." MND at p. 1-21. However, Decision No. 84448 does not contain the phrase "oil, petroleum and products thereof" such that the MND can now claim that the Pipeline was somehow certified for this use.



Ms. Heidi Vonblum December 27, 2004 Page 11

#### A. Biological Resources.

The Commission's approval of the Application will lead to the construction of a 5,500-foot pipeline segment across sensitive habitat, streambeds and wetlands, and the development and construction of pipeline tie-ins and pumping station(s) to allow the pipeline to operate. The approval also will result in potentially significant biological impacts arising from the expanded use of the Pipeline for an array of fuel oil products never before permitted or transported by PG&E.

F-22

The MND's analysis of impacts to biological resources is deficient due to the deferred assessment of the existing environment. Before adopting a negative declaration or certifying an EIR, a lead agency is required to "find out and disclose all that it reasonably can." CEQA Guidelines, § 15144. Knowledge of a project's environmental setting is critical to the assessment of its potential impacts. A CEOA document must include a description of the environment in the vicinity of the project, as it exists before the commencement of the project, from both a local and a regional perspective. CEQA Guidelines, §15125; see also Environmental Planning and Info. Council v. County of El Dorado, 131 Cal. App. 3d 350, 354 (1982). The description of a project's environmental setting plays a crucial part in the subsequent analysis in a CEOA document because it provides the "baseline physical conditions by which a lead agency determines whether an impact is significant." CEQA Guidelines, §15125(a). Without a determination and description of the existing physical conditions, the lead agency cannot undertake a meaningful assessment of the environmental impacts of the proposed project. Save Our Peninsula Committee v. Monterey County Board of Supervisors, 87 Cal. App. 4th 99, 119 (2001).

F-23

The MND does not include any analysis or evaluation of the existing environment which would be necessary to evaluate and mitigate the Project's impacts. Deferring the preparation of required studies and surveys until after Project approval renders the MND useless as an informational and planning document, and defeats CEQA's purpose of alerting decisionmakers and the public to environmental impacts when mitigation measures can still be imposed and alternatives considered. The MND's failure to adequately assess the existing biological resources of the project's environmental setting undercuts the legitimacy of its impact analysis.



Ms. Heidi Vonblum December 27, 2004 Page 12

#### 1. Operation of the "Existing" Pipeline.

The MND acknowledges that "the pipeline corridor passes through substantial areas of federally protected wetlands with habitat for special-status species," but finds that its operation would not alter biological resources in those areas because it would not require removal, filling, or hydrological interruption, or other actions affecting those wetlands and the plant and wildlife species within them." MND at p. 2.D-9. This conclusion ignores the fact that future tie-ins, valve stations and pumping stations will be required in order to operate the Pipeline. The impacts of siting this infrastructure along the pipeline corridor must be evaluated as part of the Application.

F-25

Based upon "historical information" regarding hazardous liquid pipelines over a 10-year period, the MND concludes that the estimated accident rate for portions of the pipeline near sensitive receptors (which is about half the length of the Pipeline) would be one incident every 10.8 years. MND at p. 2.G-10. The MND states that an accidental spill along the Pipeline corridor "would have the potential to adversely impact biological resources through hazardous materials contamination of Alhambra Creek and other wetland and water resources." MND at p. 2.D-15. An accidental pipeline spill could contaminate these valuable habitat areas, which could result in wetland habitat loss and degradation, loss of wildlife breeding success, and direct mortality of special status species. MND at pp. 2.D-10, 2.D-15 - 2.D-18. However, the MND concludes that operation of the Pipeline along the entire "pipeline corridor" will not result in any significant impacts on biological resources due to an accidental pipeline spill. This conclusion is not based upon substantial evidence.

F-26

The MND relies upon the installation of "block valves" on the part of the 5,500-foot replacement pipeline segment where it crosses over watercourses to mitigate this potential impact, yet no information is provided to demonstrate their ability to prevent significant impacts resulting from accidental spills. MND at pp. 2.G-10, 2.G-11. An EIR must propose mitigation measures that are designed to minimize the project's significant impacts by substantially reducing or avoiding them. Pub. Res. Code §§ 21002, 21100. A lead agency may not rely upon vague, incomplete, or untested mitigation measures. A CEQA document is inadequate if suggested mitigation measures are so undefined that it is impossible to evaluate their effectiveness. 8

San Franciscans for Reasonable Growth v. City & County of San Francisco, 151 Cal. App. 3d (1989) (requirement that fee of undetermined amount be paid for unspecified transit funding mechanism is (... continued)

Ms. Heidi Vonblum December 27, 2004 Page 13

The MND also relies upon a 30-year old leak detection system and what it deems "frequent testing" of the existing pipeline as a basis for concluding that the pipeline appears "safe to operate." MND at p. 2.D-10. However, pipeline maintenance that occurs only once every five years cannot be deemed "frequent." The viability of the original leak detection system has not been evaluated. The MND also concedes that it is unknown whether "the Pipeline material is chemically compatible with the petroleum products to be transported," since the requisite pipeline testing has yet to occur. MND, p. 1-18. No additional mitigation is imposed, yet the MND concludes that the potential impact is less than significant. The MND must analyze potential impacts to biological resources from the standpoint of a non-operational pipeline whose safety and ability to transport the products SPBPC proposes has not been evaluated.

F-28

#### 2. 5,500-Foot Replacement Pipeline Segment.

The construction of the 5,500-foot replacement pipeline segment would cross two creeks which provide habitat for numerous special status and sensitive species. MND at p. 1-23. The MND describes the proposed construction methods SPBPC would use to cross the creeks and acknowledges that "the likelihood of impacts to species or habitat exists." MND at p. 2.D-11. "Restoration activities have increased native marsh vegetation and habitat within Alhambra Creek," and "special status species may be found at the project area." MND at p. 2.D-11. Without substantial evidence, the MND concludes that "the extent of the effect would not likely be substantial." MND at p. 2.D-11. This conclusion appears to be based upon a series of measures which are set up to quantify the impact they are supposed to mitigate, and then mitigate "to the extent feasible" the project's impacts on biological resources.

F-29

### For example, Mitigation Measure 2.D-1 states:

"Prior to commencing construction of the 5,500-foot replacement pipeline segment, SPBPC shall perform a pre-construction survey at the project site to determine whether these Special-Status Species are present. If Special-Status Species are present and a potential impact is unavoidable, SPBPC

F-30

#### (... continued)

inadequate mitigation measure); <u>Kings County Farm Bureau v. City of Hanford</u>, 221 Cal. App. 3d 692, 727 (1990) (EIR was inadequate in part because it found groundwater impacts to be insignificant on the basis of a mitigation agreement that called for purchases of replacement groundwater supplies without specifying whether water was available); <u>Citizens for Quality Growth v. City of Mt. Shasta</u>, 198 Cal. App. 3d 433, 442 (1998).

### PILLSBURY WINTHROPUS

Ms. Heidi Vonblum December 27, 2004 Page 14

shall develop a Special-Status Species Protection Plan to prevent significant impacts to Special-Status Species and provide the Plan to CPUC staff as well as the applicable regulatory agencies. (i.e. USFWS, CDFG, Corps, RWQCB, etc.) for review and approval."

F-30 cont.

The "Special-Status Species Protection Plan" required by Mitigation Measure 2.D-1 must include requirement that "SPBPC and/or its contractors shall minimize disturbance to sensitive habitat at Alhambra Creek, the unnamed drainage, and associated wetlands through trenchless construction techniques or other techniques approved by the applicable governmental agencies." Yet, the MND makes it clear that SPBPC need only avoid impacts to "wetland and riparian habitat" to the "extent feasible." If wetland vegetation cannot be avoided and must be removed during construction, a preconstruction survey is required to determine which special-status plant species' habitat may be impacted. Project construction "shall avoid" special status plant species, but "in the event that it is infeasible to avoid, then SPBPC shall compensate for the loss of special-status plant species and their habitat at a 2:1 ratio within the project vicinity. . . ." MND at pp. 2.D-13 – 2.D-14. There is no indication that compensating at a 2:1 ratio would adequately mitigate adverse impacts to special status plant species. Agencies with jurisdiction over these resources may determine that different or greater mitigation is required.

F-31

There also is no requirement that SPBPC must change its proposed pipeline route to avoid impacts to Special-Status Species that are detected by the "pre-construction surveys" required by Mitigation Measure 2.D-1. Given that the extent of the existing biological resources is unknown and that impacts need only avoid "to the extent feasible," there is no basis for the MND to conclude that all potential impacts to these resources will be mitigated to a less than significant level. The fact that the 5,500-foot pipeline route traverses numerous sensitive resources which have yet to be quantified more than supports a fair argument that the project may result in a significant impact.

F-32

The MND also acknowledges that the Project may result in a significant adverse impact to jurisdictional wetlands. According to the MND, "Jurisdictional wetland habitat adjacent to the east side of Alhambra Creek within the revegetation area may be located within the construction corridor and may be impacted during construction." MND at p.

The plan is required to contain the following measure: "SPBPC shall install flagging and/or fencing to protect wetland and riparian habitat within the project area to exclude construction equipment and prevent impacts to the area through avoidance to the extent feasible." MND at p. ES-5.

### PILLSBURY WINTHROP...

Ms. Heidi Vonblum December 27, 2004 Page 15

2.D-16. Without the benefit of a wetland delineation, the MND nonetheless concludes that these disturbances would be "relatively short duration" and therefore are not significant. <u>Id</u>. This finding is based upon mitigation measures which do not require the project to avoid wetlands.

F-33 cont.

For example, Mitigation Measure 2.D-2 states that SPBPC "shall avoid disturbance to or fill of potential jurisdictional wetlands in the project area to the extent feasible as determined by CPUC staff by using trenchless construction technique for the crossings of Alhambra Creek and the unnamed drainage. . . ." MND, at p. 2.D-17. Mitigation Measure 2.D-2c provides that "if it is infeasible to avoid filling and excavating potentially jurisdictional wetlands, then SPBPC shall conduct a formal wetland delineation and have it verified by the U.S. Army Corps of Engineers. . . . If the Corps and/or CDFG determine that potentially affected water-associated features are jurisdictional, then SPBPC shall obtain appropriate wetland permits. . . ." MND at p. 8. Since it is known at this time that the project may impact jurisdictional wetlands, a wetland delineation is required now, so that the project's potential impacts can be analyzed and all feasible mitigation can be required before the Commission takes action on the Application.

F-34

The MND also fails to determine whether construction of the 5,500-foot pipeline segment will impact habitat for the California clapper rail, California black rail, and/or California red-legged frog. Instead of finding out now whether the Project will significantly impact these species, the MND states that "if construction activities occur within wetland or riparian habitat with the potential to support" these species, prior to construction, surveys shall be performed to determine their presence or absence within the project area. MND at p. 2.D-14. If the species will be impacted, then SPBPC is required to consult with the USFWS, prepare a Biological Assessment and Biological Opinion as required by the federal Endangered Species Act. MND, at p. 2.D-14.

F-35

The time to conduct these studies is now, prior to project approval, so that impacts to these sensitive species can be avoided through project redesign and the imposition of concrete mitigation measures. The MND improperly defers the analysis of the existing environment and the project's impacts to some future date, after project approval, in violation of CEQA. As a result, the decision-maker and public do not know the extent to which the project's 5,500-foot pipeline route will destroy wetland resources or adversely impact sensitive drainages such as Alhambra Creek and the "unnamed drainage." The MND finds that all potential impacts upon the yet-to-be-quantified biological resources can be mitigated to insignificance. This finding is not supported by substantial evidence.

Ms. Heidi Vonblum December 27, 2004 Page 16

#### B. Geology and Soils.

The MND indicates that the existing Pipeline may not withstand future seismic events because the amount of "pipeline distortion from historical creep is unknown." MND at p. 2.F-8. Portions of the Pipeline are located with an Alquist-Priolo Earthquake Fault Zone, and such areas are "subject to displacement." MND at p. 2.F-6. The Pipeline also crosses the Hayward and Concord-green Valley faults, and could be subject to an overall horizontal displacement of approximately 5 feet in the event of an earthquake. The MND describes how the Pipeline was originally designed to withstand "dynamic loads from lateral offset of the faults," but contains no information regarding the Pipeline's current seismic fitness. MND at p. 2.F-7. There has been no geological evaluation to determine the Pipeline's condition and the extent to which it has been affected by previous seismic events. Again, the MND proposes that such an evaluation occur in the future rather than as part of the current CEQA review process, with no provision for public review or comment on the evaluation or its findings regarding the Pipeline's suitability to withstand a major seismic event. MND at p. 2.F-8. Before the Commission approves the Application, the fitness of the 30-year old pipeline for the proposed expanded uses must be evaluated and assured.

F-37

The MND states that the 5,500-foot replacement pipeline segment would be located in an area "subject to strong seismic ground shaking." MND at p. 2.F-9. "Seismic ground shaking is unavoidable but appropriate site evaluation, engineering analysis, and structural design. . . . could reduce the potential for damage caused by earthquakes." MND at pp. 2.F-9 – 2.F-10. The MND contains no information about the seismic hazards present in the 5,500-foot pipeline replacement route project area. The critical site evaluation and engineering analysis would be deferred until some future date, after the Commission has already approved the Project. The MND requires only that it occur at some time "prior to the commencement of construction activities." MND at p. 2.F-10. The potential for damage to the 5,500-foot pipeline replacement segment due to liquefaction and expansive soils is improperly found less than significant on the basis that the required site evaluation and engineering analysis would occur in the future. MND at pp. 2.F-10 to 2.F-13.

F-38

#### C. Hazards and Hazardous Materials.

The MND fails to adequately assess the presence of hazardous materials in the project area, particularly in the route of the 5,500-foot replacement segment where construction activities could potentially encounter contaminated soil and/or groundwater. A Phase I environmental assessment has not yet be done, despite the MND's acknowledgement of

### PILLSBURY WINTHROP...

Ms. Heidi Vonblum December 27, 2004 Page 17

the that construction activities will occur in areas known to have hazardous substances. MND at p. 2.G-13. Instead, the MND requires that SPBPC conduct a Phase I environmental assessment along the length of the 5,500-foot replacement route at some time "prior to the commencement of construction activities." There is no evidence to indicate that this assessment would occur at a point where the route could be altered to avoid disturbing contaminated soils and/or groundwater, or that the impacts to workers and the general public resulting from exposure to impacted materials could be mitigated. MND at p. 15.

F-39 cont.

The MND also concedes that the assessment of the potential for accidental leaks and spills to the environment that could result from the Pipeline's operation does not consider other future pipeline infrastructure that would be needed to move product through the Pipeline, such as a future pump station. MND at p. 2.G-10. An EIR must be prepared to consider these project components and the potential hazards associated with them.

F-40

#### D. Aesthetics.

The MND fails to assess the project's significant impacts on aesthetic resources resulting from, among other things, construction of the 5,500-foot pipeline route. Once again, the MND relies upon future mitigation to both assess and mitigate potentially significant impacts to aesthetic resources. As mitigation of the unquantified aesthetic impacts, Mitigation Measure 2.A-1a states that "prior to commencing construction activities, SPPC shall coordinate construction activities that would affect parklands and trail systems with [East Bay Regional Park District] EBRPD and the City of Martinez," by submitting an "aesthetic resources plan." This plan will "address the potential for construction activities to have impacts on aesthetic resources, including specific measures that will be taken to restore such resources to pre-construction conditions. ..."

F-41

The sort of analysis required by the aesthetics resources plan should occur as part of the current CEQA review process, and before project approval, so that the construction route can be designed in a manner protective of aesthetic resources. The construction route is now known, and no reason exists why the impacts to aesthetic resources cannot be assessed now. Under the MND, the analysis required by this plan need not occur until immediately prior to commencing construction, and therefore, aesthetic impacts need not be taken into account when the final route is designed. There is no requirement that the SPBPC design its construction route or activities in a manner which minimizes aesthetic resource impacts, or any indication that it can be required to alter its plans if either the EBRPD or the City of Martinez determine that the potential impacts to resources in their jurisdictions require alterations.

### PILLSBURY WINTHROPUS

Ms. Heidi Vonblum December 27, 2004 Page 18

There is also no evidence to support a finding that all impacts can be mitigated. The plan is supposed to contain "specific measures" to ensure that the numerous "above-ground valve stations" are "appropriate shielded" from view. However, the MND does not describe the "new above-ground valve stations" in terms of their size, likely locations, or operational characteristics. As such, it is not possible to determine that their impacts on aesthetic resources can be mitigated simply be placing them behind trees and bushes as the MND concludes. MND at p. 2.A-6. Instead of engaging in required analysis, the project proponent has deferred its obligation to assess and mitigate the impacts it may create to some future date. Deferral of mitigation is inappropriate where a project proponent can incorporate measures into the design stage and ensure mitigation of these identified impacts. See CEQA Guidelines, §15126.4(a)(1)(B) (formulation of mitigation measures should not be deferred). The MND improperly relies upon speculative mitigation measures which incredibly are found to mitigate all significant impacts, including those which have yet to be identified, all in violation of CEQA.

F-43

#### E. Air Quality.

The MND purports to discuss air quality impacts resulting from the construction of the new 5,500-foot replacement pipeline segment and the operation of the Pipeline. The MND improperly omits analysis of the demolition of the Hercules Pumping Station and the construction and operation of the replacement pumping station which is required for the Pipeline to operate.

F-44

#### 1. Operation of "Existing" Pipeline.

The air quality impact analysis concludes that "Operation of the Pipeline with the same or similar products that it had been historically used for would not result in significant air emissions." MND at p. 2.C-3. The MND does not actually state what air emissions are associated with the "historic" operations. The MND's reliance upon an inaccurate baseline is misleading. The Pipeline's "historic" use consisted of limited use for the transport of fuel oil, a very different product from those SPBPC now proposes to transport through the Pipeline. This limited use also has not occurred since 1982. Thus, the actual "baseline" or existing setting does not include the operation of the Pipeline in any capacity. The impacts associated with a conversion of the Pipeline to the expanded and never-permitted uses now proposed requires a full CEQA review. The traffic-related air emissions associated with the placement of product into and out of the Pipeline at various points along the corridor and at its termini must be considered as part of this Project.

Ms. Heidi Vonblum December 27, 2004 Page 19

#### 2. 5,500-foot Pipeline Segment.

Construction of the 5,500-foot pipeline segment will result in significant air quality impacts. The Project area is nonattainment for both PM-10 and ozone and the construction of the 5,500-foot pipeline segment will admittedly contribute to this current condition. MND at p. 2.C-1. The MND concedes that the "short-term ozone impacts would be significant, and PM-10 impacts would be significant at locations near the construction site unless mitigation measures are adopted to reduce exhaust emissions." MND at p. 2.C-3. The MND also admits that "emissions from construction-related activities would result in a temporary cumulatively considerable increase in NOx and PM0-10 emissions, which are the principal contributors to ozone. These impacts are dismissed as insignificant, based upon a few measures which do not ensure that vehicle emissions are lessened near construction areas. MND at pp. 2.C-3 – 2.C-4.

To reduce vehicle emissions, Mitigation Measure 2.C-1 states that:

F-46

- A carpooling strategy shall be implemented for construction workers prior to commencing construction (during construction worker orientation and training);
- Vehicles used in construction shall be tuned per the manufacturer's recommended maintenance schedule; and
- Vehicle idling time shall be minimized whenever possible.

MND at p. 2.C-4. There is no explanation of what a "carpooling strategy" consists of or how its success is to be measured. Nor is it evident that tuning a vehicle will reduce emissions. The final measure only requires vehicle idling time to be minimized when it is "possible." These measures do not support a finding that the Project air quality impacts will be less than significant.

### 3. Demolition of Hercules Pump Station.

The MND defers potential air quality impacts resulting from the demolition and removal of the Pumping Station to a future CEQA document, even though the MND makes clear that the Application approval opens the door for demolition of the abandoned Pumping Station to make way for residential and/or commercial development. MND at pp. 2.2; 2.C-2. There is no reason why the potentially significant air quality impacts resulting from demolition of the Pumping Station cannot be assessed at this time and analyzed as required by CEQA.

Ms. Heidi Vonblum December 27, 2004 Page 20

4. Construction and Operation of New Pumping Station.

The MND also improperly fails to include any air quality impacts resulting from the future construction and operation of the pumping station required to operate the Pipeline. Since operation of the Pipeline depends upon depends upon a new pumping station, the resulting air quality impacts cannot be omitted from this MND. MND at p. 2.C-5.

Construction of the pumping station would have the same above-referenced impacts that result from construction of the replacement pipeline. There is no reason why an analysis of potential air quality impacts from the construction of a pumping station of a size adequate to service the Pipeline cannot occur now.

Operational impacts of a new pumping station also can be quantified and analyzed prior to Commission action on the Application. Typically, pipeline pumps are powered by diesel internal combustion engines. The operation of diesel engines results in the emission of NOx and diesel particulates, neither of which are analyzed for their impacts on ambient ozone and ambient PM-10 concentrations. In addition, diesel particulate emissions have been listed by the Air Resources Board as a toxic air contaminant, and therefore a toxic risk analysis is required. Since the Pipeline currently sits idle, the MND cannot assume that the baseline includes any air emissions associated with the existing Hercules Pumping Station. Emissions from the new pumping station's operation must be analyzed from a "zero" baseline. The plan to defer "environmental review" of the pumping station construction and operational air emissions until the time when a BAAQMD permit is needed ensures that the project's air quality impacts will never be considered as a whole.

5. CEQA Does Not Permit Deferred Review of Project Components and Impacts.

The Commission's approval of SPBPC's request to "own and operate" the Pipeline requires CEQA review of all reasonably foreseeable impacts of the *entire* project *at the outset*. Pub. Res. Code § 21065; CEQA Guidelines, §§ 15003, 15004, 15064, 15378; Azuza Land Reclamation Company v. Main San Gabriel Basin Watermaster, 52 Cal. App. 4<sup>th</sup> 1165, 1190 (1997); McQueen v. Board of Directors of the Midpeninsula Regional Open Space District, 202 Cal. App. 3d 1136, 1143 (1988). The MND's impermissibly narrow project description reflects a piecemeal approach to CEQA compliance, which gives cursory consideration to the construction of the missing 5,500 foot pipeline segment, and ignores other project components required to operate the Pipeline.

F-49

Ms. Heidi Vonblum December 27, 2004 Page 21

The MND indicates that there is a larger project being approved, yet fails to describe it or analyze its impacts as required by CEQA. CEQA Guidelines, § 15124. The MND repeatedly describes the need for future tie-ins and pumping stations, but omits them from the Project description. The MND also references Applicant SPBPC's plans to dismantle and demolish the Pumping Station, remediate the property, and develop it for residential and commercial use, all of which the MND notes will be studied in a future "CEQA document" which is "likely" to be an EIR. MND at pp. 1-20, 1-21, 2-2, 2.A-5, 2.C-2 - 2.C-3.

F-50

CEOA requires that the Commission complete an EIR for any project that gives rise to a fair argument that significant environmental impacts may result. An EIR must be prepared whenever substantial evidence in the record supports a fair argument that significant impacts may occur. CEQA, §21080; <u>Laurel Heights Improvement Assoc. v.</u> <u>Regents of the Univ. of Calif.</u>, 6 Cal. 4<sup>th</sup> 1112, 1123 (1993). The "fair argument" standard creates a low threshold for requiring preparation of an EIR. Citizens Action to Serve All Students v. Thornley, 222 Cal. App. 3d 748 (1990). The Commission may issue a negative declaration only if "Ithere is no substantial evidence before the agency that the project may have a significant effect on the environment." CEQA, §21080(c)(1); Sierra Club v. County of Sonoma, 6 Cal. App. 4th 1307, 1318 (1992); No Oil, Inc. v. City of Los Angeles, 13 Cal. 3d 68, 75 (1975); Quail Botanical Gardens v. City of Encinitas. 29 Cal. App. 4th 1597 (1994). An agency's decision not to require an EIR can be upheld only when there is no credible evidence to the contrary. Sierra Club v. County of Sonoma, 6 Cal. App. 4<sup>th</sup> 1307, 1318 (1992). As discussed above, the MND itself contains credible evidence of the potential impacts related to biological resources, aesthetics, geology, hazards and hazardous materials. Due to substantial evidence of the Project's potentially significant impacts, preparation of an EIR is required before the Commission can act upon the Application.

F-51

In a relatively recent pipeline divestiture application, <sup>10</sup> the Commission prepared an EIR, noting that, "When we have reviewed the final EIR, it will be possible to know if all of the potential adverse environmental effects of the transfer of the plants can be avoided or reduced to a non-significant level by imposing appropriate conditions on the transfer." Since the Commission had not yet completed CEQA review, it found that "it would be

Application of Pacific Gas and Electric Company for Authorization to Sell Certain Generating Plants and Related Assets Pursuant to Public Utilities Code Section 851, Decision No. 98-07-092, 1998 Cal. PUC LEXIS 1105, at p. 81 (ruling that the determination of whether a proposed sale of certain PG&E plants was in the public interest should be deferred until an EIR was completed).

Ms. Heidi Vonblum December 27, 2004 Page 22

inappropriate for PG&E to accept final bids until the specific environmental mitigation measures that may be required are known and approved by a decision of this Commission, because the resulting uncertainty would have a natural tendency to depress bid prices." The "full CEQA analysis" the Commission required in that case included "analysis of changes in operation, potential alternatives and adoption of any mitigation measures." Without that information, "the Commission [could not] conclude that the auction and divestiture of the San Francisco plants is in the public interest and allowed under *PU Code Section 851.*"

F-52 cont.

Rather than prepare an EIR now, the Applicants seek to rely upon a [286-page] negative declaration that expressly defers CEQA review of key project components and many impact areas to a later time, in violation of CEQA. See, e.g., Orinda Ass'n v. Board of Supervisors, 182 Cal. App. 3d 1145, 1171 (1986) (permit for one phase of project could not be issued until CEQA process was completed and overall project approved). CEQA does not permit deferral of environmental review or segmentation of a project so as to mask its environmental impacts. Environmental review must occur at the earliest possible stage in the process, rather than at a later stage when the agency may already be committed to a certain course of action. CEQA Guidelines, § 15004. CEQA does not permit deferral of the agency's environmental evaluation where to do so will impair its ability to give meaningful consideration to environmental impacts, alternatives and mitigation measures. According to Section 15004:

F-53

"[P]ublic agencies shall not undertake actions concerning the proposed public project that would have a significant adverse effect or limit the choice of alternatives or mitigation measures, before completion of CEQA compliance. For example, agencies shall not "...take any action which gives impetus to a planned or foreseeable project in a manner that forecloses alternatives or mitigation measures that would ordinarily be part of CEQA review of that public project. (Emphasis added). CEQA Guidelines, §15004(b)(2).

CEQA also requires analysis and public review of all of the foreseeable impacts of the project as a whole – not just those segments that the applicant and lead agency agree to study at the outset. CEQA Guidelines, §§ 15126, 15378. A lead agency's review must extend to all reasonably foreseeable phases of the project. Laurel Heights Improvement Assoc. v. Regents of the Univ. of Calif., 47 Cal. 3d 376, 396-97 (1988) (EIR held inadequate for failure to assess reasonably foreseeable second phase of pharmacy school's occupancy of a new medical research facility). The reason for this is that approval of the "first step" in a larger project such as this creates an irreversible

Ms. Heidi Vonblum December 27, 2004 Page 23

momentum to continue approving segments of the project and shortchanging the analysis of project impacts and alternatives along the way. CEQA Guidelines, §15004; <u>Kaufman and Broad-South Bay, Inc. v. Morgan Hill Unified School District</u>, 9 Cal. App. 4<sup>th</sup> 464, 473 (1992); <u>Azuza Land Reclamation Company v. Main San Gabriel Basin Watermaster</u>, 52 Cal. App. 4<sup>th</sup> 1165, 1189-91 (1997) (rejecting narrow definition of the "project" in order to avoid CEQA review of the issuance of waste discharge requirements to an ongoing landfill).

F-54 cont.

This requirement ensures that "environmental considerations do not become submerged by chopping a large project into many little ones – each with a minimal potential impact on the environment – which cumulatively may have disastrous consequences." <u>City of Santee v. County of San Diego</u>, 214 Cal. App. 3d 1438, 1452 (1989). CEQA prohibits such a "piecemeal" approach. <u>Kings County Farm Bureau v. City of Hanford</u>, 221 Cal. App. 3d 692, 720 (1990). Only where preliminary agency actions do not lead to specific, known physical development projects can preparation of an EIR be deferred. <sup>12</sup> The Commission's action on the Application does not fall into this category. <u>See e.g.</u>, MND at pp. 1-3; 1-20 - 1-23.

See, e.g., Bozung v. Local Agency Formation Commission of Ventura County, 13 Cal. 3d 263, 281 (1975) ("CEQA defines "project" so broadly that it covers activities having no conceivable effect on the environment."); City of Carmel-By-the-Sea v. Board of Supervisors of Monterey County, 183 Cal. App. 3d 229, 251-52 (1986) (Rejecting claim that Section 15004 gives agencies "complete discretion in determining when to prepare the EIR," and holding that property rezone indicated a commitment to an expanded use of property even though no development proposed; EIR rather than negative declaration required, and could not be deferred to development stage); Christward Ministry v. Superior Court of San Diego County, 184 Cal. App. 3d 180, 193-94 (1986) (amendment of land use designation required an EIR rather than a negative declaration, even though development of any new use would require a special use permit and an EIR); Burbank-Glendale-Pasadena Airport Authority v. Hensler, 83 Cal. App. 4th 556 (2000) (Agency may not adopt a resolution of necessity for a condemnation action without completing CEQA).

See, e.g., Kaufman & Broad-South Bay, Inc. v. Morgan Hill Unified School District, 9 Cal. App. 4th 464, 474 (1992), (formation of assessment district is not a "project" because it neither impels growth nor creates a need for construction of new school); Schaeffer Land Trust v. San Jose City Council, 215 Cal. App. 3d 612, 624-626 (1989) (court upheld negative declaration for plan amendment because a specific development would have to adhere to the City's traffic policy, and "the decision leads City not one step closer to an ecological point of no return.").

Ms. Heidi Vonblum December 27, 2004 Page 24

For the reasons set forth above, Chevron respectfully requests that the Commission defer action on the Application until it prepares an EIR that fully complies with CEQA, analyzing all of the project's environmental and public health and safety impacts, and proposing methods to reduce or eliminate those impacts.

F-55

Respectfully submitted,

PILLSBURY WINTHROP LLP

L. Elizabeth Strandston / Craw

L. Elizabeth Strahlstrom

cc: David Cohen, Esq.

#### LETTER F – PILLSBURY WINTHROP (FOR CHEVRON U.S.A., INC.)

Response F-1 This comment is a general statement and does not state a specific concern or question regarding a significant environmental impact or the adequacy of the MND. The commenter states that it is submitting comments on the MND on behalf of Chevron U.S.A., Inc.

While the commenter is correct that the Pipeline would be used to transport crude oil, black oils, and refined petroleum products, it is incorrect in its statement that the Pump Station site will be developed for residential and commercial purposes. While the MND states (on page 1-20) that it is "anticipated that SCVHG would apply for a zoning and general plan amendment to develop the Pump Station site with residential and/or commercial uses following remediation," it also states that "...SCVHG has not sought authority from the City of Hercules for future development of the Pump Station property." Therefore, while it is possible that the Pump station site would be developed with commercial and residential uses, it is not certain at this time that it will be developed for such uses. For a more detailed response to this comment, see Master Response for *Project Description*.

The commenter also states that the CPUC is required to prepare an EIR rather than an MND prior to approval of the proposed project. See Response A-1.

- Response F-3 Please see Master Response for *Project Description* for a detailed response to issues raised by the commenter.
- Response F-4 Please see Master Response for *Project Description* for a detailed response to issues raised by the commenter.
- Response F-5 Prior to preparation of the MND, the CPUC determined that the appropriate baseline is PG&E's historical use of the Pipeline for the transport of fuel oil and cutter stock. The commenter states that the baseline used in the CEQA analysis for the proposed project should not have been used.

An agency has discretion not to use an environmental baseline set as of the time of the notice of preparation as long as the agency's exercise of discretion is supported by substantial evidence. *See*, *Save Our Peninsula Committee v. Monterey County Board of Supervisors*, 87 Cal.App.4<sup>th</sup> 99, 125-126 (2001) (court acknowledges that by stating that existing physical conditions "normally" constitute the environmental baseline, the CEQA Guidelines recognize that lead agencies may elect to formulate a different baseline in appropriate situations).

When a project may change the operations of an existing facility, a discussion of past operational patterns is necessary in order to properly to assess project impacts. *See*, *County of Amador v. El Dorado County Water Agency*, *supra*, 76 Cal.App.4<sup>th</sup> at 953 (EIR for water supply project should have provided information on historical water release schedules from storage lakes to determine if project releases would alter historical baseline pattern of water releases). *See*, *also*, *Save Our Peninsula*, *supra* (court rejected water use baseline that was based on water usage for irrigation given lack of evidence that property had been in fact historically irrigated).

In the case of the proposed project, PG&E historically used the Pipeline for the transport of fuel oil and cutter stock as shown in **Table 5-3** below which contains information from the operating logs for the Pipeline between 1991 and 1998<sup>2</sup>. Comparing the proposed project to the existing physical conditions of no use would overstate the impacts in light of this historical use.

TABLE 5-3
HERCULES PUMP STATION AND PIPELINE OPERATIONS
LOG ENTRIES<sup>a</sup>

Date	Comments
12/6/91	Tested leak detection system by relieving pressure at the PPP end of pipeline. Total of 24 barrels <sup>b</sup> of cutter stock from Hercules to PPP for test.
11/16/92	CCPP received 1911 barrels of cutter stock from Hercules
11/18/92	Hercules received 8826 barrels of cutter stock purge 16 inch line for a hydro test from PPP.
11/19/92	Hercules receives 20,167 barrels of cutter stock from PPP
11/20/92	Hercules receives 29,566 barrels of cutter stock from PPP
11/23/92	Pressured up 16 inch line from Hercules to PPP for test
11/25/92	Bled off pressure (at PPP end?) Hercules to PPP hydro test ended – small amount
10/11/93	Hydro tested Richmond to Hercules pipeline, Hercules received 460 barrels of cutter stock
10/12/93	Hercules receives 1820 barrels of cutter stock from Richmond
10/13/93	Hercules receives 3,218 barrels of cutter stock displaced by city water at the Richmond end.
10/14/93	Hercules receives 2,555 barrels of cutter stock from Richmond displaced by water
6/21/94	Bled down pressure in pipe from Crockett to PPP at PPP end – small amount

<sup>&</sup>lt;sup>2</sup> According to MDN page 1-2, the Pipeline was last used for moving oil in 1991. The information presented on Table 5-2 was only recently provided to the CPUC by PG&E and shows that the most recent movement of oil or cutter stock was in 1998.

\_

## TABLE 5-3 (Continued) HERCULES PUMP STATION AND PIPELINE OPERATIONS LOG ENTRIES

Date	Comments
9/16/94	Bled down pressure in pipe from Richmond to Hercules at Hercules end – small amount of oil
5/11/95	Ran pig from Hercules to PPP using water to push pig and in front of pig moving oil to PPP approximately 1335 barrels of cutter stock
5/23/95	Ran pig from Hercules to PPP using cutter stock to push pig 16,000 barrels of cutter stock moved and in line
5/24/95	Ran (2) pigs from Hercules to CCPP pumped 18,914 barrels of cutter stock
6/1/95	Pumped approximately 1,107 barrels to test pump system flow from Hercules to PPP
7/24/95	Bled down pressure in pipe from Richmond to Hercules at Hercules end – small amount – could be only water
9/19/95	Pumped 5905 barrels of cutter stock from CCPP to Hercules
9/25/95	Pumped 30,874 barrels of cutter stock from Hercules to PPP
9/27/95	Pumped 12,928 barrels of cutter stock from CCPP to Hercules
9/28/95	Pumped 29,850 barrels of cutter stock from Hercules to PPP
9/29/95	Pumped 8135 barrels from (not sure if from Richmond or PPP) to Hercules
10/2/95	Ran pig and pumped 8182 barrels of cutter stock from Richmond to Hercules
10/3/95	Ran pig and pumped 8494 barrels of cutter stock from Richmond to Hercules
1/30/96	Pressurized PPP to Hercules pipeline – unknown amount of cutter stock used
1/31/96	Pressurized PPP to Hercules pipeline – unknown amount of cutter stock used
4/26/96	Received Catfeed <sup>c</sup> oil from Wickland Oil to Hercules, total approximately 22,081 barrels
4/27/96	Received oil from Wickland Oil to Hercules, 29,749 barrels
4/28/96	Received oil from Wickland Oil to Hercules, 407,992 barrels
thru	
4/29/96	
5/7/96	Pumped oil from Hercules to Wickland Oil, 11,586 barrels
5/8/96	Pumped oil from Hercules to Wickland Oil, 58,700 barrels
5/9/96	Pumped oil from Hercules to Wickland Oil, 90,446 barrels
5/10/96	Pumped oil from Hercules to Wickland Oil, 31,228 barrels
5/15/96	Pumped oil from Hercules to Wickland Oil, 14,152 barrels
5/16/96	Received oil from Wickland Oil, 78,662 barrels
5/18/96	Pumped oil from Hercules to Wickland Oil, 44,446 barrels
5/19/96	Pumped oil from Hercules to Wickland Oil, 49,005 barrels
5/29/96	Received oil from Wickland Oil to Hercules, 7640 barrels
5/30/96	Received oil from Wickland Oil to Hercules, 38,265 barrels
5/31/96	Received oil from Wickland Oil to Hercules, 15,879 barrels
6/1/96	Received oil from Wickland Oil to Hercules, 45,606 barrels
6/2/96	Received oil from Wickland Oil to Hercules, 56,557 barrels
6/3/96	Received oil from Wickland Oil to Hercules, 13,103 barrels

## TABLE 5-3 (Continued) HERCULES PUMP STATION AND PIPELINE OPERATIONS LOG ENTRIES

Date	Comments
7/23/96	Pumped oil from Hercules to Wickland Oil, 21,705 barrels
7/24/96	Pumped oil from Hercules to Wickland Oil, 58,799 barrels
7/25/96	Pumped oil from Hercules to Wickland Oil, 39,155 barrels
7/26/96	Pumped oil from Hercules to Wickland Oil, 14,875 barrels
7/27/96	Pumped oil from Hercules to Wickland Oil, 62,186 barrels
7/28/96	Pumped oil from Hercules to Wickland Oil, 59474 barrels
7/29/96	Pumped oil from Hercules to Wickland Oil, 50,367 barrels
7/30/96	Pumped oil from Hercules to Wickland Oil, 50,886 barrels
7/31/96	Pumped oil from Hercules to Wickland Oil, 51,004 barrels
8/1/96	Pumped oil from Hercules to Wickland Oil, 24,517 barrels
5/27/98	Installed pigs and pushed oil (cutter stock) with Nitrogen from
	Hercules to CCPP, approximately 11390 barrels
5/28/98	Capped pipeline in two places in Martinez for AmTrack Station
12/15/98	Filled Hercules to Richmond pipeline with water for a hydro test

a Not complete due to missing log books.

SOURCE: Lambert (2005) (see Appendix D)

Based on the information provided in Table 5-3 the first sentence of the second full paragraph on MND page 1-2 is revised as follows:

Although some oil was moved through parts of the Pipeline as recently as 19981991, PG&E ceased using the Assets for moving fuel oil to its Pittsburg Power Plant (currently the Mirant Pittsburg Power Plant) in 1982.

#### Response F-6

The commenter states that the MND does not adequately address and mitigate potentially significant environmental impacts of the proposed project. The CPUC prepared the MND to adequately identify and mitigate any potentially significant environmental impacts. The commenter also states that an EIR should be prepared for the proposed project rather than an MND. Please see Response A-1.

#### Response F-7

The commenter provides a background of the project. The comment is noted. However, while MND page 1-20 states that it is "anticipated that

b A barrel of oil is 42 U.S. gallons.

c Partially-refined oil with viscosity characteristics similar to fuel oil. It was standard practice to follow each shipment of fuel or catfeed oil with cutter stock to clear the pipeline of the heavier oil.

SCVHG would apply for a zoning and general plan amendment to develop the Pump Station site with residential and/or commercial uses following remediation," it also states that "...SCVHG has not sought authority from the City of Hercules for future development of the Pump Station property." Therefore, while it is possible that the Pump Station site would be developed with commercial and residential uses, it is not certain at this time.

Response F-8

Please see Master Response for *Project Description* for a detailed response to issues raised by the commenter.

Response F-9

It is unclear if the commenter is addressing the adequacy of the MND or the adequacy of Applications A.00-05-029 and A.00-12-008. The MND provides an adequate description for CEQA purposes (as described in CEQA Guidelines Section 15071) of the proposed sale, the proposed 5,500-foot replacement pipeline segment, and consequences of the sale in MND Sections 1.5 and 1.6. These two sections also describe available and known information regarding these actions. CEQA Guidelines Section 15071 simply requires that the negative declaration contain a "brief description of the project." See also, CEQA Guidelines Section 15124, which notes that a project description "should not supply extensive detail beyond that needed for evaluation and review of the environmental impact." The detailed project description in the MND exceeds the above standard. Please see Master Response for *Project Description* for additional responses to the issues raised by the commenter.

Response F-10

Please see Master Response for *Project Description* for a detailed response to these issues raised by the commenter.

The commenter discusses the text of Section 1.6.12 of the 2002 MND prepared for the earlier version of this project proposed by PG&E and Tosco. Specifically, the commenter cites the following text to support the notion that the location of tie-in points are known and thus, should be analyzed in the MND. The cited text is as follows:

"The initial design of the pipeline anticipated future tie-ins by installing connection amenities for access to ship transportation at some of the refineries located along the shoreline between Richmond and Antioch. Also, the Hercules Pump Station was designed to allow movement of oil from a marine loading wharf that was once located at the former Gulf Refinery in Hercules, although no provisions were made to connect the wharf to the pipeline. There are also eight 10-inch tees on the Hercules to Pittsburg section of the pipeline, including one adjacent to Tosco's Rodeo refinery. There is also one 10-inch tap and a metering station at the Shore Terminal Tank Farm facility in Martinez."

While it is true that tie-in points exist on the Pipeline, it is not clear if SPBPC would use these points or require others to be installed. It should also be noted that the conclusion of the 2002 MND is consistent with this MND, in that speculation about potential future tie-in points is beyond the scope of CEQA and thus this MND. Shell, as final owners of the SPBPC, would need to complete a detailed study of future uses of the Pipeline before the location of specific tie-in points can be identified.

- Response F-11 Please see Master Response for *Project Description* for a detailed response to these issues raised by the commenter.
- Response F-12 Please see Responses F-10 and F-11.
- Response F-13 Please see Master Response for *Project Description* for a detailed response to these issues raised by the commenter.
- Response F-14 This comment is simply a restatement of the *Laurel Heights Improvement Association v. Regents of the University of California* case and not a comment on the project described in the MND, per se.
- Response F-15 Please see Master Response for *Project Description* for a detailed response to these issues raised by the commenter.
- Response F-16 The range of petroleum-related products that are expected to be shipped through the Pipeline fall within the range that the Pipeline is designed to handle, which include a variety of petroleum related products with properties similar to fuel oil (i.e., liquid hydrocarbons that are not corrosive to the pipeline). Some petroleum related products, such as gasoline, are liquids that are more volatile and more susceptible to fire or explosion if accidentally released. This potential impact was addressed in the MND. However, such products are not more corrosive than fuel oil and would not require significant modification to the pipeline. In addition, before the Pipeline is activated, a written plan must be approved by the State Fire Marshal. The pipeline owner must submit a detailed plan that describes the process to be used and the product(s) to be shipped to the Pipeline Safety Division of the State Fire Marshal. The State Fire Marshal will then inspect the Pipeline and review pipeline records to determine compliance with State and Federal requirements. The Fire Marshal then determines if the Pipeline is chemically compatible to the products proposed to be shipped through the Pipeline. With this approval process and the safeguards that are included in the process, it can be assumed that the Pipeline would be able to safely ship the petroleum-related products associated with the proposed project.

#### Response F-17

The commenter asserts that the MND does not explain how SPBPC would gain access to conduct maintenance activities using the "smart pig" launcher or how water treatment would be furnished on water needed for pipeline maintenance.

SPBPC would have to obtain access to a "smart pig" launcher located on the property of the Chevron Refinery in Richmond. No environmental impacts would result from gaining access to the existing "smart pig" site in Richmond. PG&E has easement rights to this launcher site and proposes to transfer the easement to the launcher site to SPBPC in connection with the sale of the Pipeline. SPBPC could in the future determine the need for another "smart pig" launcher site as a result of its future evaluation process. However, as discussed in the Master Response for *Project Description*, future pipeline infrastructure, such as a "smart pig" launcher, would be the subject of future permitting and future environmental review. There is one other "smart pig" launcher located on the Hercules Pump Station property; however, as part of the project, this launcher would be abandoned.

The primary use of water in the Pipeline has been and would be for hydrostatic testing, which has been and would be performed as necessary to comply with applicable laws. During hydrostatic testing, the Pipeline, or segments thereof, is filled with water and the Pipeline is then pressurized to 125 percent of its maximum allowable operating pressure. The quantity of water required for testing is equal to the volume of the segment of pipeline being tested. Typically, a pipeline is tested in segments (between existing block valves) and after a segment is tested, the test water from that tested segment is then displaced to the next pipeline segment, and so forth until the entire pipeline is tested, thus reducing the overall water requirements. Water used for hydrostatic testing is normally purchased from a local water utility, but can also be purchased from refineries that are connected to the Pipeline. Once the testing is complete, the water is drained from the pipeline and disposed of in accordance with applicable laws. Often, the used water is treated by a refinery connected to the Pipeline and discharged in accordance with that refinery's permits. Alternately, the water can be drained into vacuum trucks, transport trucks, or other suitable containers, then transported to a treatment facility and discharged in accordance with that treatment facility's permits. As these maintenance activities are infrequent, adequate water supplies are available, and treatment would occur through existing permitted facilities, no significant impacts related to water use are anticipated in the future.

#### Response F-18

The commenter states its understanding of the proposed project. In general, this understanding contained in the comment is accurate. Furthermore, this comment is a general statement that does not state a specific concern or

question regarding a significant environmental impact or the adequacy of the MND.

#### Response F-19

The commenter accurately states that SPBPC would decide how to use the Pipeline after is has obtained ownership and completed an evaluation. The commenter implies that this decision would be made without any public input or other regulatory oversight other than the State Fire Marshal. This is an incorrect representation of the process. SPBPC has requested approval from the CPUC to own and operate the Pipeline as a common carrier pipeline corporation, and to amend the Certificate of Public Convenience and Necessity (CPCN) governing use and operation of the Pipeline to restrict the products that could be transported in the Pipeline to crude oils, black oils, and refined petroleum products. The evaluation SPBPC proposes to conduct following transfer of ownership of the Pipeline is envisioned within the approval sought by SPBPC. This evaluation process would be used to determine which particular crude oil, black oils, and refined petroleum products SPBPC would transfer. The MND analyzes the potential impacts associated with transporting this larger group of products. As described in Section 1.5 of the MND, the State Fire Marshal must approve the return of the Pipeline to active status before SPBPC could begin using the Pipeline. In addition, SPBPC would likely need discretionary approvals from at least the following agencies in order to construct future tie-in points or pumping station(s): Contra Costa County, the Bay Area Air Quality Management District, and the State Fire Marshal. These permitting actions would provide sufficient regulatory oversight and public input as to the ultimate products to be transported in the Pipeline.

#### Response F-20

The MND focuses on the impacts of the proposed project as defined in the MND (see also Master Response for *Project Description*). The commenter is correct that these impacts stem from construction of the replacement pipeline segment and from the reactivation of the Pipeline with a broader range of products than that typically used by PG&E. See Master Response for *Project Description*. The MND presents an adequate level of analysis of impacts and proposes mitigation measures to address these impacts. See also Response F-51.

- Response F-21 The commenter questions the use of the baseline used in the MND analysis. Please see Response F-5.
- Response F-22 This comment is a general statement of the commenter's opinion of the project and does not state a specific concern or question regarding the adequacy of the MND. Please see Master Response for *Project Description* for a detailed response to these issues raised by the commenter about future

pipeline tie-ins and pumping stations. Please also see Responses F-23, F-26, and F-27.

#### Response F-23

The MND omits no necessary information, and included all necessary surveys. In a CEQA document, analysis of environmental effects need not be exhaustive, but is judged in the light of what is reasonably feasible (CEQA Guidelines Section 15151), i.e., sufficient to describe impacts. All necessary surveys were conducted for the MND to determine impacts and prescribe mitigations<sup>3</sup>. Furthermore, the MND contains a thorough discussion of the existing biological setting that may be impacted by the project based on biological reconnaissance surveys, literature reviews, and data reviews. See MND pages 2.D-1 through 2.D-7.

The CEQA analysis does not defer the preparation of required studies as the commenter asserts. Pre-construction surveys followed by consultation with relevant state and/or federal resource agencies if a special status species is found as a result of the surveys are a standard practice that is fully consistent with CEQA when properly applied. The use of pre-construction surveys has recent been upheld by the Courts against a claim similar to that raised by the commenter here. See, e.g., *Defend the Bay v. City of Irvine*, 119 Cal. App. 4<sup>th</sup> 1261 (2004).

#### Response F-24 Please see Response F-23.

#### Response F-25

The issue raised by the commenter of why future tie-ins and pumping station(s) cannot be addressed in this MND is discussed in Master Response for *Project Description*.

#### Response F-26

The MND adequately discusses substantial evidence leading to the conclusion that the operation of the Pipeline along the entire "pipeline corridor" would not result in significant impacts on biological resources due to an accidental pipelines spill. Please refer to MND page 2.D-10 and Section 2.G, *Hazards and Hazardous Materials*, for a full discussion of potential operational impacts to biological resources and practicable, widely-accepted mitigation measures that would reduce any potential impacts to a less than significant level.

<sup>&</sup>lt;sup>3</sup> As mentioned on MND page 2.D-1, biological reconnaissance surveys of the project area were conducted by ESA biologists in February 2001 and September 2004. The MND also incorporates the results of special-status species surveys conducted in the project area by Philip Williams Associates for the City of Martinez prior to restoration activities funded by Caltrans in 1999. Species surveys included special-status plants, anadromous fish, California clapper rail, California black rail, and salt marsh harvest mouse. These survey results were conveyed to ESA Biologist Christine O'Rourke Gaber by Brian Olson of the East Bay Regional Park District on September 22, 2004 and are cited as (Olson, 2004) in this MND.

#### Response F-27

The commenter asserts that the MND improperly relies on "block valves" to mitigate the risks of certain spills and that this proposed mitigation measure (2.G-3) is "vague," "incomplete" and "untested." The commenter ignores the fact that there are numerous block valves installed along the existing Pipeline. There are statutory requirements associated with the design of pipelines, which include the installation of block valves at certain intervals. In addition to those existing block valves (also known as shut-off valves), the CPUC has required that additional block valves be installed to further mitigate any potential significant impact in the 5,500-foot replacement pipeline segment located in the vicinity of the Martinez Regional Shoreline. See Mitigation Measure 2.G-3. In addition, Mitigation Measure 2.G-4 further requires that SPBPC develop a new spill prevention and containment plan covering the entire length of the Pipeline and submit this plan for approval to the CPUC and the Department of Fish and Game. Such measures are generally imposed on all similar pipelines to protect against potential pipeline spills. The commenter does not specify any alternative more effective measures for the potential impact. Mitigation Measure 2.G-3 was also applied at the specific request of the EBRPD, the trustee agency for the Martinez Shoreline resource.

#### Response F-28

The comment states that the Pipeline relies on a "30-year old" leak detection system and asserts that "... pipeline maintenance that occurs only once every five years cannot be deemed 'frequent'." As discussed on MND pages 2.G-2 and 2.G-3, when the Pipeline was still in routine use by PG&E, it was periodically tested in accordance with state law once every 5 years (PG&E, 2004). The Pipeline was hydrostatically tested (i.e., tested with water at pressures exceeding 125 percent of the operating pressures of the Pipeline) and checked with a smart pig device for possible leaks. A smart pig is an electric tool that measures the thickness of the pipe wall and detects deterioration of the strength of the pipe wall. The Pipeline was most recently tested with a smart pig device in 1995 (PG&E, 2004). Based on the results of the most recent smart pig test, the physical integrity of the Pipeline is judged to be sound.

When PG&E ceased routine use of the Pipeline in 1998, sections of the Pipeline were filled with an inert gas and water treated with corrosion inhibitors to maintain its structural viability. Since that time, PG&E has continued to routinely maintain the Pipeline. Cleaning plugs were run through the Pipeline in 1998 and 1999 to remove residual oil (PG&E, 2004). The Pipeline is also equipped with cathodic protection devices that protect against galvanic rust and corrosion. To ensure the cathodic protection devices remain effective, readings are taken weekly. Pipeline control and communications equipment as well as the entire length of the Pipeline are checked bimonthly. Isolation valves are currently inspected once every six

months, as required by the California Health and Safety Code to ensure proper function.

Based on the foregoing, the statement in the MND that the Pipeline has been subject to frequent maintenance and inspection is accurate.

Moreover, in regards to the relevant future Pipeline operations, as explained elsewhere in the MND, before the Pipeline can be returned to active status, the State Fire Marshal must find that the Pipeline material is chemically compatible with the products proposed to be transported within it by SPBPC. Mitigation Measure 2.H-1 specifically requires SPBPC to inspect the Pipeline with a smart pig device and provide the results to the State Fire Marshal and CPUC staff for approval before the Pipeline can be returned to active status. In addition, Mitigation Measures 2.F-1 and 2.F-2 require that seismic evaluation of the existing and replacement pipeline segment be performed and, if necessary, repairs or modifications be made to the Pipeline. Any such work would be monitored by the CPUC to ensure compliance of these measures and overall Pipeline safety. Further, as explained in Response B-4, Shell will incorporate and upgrade as necessary the Pipeline's existing leak detection system into its Supervisory Control and Data Acquisition (SCADA) system. The SCADA system is a modern, state-ofthe-art system capable of identifying damage to the Pipeline in as little as 2-3 minutes and remotely activating shut off valves to stop the flow of oil or related products within 1-2 minutes after a leak is detected. Finally, once the Pipeline is returned to active status, it would be periodically maintained by SPBPC (see, e.g., MND pages 1-19 and 1-20) in accordance with state and federal law. The combination of the above mitigation measures and proposed maintenance activities and leak detection system support the MND finding of a less than significant impact in regards to the issues raised by the commenter.

Response F-29

The MND adequately describes the quality of habitat within Alhambra Creek and the unnamed drainage within and surrounding the 5,500-foot replacement pipeline segment corridor. See MND pages 2.D-6, 2.D-7, 2.D-10, and 2.D-11. In addition to the low potential for special-status species to be located within the construction disturbance zone of the 5,500-foot replacement pipeline segment, the MND includes implementation of mitigation measures, such as avoidance of work during critical life stages of potentially-affected species, replacement of valuable vegetation for habitat, or soil erosion and sediment transport avoidance. The conclusion that "the extent of the effect would not likely be substantial" on MND page 2.D-11 is an introductory statement later supported by specifics through MND page 2.D-13.

Mitigation Measure 2.D-1 includes a two-tiered strategy for mitigating potential impacts to biological resources. The first step is avoidance of sensitive habitat (i.e., Alhambra Creek, the unnamed drainage and associated wetlands) through trenchless construction techniques and/or other methods approved by the applicable governmental agencies. In accordance with law, avoidance will be implemented "to the extent feasible." Should avoidance not be considered feasible, as determined by the CPUC, the second step of the strategy, mitigation and compensation under the Special-Status Species Protection Plan, will be implemented. As stated in Mitigation Measure 2.D-1, the Special-Status Species Protection Plan (SSSPP) will be submitted to the Commission as well as applicable regulatory agencies (i.e. USFWS, CDFG, Corps, RWQCB, etc.) for review and approval. Compensation ratios suggested in the MND are indicative of minimum ratios likely to be recommended by the regulatory agencies. However, different or additional mitigation measures would be implemented if required by the regulatory agencies, as part of their approval of the SSSPP.

- Response F-30 Please see Response F-29
- Response F-31 Please see Response F-29.
- Response F-32

The MND adequately discusses biological resources within the pipeline construction disturbance zone, potential project impacts to these resources, and mitigation measures to reduce potential impacts to a less than significant level. Again, Mitigation Measures 2.D-1 through 2.D-4 require avoidance, if feasible, followed by compensation and additional mitigation should avoidance be determined infeasible by the Commission. Changing the proposed pipeline alignment would not necessarily reduce potential impacts to a less than significant level nor would it necessarily result in avoidance of sensitive biological resources. In fact, since resources may change distribution from year to year, changing the alignment based on current data could actually increase impacts. However, as discussed in the MND, the appropriate regulatory agencies must review and approve the Special-Status Species Protection Plan and may require alignment changes or further specific mitigation, as warranted to ensure that impacts are avoided or mitigated to the extent feasible.

Response F-33

The MND adequately describes the quality of habitat within Alhambra Creek and the unnamed drainage within and surrounding the 5,500-foot replacement pipeline segment corridor. See MND pages 2.D-6, 2.D-7, 2.D-10, and 2.D-11. In addition to the low potential for special-status species to be located within the construction disturbance zone of the 5,500-foot replacement pipeline segment, the MND includes implementation of mitigation measures, such as avoidance of work during critical life stages of

potentially-affected species, replacement of valuable vegetation for habitat, or soil erosion and sediment transport avoidance. The conclusion that "the extent of the effect would not likely be substantial" on MND page 2.D-11 is an introductory statement later supported by specifics through MND page 2.D-13.

Mitigation Measure 2.D-1 includes a two-tiered strategy for mitigating potential impacts to biological resources. The first step is avoidance of sensitive habitat (i.e., Alhambra Creek, the unnamed drainage and associated wetlands) through trenchless construction techniques and/or other methods approved by the applicable governmental agencies. In accordance with law, avoidance will be implemented "to the extent feasible." Should avoidance not be considered feasible, as determined by the CPUC, the second step of the strategy, mitigation and compensation under the Special-Status Species Protection Plan, will be implemented. As stated in Mitigation Measure 2.D-1, the Special-Status Species Protection Plan (SSSPP) will be submitted to the Commission as well as applicable regulatory agencies (i.e. USFWS, CDFG, Corps, RWQCB, etc.) for review and approval. Elements of this plan shall include, but are not limited to, the following: worker environmental training, preconstruction surveys, maintenance of exclusion zones for sensitive habitats, implementation of best management practices for trenchless construction, compensation ratios acceptable to regulatory agencies for impacts to sensitive habitat, and revegetation of disturbed areas. Compensation ratios suggested in the MND are indicative of minimum ratios likely to be recommended by the regulatory agencies. However, different or additional mitigation measures would be implemented if required by the regulatory agencies, as part of their approval of the SSSPP.

In response to this comment, the second bullet point under Botanical Resources in Mitigation Measure 2.D-1 on MND page 2.D-13 will be revised as follows:

easement determine that wetland vegetation cannot be avoided and will be disturbed or removed during construction, a qualified botanist shall conduct pre-construction species-specific surveys for special-status plant species (soft bird's beak, Mason's lilaeopsis, Suisun marsh aster, Delta tule pea, Delta mudwort, California seablite, Point Reyes bird's beak, rose-mallow, hairless popcornflower, and saline clover) in all areas that may provide suitable habitat during the period of identification for each species. Results of the survey shall be included in the project administrative record. If special-status plant species are found, then these species shall be avoided. In the event that it is infeasible to avoid, then SPBPC shall

compensate for the loss of special-status plant species and their habitat at a 2:1 ratio (or potentially larger ratio as agreed to by the permitting agencies) within the project vicinity by creating, restoring, or enhancing special-status species habitat or by contributing in-lieu funds to an existing or new restoration project preserved in perpetuity. Compensation for both individual special-status plants and acreage of habitat lost is likely to be required. If the proposed project would result in potential impacts to listed plant species, consultation with USFWS and CDFG shall be initiated to determine whether further action is required.

#### Response F-34

Mitigation Measure 2.D-2 requires wetland delineation and subsequent permits and agreements prior to disturbance to or fill of potential jurisdictional wetlands. The MND indicates that replacement pipeline construction activities have the potential to result in temporary disturbance and/or removal of small areas of potential jurisdictional wetlands, a conclusion sufficient to meet CEQA standards. The MND adequately analyzes the potential impacts of the project on jurisdictional wetlands and requires avoidance of potential jurisdictional wetlands to the extent feasible as determined by the Commission. If avoidance is infeasible, the MND requires the applicant to conduct wetland delineation followed by verification by the applicable regulatory agencies, and compensate for the loss of jurisdictional wetlands subject to additional mitigation required by applicable regulatory agencies. These actions would reduce potential impacts to jurisdictional wetlands to a less than significant level.

#### Response F-35

As discussed in Response F-24, pre-construction surveys are a standard practice that is fully consistent with CEQA when properly applied. See Responses F-24 and F-34.

#### Response F-36

The MND's findings that potential biological resource impacts will be reduced to less than significant through the specified mitigation measures in the MND are supported by substantial evidence. The commenter cites no evidence to the contrary in their comment. Please see Responses F-24 and F-34.

#### Response F-37

The comment correctly states that the existing Pipeline crosses active faults and portions of the Pipeline are located within the Alquist-Priolo Earthquake Fault Zone. These faults also experience measurable tectonic creep regardless of whether an earthquake occurs on the fault. The analysis for the MND presents this information and discusses it on MND pages 2.F-6 and 2.F-7. As discussed on MND page 2.F-7, where the Pipeline crosses active faults, it is contained within an over-sized, reinforced concrete conduit to provide unrestrained movement for the pipe, thereby reducing overstress

caused by sudden offset. In addition, the Pipeline was designed to compensate for axial elongation or compression through flexibility provided by a U-shaped pipe configuration. The MND states that appropriate stress and strain evaluations were incorporated into the design of the Pipeline and the conduit to ensure that the pipe would withstand dynamic loads from lateral offset of the faults. The MND discussion of fault offset and its affect on the Pipeline also explains that remote control isolation valves located on either side of the Concord-Green Valley fault crossing, and immediately northwest of the Hayward fault crossing are designed to stop the flow of product through the Pipeline in the event that an earthquake causes the Pipeline to displace and rupture.

The active faults that the Pipeline crosses have not experienced a major seismic event since the Pipeline was constructed. Therefore, the design features installed to compensate for sudden fault offset, such as the conduit and U-shaped pipe configuration, have not been triggered or affected by sudden earthquake offset. However, because the Pipeline crosses faults that exhibit gradual tectonic creep not associated with earthquake events, there is a potential that the Pipeline has experienced some degree of displacement since its construction. The amount of gradual tectonic creep that has occurred may have been enough to reduce the effectiveness of the seismic design features. Consequently, this reduced effectiveness could leave the Pipeline unable to withstand either a single displacement characteristic of a future large earthquake or the expected displacement from long-term tectonic creep. As stated on MND page 2.F-7, PG&E found no documents that provide a record of past tectonic creep monitoring nor has PG&E reported problems attributable to tectonic creep. However, that does not necessarily mean no measurable fault creep has occurred. In any case, the affect of historical tectonic creep on the Pipeline is unknown (refer to MND page 2.F-7). Because of this uncertainty, the MND provided Mitigation Measure 2.F-1, which would require SPBPC to determine what affect, if any, tectonic creep has had on the existing pipeline. As stated in the comment, there is "no information regarding the Pipeline's current seismic fitness" and "no geological evaluation to determine the Pipeline's condition and the extent to which it has been affected by previous seismic events." Mitigation Measure 2.F-1 will accomplish the analysis requested by the commenter, as it requires that a civil or geotechnical engineer with expertise in seismic design and structural seismic response evaluate the effect of tectonic creep on the Pipeline prior to the start of Pipeline operations by SPBPC. Should this evaluation determine that creep displacement across the fault has rendered the Pipeline unable to withstand a future major seismic event on the active faults, or unable to accommodate expected tectonic creep during the operating lifetime of the Pipeline, SPBPC would be required to undertake

necessary repairs or modifications required for seismic retrofit. The evaluation must be submitted to CPUC staff for review of the analysis and recommended actions and the results of this evaluation must be reported to the State Fire Marshal.

It is not necessary to complete the seismic evaluation, as required under Mitigation Measure 2.F-1, prior to CPUC approval. Seismic evaluations aimed at determining the current structural condition, recommending an appropriate retrofit strategy, and installing required seismic retrofits for these types of facilities involve issues of standard engineering design practices, e.g., strengthening segments of the existing Pipeline. Current seismic and geotechnical engineering methods of earthquake design and retrofit are proven and reliable and can ensure the future seismic competence of a structure. The MMRP identifies a monitoring program to ensure mitigation measures are implemented. Notably, a recent Court of Appeals decision, recognizing the practical realities of the planning process, stated that "[m]itigation measures...need not specify precise details of design." Thus, an environmental document, in proposing mitigation, may permissibly "leave the details to engineers." (Ocean View Estates Homeowners Association, Inc. v. Montecito Water District (2004) 116 Cal. App. 4th 396, 400-401; see also Dry Creek Citizens Coalition v. County of Tulare (1999) 70 Cal. App. 4th 20,27-36).

In addition, the MND requires that, before the Pipeline is operated, its condition is assessed and that SPBPC must demonstrate that any necessary repairs or modifications are complete. Mitigation Measure 2.F-1 also requires SPBPC to comply with federal regulations (Title 49, Section 195) regarding regular pipeline inspection and inspection immediately following a seismic event or any other event that may affect the safety of the Pipeline.

With implementation of Mitigation Measure 2.F-1, the impacts associated with seismic events, would be reduced to a less than significant level.

Response F-38

The MND adequately describes the geologic and seismic setting of the region and the area of the proposed project. MND page 2.F-2 states that the 5,500-foot replacement pipeline segment is located on alluvial deposits. Of course, these alluvial deposits are not described in detail because that is not necessary to assess the potential geologic and seismic impacts for this MND. Rather, published geologic information provided from the California Geological Survey and the U.S. Geological Survey, which described the proposed 5,500-foot replacement pipeline segment area and an understanding of the seismic conditions of the region, was sufficient to identify an impact (Impact 2.F-2) that would be significant unless mitigation was incorporated. As stated in Mitigation Measure 2.F-2, a geotechnical analysis would be

conducted prior to commencing construction. The comment reiterates this by stating that the engineering analysis would "occur in the future." This is correct, the geotechnical analysis necessary to determine potential design parameters of the project would occur after project approval and before the project is constructed, as is commonly the case. Geotechnical evaluations are usually completed at a particular time during the design phase of a project (usually only after the project is approved) to ensure that critical seismic and soils data can be provided to the engineering design team so they can incorporate this data into the overall structural design. This is typical for engineering projects because data from the geotechnical analysis is a crucial element to design a facility that will withstand seismic loads.

It is not necessary to complete the geotechnical evaluation that is required under Mitigation Measure 2.F-2, prior to CPUC approval. Field studies, data analysis, calculation of seismic response, and presenting recommendations to a structural engineer, as completed in a standard geotechnical analysis, involve standard engineering methods that will not involve any further or greater impacts than those already disclosed throughout the MND for the replacement pipeline segment. Current geotechnical engineering methods of analysis are proven and reliable and can ensure that any geotechnical problem areas underlying a project site can be identified and remedied. Recommended actions to correct geotechnical deficiencies of a project are standard engineering procedures that when applied, can ensure the future competence of the structural foundation. See also, Response F-38 regarding mitigation deferral. With implementation of Mitigation Measure 2.F-2, geologic impacts associated with the replacement pipeline segment would be less than significant.

Response F-39

The MND recognizes that construction activities associated with the 5,500 foot replacement pipeline segment could encounter contaminated soil and/or groundwater. With the implementation of Mitigation Measures 2.G-5a and 2.G-5b, these impacts would be reduced to a less than significant level.

Not only does Mitigation Measure 2.G-5a require a Phase I Environmental Site Assessment prior to construction of the replacement pipeline segment, but it also requires a Phase II assessment if the Phase I assessment concludes that there is contamination along the route. Mitigation Measure 2.G-5a states that the Phase II assessment must be designed to quantify levels of contamination along the route and must define appropriate measures for protecting construction workers and the general public from exposure to impacted materials. The mitigation measure also states that the Phase II assessment must be submitted to the CPUC for review and approval. Construction of the replacement pipeline segment would not go forward until adoption of appropriate measures to protect construction workers and the

general public from exposure to hazardous materials. The Phase I and/or Phase II site assessments will address all areas that would be subject to disturbance from the replacement pipeline segment. If the Phase I or II assessments indicate a potential for trenching or tunneling through impacted areas, SPBPC would prepare an environmental site health and safety plan (in accordance with OSHA standards) to address worker safety hazards. If a route is altered and extends beyond the area covered by the Phase I or Phase II assessments, additional Phase I and/or Phase II assessments would be required before construction could occur along that sector. In addition, Mitigation Measure 2.G-5b requires that impacted soil generated by construction activities be contained on-site and sampled prior to disposal at an appropriate facility or potential re-use at the project site. The measure also states that the CPUC mitigation monitor shall monitor compliance with this measure. Therefore, the mitigation measures identified in the MND ensure that construction of the replacement pipeline segment would have less than significant impacts to hazards.

Response F-40

The issue raised by the commenter of why future pumping station(s) cannot be addressed in this MND is discussed in Master Response for *Project Description*.

Response F-41

According to CEQA Guidelines 15126.4(a)(1)(B), formulation of mitigation measures should not be deferred until some future time. It is well settled, however, that an environmental document may specify performance standards that would mitigate the significant effect of the project and that such measures do not constitute an improper deferral of mitigation. See, e.g., *Sacramento Old City Association v. City Council of Sacramento* (1991) 229 Cal.App.3d 1011.

The mitigation articulated in the MND either details specific measures or identifies mandatory performance standards. Mitigation Measure 2.A-1a, requiring preparation of submittal of an aesthetic resources plan, sets forth specific measures that must be included in the Plan including details of methods of shielding and placement of new above-ground valve stations and details of measure to be taken to restore the replacement pipeline segment area to pre-project conditions. These measures are also set forth in the Mitigation Monitoring and Reporting Program (MMRP) that is included with this Final MND document (Appendix C of this MND). The MMRP identifies a monitoring program to ensure mitigation measures are implemented. See also, Response F-37 regarding mitigation deferral.

Response F-42 Please see Response F-41.

Response F-43

Please see Responses F-37 and F-41. Details associated with the valves stations are not yet known; however, the aesthetics resources plan that is required by Mitigation Measure 2.A-1a is required to include details of the methods of shielding and placement of new above-ground valve stations that would be viewable where no such facilities currently exist and also must include specific measures to ensure that the above-ground valve stations are appropriately shielded from view.

Response F-44

As stated on MND pages 1-20 and 1-21, potential environmental effects from future demolition of the Hercules Pump Station by SCVHG will be the subject of a future CEQA document prepared by the City of Hercules as part of SCVHG's application to demolish and develop the Pump Station property. See also, Master Response for *Project Description* regarding possible future pumping station(s). While demolition of the Pump Station is likely, SCVHG has submitted no application to do this and CPUC approval of the proposed pipeline transfer carries no implied approval of this future action by SCVHG. For the MND to evaluate the effects of demolition of the Pump Station, substantial information about SCVHG's proposed methods of demolition, location of sensitive receptors, types of mitigation proposed as well as consultation with the City of Hercules, the Bay Area Air Quality Management District (BAAQMD), and DTSC would be necessary. No such information is available and it would be clearly speculative to make assumptions of this future process. Furthermore, once ownership of the Pump Station property has been transferred to SCVHG, the CPUC would have no jurisdictional ability to ensure that any necessary mitigation measures be enforced. This responsibility rests with the City of Hercules, which will properly review SCVHG's future application for demolition and future development of the Hercules Pump Station property.

Please see Master Response for *Project Description* for additional related information.

Response F-45

The commenter is correct that the MND does not present historical operational air emission levels from the Pipeline. The only sources of routine air emissions from the existing Pipeline were the product heaters at the Hercules Pump Station. These heaters would be abandoned along with the Pump Station property. As a result of this abandonment, the Pipeline's potential operational air emissions would decrease. SPBPC may in the future, seek to add similar emission sources as part of a future pumping station, there is no certainty of SPBPC's need for such a facility as discussed in Master Response for *Project Description*. Such additions of air emission sources would be subject to new permitting and review by the BAAQMD. The commenter's assertions about the adequacy of the project baseline are addressed in Response F-5. Please see Master Response for *Project* 

Description for a full discussion of future pipeline uses and future permitting processes as considered in this document. The commenter also asserts that traffic-related air emission should be estimated from future pipeline operation. For the same reasons discussed in Master Response for *Project Description*, such air emissions cannot be estimated because it is unknown whether such emissions would occur and if so, the location amount and the type of such emissions. Furthermore, such traffic-related air emissions would be related with future tie-in points and/or future pumping station(s).

#### Response F-46

The commenter correctly presents the conclusion of the MND Air Quality analysis that construction of the 5,500-foot replacement pipeline segment would result in a significant air quality impact. This finding of significant air quality impact by the MND follows the BAAQMD's CEQA Guidelines approach to air quality construction impacts, i.e., most construction impacts although short term in nature are significant. Because of this, the BAAQMD CEQA Guidelines provide a list of recommended mitigation measures (much longer than those cited by the commenter) to apply to construction-related air quality impacts that reduce such impacts to a less than significant level. This BAAQMD methodology was followed and applied to the MND and are presented in Mitigation Measure 2.C-1. These measures are industry standard measures for construction dust control and construction equipment exhaust reduction; when applied as a whole have been historically effective in reducing air quality impacts from construction emissions.

"SPBPC shall submit documentation to the CPUC that SPBPC has made a binding commitment to participate in BAAQMD prescribed measures and has given notice of such participation to the Planning Director of the BAAQMD. The CPUC's mitigation monitor shall verify compliance."

This required action provides the CPUC with a means to insure SPBPC's commitment to these measures (as specified in Mitigation Measure 2.C-1) and a requirement for the CPUC to monitor SPBPC's compliance during construction. For example, in the case of establishing a carpooling strategy for construction workers cited by the commenter, SPBPC would have to provide their strategy for their workers and contractors to the CPUC for review and approval prior to the start of construction. Such a plan would depend on the labor force necessary and the location of the construction workers.

- Response F-47 Please see Response F-44.
- Response F-48 Please see Master Response for *Project Description* for a detailed response to these issues raised by the commenter.


Response F-49 Please see Master Response for *Project Description* for a detailed response to these issues raised by the commenter.

- Response F-50 Please see Master Response for *Project Description* for a detailed response to these issues raised by the commenter.
- Response F-51 Please see Response A-1.

than significant.

- Response F-52 The commenter refers to the EIR prepared for the 1998 second round of divestiture of PG&E power plants. While it is true that one aspect of both the projects mentioned by the commenter (the 1998 power plant divestiture and the proposed sale of the Pipeline) is the same, i.e., both result in a transfer of ownership, the 1998 divestiture was different in another important aspect. In 1998, with the sale of PG&E's power plant, the CPUC had no further jurisdiction over those assets under the sale agreement. Thus, there could be no assurance of the implementation of any mitigation measure on unknown future owners. This was one of the main reasons that an EIR was prepared; however, it was not the only reason. For this proposed project (sale of the Pipeline), the sale of the Pipeline is to a known future owner (SPBPC), SPBPC's future intents for the Pipeline are part of their application, and SPBPC will be a regulated utility subject to future environmental review and jurisdiction of the CPUC. These facts makes the two cases substantially different in that the CPUC's has the authority to insure that the proposed mitigation measures presented in this MND will be implemented to ensure that all potential environmental impacts will be less
- Response F-53 Please see Master Response for *Project Description* for a detailed response to these issues raised by the commenter.
- Response F-54 Please see Master Response for *Project Description* for a detailed response to these issues raised by the commenter.
- Response F-55 The commenter requests that the CPUC prepare an EIR prior to approval or denial of the proposed project. Please see Response A-1.





December 27, 2004

Ms. Heidi Vonblum Environmental Science Associates 225 Bush Street, Suite 1700 San Francisco, CA 94104

SUBJECT: Draft Negative Declaration (Revised) for Pacific Gas & Electric

Company's Richmond-to-Pittsburg Pipeline Divestiture

BCDC Permit File: 2-74; SCH#: 2001102139

#### Dear Ms. Vonblum:

Thank you for the opportunity to comment on the Draft Negative Declaration for Pacific Gas and Electric Company's proposed Richmond-to-Pittsburg Pipeline Divestiture (MND). Although the San Francisco Bay Conservation and Development Commission (Commission) has not reviewed the document, the following are staff comments based on our review of the Negative Declaration in the context of the Commission's authority under the McAteer-Petris Act (California Government Code Sections 66600 et seq.) and the federal Coastal Zone Management Act. The Commission exercises authority over San Francisco Bay to the line of mean high tide, including all sloughs and marshlands lying between mean high tide and five feet above mean sea level. The Commission also has jurisdiction within a shoreline band between the edge of the Bay and a line 100 feet landward and parallel to the shoreline. Any person or government agency wishing to place fill, extract materials, or to make any substantial change in use to any land, water or structure within the Commission's jurisdiction requires a permit from the Commission. The Commission can issue a permit if the proposed project is consistent with the McAteer-Petris Act and the provisions of the San Francisco Bay Plan (Bay Plan).

We understand from the MND that Pacific Gas and Electric proposes to sell its Richmond-to-Pittsburg fuel oil pipeline. The sale would include PG&E's Hercules Pump Station, with 44 acres of property, as well as the pipeline from its point of origin in Richmond to the Mirant Pittsburg Power Plant in Pittsburg. The pump station and surrounding property is proposed to be removed from public utility service and the soil treated for residential or commercial use. This action would require separate environmental review by the City of Hercules, and is not covered by the MND.

The MND studies potential environmental impacts related to the transfer and to the future operation of the pipeline, as well as the reconstruction of a 5,500 foot replacement pipeline segment to replace a 4,000 foot pipeline section in the City of Martinez. The pipeline, though currently not in operation, was originally approved by the Commission in 1975 (Permit 2-74). As stated in the MND, the new owner of the pipeline would be responsible for construction of the new pipeline segment and future operation of the pipeline and any associated mitigation measures.

olimon from 1985, in the control of the modes of the control of the material General of the production for the The control of the control of the state of the section of the control of the first of the Control of the

G-2

G-1

G-3

Heidi Vonblum December 27, 2004 Page 2

We understand that the original 4,000 foot section of pipeline was decommissioned to allow placement of two additional railroad tracks and the relocation of the Martinez rail station. Consequently, a greater length of pipeline is required to circumvent this area. This section is proposed to leave the rail right of way and run northward along Ferry Street, then westerly along an easement granted by the city and the East Bay Regional Park District that demarks the southern boundary of the Martinez Regional Shoreline at this point, continue southerly along the easement as it parallels Berrellesa Street until Embarcadero Street, then continue westerly along Embarcadero until it meets the existing pipeline.

G-4

The MND describes the proposed pipeline replacement section as crossing two creeks, tidally influenced Alhambra Creek and an unnamed tributary to the creek near Ferry Street. The document correctly states that a permit would be needed from a number of public agencies, including the Commission, to cross below the grade of the creek bed. The MND states that the depth to which the pipeline would be placed would prevent hydrologic impacts to Alhambra Creek. Were there to be even a minor leak along the pipeline, it could adversely affect Bay resources, particularly at points where the line crosses a watercourse that leads to the Bay. The MND proposes remotely-operated valves that, in the event of a suspected leak, could be closed where the new pipeline section would cross Alhambra Creek and the unnamed drainage; the document asserts that this measure would provide optimum protection against spills in this area.

G-5

According to the MND, at this time there are no known sections along the existing pipeline beyond the section to be replaced in need of repair. The MND describes how, even though the 4,000 foot portion of the pipeline was capped and taken out of service in 1998, the company has continued to maintain and periodically test the remaining 35 miles of pipeline. The MND states that the pipeline incorporates a leak detection system and that prior to any future operation, the new owner would review all inspection records as well as conduct its own inspections, submitting its findings to the State Fire Marshall for approval. A new spill and containment plan would be submitted to the Fire Marshall as well as the Department of Fish and Game Office of Oil Spill Prevention and Response prior to restoring operation. All required maintenance and reporting would continue once the repaired pipeline was approved for operation, with safety oversight and regulation by the State Fire Marshall.

G-6

The MND correctly states that the Commission would require a permit for construction of the replacement section, to include conditions to protect sensitive habitat, a site restoration and monitoring plan and adequate safety measures. The Commission also would want to be assured that all precautions would be in place to avoid potential oil spills during construction as well as during future operation of the pipeline.

G-7

If you should have any questions, please do not hesitate to contact me at 415.352-3644 or lindas@bcdc.ca.gov. At such time a permit application is to be prepared, the applicant should contact our chief of permits, Bob Batha. Thank you again for the opportunity to review the Negative Declaration for PG&E's Richmond-to-Pittsburg Pipeline Divestiture.

G-8

Sincerely,

LINDA SCOURTIS Coastal Planner

### LETTER G – SAN FRANCISCO BAY CONSERVATION AND DEVELOPMENT COMMISSION

- Response G-1 The commenter summarizes its regulatory authority and responsibilities.

  This comment is a general statement and does not state a specific concern or question regarding a significant environmental impact or the adequacy of the MND.
- Response G-2 The commenter describes the proposed project. In general, this understanding contained in the comment is accurate. While it is correct that removal of the Pump Station from public utility service is part of the project, remediation and development of the Pump Station property is not. Please refer to Master Response for *Project Description*.
- Response G-3 The commenter describes the proposed project. In general, this understanding contained in the comment is accurate.
- Response G-4 The commenter describes the proposed project. In general, this understanding contained in the comment is accurate.
- Response G-5 The commenter describes the proposed project. In general, this understanding contained in the comment is accurate.
- Response G-6 The commenter describes the proposed project. In general, this understanding contained in the comment is accurate.
- Response G-7

  The comment notes that the MND accurately describes the permits needed for construction of the 5,500-foot replacement pipeline segment. Regarding avoidance of potential oil spills during construction activities, see Mitigation Measure 2.G-1 on MND page 2.G-8. Mitigation Measure 2.G-1 requires SPBPC and/or its contractors to implement construction best management practices to avoid the improper use or inadvertent release of hazardous materials such as fuels, oils, solvents, and glues into the environment. Regarding avoidance of oil spills during operation of the Pipeline, safety oversight and regulation by the State Fire Marshall would help to ensure the avoidance of potential hazards to the public caused by any future operation of the Pipeline.
- Response G-8 This comment is a general statement and does not state a specific concern or question regarding a significant environmental impact or the adequacy of the MND.

### DEPARTMENT OF TRANSPORTATION

111 GRAND AVENUE P. O. BOX 23660 OAKLAND, CA 94623-0660 PHONE (510) 286-3505 FAX (510) 286-5559 TTY (800) 735-2929



January 6, 2005

CC000191 SCH2001102139

Mr. Billie Blanchard California Public Utilities Commission 505 Van Ness Avenue, 4th Floor San Francisco, CA 94102-3298

Dear Mr. Blanchard:

Pacific Gas and Electric Company's Richmond-To-Pittsburg Pipeline Divestiture - Draft Mitigated Negative Declaration (Revised)

Thank you for continuing to include the California Department of Transportation (Department) in the environmental review process for the proposed project. We have reviewed the Draft Mitigated Negative Declaration (Revised) for the Pacific Gas and Electric Company's Richmond-To-Pittsburg Pipeline Divestiture and have the following comments to offer:

H-1

Encroachment in State Right of Way

Any work or traffic control within the State right-of-way (ROW) will require an encroachment permit from the Department. To apply for an encroachment permit, submit a completed encroachment permit application, environmental documentation, and five (5) sets of plans (in metric units) which clearly indicate State ROW to the following address:

Mr. Sean Nozzari, District Office Chief Office of Permits California Department of Transportation, District 04 P. O. Box 23660 Oakland, Ca 94623-0660

Mr. Billie Blanchard January 6, 2005 Page 2

Should you require further information or have any questions regarding this letter, please call Lisa Carboni of my staff at (510) 622-5491.

Sincerely,

TIMOTHYC. SABLE District Branch Chief

IGR/CEQA

c: State Clearinghouse

#### LETTER H – STATE OF CALIFORNIA DEPARTMENT OF TRANSPORTATION

Response H-1 This comment is a general statement and does not state a specific concern or question regarding a significant environmental impact or the adequacy of the MND. The comment states that the commenter has reviewed the MND and has comments, as discussed below.

Response H-2 The commenter states that any work or traffic control within the State right-of-way will require an encroachment permit from the Department and gives direction regarding the application process for an encroachment permit. The comment is noted and the text of MND page 1-27 will be revised as follows:

#### Other Permits for Resumption of Pipeline Operations by SPBPC

• • •

Encroachment permits from the <u>State of California Department of Transportation</u>, East Bay Regional Park District, City of Richmond, City of San Pablo, City of Pinole, City of Martinez, City of Pittsburg, and Contra Costa County; and

...

#### REFERENCES

- Lambert, Jo Lynn, Best Best & Krieger LLP, written communication, January 12, 2005.
- Lacourciere, Paul C., Response to PG&E Richmond to Pittsburg Fuel Oil Pipeline Divestiture Application Nos. A.00-05-035 and A.00-12-008 Data Request #3, January 6, 2005.
- Pacific Gas and Electric Company (PG&E), Supplement to Proponents Environmental Assessment to Establish Market Value for and Sell its Richmond-to-Pittsburg Fuel Oil Pipeline and Hercules Pump Station Pursuant to Public Utilities code Section 367 (B) and 851. Application Number 00-05-035, May 2004.
- Smith, Nanci, Public Land Management Specialist, California State Lands Commission, written communication, October 13, 2004.
- Wenninger, Nancy, Land Acquisition Manager, East Bay Regional Park District, written communication, January 19, 2005.

### **APPENDICES**

### **APPENDIX A**

SPECIAL STATUS SPECIES REPORTED OR POTENTIALLY OCCURRING IN THE PROJECT AREA

Common name	Listing Status	Habitat
Scientific name	USFWS/ CDFG/CNPS	Requirements

#### SPECIES LISTED OR PROPOSED FOR LISTING

SILC	LES LISTED ON I NOI OSED I	OK EIDTING
Fish		
Delta smelt Hypomesus transpacificus	FT/CT	Restricted to the Sacramento-San Joaquin Delta, including Suisun and San Pablo Bays and the Carquinez Strait
Steelhead-Central Valley ESU Oncorhynchus mykiss	FT/	Spawn in the Sacramento and San Joaquin Rivers and their tributaries, migrate through San Francisco and Suisun Bays, as well as the Delta region
Chinook salmon—Central Valley spring- run <i>Oncorhynchus tshawytscha</i> Critical Habitat designated	FT/CT	Spawning and rearing restricted to Sacramento River basin, migrate through San Francisco Bay and Sacramento-San Joaquin Delta
Sacramento splittail Pogonichthys macrolepidotus	FT/CSC	Slow moving rivers, dead end sloughs, require flooded vegetation for spawning and foraging for young
Amphibians		
California red-legged frog Rana aurora draytonii	FT/CSC	Breed in stock ponds, pools, and slow-moving streams with emergent vegetation for escape cover and egg attachment, where water is seasonal often utilizes mammal burrows in upland habitat for aestivation
Birds		
Swainson's hawk Buteo swansoni	FSC/CT	Breeds in riparian areas and oak savannah, requires adjacent foraging habitat such as grasslands or fields supporting rodent populations
Bald eagle Haliaeetus leucocephalus	FT/CE	Nests and forages on inland lakes, reservoirs, and rivers; winter foraging at lakes and along major rivers.
California black rail  Laterallus jamaicensis coturniculus	FSC/CT	Nests and forages in tidal emergent wetland with pickleweed and cordgrass
California clapper rail Rallus longirostris obsoletus	FE/CE	Nests and forages in emergent wetlands with pickleweed, cordgrass, and bulrush
Bank swallow Riparia riparia	/CT	Nests primarily in riparian and other lowland habitat, requires vertical banks or cliffs with fine textured or sandy soils near water
California least tern Sterna antillarum browni	FE/CE	Colonial breeder on bare or sparsely vegetated flat substrates including sand beaches, alkali flats, land fills, or paved areas

Common name Scientific name	Listing Status USFWS/ CDFG/CNPS	Habitat Requirements
SPE	CIES LISTED OR PROPOSED F	FOR LISTING
Mammals		
Salt marsh harvest mouse Reithrodontomys raviventris	FE/CE	Saline emergent marsh with dense pickleweed
Plants		
Soft bird's beak  Cordylanthus mollis ssp. mollis	FE/CR/List 1B	Coastal salt marsh
Mason's lilaeopsis Lilaeopsis masonii	FSC/CR/List 1B	Brackish or freshwater marshes and swamps, riparian scrub
California seablite Suaeda californica	FE//List 1B	Coastal salt marshes and swamps
FEDERA	AL OR STATE SPECIES OF SPE	CCIAL CONCERN
Invertebrates		
California linderiella Linderiella occidentalis	FSC/	Seasonal pools in intact grasslands where alluvial soils are underlaid by hardpan or in sandstone depressions
Fish		
Sacramento perch Archoplites interruptus	FSC/CSC	Slow moving sloughs, streams, rivers, and lakes
Green sturgeon Acipenser medirostris	FSC/CSC	Estuaries, lower reaches of large rivers, and salt or brackish water off river mouths, ascends far up Trinity and Klamath rivers, CA
River lamprey  Lampetra ayresi	FSC/CSC	Pacific Ocean and estuaries; spawning in coastal streams from Alaska to San Francisco Bay
Pacific lamprey Lampetra tridentata	FSC/	Pacific Ocean and estuaries; spawning in coastal streams from Alaska to Baja California
Longfin smelt Spirinchus thaleichthys	FSC/	Nearshore; bays and estuaries, ascends coastal streams from October to December to spawn
Reptiles		
Northwestern pond turtle Clemmys marmorata marmorata	FSC/CSC	Freshwater ponds and slow streams, marshes, rivers, and irrigation ditches with upland sandy soils for laying eggs
Birds		
Cooper's hawk Accipiter cooperi	/CSC	Nests in riparian growths of deciduous trees and live oak woodlands

Common name	Listing Status	Habitat
Scientific name	USFWS/ CDFG/CNPS	Requirements

#### FEDERAL OR STATE SPECIES OF SPECIAL CONCERN

Birds (cont.)		
Sharp-shinned hawk Accipiter striatus	/CSC	Nests in riparian growths of deciduous trees and live oaks
Tricolored blackbird Agelaius tricolor	FSC/CSC	Riparian thickets and emergent vegetation near open water
Grasshopper sparrow  Ammodramus savannarum	FSC/	Pastures, grasslands, old fields
Golden eagle Aquila chrysaetos	/CSC	Open hills with grassland, open scrub, adequate prey base, large trees or cliffs for nesting
Short-eared owl Asio flammeus	FSC/CSC	Fresh water and salt marshes and swamps, lowland meadows, irrigated fields
Western burrowing owl Athene cunicularia hypugea	FSC/CSC	Nests in mammal burrows in open, sloping grasslands
Black tern Chlidonias niger	FSC/CSC	Freshwater lakes, marshes, ponds, and flooded agricultural fields
Northern harrier Circus cyaneus	/CSC	Mostly nests in emergent vegetation, wet meadows or near rivers and lakes, but may nest in grasslands away from water.
Yellow warbler Dendroica petechia brewsteri	/CSC	Prefers riparian habitat with willows, cottonwoods, sycamores, or alders for nesting and foraging
White-tailed kite Elanus leucurus	FSC/	Nests near wet meadows and open grasslands dense oak, willow or other large tree stands.
California horned lark  Eremophila alpestris actia	FSC/CSC	Short grass prairie, fallow grain fields, open areas with short vegetation
Saltmarsh common yellowthroat Geothlypis trichas sinuosa	FSC/CSC	Saline and freshwater marshes
Suisun song sparrow Melospiza melodia maxillaris	FSC/CSC	Brackish water marshes and sloughs with cattails, tules, and pickleweed
Long-billed curlew Numenius americanus	FSC/CSC	Lake beaches, nests in both dry and wet uplands
Mammals		
San Pablo vole  Microtus californicus sanpabloensis	/CSC	Salt-marshes
Suisun shrew Sorex ornatus sinuosus	FSC/CSC	Tidal marshes, require dense low cover above the mean tide line for nesting and foraging

Common name	Listing Status	Habitat
Scientific name	USFWS/ CDFG/CNPS	Requirements

#### FEDERAL OR STATE SPECIES OF SPECIAL CONCERN

Mammals (cont.)		
Salt marsh wandering shrew Sorex vagrans halicoetes	FSC/CSC	Salt-marshes
Plants		
Suisun marsh aster Aster lentus	FSC//List 1B	Brackish and freshwater marshes, sloughs
Mt. Diablo fairy lantern Calochortus pulchellus	//List 1B	Chaparral, cismontane woodland, riparian woodland, valley and foothill grassland
Point Reyes bird's beak Cordylanthus maritimus ssp. palustris	FSC//List 1B	Coastal salt marsh
Diablo helianthella Helianthella castanea	FSC//List 1B	Openings in chaparral and broadleaved upland forest
Rose-mallow Hibiscus lasiocarpus	//List2	Freshwater marshes and swamps, sloughs
Carquinez goldenbush Isocoma arguta	FSC//List 1B	Valley and foothill grassland, alkaline soils, flats
Delta tule pea  Lathyrus jepsonii var. jepsonii	FSC//List 1B	Freshwater and brackish marshes and swamps, usually on marsh and slough edges
Delta mudwort  Limosella subulata	//List 2	On mud banks in freshwater and brackish marshes and swamps, riparian scrub
Robust monardella <i>Monardella villosa</i> ssp. <i>globosa</i>	FSC//List 1B	Cismontane woodland, openings in chaparral
Hairless popcorn-flower Plagiobothrys glaber	FSC//List 1A	Coastal salt-marsh, alkaline flats, meadows, and seeps
Slender-leaved pondweed Potemogeton filiformis	//List 2	Shallow areas in freshwater marshes and swamps
Eel-grass pondweed  Potemogeton zosteriformis	//List 2	Freshwater swamps and marshes
Saline clover Trifolium depauperatum var. hydrophilum	FSC//List 1B	Marshes and swamps, mesic alkaline areas in valley and foothill grassland

#### SENSITIVE PLANT COMMUNITIES

Name	Global Rank	State Rank
Coastal and valley freshwater marsh	G3	S2.1
Coastal brackish marsh	G2	S2.1
Northern coastal salt marsh	G3	S3.2

#### **Status codes:**

#### FEDERAL: (U.S. Fish and Wildlife Service)

FE = Listed as Endangered (in danger of extinction) by the Federal Government

FT = Listed as Threatened (likely to become Endangered within the foreseeable future) by the Federal Government.

FP = Proposed for Listing as Endangered or Threatened

FC = Candidate to become a *proposed* species

FSC = Federal Species of Concern

#### STATE: (California Department of Fish and Game)

CE = Listed as Endangered by the State of California

CT = Listed as Threatened by the State of California

CR = Listed as Rare by the State of California (plants only)

CSC = California Species of Special Concern

3503.5=Protection for nesting species of Falconiformes (hawks) and Strigiformes (owls)

#### California Native Plant Society

List 1A=Plants presumed extinct in California

List 1B=Plants rare, Threatened, or Endangered in California and elsewhere

List 2= Plants rare, Threatened, or Endangered in California but more common elsewhere

List 3= Plants about which more information is needed

List 4= Plants of limited distribution

SOURCE: CNDDB (2004)

### **APPENDIX B**

CERTIFICATE OF SERVICE AND DISTRIBUTION LIST FOR DRAFT MND

### **CERTIFICATE OF SERVICE**

I, \_\_\_\_\_, certify that I have on this date caused the following:

Notice of Publication of the Mitigated Negative Declaration, regarding the Pacific Gas and
Electric Company's (PG&E's) Application (No. 00-05-035) to the California Public Utilities
Commission to sell its Richmond-to-Pittsburg Fuel Oil Pipeline to the San Pablo Bay Pipeline
Company (SPBPC), a subsidiary of ConocoPhillips Corporation, under Section 851 of the Public
Utilities Code (PUC) and the separate SPBPC application (No. 00-12-008) to own and operate the
Pipeline as a common carrier pipeline corporation under Sections 216 and 228 of the PUC to be
served by United States Postal Service mail to the owners of property adjacent to the Richmond-
to-Pittsburg Fuel Oil Pipeline and Hercules Pump Station property.
I declare under penalty of perjury pursuant to the laws of the State of California that the
foregoing is true and correct.
Executed on March 11, 2004 in San Francisco, California.
TT : 1: X7 — 1.1
Heidi Vonblum

The following parties received copies of the Final Mitigated Negative Declaration related to Pacific Gas and Electric Company's application (No. 00-05-035) to the California Public Utilities Commission to sell its Richmond-to-Pittsburg Fuel Oil Pipeline to the San Pablo Bay Pipeline Company (SPBPC), a subsidiary of ConocoPhillips Company, under Section 851 of the Public Utilities Code (PUC) and the separate SPBPC application (No. 00-12-008) to own and operate the Pipeline as a common carrier pipeline corporation under Sections 216 and 228 of the PUC:

Name	Title	Organization	Address	City	State	Zip Code
Michael A. Sakamoto	City Manager	City of Hercules	111 Civic Drive	Hercules	CA	94547
Louise Rice- Lawson	Director of Economic Development	City of Hercules	111 Civic Drive	Hercules	CA	94547
James D. Squeri	Attorney At Law	Goodin Macbride Squeri Ritchie & Day LLP - SCVHG	505 Sansome Street, Suite 900	San Francisco	CA	94111
Peter W. Hanschen	Attorney At Law	Morrison & Foerster LLP – SPBPC	101 Ygnacio Valley Road, Suite 450	Walnut Creek	CA	94596
Roy A. Clarke		San Pablo Bay Pipeline Company	1660 West Anaheim	Wilmington	CA	90744
Jeff Dill	Attorney At Law	San Pablo Bay Pipeline Company	1660 West Anaheim	Wilmington	CA	90744
Frank Nicoletti		Santa Clara Valley Housing Group	404 Saratoga Avenue, Suite 100	Santa Clara	CA	95050
Bass Basavaraj		Trident Environmental and Engineering	110 L Street, Suite 1	Antioch	CA	94509
L. Elizabeth Strahlstrom	Attorney At Law	Pillsbury Winthrop LLP – Chevron	50 Fremont Street	San Francisco	CA	94105
Edward Kurz	Law Department	Pacific Gas & Electric Company	77 Beale Street Mail Code: B30A	San Francisco	CA	94105
Paul C. Lacourciere	Attorney At Law	Thelen Reid & Priest LLP – Shell Pipeline Company, LLP	101 Second Street, Suite 1800	San Francisco	CA	94105

Name	Title	Organization	Address	City	State	Zip Code
Doreen Matthews	City Clerk	City of Hercules	111 Civic Drive	Hercules	CA	94547
Richard Pearson	Deputy Community Development Director	City of Martinez	525 Henrietta Street	Martinez	CA	94553
Morty Prisament	Senior Planner	City of Richmond	1401 Marina Way South	Richmond	CA	94804
Adele Hoe	Public Works	City of San Pablo	1 Alvarado Square	San Pablo	CA	94806
Elizabeth Dunn	City Planner	City Pinole	2131 Pear Street	Pinole	CA	94564
Randy Jerome	Planning Director	City Pittsburg	65 Civic Avenue	Pittsburg	CA	94565
Stephen L. Weir	County Clerk- Recorder	Contra Costa County	P.O. Box 350	Martinez	CA	94553
Catherine Kutsuris	Deputy Director of Current Planning	Contra Costa County Community Development	651 Pine, 4th Floor - North Wing	Martinez	CA	94553
Janet Naito	Senior Hazardous Substance Scientist	Department of Toxic Substances Control	700 Heinz Avenue, Suite 200	Berkeley	CA	94710
Denise Tsuji	Unit Chief, Northern California – Coastal Cleanup Operations Branch	Department of Toxic Substances Control	700 Heinz Avenue, Suite 200	Berkeley	CA	94710
Brad Olson	Environmental Programs Manager	East Bay Regional Park Department	PO Box 5381	Oakland	CA	94605
Chad Graff	Attorney at Law	Miller Brown & Dannis – WCCUSD	71 Stevenson Street, 19th Floor	San Francisco	CA	94105
Alfred A. Cabral	Attorney at Law	Pelletreau, Alderson & Cabral – City of Hercules	3260 Blume Drive, Suite 410	Richmond	CA	94806

Name	Title	Organization	Address	City	State	Zip Code
Linda Scourtis	Coastal Planner	San Francisco Bay Conservation and Development Commission	50 California Street, Suite 2600	San Francisco	CA	94111
Albert Lopez	Planning Division Manager	City of San Pablo	1 Alvarado Square	San Pablo	CA	94806
Jo Lynn Lambert	Attorney At Law	Best Best & Krieger LLP – PG&E	3750 University Avenue, P.O. Box 1028	Riverside	CA	92502 1028
Adrienne Blalock	Director of Bond Facilities	West Contra Costa School District	1108 Bissell Avenue	Richmond	CA	94801 3135
Louis M. Meunier	racinues	District	428 Loring Avenue	Crockett	CA	9452:
Timothy C.	District Branch Chief	Department of Transportation	111 Grand Avenue	Oakland	CA	9462: 0660
Michael Mandell	Brunen emer	Archer Norris	2033 North Main Street Suite 800	Walnut Creek	CA	94590
John Desmond			7064 Stagecoach Circle	Roseville	CA	9574
Richard Duncan			1231 Escobar Street	Martinez	CA	9455

## **APPENDIX C**

### MITIGATION MONITORING AND REPORTING PROGRAM

#### PUBLIC UTILITIES COMMISSION

505 VAN NESS AVENUE SAN FRANCISCO, CA 94102-3298



# MITIGATION MONITORING AND REPORTING PROGRAM

PACIFIC GAS & ELECTRIC COMPANY'S RICHMOND-TO-PITTSBURG PIPELINE DIVESTITURE (APPLICATION NOS. 00-05-035 AND 00-12-008)

#### INTRODUCTION

This document describes a proposed mitigation monitoring and report program (MMRP) for ensuring the effective implementation of the mitigation measures required for the California Public Utilities Commission (CPUC) approval of the Pacific Gas and Electric Company (PG&E) and San Pablo Bay Pipeline Company (SPBPC) applications concerning the sale of Richmond-to-Pittsburg Fuel Oil Pipeline and Hercules Pump Station. All mitigations are presented in a Table provided at the end of this MMRP.

If the project is approved, the MMRP should serve as a self-contained general reference for the Mitigation Monitoring Program adopted by the Commission for the project. If and when a project has been approved by the Commission, the CPUC will compile the Final Plan from the Mitigation Monitoring Program in the Final MND, as adopted.

#### California Public Utilities Commission – MMRP Authority

The California Public Utilities Code in numerous places confers authority upon the CPUC to regulate the terms of service and the safety, practices and equipment of utilities subject to its jurisdiction. It is the standard practice of the CPUC, pursuant to its statutory responsibility to protect the environment, to require that mitigation measures stipulated as conditions of approval be implemented properly, monitored, and reported on. In 1989, this requirement was codified statewide as Section 21081.6 of the Public Resources Code. Section 21081.6 requires a public agency to adopt a MMRP when it approves a project that is subject to preparation of a Mitigated Negative Declaration and where the MND for the project identifies potentially significant environmental effects. CEQA Guidelines Section 15097 was added in 1999 to further clarify agency requirements for mitigation monitoring and reporting.

The purpose of a MMRP is to ensure that measures adopted to mitigate or avoid significant impacts of a project are implemented. The CPUC views the MMRP as a working guide to facilitate not only

the implementation of mitigation measures by the project proponent, but also the monitoring, compliance and reporting activities of the CPUC and any monitors it may designate.

The Commission will address its responsibility under Public Resources Code Section 21081.6 when it takes action on PG&E's application for a Certificate of Public Convenience and Necessity. If the Commission approves the application, it will also adopt a Mitigation Monitoring, Compliance, and Reporting Program that includes the mitigation measures ultimately made a condition of approval by the Commission.

#### **Project Description**

The proposed sale would transfer ownership of PG&E's Hercules Pump Station (the "Pump Station") and its associated 44.2 acres of property, located in the city of Hercules, and the Pipeline from its point of origin in Castro Street (adjacent to the General Chemical facility) in the city of Richmond to the Mirant Pittsburg Power Plant in the city of Pittsburg. The Pipeline and Pump Station, collectively referred to herein as the "Assets," would be sold in their current "as-is, where-is, with all faults" condition to SPBPC. Subsequent to the Commission's decision authorizing the sale of the Assets, but prior to the actual sale by PG&E, ConocoPhillips has indicated that it intends to sell its sole ownership interest in SPBPC to the Santa Clara Valley Housing Group (SCVHG). SPBPC has indicated that upon completion of the sale by PG&E, it would then abandon the Pump Station and remove it from public utility service. SCVHG would then sell SPBPC to Shell and would retain the Pump Station and its associated 44.2 acres of property. SCVHG would demolish the Pump Station and likely remediate the land on which the Pump Station is located in order to reuse it for residential and/or commercial uses. Any action proposed for the Pump Station property by SCVHG would be subject to a separate environmental review by the City of Hercules. Ultimately, the Pipeline would be owned and operated by SPBPC, which would, per A.00-12-008, be operated as a subsidiary of Shell.

These Assets are still considered to be operational because PG&E has maintained all required permits and approvals and conducted all maintenance and inspections that are required for an operating system. Nevertheless, the State Fire Marshal classifies the Pipeline as "inactive" based on the history of use of the Pipeline in the 1990s and would require SPBPC, as the new owner, to submit a request to change the status of the Pipeline segments from "inactive" to "active" in order to use the Pipeline to transport petroleum products.

Because the CPUC must decide whether or not to approve the PG&E and SPBPC applications and because the applications may cause either direct or reasonably foreseeable indirect effects on the environment, California Environmental Quality Act (CEQA) requires the CPUC to consider the potential environmental impacts that could occur as the result of its decisions and to consider mitigation for any identified significant environmental impacts.

If the CPUC approves SPBPC's, application for authority to own and operate the Pipeline, SPBPC would be responsible for implementation of any mitigation measures governing both construction of the 5,500-foot replacement segment in Martinez and future operation of the Pipeline. Though other state and local agencies would have permit and approval authority over the construction of the

5,500-foot replacement pipeline segment, the CPUC would continue to act as the lead agency for monitoring compliance with all mitigation measures required by this MND. All approvals and permits obtained by SPBPC would be submitted to the CPUC for mitigation compliance prior to commencing the activity for which the permits and approvals were obtained.

In accordance with CEQA, the CPUC reviewed the impacts that would result from approval of the two applications. The activities considered include the sale of the pipeline by PG&E, the reconstruction of an isolated 4,000-foot section of the pipeline in Martinez, CA, and the future operation of the pipeline and pump station by SPBPC. The CPUC review concluded that all potential impacts could be mitigated to less than significant levels. PG&E and SPBPC have agreed to incorporate all the proposed mitigation measures into the project. CPUC has included the stipulated mitigation measures as conditions of approval of the two applications and has circulated an MND.

Based on the MND, approval of the two applications would have no impact or less than significant effects in the following areas:

- Agriculture
- Land Use and Planning
- Mineral Resources

- Population and Housing
- Recreation
- Mandatory Findings of Significance

The MND indicates that approval of the applications would result in potentially significant impacts in the areas of:

- Aesthetics
- Air Quality
- Biological Resources
- Cultural Resources
- Geology and Soils
- Hazards and Hazardous Materials

- Hydrology
- Noise
- Public Services
- Transportation and Traffic
- Utilities and Service Systems

#### **Roles and Responsibilities**

As the lead agency under CEQA, the CPUC is required to monitor this project to ensure that the required mitigation measures and Applicant Proposed Measures are implemented. The CPUC will be responsible for ensuring full compliance with the provisions of this MMRP and has primary responsibility for implementation of the monitoring program. The purpose of the monitoring program is to document that the mitigation measures required by the CPUC are implemented and that mitigated environmental impacts are reduced to the level identified in the Program. The CPUC has the authority to halt any activity associated with the sale of the Richmond-to-Pittsburg Fuel Oil Pipeline and Hercules Pump Station, as well as the future operation of the Pipeline if the activity is determined to be a deviation from the approved project or the adopted mitigation measures.

The CPUC may delegate duties and responsibilities for monitoring to other mitigation monitors or consultants as deemed necessary. Given the limited construction area for this project, the CPUC will probably find it necessary to only assign one monitor to the project. The CPUC, however, will ensure that the person delegated any duties or responsibilities is qualified to monitor compliance.

The CPUC, along with its mitigation monitor, will ensure that any variance process or deviation from the procedures identified under the monitoring program is consistent with CEQA requirements; no project variance will be approved by the CPUC if it creates new significant environmental impacts. As defined in this MMRP, a variance should be strictly limited to minor project changes that will not trigger other permit requirements, that does not increase the severity of an impact or create a new impact, and that clearly and strictly complies with the intent of the mitigation measure. A proposed project change that has the potential for creating significant environmental effects will be evaluated to determine whether supplemental CEQA review is required. Any proposed deviation from the approved project and adopted mitigation measures, including correction of such deviation, shall be reported immediately to the CPUC and the mitigation monitor assigned to the construction for their review and approval. In some cases, a variance may also require approval by a CEQA responsible agency.

#### **Enforcement and Responsibility**

The CPUC is responsible for enforcing the procedures for monitoring through the environmental monitor. The environmental monitor shall note problems with monitoring, notify appropriate agencies or individuals about any problems, and report the problems to the CPUC. The CPUC has the authority to halt any construction, operation, or maintenance activity associated with the project if the activity is determined to be a deviation from the approved project or adopted mitigation measures. The CPUC may assign its authority to their environmental monitor.

#### **Mitigation Compliance Responsibility**

The Applicants, PG&E and/or SPBPC are responsible for successfully implementing all the adopted mitigation measures in this MMRP. The MMRP contains criteria that define whether mitigation is successful. Standards for successful mitigation also are implicit in many mitigation measures that include such requirements as obtaining permits or avoiding a specific impact entirely. Additional mitigation success thresholds will be established by applicable agencies with jurisdiction through the permit process and through the review and approval of specific plans for the implementation of mitigation measures.

The Applicants shall inform the CPUC and its mitigation monitor in writing of any mitigation measures that are not or cannot be successfully implemented. The CPUC in coordination with its mitigation monitor will assess whether alternative mitigation is appropriate and specify to PG&E and/or SPBPC the subsequent actions required.

#### Dispute Resolution Process

This MMRP is expected to reduce or eliminate many of the potential disputes concerning the implementation of the adopted measures. However, in the event that a dispute occurs, the following procedure will be observed:

- **Step 1.** Disputes and complaints (including those of the public) should be directed first to the CPUC's designated Project Manager for resolution. The Project Manager will attempt to resolve the dispute.
- **Step 2.** Should this informal process fail, the CPUC Project Manager may initiate enforcement or compliance action to address deviations from the Proposed Project or adopted Mitigation Monitoring Program.
- Step 3. If a dispute or complaint regarding the implementation or evaluation of the MMRP or the mitigation measures cannot be resolved informally or through enforcement or compliance action by the CPUC, any affected participant in the dispute or complaint may file a written "notice of dispute" with the CPUC's Executive Director. This notice should be filed in order to resolve the dispute in a timely manner, with copies concurrently served on other affected participants. Within 10 days of receipt, the Executive Director or designee(s) shall meet or confer with the filer and other affected participants for purposes of resolving the dispute. The Executive Director shall issue an Executive Resolution describing his/her decision, and serve it on the filer and other affected participants.
- **Step 4.** If one or more of the affected parties is not satisfied with the decision as described in the Resolution, such party(ies) may appeal it to the Commission via a procedure to be specified by the Commission.

Parties may also seek review by the Commission through existing procedures specified in the Commission's Rules of Practice and Procedure for formal and expedited <u>dispute resolution</u>, <u>although</u> a good faith effort should first be made to use the foregoing procedure.

#### **General Monitoring Procedures**

#### Mitigation Monitor

Many of the monitoring procedures will be conducted during the construction phase of the project. The CPUC and the mitigation monitor are responsible for integrating the mitigation monitoring procedures into the construction process in coordination with SPBPC. To oversee the monitoring procedures and to ensure success, the mitigation monitor assigned to the construction must be on site during that portion of construction that has the potential to create a significant environmental impact or other impact for which mitigation is required. The mitigation monitor is responsible for ensuring that all procedures specified in the monitoring program are followed.

#### Construction Personnel

A key feature contributing to the success of mitigation monitoring will be obtaining the full cooperation of construction personnel and supervisors. Many of the mitigation measures require action on the part of the construction supervisors or crews for successful implementation. To ensure success, the following actions, detailed in specific mitigation measures included in the MMRP, will be taken:

- Procedures to be followed by construction companies hired to do the work will be written
  into contracts between SPBPC and any construction contractors. Procedures to be followed
  by construction crews will be written into a separate agreement that all construction
  personnel will be asked to sign, denoting agreement.
- One or more pre-construction meetings will be held to inform all and train construction personnel about the requirements of the MMRP.
- A written summary of mitigation monitoring procedures will be provided to construction supervisors for all mitigation measures requiring their attention.

#### General Reporting Procedures

Site visits and specified monitoring procedures performed by other individuals will be reported to the mitigation monitor assigned to the construction. A monitoring record form will be submitted to the mitigation monitor by the individual conducting the visit or procedure so that details of the visit can be recorded and progress tracked by the mitigation monitor. A checklist will be developed and maintained by the mitigation monitor to track all procedures required for each mitigation measure and to ensure that the timing specified for the procedures is adhered to. The mitigation monitor will note any problems that may occur and take appropriate action to rectify the problems. The Applicants SPBPC shall provide the CPUC with written quarterly reports of the project, which shall include progress of construction, resulting impacts, mitigation implemented, and all other noteworthy elements of the project. Quarterly reports shall be required as long as mitigation measures are applicable.

#### Public Access to Records

The public is allowed access to records and reports used to track the monitoring program. Monitoring records and reports will be made available for public inspection by the CPUC on request. The CPUC and the Applicants will develop a filing and tracking system.

#### Condition Effectiveness Review

In order to fulfill its statutory mandates to mitigate or avoid significant effects on the environment and to design a MMRP to ensure compliance during project implementation (CEQA 21081.6):

The CPUC may conduct a comprehensive review of conditions which are not effectively
mitigating impacts at any time it deems appropriate, including as a result of the Dispute
Resolution procedure outlined above; and

• If in either review, the CPUC determines that any conditions are not adequately mitigating significant environmental impacts caused by the project, or that recent proven technological advances could provide more effective mitigation, then the CPUC may impose additional reasonable conditions to effectively mitigate these impacts.

These reviews will be conducted in a manner consistent with the CPUC's rules and practices.

#### **Mitigation Monitoring and Reporting Program**

The table attached to this program presents a compilation of the mitigation measures in the Final Mitigated Negative Declaration. The purpose of the table is to provide a single comprehensive list of mitigation measures, effectiveness criteria, and timing.

## **Mitigation Monitoring Table**

	Mitigation	Monitoring/	Effectiveness	
Impact	Measure	Reporting Action	Criteria	Timing
AESTHETICS				
2.A-1: Construction activities associated with the 5,500-foot replacement pipeline segment in Martinez could have a temporary impact on public scenic vistas viewable from the Martinez Regional Shoreline Park and from portions of the city of Martinez. In addition, placement of aboveground valve stations would be viewable where no such components currently exist.	2.A-1a: Prior to commencing construction activities, SPBPC shall coordinate construction activities that would affect parklands and trail systems with EBRPD and the City of Martinez. Coordination efforts shall include submittal of an aesthetic resources plan to the City of Martinez and EBRPD that shall address the potential for construction activities to have impacts on aesthetics resources, including specific measures that will be taken to restore such resources to preconstruction conditions or to make improvements to these resources in cooperation with the City of Martinez and EBRPD. The plan shall also include details of the methods of shielding and placement of new above-ground valve stations that would be viewable where no such facilities currently exist. The Plan shall include specific measures to ensure that the above-ground valve stations are appropriately shielded from view (i.e., through placement of such equipment behind natural features such as trees). The Plan shall also include specific measures (i.e., grading, landscaping, etc.) to ensure that the replacement pipeline segment is restored to pre-project conditions. SPBPC shall not commence construction activities along the replacement pipeline segment in Martinez until the aesthetics resource plan is reviewed and approved by EBRPD, the City of Martinez, and CPUC staff. The CPUC's mitigation monitor shall verify compliance with the aesthetics resource plan during construction of the replacement pipeline segment.	SPBPC shall submit documentation to the CPUC verifying that it has made a binding commitment to participate in the compilation and implementation of an aesthetics resources plan in coordination with the East Bay Regional Park District and the City of Martinez. The Plan shall be submitted to the CPUC and compliance with the Plan shall be monitored.	Documentation of delivery to the CPUC of documentation verifying that the SPBPC has entered into a binding agreement to participate in the compilation and implementation of an Aesthetics Resource Plan and has given notice of such participation to the City of Martinez and East Bay Regional Park District.	Plan to be submitted prior to commencing construction activities for the 5,500-foot replacement pipeline segment.

	Mitigation	Monitoring/	Effectiveness	
Impact	Measure	Reporting Action	Criteria	Timing
	2.A-1b: After construction activities associated with the 5,500-foot replacement pipeline segment have been completed, SPBPC and/or its contractor(s) shall restore landscaped areas to preconstruction conditions in accordance with the approved aesthetics resource plan. The CPUC mitigation monitor shall verify SPBPC's compliance with this measure.	The CPUC shall verify that the SPBPC has restored landscaped areas to preconstruction conditions in accordance with the approved aesthetics resource plan.	Compliance with the approved aesthetics resource plan.	Within 5 business days of completion of construction of the 5,500-foot replacement pipeline segment in Martinez. The CPUC mitigation monitor shall verify SPBPC's compliance with this measure.
2.A-2: Vegetation removal, construction activity, and installation of the proposed 5,500-foot replacement pipeline segment in Martinez could affect local scenic resources in the vicinity of the construction activities.	Implement Mitigation Measures 2.A-1a and 2.A-1b.	See measure 2.A-1a and 2.A-1b.	See measure 2.A-1a and 2.A 1b.	See measure 2.A-1a and 2.A-1b.
2.A-3: Vegetation removal, construction activity, and installation of the proposed 5,500-foot replacement section in Martinez could degrade the existing visual character and quality of the project area.	Implement Mitigation Measures 2.A-1a and 2.A-1b.	See measure 2.A-1a and 2.A-1b.	See measure 2.A-1a and 2.A 1b.	See measure 2.A-1a and 2.A-1b.
AIR QUALITY				
2.C-1: Emissions from construction-related activities would result in a temporary increase in local particulate matter concentrations.	<ul> <li>2.C-1: SPBPC shall implement the following fugitive dust control and emissions reduction measures during construction of the 5,500-foot replacement pipeline segment. BAAQMD requires the following measures to ensure that construction impacts are less than significant:</li> <li>Construction areas, unpaved access roads, and staging areas shall be watered at least twice daily during dry weather, or soil stabilizers shall be applied during active work.</li> <li>Trucks hauling soil and other loose material shall either be covered, have at least two feet of freeboard, or be sprayed with water prior to arriving and departing from the construction</li> </ul>	SPBPC shall submit documentation to the CPUC that SPBPC has made a binding commitment to participate in BAAQMD prescribed measures and has given notice of such participation to the Planning Director of the BAAQMD. The CPUC's mitigation monitor shall verify compliance.	Receipt by the CPUC of the described documentation.	Prior to commencing construction activities for the 5,500-foot replacement pipeline segment.

	Mitigation	Monitoring/	Effectiveness	
Impact	Measure	Reporting Action	Criteria	Timing
	<ul> <li>Site.</li> <li>Construction vehicles shall use paved roads to access the construction site wherever possible.</li> <li>Vehicle speeds shall be limited to 15 mph on unpaved roads and construction areas, or as required to control dust.</li> <li>Paved access roads, parking areas, and staging areas at construction sites and streets shall be cleaned daily with water sweepers if excessive soil material is carried onto adjacent public streets.</li> <li>A carpooling strategy shall be implemented for construction workers prior to commencing construction (during construction worker orientation and training).</li> <li>Vehicles used in construction activities shall be tuned per the manufacturer's recommended maintenance schedule.</li> <li>Vehicle idling time shall be minimized whenever possible.</li> <li>The CPUC mitigation monitor shall monitor compliance with these measures during construction.</li> </ul>			
2.C-2: Emissions from construction-related activities would result in a temporary cumulatively considerable increase in local NOx and PM-10 emissions.	Implement Mitigation Measure 2.C-1.	See measure 2.C-1.	See measure 2.C-1.	See measure 2.C-1.
BIOLOGICAL RESOURCES				
2.D-1: Construction of the 5,500- foot replacement pipeline segment in Martinez could significantly impact the following special-status plant and animal species: soft	2.D-1: Prior to commencing construction pf the 5,500-foot replacement pipeline segment, SPBPC shall perform a pre-construction survey at the project site to determine whether these Special-Status Species are present. If Special-Status	SPBPC shall provide the Special-Status Species Protection Plan to the CPUC. If preconstruction surveys reveal that the 5,500-foot	Receipt of the Special-Status Species Protection Plan.	At least 30-days prior to the commencing construction activities for the 5,500-foot replacement pipeline

	Mitigation	Monitoring/	Effectiveness	
Impact	Measure	Reporting Action	Criteria	Timing
bird's beak, Mason's lilaeopsis, Suisun marsh aster, Delta tule pea, Delta mudwort, California seablite, Point Reyes bird's beak, rose- mallow, hairless popcorn-flower, saline clover, Delta smelt, Chinook salmon, steelhead, Sacramento splittail, green sturgeon, river lamprey, Pacific lamprey, longfin smelt, California red-legged frog, northwestern pond turtle, California clapper rail, California black rail, tricolored blackbird, short-eared owl, black tern, northern harrier, saltmarsh common yellowthroat, Suisun song sparrow, long-billed curlew, and salt marsh harvest mouse. Several species could be impacted by habitat alteration or direct displacement during construction.	Species are present and a potential impact is unavoidable, SPBPC shall develop a Special-Status Species Protection Plan to prevent significant impacts to Special-Status Species and provide the Plan to CPUC staff as well as the applicable regulatory agencies (i.e., USFWS, CDFG, Corps, RWQCB, etc.) for review and approval. The CPUC mitigation monitor shall monitor compliance with the Plan. Additional measures determined through applicable agency consultations shall be incorporated into the Plan. Elements of this Plan shall include but not be limited to the following measures:  General  Environmental training covering protection of biological resources in the 5,500-foot replacement pipeline segment area shall be given to appropriate project personnel prior to construction. The training program shall include materials describing sensitive resources, resource avoidance, permit conditions, and possible fines for violations of state or federal environmental laws. The program shall also cover the environmental permits and mitigation measures to avoid significant impacts to special-status species.  SPBPC and/or its contractor(s) shall minimize disturbance to sensitive habitat (i.e. brackish marsh and salt marsh) at Alhambra Creek, the unnamed drainage, and associated wetlands through trenchless construction techniques or other techniques approved by the applicable governmental agencies. Erosion control measures and Best Management Practices (i.e., fencing, exclusion zones, Mitigation Measure 2.H-1 and Best Management Practices in the Storm Water Pollution Prevention Plan (SWPPP)) shall be implemented adjacent to Alhambra Creek, the	replacement pipeline segment project may potentially impact a listed species, SPBPC shall conduct a formal consulting process with the appropriate resources agencies to address the potential to create a significant impact to listed species. The CPUC's mitigation monitor shall verify compliance.		segment.

	Mitigation	Monitoring/	Effectiveness	
Impact	Measure	Reporting Action	Criteria	Timing
•	unnamed drainage, and any associated			
	wetlands to prevent sediment from entering			
	the drainages. If vegetation disturbance			
	occurs, SPBPC and/or its contractor(s) shall			
	stabilize exposed slopes and stream banks			
	immediately upon completion of installation			
	activities. Beds and banks shall be restored in			
	a manner that encourages vegetation to			
	reestablish to its pre-project condition and			
	reduces the effects of erosion on the drainage			
	system.			
	<b>Botanical Resources</b>			
	<ul> <li>SPBPC shall install flagging and/or fencing to</li> </ul>			
	protect wetland and riparian habitat within the			
	project area to exclude construction equipment			
	and prevent impacts to the area through			
	avoidance to the extent feasible.			
	<ul> <li>If preconstruction surveys to map the project</li> </ul>			
	replacement pipeline easement determine that			
	wetland vegetation cannot be avoided and will			
	be disturbed or removed during construction,			
	a qualified botanist shall conduct pre- construction species-specific surveys for			
	special-status plant species (soft bird's beak,			
	Mason's lilaeopsis, Suisun marsh aster, Delta			
	tule pea, Delta mudwort, California seablite,			
	Point Reyes bird's beak, rose-mallow, hairless			
	popcorn-flower, and saline clover) in all areas			
	that may provide suitable habitat during the			
	period of identification for each species.			
	Results of the survey shall be included in the			
	project administrative record. If special-status			
	plant species are found, then these species			
	shall be avoided. In the event that it is infeasible to avoid, then SPBPC shall			
	compensate for the loss of special-status plant			
	species and their habitat at a 2:1 ratio (or			
	potentially larger ratio as agreed to by the			
	permitting agencies) within the project			

	Mitigation	Monitoring/	Effectiveness	
Impact	Measure	Reporting Action	Criteria	Timing
пірасі	vicinity by creating, restoring, or enhancing special-status species habitat or by contributing in-lieu funds to an existing or new restoration project preserved in perpetuity. Compensation for both individual special-status plants and acreage of habitat lost is likely to be required. If the proposed project would result in potential impacts to listed plant species, consultation with USFWS and CDFG shall be initiated to determine whether further action is required.  If wetland or riparian habitat will be removed during construction, a revegetation plan shall be developed and implemented. The plan shall require replacement of wetland and/or riparian habitat at a ratio of at least 2:1 and implementation of a 5-year monitoring program with the following success criteria: establishing an 80 percent survival rate of restoration plantings native to local watershed; absence of invasive plant species; absence of erosion features; and a functioning and self-sustainable wetland system. If a portion of the restoration area fails to meet the specified criteria, then SPBPC will implement additional measures as approved by oversight agencies, including but not necessarily limited to re-planting, monitoring, and maintenance until the restoration goals and performance criteria are achieved. Following site surveys during the monitoring period, corrective actions will be taken, if necessary, to correct deficiencies in the establishment of the revegetated area. An analysis of the cause of site failures will be made and remedial actions taken to remedy the problem if performance criteria or final criteria are not met.	Reporting Action		
	cleared during construction activities shall be revegetated with appropriate species, as			

	Mitigation	Monitoring/	Effectiveness	
Impact	Measure	<b>Reporting Action</b>	Criteria	Timing
	required.			
	Wildlife and Fisheries Resources			
	<ul> <li>Construction activities shall avoid aquatic</li> </ul>			
	habitat for special-status fish and northwestern			
	pond turtle by utilizing trenchless construction			
	techniques to cross Alhambra Creek and the			
	unnamed drainage. Mitigation Measure 2.H-1			
	and Best Management Practices in the Storm			
	Water Pollution Prevention Plan (SWPPP), including bentonite spill containment and			
	cleanup measures or other techniques			
	approved by the applicable governmental			
	agencies, shall be implemented to prevent			
	impacts to aquatic habitat.			
	<ul> <li>If construction activities occur within wetland or riparian habitat with the potential to support</li> </ul>			
	California clapper rail, California black rail,	•		
	and/or California red-legged frog, prior to			
	construction, surveys shall be performed by a			
	qualified biologist for these species to			
	determine their presence or absence within the			
	project area. California clapper rail and			
	California black rail surveys should be conducted between January 15 and March 31.			
	California red-legged frog surveys should be			
	conducted between May 1 and November 1.			
	If the project will impact wetland or riparian			
	habitat for any of these listed species			
	(California clapper rail, California black rail,			
	California red-legged frog, and/or salt marsh			
	harvest mouse) formal consultation and preparation of a Biological Assessment and			
	Biological Opinion (required by the federal			
	Endangered Species Act) shall occur. Specific	:		
	measures to protect these species during			
	construction shall be determined in			
	consultation with USFWS, CDFG, and			
	NOAA Fisheries and may include exclusion			
	fencing, seasonal construction windows,			

	Mitigation	Monitoring/	Effectiveness	
Impact	Measure	Reporting Action	Criteria	Timing
	biological monitoring, and compensatory mitigation and restoration for habitat disturbance or loss. The proposed project will comply will all measures included in applicable USFWS/NOAA Fisheries Biological Opinions for the project.			
	<ul> <li>Construction shall be timed to the extent possible to avoid the nesting period for raptors and other special-status birds (February 1 through August 31).</li> </ul>			
	<ul> <li>If construction is scheduled to occur during the nesting season of raptors or other special-status birds, no more than two weeks before construction preconstruction surveys shall be conducted to identify active nests in the project area. No-disturbance buffer zones shall be created around active nests during the breeding season or until a qualified biologist determines that all young have fledged.</li> <li>Construction within 1/2 mile of an active raptor nest shall not begin until the young have fledged from the nest. Buffer zone size may be adjusted in coordination with CDFG</li> </ul>			
2.D-2: Construction activities associated with the 5,500-foot replacement pipeline segment in Martinez could contribute to a short-term disturbance of waters of the United States, including wetlands.	based on site-specific conditions.  2.D-2a: SPBPC and/or its contractor(s) shall avoid disturbance to or fill of potential jurisdictional wetlands in the project area to the extent feasible as determined by CPUC staff by using trenchless construction techniques for the crossings of Alhambra Creek and the unnamed drainage or other techniques approved by the applicable governmental agencies. The CPUC mitigation monitor shall monitor compliance with such measures during construction.	SPBPC shall provide the Special-Status Species Protection Plan to the CPUC. If preconstruction surveys reveal that the 5,500-foot replacement pipeline segment project may potentially impact a listed species, SPBPC shall conduct a formal consulting process with the appropriate resources agencies to address the potential to create a significant impact to listed species.	See measure 2.D-1.	See measure 2.D-1.

	Mitigation	Monitoring/	Effectiveness	
Impact	Measure	Reporting Action	Criteria	Timing
	2.D-2b: SPBPC and/or its contractor(s) shall implement Mitigation Measure 2.H-1 and Best Management Practices in the Storm Water Pollution Prevention Plan (SWPPP), to prevent sedimentation and erosion within jurisdictional wetlands and/or Waters of the U.S.	Based on this consultation process, SPBPC shall implement measures deemed necessary by these agencies to reduce potential impacts to a less than significant level.  SPBPC shall inform the CPUC of the results of the coordination and details of such measures to be implemented. The CPUC mitigation monitor shall monitor compliance with such measures during construction.  SPBPC shall submit all approved permits to the CPUC mitigation monitor prior to commencing construction of the 5,500-foot replacement pipeline segment. The CPUC mitigation monitor shall monitor compliance with these measures during construction of the replacement section in	Receipt by the CPUC of the described documentation.	Prior to commencing construction activities for the 5,500-foot replacement pipeline segment.
	2.D-2c: If it is infeasible to avoid filling and excavating potentially jurisdictional wetlands, then SPBPC shall conduct a formal wetland delineation and have it verified by the U.S. Army Corps of Engineers (Corps) and confirmed by Regional Water Quality Control Board (RWQCB) and California Department of Fish and Game (CDFG). If the Corps and/or CDFG determine that the potentially affected water-associated features are jurisdictional, then SPBPC shall obtain appropriate wetland permits and implement all conditions contained in the Section 404 Clean Water Act permit from the Corps, Section 1601 Streambed Alteration Agreement from CDFG, and/or Section 401 water quality	Martinez.  SPBPC shall provide copies of wetland permits to the CPUC prior to commencing construction activities. The CPUC's mitigation monitor shall verify compliance.	Receipt by the CPUC of the described documentation.	Prior to commencing construction activities for the 5,500-foot replacement pipeline segment.

	Mitigation	Monitoring/	Effectiveness	
Impact	Measure	Reporting Action	Criteria	Timing
2.D-3: Construction activities associated with the 5,500-foot replacement pipeline segment in Martinez could temporarily conflict with East Bay Regional Park District marsh restoration goals at the potential construction site, and adjacent marshlands within the Martinez Shoreline Park.	certification from the RWQCB (i.e., compensation for loss of wetlands, dry season construction, etc.). SPBPC shall compensate for the loss of waters of U.S. at a minimum 3:1 ratio (or potentially larger ratio as agreed to by the permitting agencies) within the project area through implementation of the wetland revegetation and monitoring plan as described in Mitigation Measure 2.D-1 above. Copies of wetland permits shall be submitted to the CPUC as evidence of compliance with these regulations.  2.D-3a: Prior to commencing construction activities, SPBPC shall contact the East Bay Regional Park District (EBRPD), the sponsor of marsh restoration activities at the Martinez Shoreline Park, to reach agreement on how to coordinate pipeline installation plans with marsh restoration goals. SPBPC shall implement a trenchless crossing of Alhambra Creek and the unnamed drainage. Additional measures to avoid conflicts, such as timing of work, agreements on revegetation or replacement of habitat, shall be included in this agreement. The agreement between SPBPC and the EBRPD shall be formalized in writing and submitted to CPUC staff for review and approval prior to construction.	The agreement between SPBPC and the EBRPD shall be formalized in writing and submitted to the CPUC staff for review and approval by the CPUC mitigation monitor prior to commencing construction activities that may affect marsh restoration activities.	Receipt by the CPUC of the described documentation.	At least 30 days prior to the commencement of construction activities.
Refer to Impact 2.D-3 for impact discussion.	2.D-3b: Prior to commencing construction activities, SPBPC shall apply for and obtain all necessary encroachment permits (i.e. EBRPD, BCDC) required for pipeline replacement in Martinez and comply with the provisions of these permits. Copies of these permits shall be submitted to CPUC as evidence of compliance.	SPBPC shall provide copies of all necessary encroachment permits to the CPUC prior to commencing construction activities. The CPUC's mitigation monitor shall verify compliance.	Receipt by the CPUC of the described documentation.	Prior to commencing construction activities for the 5,500-foot replacement pipeline segment.
2.D-4: Construction activities associated with the 5,500-foot replacement pipeline segment in Martinez could conflict with the EBRPD Master Plan administered by the East Bay Regional Park District for the Martinez Shoreline Park adjacent to the proposed	Implement Mitigation Measures 2.D-3a and 2.D-3b.	See measures 2.D-3a and 2.D-3b.	See measures 2.D-3a and 2.D-3b.	See measures 2.D-3a and 2.D-3b.

	Mitigation	Monitoring/	Effectiveness	
Impact	Measure	Reporting Action	Criteria	Timing
construction corridor.				
CULTURAL RESOURCES				
2.E-1: Construction of the 5,500- foot replacement pipeline segment may cause substantial adverse changes to the significance of currently unknown cultural resources.	2.E-1a: SPBPC shall appoint an environmental monitor for this project who shall consult with a cultural resources specialist, or specialists, to monitor archaeological issues which may arise during the course of ground disturbing activities. The environmental monitor shall be appointed at least 30 days prior to the start of project-related ground disturbance and grading, site or project mobilization, site preparation or excavation activities, implementation of erosion control measures, or movement or parking of heavy equipment or other vehicles onto or over unpaved or natural areas. At that time, SPBPC shall also confirm in writing to CPUC staff that the environmental monitor consulted with an approved cultural resources specialist(s) and that the environmental monitor will be available at the start of the project and is prepared to implement the mitigation measures.  SPBPC shall provide CPUC staff with the name(s) and statement of qualifications of its designated cultural resources specialist(s) with whom the environmental monitor consulted at least 30 days prior to the start of construction. The CPUC staff shall review the qualifications and approve or disapprove of the environmental monitor and the designated cultural resource specialist(s). The statement of qualifications must be sufficient to substantiate that the specialist(s) meets the Secretary of the Interior's proposed Historic Preservation Qualification Standards as published in the Federal Register (United States Department of the Interior, 1997). The assigned cultural resource monitor shall determine the period and duration of the monitoring schedule based both on site conditions and professional judgment regarding the probability of encountering cultural resources	SPBPC shall provide staff with the name(s), statement(s) of qualifications, and signed contract(s) of its environmental monitor and designated cultural resources specialist(s) who will be responsible for implementation of all project-related cultural resources mitigation measures.	Receipt by the CPUC of the described documentation.	At least 30 days prior to the commencement of construction activities.

	Mitigation	Monitoring/	Effectiveness	
Impact	Measure	Reporting Action	Criteria	Timing
•	during construction.			
Refer to Impact 2.E-1 for impact discussion.	2.E-1b: In the event that prehistoric, historic, or paleontological resources are encountered during construction, all work shall immediately stop within 100 feet of the resource. In the event of a paleontological find, the environmental monitor shall notify a qualified paleontologist of unanticipated discoveries in order to evaluate the find. The paleontologist shall notify the CPUC monitor and the CPUC staff to determine procedures that would be followed before construction is allowed to resume at the location of the find. In the event the find is cultural in nature, the project cultural resource specialist(s) shall follow accepted professional standards in recording any find including submittal of the standard Department of Parks and Recreation (DPR) Primary Record forms (Form DPR 523) and locational information to the California Historical Resources Information Center office (Northwestern Information Center). The environmental monitor shall also consult with a project cultural resource specialist to evaluate such resources for significance per California Register of Historical Resources eligibility criteria (Public Resources Code Section 5024.1; Title 14 CCR Section 4852). If the specialist(s) determines that the find does not meet the CEQA standards of significance, construction shall proceed. In the case of both paleontologic and cultural resources, if the specialist(s) determines that further information is needed to evaluate significance, the SPBPC and the CPUC staff shall be notified and a data recovery plan shall be prepared.  The Data Recovery Plan shall delineate a plan and timetable for evaluating the find. The Plan shall also emphasize the avoidance, if possible, of significant impacts to archaeological or paleontological resources. If avoidance or preservation is not possible, the acquisition of	In the event of an accidental cultural resource find, SPBPC's contracted cultural resource specialist shall notify the CPUC mitigation monitor and the CPUC staff to determine the procedures that would be followed before construction is allowed to resume at the location of the find. If the cultural resource specialist(s) determines that the find does not meet the CEQA standards of significance, construction shall proceed. In the case of both paleontologic and cultural resources, if the specialist(s) determines that further information is needed to evaluate significance, SPBPC and CPUC staff shall be notified and a data recovery plan shall be prepared. SPBPC shall provide the data recovery plan to the CPUC for review an approval.  The CPUC mitigation monitor shall monitor compliance with the plan.	Receipt by the CPUC of the described documentation.	Notification of any find shall be within 24-hours. The data recovery plan shall be provided to the CPUC within 5 business days of the determination that a plan is needed.

	Mitigation	Monitoring/	Effectiveness	
Impact	Measure	Reporting Action	Criteria	Timing
•	data from the site or salvage through excavation			
	that produces qualitative and quantitative data			
	sets of scientific value may be considered an			
	effective mitigation measure for damage to or			
	destruction of the deposit (Public Resources Code			
	Section 21083.2 (d); Society of Vertebrate			
	Paleontology 1991). Upon approval of this Plan			
	by the CPUC staff, the Plan shall be implemented			
	prior to reactivation of any project activities			
	within 100 feet of the resources' boundary.			
Refer to Impact 2.E-1 for impact	2.E-1c: Prior to the commencement of	All construction personnel	Receipt by the CPUC	Prior to the
discussion.	construction or ground distributing activities, all	shall receive environmental	of the described	commencement of
	construction personnel shall receive	training for the possibility of	documentation.	construction
	environmental training in a manner that will	encountering cultural		activities.
	inform all personnel of the possibility of	resources. SPBPC shall		
	encountering cultural resources.	provide the CPUC with		
		certification of this training		
	All construction personnel involved in activities	and sign-in sheets from the		
	that may uncover prehistoric resources shall be	training session.		
	trained in the identification of prehistoric			
	resources, which could include flaked stone,			
	projectile points, mortars, pestles, and soil			
	containing shell and bone, or human burials.			
	Historic resources could include stone or adobe			
	foundations or walls, structures and remains with			
	square nails, and refuse deposits. Construction personnel shall also be informed of the potential			
	to uncover paleontological resources, which			
	could include true fossils, trace fossils, and/or			
	breas. The level of training for construction			
	activities shall be sufficient such that the workers			
	will know when to call their supervisors to			
	investigate objects that may be a cultural			
	resource. Supervisors shall receive sufficient			
	training to determine when a cultural resources			
	specialist should be contacted to identify any			
	found objects. If cultural resources are			
	encountered during construction, the construction			
	crew shall halt work in the area and not collect or			
	disturb the materials until the environmental			
	monitor, appointed under Mitigation Measure			
	2.E-1a, has evaluated the location and determined			

	Mitigation	Monitoring/	Effectiveness	
Impact	Measure	Reporting Action	Criteria	Timing
2.E-2: Construction of the replacement pipeline may cause substantial adverse changes to the significance of currently unknown archaeological resources.	an appropriate mode of action.  Implement Measures 2.E-1a, 2.E-1b, and 2.E-1c.	See measures 2.E-1a, 2.E-1b, and 2.E-1c.	See measures 2.E-1a, 2.E-1b, and 2.E-1c.	See measures 2.E-1a, 2.E-1b, and 2.E-1c.
2.E-3: Construction of the replacement pipeline may damage or degrade unidentified paleontological remains.	Implement Measures 2.E-1b, and 2.E-1c.	See measures 2.E-1b, and 2.E-1c.	See measures 2.E-1b, and 2.E 1c.	See measures 2.E-1b, and 2.E-1c.
2.E-4: Trenching, boring, or other subsurface excavation involved with the project could potentially disturb or destroy human remains from both prehistoric and historic time periods, including those interred outside of formal cemeteries.	<ul> <li>2.E-4: If discovery of human remains occurs during construction, the following provisions shall be followed:</li> <li>In the event of the accidental discovery or recognition of any human remains in any location other than a dedicated cemetery, the following steps should be taken:</li> <li>(1) There shall be no further excavation or disturbance of the site or any nearby area reasonably suspected to overlie adjacent human remains until:</li> <li>(A) The coroner of the county in which the remains are discovered must be contacted to determine that no investigation of the cause of death is required, and</li> <li>(B) If the coroner determines the remains to be Native American:</li> <li>1. The coroner shall contact the Native American Heritage Commission within 24 hours.</li> <li>2. The Native American Heritage Commission shall identify the person or persons it believes to be the most likely descended from the deceased Native American.</li> </ul>	Documentation shall be submitted to the CPUC indicating that SPBPC's cultural resources specialist will be notified immediately if human remains are found. In turn, the cultural resource specialist will immediately notify the Contra Costa County coroner, in compliance with Section 7050.5 of the California Health and Safety Code. Upon the completion of compliance with all relevant sections of the California Health and Safety Code, the cultural resources specialist will implement Mitigation Measure E.1b.	Verification of the mitigation wording in construction plans.	Prior to all project-related ground disturbances.

	Mitigation	Monitoring/	Effectiveness	
Impact	Measure	Reporting Action	Criteria	Timing
	3. The most likely descendent may make recommendations to the landowner or the person responsible for the excavation work, for means of treating or disposing of, with appropriate dignity, the human remains and any associated grave goods as provided in Public Resources Code Section 5097.98, or  (2) Where the following conditions occur, SPBPC or its authorized representative shall rebury the Native American human remains and associated grave goods with appropriate dignity on the property in a location not subject to further subsurface disturbance.  (A) The Native American Heritage  Commission is unable to identify a most likely descendent or the most likely descendent failed to make a recommendation within 24 hours after being notified by the commission.  (B) The descendant identified fails to make a recommendation; or  (C) The landowner or his authorized representative rejects the recommendation of the descendant, and the mediation by the Native American Heritage Commission fails to provide measures acceptable to the landowner.  Upon the completion of the relevant measures above, the cultural resources specialist(s) shall			
	implement Mitigation Measure 2.E-1b.			
GEOLOGY AND SOILS				·
2.F-1: The Pipeline may not	2.F-1: Prior to operation of the Pipeline, SPBPC	SPBPC shall perform an	Receipt by the CPUC	At least 30 days prior
withstand future offset generated	shall perform an evaluation of the effect of	evaluation of the effect of	of the described	to the commencement

	Mitigation	Monitoring/	Effectiveness	
Impact	Measure	Reporting Action	Criteria	Timing
by tectonic movement or sudden earthquake displacement because the amount of pipeline distortion from historical creep is unknown.	tectonic creep on the Pipeline at the Hayward and Concord fault crossings. A civil or geotechnical engineer licensed by the State of California, with expertise in seismic design and structural seismic response, shall conduct this evaluation. The evaluation shall include a review of available geotechnical, engineering, and construction design and testing information to determine original Pipeline bending and compression/elongation capabilities at the fault crossings. The evaluation shall also include an inspection of the Pipeline. The evaluation shall determine the degree to which the Pipeline has been affected by tectonic creep along the Hayward and Concord fault crossings since its installation in the 1970s. This evaluation shall be submitted to the CPUC staff for review of the analysis and recommend actions. Should this evaluation determine that the Pipeline is unable to withstand a major seismic event on the Hayward or Concord fault, or to withstand the further tectonic creep expected along the two faults during the expected operating lifetime of the Pipeline, SPBPC shall undertake necessary repairs or modifications of the Pipeline as recommended by the consulting engineers, and submit documentation to the CPUC staff showing these necessary repairs or modifications, i.e., strengthening sections of the Pipeline nor other design modifications to the Pipeline have been completed. In accordance with federal regulations (Title 49, Section 195), the Pipeline shall be inspected on a regular basis, and immediately following a seismic event or any other event that may effect the safety of the Pipeline. The findings of these inspections shall be reported to the State Fire Marshal, which in California assumes responsibility for enforcement of the above regulations for the U.S. Department of Transportation.	tectonic creep on the Pipeline at the Hayward and Concord faults crossings.  Secondly, the evaluation shall include an inspection of the Pipeline to determine the degree to which it has been affected by tectonic creep along the Hayward and Concord fault crossings since its installation in the 1970s.  This evaluation shall be submitted to the CPUC.	Receipt by the CPUC	of pipeline operation by SPBPC.  Prior to the
pipeline segment could be	activities for the 5,500-foot replacement pipeline	geotechnical evaluation shall	of the described	11101 10 1110

	Mitigation	Monitoring/	Effectiveness	
Impact	Measure	Reporting Action	Criteria	Timing
subjected to strong ground shaking during a seismic event, potentially resulting in pipeline rupture or long-term service interruption.	segment, SPBPC shall prepare a geotechnical analysis for the 5,500-foot replacement pipeline route in Martinez. The geotechnical analysis shall include an analysis of ground shaking effects, liquefaction potential, earthquake-induced settlement, and other seismic hazards and provide recommendations to reduce these hazards. The geotechnical and seismic evaluation shall be conducted by a California-registered geotechnical engineer and shall include appropriate evaluation of anticipated ground motion using currently accepted seismic parameters and methods. Subsurface exploration and soil testing, where appropriate, shall be conducted to assess the soil and bedrock conditions along the proposed 5,500-foot replacement pipeline segment. Where applicable, structural and seismic design parameters shall conform to the current Uniform Building Code (UBC) and the API standards. The geotechnical evaluation shall be submitted to the CPUC staff for review of the analysis and recommendations such as modifications to the proposed design to strengthen sections of the Pipeline. Based on the geotechnical engineer on issues such as, seismic and corrosion concerns under two water crossings, shall be incorporated into the design and construction of the 5,500-foot replacement pipeline segment. In addition to complying with all applicable local, state, and federal policies, codes, and regulations, SPBPC shall submit documentation to the CPUC staff showing these recommendations were implemented.	be submitted to the CPUC.	documentation.	construction activities.
2.F-3: The 5,500-foot pipeline replacement pipeline segment in Martinez would be subject to liquefaction hazards.	Implement Mitigation Measure 2.F-2.	See measure 2.F-2.	See measure 2.F-2.	See measure 2.F-2.
2.F-4: Portions of the 5,500-foot replacement pipeline segment may be located in areas with expansive soils.	Implement Mitigation Measure 2.F-2.	See measure 2.F-2.	See measure 2.F-2.	See measure 2.F-2.

	Mitigation	Monitoring/	Effectiveness	
Impact	Measure	Reporting Action	Criteria	Timing
HAZARDS AND HAZARDOU	S MATERIALS			
2.G-1: Construction activities associated with the 5,500-foot replacement pipeline segment in Martinez would require the use of certain materials such as fuels, oils, solvents, and glues that, in large quantities, could pose a potential hazard to the public or the environment if improperly used or inadvertently released.	2.G-1: SPBPC and/or its contractor(s) shall implement construction best management practices including but not limited to the following:  Follow manufacturer's recommendations on use, storage and disposal of chemical products used in construction;  Avoid overtopping construction equipment fuel gas tanks;  During routine maintenance of construction equipment, properly contain and remove grease and oils; and  Properly dispose of discarded containers of fuels and other chemicals.  The CPUC mitigation monitor shall monitor compliance with these measures during construction.	SPBPC's and/or its contractor(s) shall implement construction best management practices. The CPUC mitigation monitor shall monitor compliance with these measures during construction.	Verification of the mitigation wording in construction plans.	Prior to the commencement of construction activities.
2.G-2: If a product heater is included in future configurations of the Pipeline, the risk of explosion could be potentially significant.	2.G-2: If a product heater is included in future configurations of the Pipeline, SPBPC shall conduct a hazard assessment that shall determine the risk of explosion for the additional equipment added to the Pipeline. At the time that a hazard assessment is completed, SPBPC shall submit it to the CPUC staff, BAAQMD, and the State Fire Marshal for review and approval. SPBPC shall ensure that operation of the product heater will not cause a significant risk of explosion and demonstrate this to the CPUC staff and State Fire Marshal. SPBPC shall comply with all recommendations and conditions of approval of the CPUC staff, BAAQMD, and the State Fire Marshal for operation the product heater.	SPBPC shall submit the results of its hazard assessment for a product heater to the CPUC for review and approval. SPBPC shall submit evidence of submittal to BAAQMD and the State Fire Marshal to the CPUC.	Receipt by the CPUC of the described documentation.	Prior to installation of any product heater on the Pipeline.
2.G-3: An accidental spill could occur at the crossing of Alhambra Creek, near the Bay.	2.G-3: SPBPC and/or its contractor(s) shall install remotely activated block valves (shut off valves) on the replacement pipeline segment at	SPBPC shall allow the CPUC mitigation monitor to inspect the pipeline segment to ensure	Verification by the CPUC mitigation monitor of the	At least 5 days prior to the commencement of pipeline operation

	Mitigation	Monitoring/	Effectiveness	
Impact	Measure	Reporting Action	Criteria	Timing
	locations designed to provide optimum protection against spills near Alhambra Creek and the unnamed drainage near Ferry Street as approved by the applicable governmental agencies. The CPUC mitigation monitor shall inspect this pipeline segment to ensure that the block valves are installed at the approved locations prior to operation of the Pipeline.	that the block valves are installed properly.	installation of the block valves.	by SPBPC employing the 5,500-foot replacement section.
2.G-4: Accidental spills could occur at any point along the Pipeline. SPBPC will need to develop a specific spill and containment plan specific to their future operations. Without such a plan this could be a potentially significant impact.	2.G-4: SPBPC shall submit a new spill prevention and containment plan covering the entire length of the pipeline to the Department of Fish and Game and CPUC staff for review and approval prior to restoring the Pipeline operation.	SPBPC shall submit a new spill prevention and containment plan covering the entire length of the Pipeline to the CPUC for review and approval.	Receipt by the CPUC of the described documentation.	Prior to the commencement of construction activities.
2.G-5: Construction activities associated with the 5,500-foot replacement pipeline segment in Martinez could encounter soil or groundwater contaminated by previous activities in the area. Excavation or extraction of contaminated soil and/or groundwater could expose construction workers and the public to potentially hazardous conditions.	2.G-5a: SPBPC shall conduct a Phase I Environmental Site Assessment along the length of the proposed 5,500-foot replacement pipeline alignment to ascertain the potential for construction activities to encounter impacted soil and/or groundwater. SPBPC shall submit the Phase I Environmental Site Assessment to CPUC staff for review and approval. If the Phase I indicates that construction of the 5,500-foot replacement pipeline segment would likely disturb impacted materials, a Phase II Environmental Site Assessment shall be conducted to quantify levels of contamination along the replacement pipeline alignment and to establish appropriate measures to protect construction workers and the general public from exposure to impacted materials. If a Phase II Environmental Site Assessment to the CPUC staff for review and approval. In addition, if the Phase I or Phase II Environmental Site Assessments determine that construction activity would involve trenching or tunneling through potentially impacted areas, SPBPC shall prepare an environmental site health and safety plan to address worker safety hazards. The plan shall	SPBPC shall submit the Phase I and Phase II (if necessary) Environmental Site Assessment(s) to the CPUC for review and approval.	Receipt by the CPUC of the described documentation.	Prior to the commencement of construction activities.

Measure  comply with all applicable OSHA regulations	Reporting Action	Criteria	Timina
comply with all applicable OSHA regulations		CITCII	Timing
regarding worker safety. The Phase I, Phase II (if necessary) and the environmental site health and safety plan (if necessary) shall be submitted to CPUC staff for review and approval.			
2.G-5b: SPBPC and/or its contractor(s) shall ensure that impacted soil generated by construction activities be contained on-site and sampled prior to disposal at an appropriate facility, or potential re-use at the project site. Impacted groundwater generated during construction dewatering shall be contained and transported off-site for disposal at an appropriate facility, or treated prior to discharge into the storm drain or sanitary sewer to levels which are acceptable to the RWQCB or Contra Costa Sanitary District, respectively. The CPUC mitigation monitor shall monitor compliance with this measure.	SPBPC shall provide the CPUC with a work plan to ensure compliance with this measure. The CPUC mitigation monitor shall monitor compliance with this measure.	Receipt by the CPUC of the described documentation.	Prior to the commencement of construction activities.
Implement Mitigation Measure 2.O-1b.	See measure 2.O-1b.	See measure 2.O-1b.	See measure 2.O-1b.
QUALITY			
2.H-1: Prior to operation of the Pipeline, SPBPC shall inspect the pipeline interior using a "smart pig" device that identifies locations along the interior of the pipe-wall that have undergone deterioration resulting from corrosion. Prior to resuming Pipeline operations, SPBPC shall provide to the CPUC staff for its review and approval the results of this inspection. This information shall also be submitted to and receive approval for verification of pipeline structural integrity and chemical compatibility by the State Fire Marshal in order to return the Pipeline to Active Pipeline status.	SPBPC shall submit the results of this inspection to the CPUC prior to the start of Pipeline operation.	Receipt by the CPUC of the described documentation.	At least 30 days prior to the commencement of pipeline operation by SPBPC.
	necessary) and the environmental site health and safety plan (if necessary) shall be submitted to CPUC staff for review and approval.  2.G-5b: SPBPC and/or its contractor(s) shall ensure that impacted soil generated by construction activities be contained on-site and sampled prior to disposal at an appropriate facility, or potential re-use at the project site. Impacted groundwater generated during construction dewatering shall be contained and transported off-site for disposal at an appropriate facility, or treated prior to discharge into the storm drain or sanitary sewer to levels which are acceptable to the RWQCB or Contra Costa Sanitary District, respectively. The CPUC mitigation monitor shall monitor compliance with this measure.  Implement Mitigation Measure 2.O-1b.  QUALITY  2.H-1: Prior to operation of the Pipeline, SPBPC shall inspect the pipeline interior using a "smart pig" device that identifies locations along the interior of the pipe-wall that have undergone deterioration resulting from corrosion. Prior to resuming Pipeline operations, SPBPC shall provide to the CPUC staff for its review and approval the results of this inspection. This information shall also be submitted to and receive approval for verification of pipeline structural integrity and chemical compatibility by the State Fire Marshal in order to return the Pipeline to	necessary) and the environmental site health and safety plan (if necessary) shall be submitted to CPUC staff for review and approval.  2.G-5b: SPBPC and/or its contractor(s) shall ensure that impacted soil generated by construction activities be contained on-site and sampled prior to disposal at an appropriate facility, or potential re-use at the project site. Impacted groundwater generated during construction dewatering shall be contained and transported off-site for disposal at an appropriate facility, or treated prior to discharge into the storm drain or sanitary sewer to levels which are acceptable to the RWQCB or Contra Costa Sanitary District, respectively. The CPUC mitigation monitor shall monitor compliance with this measure.  Implement Mitigation Measure 2.O-1b.  See measure 2.O-1b.  See measure 2.O-1b.  See measure 2.O-1b.  SPBPC shall submit the results of this inspection to the CPUC prior to the start of Pipeline operation. Prior to resuming Pipeline operations, SPBPC shall provide to the CPUC staff for its review and approval the results of this inspection. This information shall also be submitted to and receive approval for verification of pipeline structural integrity and chemical compatibility by the State Fire Marshal in order to return the Pipeline to Active Pipeline status.	Incressary   and the environmental site health and safety plan (if necessary) shall be submitted to CPUC staff for review and approval.    2.G-5b: SPBPC and/or its contractor(s) shall ensure that impacted soil generated by construction activities be contained on-site and sampled prior to disposal at an appropriate facility, or potential re-use at the project site. Impacted groundwater generated during construction dewatering shall be contained and transported off-site for disposal at an appropriate facility, or treated prior to discharge into the storm drain or sanitary sewer to levels which are acceptable to the RWQCB or Contra Costa Sanitary District, respectively. The CPUC mitigation monitor shall monitor compliance with this measure.    Implement Mitigation Measure 2.O-1b.   See measure 2.O-1b.

	Mitigation	Monitoring/	Effectiveness	
Impact	Measure	Reporting Action	Criteria	Timing
foot replacement pipeline segment could result in erosion and sedimentation of storm water originating from the project site. Spills and leaks of oils or petroleum hydrocarbons from construction equipment could also adversely impact storm water quality.	Construction Activity Storm Water Permit from the State Water Resources Control Board and implement measures to prevent erosion and to control stormwater pollution as specified therein. The general construction permit requires the preparation and execution of a Storm Water Pollution Prevention Plan (SWPPP). SPBPC shall prepare and receive approval for a SWPPP by the Regional Water Quality Control Board which shall identify appropriate stormwater pollution best management practices to reduce pollutants in stormwater discharges from the construction site both during and after construction. Measures and practices required by the SWPPP shall include, but are not limited to, the following:  General Practices  An environmental training program shall be conducted to communicate appropriate work practices, including spill prevention and response measures. Implementation of work practices shall be monitored.  All storm drains, drainage swales, and creeks located along the 5,500-foot replacement pipeline segment shall be identified. All construction personnel and subcontractors shall be made aware of the locations of drainage pathways to prevent pollutants from entering them.  Leaks, drips, and other spills shall be cleaned up immediately.  All storm drain inlets shall be protected using filter fabric cloth or other best management practices to prevent sediments from entering the storm drainage system during construction activities.	approved permits to the CPUC prior to commencing construction of the 5,500-foot replacement pipeline segment. The CPUC mitigation monitor shall monitor compliance with these measures during construction of the replacement pipeline segment.	of the described documentation.	commencement of pipeline operation by SPBPC employing the 5,500-foot replacement section.

	Mitigation	Monitoring/	Effectiveness	
Impact	Measure	Reporting Action	Criteria	Timing
	Stormwater runoff shall otherwise be			
	protected from potential pollutant sources.			
	<b>Erosion Prevention and Sediment Control</b>			
	- To do a test and its do and for the			
	<ul> <li>To the extent possible, the area of construction shall be restored to preconstruction conditions.</li> </ul>			
	<ul> <li>Mulching, seeding, and/or other suitable stabilization measures to protect exposed areas shall be implemented, during and after construction.</li> </ul>			
	<ul> <li>Drainage courses, creeks, and catch basins shall be protected with straw bales, silt fences, and/or temporary drainage swales.</li> </ul>			
	Routine inspections of erosion control measures shall be conducted especially before and immediately after rainstorms, and shall be repaired if necessary.			
	General Site Maintenance			
	Specific areas of the construction site, well away from creeks or storm drain inlets, shall be designated for auto and equipment parking and routine vehicle and equipment maintenance.			
	<ul> <li>•Accidental releases of drilling mud shall be cleaned up immediately.</li> </ul>			
	<ul> <li>Spill kits shall be maintained on-site during the construction project for small spills.</li> </ul>			
	SPBPC shall submit all approved permits to the CPUC prior to commencing construction of the replacement pipeline segment. The CPUC mitigation monitor shall monitor compliance with these measures during construction of the replacement segment in Martinez.			

	Mitigation	Monitoring/	Effectiveness	
Impact	Measure	Reporting Action	Criteria	Timing
2.H.3: Construction of the 5,500-foot replacement pipeline segment could alter drainage patterns in the project area by increasing localized, temporary stormwater runoff patterns, especially those that provide flows to creeks.	Implement Mitigation Measure 2.H-2.	See measure 2.H-2.	See measure 2.H-2.	See measure 2.H-2.
2.H-4: Construction of the 5,500- foot replacement pipeline segment could alter drainage patterns, resulting in on- or off-site flooding.	Implement Mitigation Measure 2.H-2.	See measure 2.H-2.	See measure 2.H-2.	See measure 2.H-2.
2.H-5: Construction activities could impact the water quality of local creeks or infiltrate the soil.	Implement Mitigation Measure 2.H-2.	See measure 2.H-2.	See measure 2.H-2.	See measure 2.H-2.
NOISE				
2.K-1: Short-term construction activities for the 5,500-foot replacement pipeline segment could expose people to or generate noise levels in excess of standards described in Table 2.K-1 as normally acceptable.	<ul> <li>2.K-1: During construction of the 5,500-foot replacement pipeline segment in Martinez, SPBPC shall implement the following construction noise reduction measures:</li> <li>Require construction contractors to limit construction activity to the hours of 7:00 a.m. to 7:00 p.m., Monday through Friday, or as otherwise specified by the City of Martinez.</li> <li>Conduct regular equipment maintenance on all construction equipment and install mufflers on all engine-powered equipment to control noise.</li> <li>Shield and orient compressors and other small stationary equipment such that equipment exhaust would face away from noise sensitive buildings and land uses.</li> <li>Use existing natural and manmade features (e.g., landscaping, fences) to shield construction noise whenever possible.</li> <li>The CPUC's mitigation monitor shall ensure compliance with the above measures during</li> </ul>	The CPUC's mitigation monitor shall ensure compliance with the measures during construction.	Receipt by the CPUC of the documentation limiting work hours per the mitigation measure.	Require construction contractors to limit noisy construction activity to the hours of 7:00 a.m. to 7:00 p.m., Monday through Friday, or as specified by the City of Martinez.

	Mitigation	Monitoring/	Effectiveness	
Impact	Measure	Reporting Action	Criteria	Timing
	construction by direct inspection during construction.			
2.K-2: Construction-related activities would lead to a temporary increase in the ambient noise levels in the project vicinity above existing levels.	Implement Mitigation Measure 2.K-1.	See measure 2.K-1.	See measure 2.K-1.	See measure 2.K-1.
PUBLIC SERVICES				
2.M-1: Operation of the Pipeline may require maintenance in public parks, recreation areas, or designated open space areas, which may result in temporary impacts to public parks. In addition, construction activities associated with the 5,500-foot replacement segment of the Pipeline could result in temporary adverse impacts to the Martinez Regional Shoreline and portions of the Bay Trail within the Martinez Regional Shoreline Park.	Implement Mitigation Measures 2.A-1a, and 2.A-1b.	See measures 2.A-1a, and 2.A-1b.	See measures 2.A-1a, and 2.A 1b.	See measures 2.A-1a, and 2.A-1b.
Refer to Impact 2.M-1 for impact discussion.	2.M-1b: Construction activities associated with the 5,500-foot replacement pipeline segment shall only occur during the weekdays or as otherwise permitted by the City of Martinez and the EBRPD and the SPBPC and/or its contractor(s) shall ensure that the Bay Trail is fully accessible during weekends, as well as any holidays observed by the City of Martinez. SPBPC shall prepare a work plan to implement this and other construction-related measures and shall provide the work plan to CPUC staff for approval prior to the start of construction. Compliance with this measure shall be monitored by the CPUC mitigation monitor.	SPBPC shall prepare a work plan to implement this and other construction-related measures and shall provide the work plan to CPUC staff for approval prior to the start of construction. The CPUC's mitigation monitor shall ensure compliance with the measures during construction.	Receipt by the CPUC of the described documentation.	The work plan shall be submitted to the CPUC at least 30 days prior to the start of construction. The CPUC's mitigation monitor shall ensure compliance with the plan during construction of the 5,500-foot replacement pipeline segment.
Refer to Impact 2.M-1 for impact discussion.	2.M-1c: SPBPC shall provide signage that alerts bicyclists to walk their bicycles through the construction area. SPBPC shall also provide notices to local residents (properties within 1 mile of the Martinez Regional Shoreline Park). The	SPBPC shall provide signage that alerts bicyclists to walk their bicycles through the construction area. SPBPC shall submit a certificate of	Receipt by the CPUC of the described documentation.	The notices shall be sent to residents and signage posted at least 14 days in advance of any planned

	Mitigation	Monitoring/	Effectiveness	
Impact	Measure	Reporting Action	Criteria	Timing
	notices and signage shall include the following details:  Expected dates of Bay Trail and/or Martinez Regional Shoreline Park disruption.  Description and map of temporary relocation of park facilities.	service and list of all persons (within 1 mile) that received the notice. The CPUC mitigation monitor shall verify the posting of signage and notification prior to construction.		construction activities associated with the 5,500-foot replacement pipeline segment.
	<ul> <li>Name and phone numbers of persons to contact at SPBPC, EBRPD, ABAG Bay Trail, and the City of Martinez.</li> <li>The notices shall be sent to residents and signage posted at least 14 days in advance of any planned construction activities associated with the 5,500-foot replacement pipeline segment.</li> </ul>			
Refer to Impact 2.M-1 for impact discussion.	2.M-1d: SPBPC and/or its contractor(s) shall ensure that emergency fencing is erected and flagpersons are present when construction work occurs within roadways or when heavy construction equipment is in operation.	SPBPC and/or its contractor(s) shall ensure that emergency fencing is erected and flagpersons are present when construction work occurs within roadways or when heavy construction equipment is in operation. Compliance with this measure shall be monitored by the CPUC mitigation monitor.	Verification by the CPUC of compliance with the mitigation measure.	Prior to the start of such construction of the proposed 5,500-foot replacement pipeline segment.
Refer to Impact 2.M-1 for impact discussion.	2.M-1e: For all pipeline maintenance activities that could disrupt use or enjoyment of the San Francisco Bay Trail, SPBPC shall coordinate such maintenance efforts with the Association of Bay Area Governments (ABAG), the EBRPD, the City of Martinez, and the City of Pinole. SPBPC shall ensure that access to the Bay Trail remains open to the maximum extent possible, and that if necessary, a clearly marked, comparable alternative route is provided on a temporary basis. SPBPC shall inform the CPUC staff of such coordination prior to starting such maintenance actions which could disrupt the San Francisco Bay Trail.	SPBPC shall inform CPUC staff of coordination with the Association of Bay Area Governments (ABAG), the EBRPD, the City of Martinez, and the City of Pinole prior to starting such maintenance actions which could disrupt the San Francisco Bay Trail.  Compliance with this measure shall be monitored by the CPUC mitigation monitor during construction.	Receipt by the CPUC of the described documentation.	SPBPC shall inform the CPUC staff of such coordination prior to starting such maintenance actions which could disrupt the San Francisco Bay Trail.

	Mitigation	Monitoring/	Effectiveness	
Impact	Measure	Reporting Action	Criteria	Timing
TRANSPORTATION / TRAFF	FIC			
2.O-1: Construction of the 5,500- foot replacement pipeline segment within or across streets would reduce the number of, or the available width of, travel lanes on roads, resulting in temporary disruption of traffic flows and increases in traffic congestion.	2.O-1a: Prior to commencing construction activities, SPBPC shall obtain and comply with local and state road encroachment permits, and railroad encroachment permits. SPBPC shall submit all local and state road encroachment permits obtained for the replacement pipeline segment to CPUC.	SPBPC shall submit all local and state road encroachment permits obtained for the 5,500-foot replacement pipeline segment in Martinez to the CPUC mitigation monitor for review.  The CPUC's mitigation	Receipt by the CPUC of the described documentation.	The permits should be provided to the CPUC at least 30 days prior to the commencement of construction activities.
		monitor shall monitor compliance with these permits during construction activities.		
Refer to Impact 2.O-1 for impact discussion.	<ul> <li>2.O-1b: Prior to commencing construction activities, the construction contractor shall prepare a traffic control plan in accordance with professional engineering standards. The traffic control plan shall include the following requirements:</li> <li>Identify all roadway locations where special construction techniques (e.g., directional drilling or night construction) would be used to minimize impacts to traffic flow.</li> <li>Develop circulation and detour plans to minimize impacts to local street circulation. This may include the use of signing and flagging to guide vehicles through and/or around the construction zone.</li> <li>Schedule truck trips outside of peak morning and evening commute hours.</li> <li>Limit lane closures during peak hours to the extent possible.</li> <li>Use haul routes minimizing truck traffic on local roadways to the extent possible.</li> <li>Include detours for bicycles and pedestrians in</li> </ul>	SPBPC shall submit the traffic control plan to CPUC staff prior to commencing any construction activities associated with the 5,500-foot replacement pipeline segment.	Receipt by the CPUC of the described documentation.	The traffic control plan shall be submitted to applicable jurisdictions for review and approval at least 30 days prior to the commencement of construction activities.

	Mitigation	Monitoring/	Effectiveness	
Impact	Measure	Reporting Action	Criteria	Timing
	all areas potentially affected by project construction.			
	Include provisions for temporary alternative dedicated parking spaces when construction activities would prevent access to existing on- and off-site parking.			
	Cover open trenches subject to vehicular or pedestrian traffic with metal plates capable of accommodating traffic at the end of each work day.			
	Install traffic control devices as specified in the California Department of Transportation Manual of Traffic Controls for Construction and Maintenance Work Zones.			
	<ul> <li>Install safety fencing where needed, to protect pedestrians from construction areas.</li> </ul>			
	At a minimum, maintain the UPRR safety and engineering guidelines when installing pipeline within the railroad right-of-way.  Train construction crews and project personnel on UPRR safety guidelines prior to commencing work in the railroad right-of-way.			
	<ul> <li>Prohibit construction vehicles and equipment from crossing the tracks except at established public crossings or as specified by UPRR.</li> </ul>			
	<ul> <li>Develop and implement access plans for highly sensitive land uses such as police and fire stations, transit stations, hospitals and schools. Develop in advance (at least 2 weeks prior to start of construction) the access plans in consultation with the facility administrator. To minimize disruption of emergency vehicle access, the access plans shall inform the facility administrator of the timing, location,</li> </ul>			

	Mitigation	Monitoring/	Effectiveness	
Impact	Measure	Reporting Action	Criteria	Timing
Ппраст	<ul> <li>and duration of construction activities and the locations of detours and lane closures.</li> <li>Store construction materials only in designated areas.</li> <li>Coordinate with local transit agencies for temporary relocation of routes or bus stops in works zones, as necessary.</li> <li>Restore all roads disturbed during construction to their preconstruction condition.</li> <li>The traffic control plan shall be submitted to CPUC staff, the EBRPD, and the City of Martinez Public Works Department for review</li> </ul>	Reporting Action	Спета	Timing
	and approval. Copies of the approved plan shall be submitted to CPUC.			
2.O-2: Construction-generated traffic could cause a temporary impact to operating conditions or level of service on local roadways.	Implement Mitigation Measures 2.O-1a and 2.O-1b.	See measures 2.O-1a and 2.O-1b.	See measures 2.O-1a and 2.O 1b.	See measures 2.O-1a and 2.O-1b.
2.O-3: Heavy equipment operating adjacent to or within a road right-of-way could increase the risk of accidents.	Implement Mitigation Measures 2.O-1a and 2.O-1b.	See measures 2.O-1a and 2.O-1b.	See measures 2.O-1a and 2.O 1b.	See measures 2.O-1a and 2.O-1b.
2.O-4: Pipeline installation within or across streets and temporary reduction in travel lanes could result in delays for emergency vehicle access in the vicinity of the work sites.	Implement Mitigation Measures 2.O-1a and 2.O-1b.	See measures 2.O-1a and 2.O-1b.	See measures 2.O-1a and 2.O 1b.	See measures 2.O-1a and 2.O-1b.
2.O-5: Construction of the 5,500-foot replacement pipeline segment could temporarily prevent access to on- and off-street parking adjacent to the proposed replacement segment route, including Waterfront Park and Joe DiMaggio Fields.	Implement Mitigation Measures 2.O-1a and 2.O-1b.	See measures 2.O-1a and 2.O-1b.	See measures 2.O-1a and 2.O 1b.	See measures 2.O-1a and 2.O-1b.

	Mitigation	Monitoring/	Effectiveness		
Impact	Measure	Reporting Action	Criteria	Timing	
UTILITIES AND SERVICE SYSTEMS					
2.P-1: Construction activities associated with the 5,500-foot replacement pipeline segment could inadvertently contact underground utility lines and/or facilities during underground construction, possibly leading to short-term utility service interruptions. In addition, construction workers could be exposed to live, overhead electric lines.	2.P-1a: SPBPC shall ensure that Underground Service Alert is notified at least 14 days prior to initiation of construction of the 5,500-foot replacement pipeline segment. Underground Service Alert verifies the location of all existing underground utilities and alerts the other utilities to mark their facilities in the area of anticipated construction activities.	SPBPC shall submit a written copy of its notification to USA of the proposed construction activities associated with the 5,500-foot replacement pipeline segment. Compliance with this measure shall be verified by the CPUC mitigation monitor.	Receipt by the CPUC of the described documentation.	SPBPC shall notify USA at least 14 days before initiating construction of the proposed 5,500 replacement pipeline segment and shall provide a written copy of this notification to the CPUC within 3 days of notification to USA.	
Refer to Impact 2.P-1 for impact discussion.	2.P-1b: Where the replacement pipeline segment crosses or is adjacent to live, overhead electric lines, SPBPC shall install signs warning construction workers of the presence of the line(s).	SPBPC shall install signs warning construction workers of the presence of overhead electric lines.  Compliance with this measure shall be verified by the CPUC mitigation monitor.	Verification by the CPUC of compliance with the mitigation measure.	SPBPC shall ensure that the signs are installed at least 48 hours before initiating construction of the proposed 5,500-foot replacement pipeline segment.	

#### **APPENDIX D**

SUPPLEMENTAL CORRESPONDENCE RECEIVED RELATED TO THE DRAFT MND

#### EAST BAY REGIONAL



January 19, 2005

Jerry Hall PG&E Corporate Real Estate Mail Code N10A P. O. Box 770000 San Francisco, CA 94177-0001

RE:

MARTINEZ REGIONAL SHORELINE Richmond-to-Pittsburg Pipeline Divestiture

Dear Jerry:

This letter confirms our telephone conversation last week in which I clarified several comments contained in my colleague Brad Olson's December 15, 2004 comment letter on the proposed pipeline divestiture.

In the 'Martinez Intermodal Amended Memorandum of Understanding' between EBRPD and the City of Martinez, at the City's request the Park District agreed to convey a relocated pipeline easement and a relocated electrical line easement to PG&E. In exchange, EBRPD was to receive through the City a surface trail easement over an adjacent property, as well as quitclaim for the following PG&E easements which would no longer be needed after the relocations were completed:

DOCUMENT NO.	DATE RECORDED		
Book 94 of Deeds, Page 177	7/9/1902		
Book 94 of Deeds, Page 178	7/9/1902		
. Book 94 of Deeds, Page 184	7/9/1902		
Book 94 of Deeds, Page 327	7/31/1902		
Book 94 of Deeds, Page 328	7/31/1902		
Book 94 of Deeds, Page 329	7/31/1902		
Book 5137, Page 143	6/9/1966		
Book 5629, Page 144	5/21/1968		
Book 7763, Page 505	2/17/1976		

The Park District has not yet received the promised easements; however, per our conversation, PG&E is willing to cooperate and complete the transaction, conveying rights to the easements listed above.

BOARD OF DIRECTORS Beverly Lane President Ward 6 Carol Severin Vice-President Ward 3 John Sutter Treasurer Ward 2 Ayn Wieskamp Secretary Ward 5 Ted Radke Ward 7 Doug Siden Ward 4 Jean Siri Ward 1 .

Pat O'Brien

J. Hall Page 2 January 19, 2005

On November 29, 2000, I mailed to you an executed document entitled "Agreement Modifying an Easement" and prepared by PG&E to provide for the relocation of a fuel oil pipeline on EBRPD land. Per our agreement with the City of Martinez, this conveyance was to be "subject to any interest of the State of California in the Property as it may exist in the deed giving the District fee-title interest in the Property." We have provided what we were asked to provide; however, we caution that PG&E may have remaining unresolved issues with the State Lands Commission regarding the relocation of the pipeline and possible expansion of rights, including the nature of the substances to be conveyed by the pipeline.

As a totally separate issue, I would like to reiterate that the Park District has serious objections to the proposed pipeline's location, construction and operation. Conditions have changed on the ground since the modification of the easement occurred. A \$4.5 million public project for habitat improvement and flood control purposes was completed in 2002, widening the Alameda Creek channel and creating a new tidal marsh. A portion of the relocated easement runs through this highly sensitive tidal wetland habitat and improved creek corridor. In light of these changes and the resulting constraints, EBRPD staff questions the wisdom of the proposed alignment of a new pipeline.

In his December 15, 2004 letter, EBRPD Environmental Programs Manager Brad Olson reiterated his request for shut off valves at both ends of the pipeline where it passes through Martinez Regional Shoreline in order to protect its natural resources. He also stated that EBRPD will require the pipeline owner to obtain an Encroachment Permit prior to commencing construction on park district lands. These comments reflect our ongoing concerns which have not yet been addressed. As stewards of the public's land, we would be remiss if we did not continue to voice our concerns at every available opportunity in the project approval process.

Sincerely,

Nancy H. Westninger
Land Acquisition Manager

cc:

J. Lambert, PG&E, Law Department

R. Pearson, City of Martinez

B. Blanchard, CPUC

R. Doyle, Assistant General Manager, EBRPD

B. Olson, EBRPD

J. Townsend, EBRPD

CALIFORNIA STATE LANDS COMMISSION 100 Howe Avenue, Suite 100-South Sacramento. CA 95825-8202



PAUL D. THAYER, Executive Officer (916) 574-1800 FAX (916) 574-1810 Celifornia Roley Service From TOD Phone 1-800-735-2922 from Voice Phone 1-800-735-2929

> Contact Phone: 916.574.1862 Contact FAX: 916.574.1926

October 13, 2004

File Ref: G02-05

Shell Oil Products US Attn: Mr. Larry Alexander 20945 S. Wilmington Avenue Carson, CA 90810

Dear Mr. Alexander:

SUBJECT: Replacement of Pipeline across Alhambra Creek, City of Martinez, Contra Costa County

The State Lands Commission's staff has reviewed the map locating your project across Alhambra Creek and along Carquinez Strait, submitted under fax transmittal dated October 1, 2004, from Neilia LaValle representing Paragon Partners Ltd.

This is to advise you that area over which the project will extend are located within the legislative grant to East Bay Regional Park District pursuant to Chapter 815 Statute of 1976, therefore is not subject to the Commission's current leasing or permitting requirements.

This action does not constitute, nor shall it be construed as a waiver of any right, title, or interest by the State of California in any lands under its jurisdiction.

Should you have any questions, please contact me at the above number.

Sincerely,

NANCI SMITH

Public Land Management Specialist

cc N. LaVaile

#### **BEST BEST & KRIEGER LLP**

a california limited liability partnership including professional corporations

LAWYERS

3750 UNIVERSITY AVENUE POST OFFICE BOX 1028 RIVERSIDE, CALIFORNIA 92502-1028 (951) 686-1450 (951) 686-3083 FAX

BBKLAW.COM

SAN DIEGO (619) 525-1300

ORANGE COUNTY (949) 263-2600

> SACRAMENTO (916) 325-4000

Jo Lynn Lambert (951) 826-8225 JoLynn.Lambert@bbklaw.com File No. 25414.00007

**INDIAN WELLS** 

(760) 568-2611

**ONTARIO** 

(909) 989-8584

January 12, 2005

#### VIA FIRST-CLASS MAIL

Richmond-to-Pittsburg Divestiture c/o Environmental Science Associates 225 Bush Street, Suite 1700 San Francisco, CA 94104 Attn: Heidi Vonblum

Re: Richmond-to-Pittsburg Pipeline Divestiture;

Response to Comments of Chevron U.S.A. Inc. to Draft Mitigated Negative Declaration (Revised) (A.00-05-035 and A.00-12-008)

Dear Ms. Vonblum:

On December 27, 2004, Chevron U.S.A. Inc. ("Chevron") submitted a letter (the "Chevron Comments") to you commenting on the Draft Mitigated Negative Declaration for Pacific Gas & Electric Company's ("PG&E") divestiture of its Richmond-to-Pittsburg Pipeline (the "Draft MND") circulated on November 24, 2004. Although not required by the California Environmental Qualify Act ("CEQA") or the Commission's rules, PG&E, Shell Pipeline Company, L.P., San Pablo Bay Pipeline Company, LLC ("SPBPC") and the Santa Clara Valley Housing Group ("SCVHG") (collectively, the "Applicants") respectfully submit this response in the interest of clarifying the record.

In its comments, Chevron attempted to identify several deficiencies in the Draft MND and asserted that the Draft MND provided "substantial evidence to support a fair argument that the project may result in a significant impacts ..." and, as a result, "the Commission is required to prepare and certify an EIR before considering the Application." As discussed in detail below, Chevron's comments are based on a misunderstanding of the "Project" that is being considered, a misapplication of the applicable law, and a misrepresentation of the facts surrounding, and historic context of, the proposed transaction.

#### 1. Project Description and Scope of Environmental Analysis

The Chevron Comments, in numerous locations, assert that approval of the Project will result in (i) the construction of tie-ins and new pumping stations and (ii) the remediation and redevelopment of the Hercules Pump Station. These assertions are incorrect. The Project does

Richmond-to-Pittsburg Divestiture January 12, 2005 Page 2

not include proposals to construct new tie-ins or new pumping stations, nor does it include a proposal to remediate and redevelop the Pump Station. The scope of these potential future activities has not been determined yet. Thus, the Commission's approval of the Application will not "result" in the foregoing occurring and the Commission is not required to address these potential, future activities. Further, any effort by the Commission to analyze these potential future activities would require the Commission to engage in pure speculation as to their potential scope and impact. CEQA does not require such an analysis.

(a) The Project Does Not Include Proposals to Construct New Tie-Ins or New Pumping Stations or to Remediate and Re-Develop the Existing Pump Station.

The Project for which approval is being sought and the environmental analysis is being performed is properly described by the Draft MND and the Application. The Project is simply the transfer of ownership of the Richmond-to-Pittsburg Pipeline (the "Pipeline"), along with the right to construct a 5,500 foot replacement pipeline segment, and the transfer of ownership of the Hercules Pump Station (the "Pump Station") in accordance with the terms of the transactions described in the Application and reflected in the agreements included with the Application. The "Project," and the required environmental analysis, does not extend beyond what is contemplated by, or a reasonably foreseeable result of, this proposed transaction.

Under the proposed transaction, ownership of the Pipeline will transfer to SPBPC. It is a condition to the transfer that, among other things, SPBPC have certain land rights required to construct and install a 5,500 foot replacement segment of pipeline and that it have the right to use the Pipeline for transporting crude oils, black oils and refined petroleum products. Because both of these issues are expressly contemplated by the transaction, these issues are properly considered within the scope of the Project and the environmental analysis. The proposed transaction does not contemplate that SPBPC will install new tie-ins or construct a new pumping station nor is the proposed transaction conditioned on SPBPC having the right to do so. To the extent that SPBPC ultimately elects to install new tie-ins or to construct a new pumping station, SPBPC will need to obtain the necessary approvals, and perform the necessary environmental review of the actual specific items and locations, when, and if, it elects to do so.

The proposed transaction also contemplates that ownership of the Pump Station will transfer to the SCVHG or its affiliate. SCVHG will assume certain responsibilities associated with such ownership, including obligations with respect to any remediation of the Pump Station. The proposed transaction does not, however, contemplate that SCVHG is required to remediate and re-develop the Pump Station, nor is the proposed transaction conditioned on SCVHG having the right to do so. In fact, the applicants have expressly acknowledged that whether, and under what conditions, SCVHG will have the ability to remediate and re-develop the Pump Station will be the subject of a separate CEQA review process to be conducted by the City of Hercules.

Richmond-to-Pittsburg Divestiture January 12, 2005 Page 3

(b) Approval of the Application Will Not "Result" In The Construction of New Tie-Ins or New Pumping Stations or the Dismantling, Remediation and Re-Development the Existing Pump Station.

As discussed above, the scope of authority that SPBPC and SCVHG have requested from the Commission is limited to the transfer and ownership of the relevant assets. SPBPC and SCVHG have not requested authority to construct new tie-ins or pumping stations or to remediate and redevelop the Pump Station. To the extent that SPBPC and/or SCVHG seek authority in the future to undertake these activities, further governmental approvals of the actual plans, with the necessary environmental compliance, will be required.

As noted in the Application and the Draft MND, SPBPC has not yet determined the final use of the Pipeline. Making this determination will involve a detailed decision-making process and technical analysis outlined in the Draft MND. To the extent this decision-making process results in SPBPC identifying a final use of the Pipeline that involves the construction of new tieins, pumping stations or other facilities, SPBPC will be required to seek the necessary permits and governmental approvals at that time. Any required environmental review or CEQA process will be performed in connection with proposals to construct specific tie-ins and, if necessary, pumping stations. If SPBPC is unable to obtain the necessary approvals to construct particular tie-ins or, if necessary, a particular pumping station, SPBPC will need to identify alternate tie-ins, pump stations or potentially alternate uses for the Pipeline. Whether, and the conditions under which, SPBPC will be able to construct any tie-ins or pumping stations will be determined in accordance with the applicable laws and regulations. The Commission's approval of the Application will not authorize SPBPC to construct any such tie-ins or pumping stations.

Similarly, the Commission's approval of the Application will not authorize SCVHG to dismantle, remediate and re-develop the Pump Station. The Pump Station is located within the City of Hercules (the "City") and is currently zoned for "Heavy Industrial" use, which use does not permit residential development. In order for SCVHG to remediate and re-develop the Pump Station, the City will need to develop and approve an amendment to its existing General Plan and ultimately identify and approve specific plans for remediating and developing the site. The extent to which SCVHG will need to remediate the Pump Station site under the direction of the Department of Toxic Substances Control (the "DTSC") will depend on the ultimate use of the site approved by the City. This approval process will require that the City perform an extensive CEQA review. The Commission's approval of this Application will not "result" in the remediation and re-development of the Pump Station site.

CEQA does not require the Commission to evaluate the potential environmental impacts of potential future actions where there is no causal link between (i.e., will not "result from") the Commission's decision and those future actions. In <u>Kaufman & Broad-South Bay, Inc. v.</u> Morgan Hill Unified School District, 9 Cal. App. 4<sup>th</sup> 464 (1992), the court assessed whether a school district's resolution to establish a community facilities district to raise funds for future

Richmond-to-Pittsburg Divestiture January 12, 2005 Page 4

acquisition of school sites and related facilities qualified as a "project" under CEQA. The court concluded that a causal connection between the public agency's present approval and a future physical impact is necessary to invoke CEQA and such a connection was missing from the subject approval. The court found that "the only foreseeable impact from the formation of [the facilities district] is that when the [school district] does determine sometime in the future to acquire sites for the construction of schools ... it will have the funds necessary to do so." The court went on to note that when the school district makes the decision to construct new schools, it will be required to evaluate the environmental impacts at that time. Similarly, in Simi Valley Recreation and Park District v. Local Agency Formation Commission of Ventura, 51 Cal. App. 3d 648 (1975), the court concluded that approving the detachment of 10,000 acres of undeveloped land from a park district which did not change the zoning of the property or "make any change whatever in the uses to which the land might be put" did not invoke CEQA notwithstanding the fact that future residential development in the area was anticipated.

The present Application is substantially similar to both <u>Kaufman</u> and <u>Simi</u>. No change in the Pipeline (other than the construction of the 5,500 foot replacement segment, which is fully analyzed by the Draft MND) is proposed or will result from the Commission's approval of the Application. Similarly, there will be no remediation or re-development of the Pump Station as a result of the Commission's approval. Both of these actions require further permitting and/or governmental approvals, and the appropriate environmental review, including any necessary CEQA review, will be performed when the relevant governmental approval will lead to an actual change to the environment. This process would be applicable to any owner of the Pipeline or Pump Station, whether it is PG&E, SPBPC, SCVHG or any other entity. Because these future actions cannot occur until future approvals are obtained, there is no causal link between the Commission's decision and the potential future activities and no need for the Commission to analyze the potential environmental impact of such potential future activities.

# (c) The Commission is Not Required to Analyze the Potential Environmental Impacts of Speculative, Future Activities

Under CEQA, the Commission is not required to analyze the potential environmental impacts of speculative, future activities: "[W]here future development is unspecified and uncertain, no purpose can be served by requiring an EIR to engage in sheer speculation as to future environmental consequences." Under Laurel Heights Improvement Assn. v. Regents of the University of California, 47 Cal. 3d 376 (1988), the California Supreme Court found that under CEQA the "environmental analysis 'should be prepared as early as feasible in the planning process to enable environmental considerations to influence project program and design and yet

<sup>&</sup>lt;sup>1</sup> 9 Cal. App. 4<sup>th</sup> 464 at 466.

<sup>&</sup>lt;sup>2</sup> *Id.* at 474.

<sup>&</sup>lt;sup>3</sup> *Id*.

<sup>4</sup> Id.

<sup>&</sup>lt;sup>5</sup> 51 Cal. App. 3d 649 at 666.

<sup>&</sup>lt;sup>6</sup> Kings County Farm Bureau v. City of Hanford 221 Cal. App. 3dd 692, 712 (1990).

Richmond-to-Pittsburg Divestiture January 12, 2005 Page 5

late enough to provide meaningful information for environmental assessment." In order to balance these competing interests, the Court established a standard that requires CEQA review to include an analysis of the environmental effects of future activities if: "(1) it is a reasonably foreseeable consequence of the initial project; and (2) the future expansion or action will be significant in that it will likely change the scope or nature of the initial project or its environmental effects."

<u>Laurel Heights</u> establishes the standard for the scope of an environmental analysis. This standard is consistent with the "principle that 'environmental considerations do not become submerged by chopping a large project into many little ones ..." and "gives due deference to the fact that that premature environmental analysis may be meaningless and financially wasteful." This standard does not require proponents "to commit themselves to a particular use or to predict precisely what the environmental effects, if any, of future activity will be," nor does it "require discussion in an EIR of specific future action that is merely contemplated ...." 13

The application of this standard has lead to different results depending on the facts and circumstances of each case. For example, in Laurel Heights, a university prepared an EIR in connection with the acquisition of a building. The acquisition allowed the university to immediately use a significant portion of the building and would allow it to use the balance of the building once vacated by the current tenant. The EIR analyzed the environmental impacts associated with the immediate use of the building. It did not, however, consider the environmental impacts associated with the use of the balance of the building even though (i) the EIR acknowledge that the university planned to occupy the entire building and included estimates of the number of faculty, staff and students, (ii) the university had publicly announced that it planned to use the entire facility and was conducting an EIR to evaluate the future use of the building, (iii) minutes of one of the university's planning committee's acknowledged that the entire building would be dedicated primarily to biomedical research, and (iv) the university's Chancellor acknowledged in writing that "at least 80 percent of the building after total occupancy by UCSF will be devoted to academic units primarily related to biomedical research". 14 Under these circumstances, the court concluded that there was "telling evidence that the University, by the time it prepared the EIR, had either made decisions or formulated reasonably definite proposals as to future uses of the building" and "it is clear that the future expansion and the general types of future activity at the facility are reasonably foreseeable."15

<sup>&</sup>lt;sup>7</sup> 47 Cal. 3d 376 at 395, internal citations omitted.

<sup>8</sup> *Id.* at 396

<sup>&</sup>lt;sup>9</sup> In Section 1.d below, we discuss more fully Chevron's inaccurate application of <u>Laurel Heights</u> and misplaced reliance on related case law.

<sup>&</sup>lt;sup>10</sup> 47 Cal.3d 376 at 396, citing <u>Bozung v. Local Agency Formation Com.</u> 13 Cal.3d 263 (1975).

<sup>11</sup> Id. at 396.

<sup>&</sup>lt;sup>12</sup> *Id.* at 398.

<sup>&</sup>lt;sup>13</sup> *Id*.

<sup>&</sup>lt;sup>14</sup> *Id.* at 393, 396, 397.

<sup>15</sup> Id. at 397.

Richmond-to-Pittsburg Divestiture January 12, 2005 Page 6

As a result, the university was required to consider the environmental impacts of the future use in the EIR.

Conversely, in Sacramento Old City Ass'n v. City Council of Sacramento. 229 Cal. App. 3d 1011 (1991), the Court of Appeal analyzed a situation in which the City Council of Sacramento (the "City") conducted an EIR associated with the expansion of a downtown convention center. 16 In the EIR, the City found that the proposed project would have potential traffic impacts, and adopted a mitigation measure requiring the City to prepare a transportation management plan to mitigate the traffic and parking impacts of the proposed project.<sup>17</sup> The proposed mitigation plan also called for the potential construction of additional parking facilities. along with potentially implementing other proposed traffic and parking mitigation measures. 18 The EIR did not, however, adopt any specific mitigation measure nor did it address the cumulative environmental impacts associated with any proposed mitigation measure. 19 In response to questions concerning the City's failure to adopt and analyze the environmental impacts of any specific mitigation measures to alleviate the impact on parking, the City asserted that "it was too soon in the design process of the [project] to make specific recommendations." 20 The Court of Appeal upheld the City's finding, holding that "until specific measures are adopted and more fully fleshed out, their [environmental] effects remain abstract and speculative."21 This court based its decision on the reasoning of Laurel Heights, but distinguished it from the case at bar because in Laurel Heights "the University knew it would be expanding in the immediate future, and knew exactly how many square feet the expansion would be ..." whereas in this case "the City ... knows only that it will have to mitigate parking, probably by implementing some or all of the mitigation measures listed in the EIR."<sup>22</sup> Further, the court found that "until these specific measures are adopted and more fully fleshed out, their effects remain abstract and speculative."23 Under these circumstances, deferring the environmental impacts of the potential parking mitigation measures, including the potential construction of new parking facilities, was not an improper segmentation of the CEOA analysis.

Similarly, in <u>Topanga Beach Renters Assn. v. Department of General Services</u>, 58 Cal. App. 3d 188 (1976), the court considered and rejected an argument that any CEQA review should include not only demolition of beach structures but also future development. Explaining that "no evidence has been presented that future development of Topanga Beach is anything more than an optimistic gleam in a state planner's eye," the court saw no purpose in ordering an EIR "that could only speculate on future environmental consequences." It concluded

<sup>&</sup>lt;sup>16</sup> 229 Cal. App. 3d 1011 at 1015.

<sup>17</sup> Id. at 1020.

<sup>18</sup> Id. at 1021.

<sup>19</sup> Id. at 1019-22.

<sup>&</sup>lt;sup>20</sup> Id. at 1017.

<sup>&</sup>lt;sup>21</sup> Id. at 1025.

<sup>&</sup>lt;sup>22</sup> Id. at 1025 (emphasis in original).

<sup>&</sup>lt;sup>23</sup> Id. at 1025.

<sup>&</sup>lt;sup>24</sup> 58 Cal. App. 3d 188 at 196.

Richmond-to-Pittsburg Divestiture January 12, 2005 Page 7

"[e]valuation of future environmental effects must await the future decisions that could cause the effects."<sup>25</sup>

The scope of the environmental analysis used by the Commission in the Draft MND is appropriate. The Project for which approval is sought is limited to the transfer of certain assets, as discussed above. Approval of the Project does not involve approving the construction or installation of any new tie-ins or a new pump station, nor does it involve the remediation and redevelopment of the Pump Station. SPBPC has not identified the locations of any tie-ins nor has it identified the location of any potential pumping station. To the contrary, the SPBPC and Shell have expressly stated to Commission that they cannot yet identify the location of tie-ins and have not determine whether a new pumping station will be required and, if so, where it will be located. The Pipeline can be operated without the use of a new pump station if it is connected to an existing pump station located at one of the refineries or if it is connected with another pipeline to which an existing pump station is connected. If the ultimate use of the Pipeline requires the construction of a new pump station, SPBPC will seek the necessary approvals when, and if, it seeks to develop any such pump station. At that time, the environmental impacts associated with the location, size and use of a new pump station can be adequately analyzed. Clearly, the environmental impacts associated with any new pumping station will be heavily influenced by its potential location, its design and the products that will be pumped. Attempting to analyze the environmental impacts of a pumping station without this critical information would require the Commission and SPBPC to engage in wholesale speculation and would provide no meaningful environmental information.

Similarly, SCVHG has not yet identified any specific details associated with the potential remediation and development of the Pump Station. SCVHG is not proposing any particular housing project at this time, there are no plans that could be evaluated for aesthetic, visual or land use impacts and a population density range for the potential development has not been identified. Even to the extent the Commission or SCVHG could guess at potential ranges, there is no certainty that the City will approve the project, let alone any density ranges that could be assumed now. Without reasonably detailed information, the Commission has no ability to analyze the potential impacts on air quality, noise, hydrology, parks and recreation, population and housing, public services, utilities and service systems or traffic. Further, the DTSC's remediation requirements will be dependant on the ultimate use of the site. Any effort by the Commission to evaluate the potential environmental impacts associated with remediating and redeveloping the Pumping Station without any information concerning the proposed use and required remediation would require the Commission to engage in pure speculation. This is not required by CEQA.

<sup>&</sup>lt;sup>25</sup> Id. (See also Rio Vista Farm Bureau Center v. County of Solano, 5. Cal. App. 4<sup>th</sup> 351 at 373 (where an EIR cannot provide meaningful information about a speculative future project, deferral of an environmental assessment does not violate CEQA); Pala Band of Mission Indians v. County of San Diego, 68 Cal. App. 4<sup>th</sup> 556, 576 (1998) (preparation of EIR to evaluate tentative landfill sites "wholly speculative" at current planning stage).

Richmond-to-Pittsburg Divestiture January 12, 2005 Page 8

# (d) Chevron's Cited Case Law Does Not Support Its Argument That The Commission Has Improperly Deferred Review of Project Components and Impacts.

In its comments, Chevron has attempted to overwhelm the Commission with numerous cases in an effort to support its assertion that the Commission has improperly segmented its CEQA analysis. As discussed in detail above, Laurel Heights sets forth the standard concerning which future activities must be included in a CEQA review, and the Draft MND properly implements that standard. Each of the cases cited by Chevron as support for a contrary interpretation are not applicable to the present Application. For example, both Azuza Land Reclamation Company v. Main San Gabriel Basin Watermaster, 52 Cal. App. 4th 1165 (1997) and McQueen v. Board of Directors of the Midpeninsula Regional Open Space District, 202 Cal. App. 3<sup>rd</sup> 1136 (1988) involved efforts by one party to avoid CEQA review in its entirety. Azuza involved, among other things, a claim by a landfill owner that re-opening a landfill contributing to the contamination of a water supply and obtaining the permits required therefor did not constitute a "project" under CEQA. McQueen involved a claim by an open space district that it did not need to perform a CEQA review to purchase real property that contained hazardous materials even though immediately on acquisition of the property the district would necessarily be storing these hazardous materials and the district already had made Clearly, neither case has any application to the matter plans to dispose of those materials. currently before the Commission because a CEQA review is currently being performed.

Under Santee v. Count of San Diego, 214 Cal. App. 3d 1438 (1989), a county failed to consider the environmental effects of a comprehensive plan to ease overcrowding in its jails when it performed the environmental analysis associated with the construction of a temporary facility that was part of the comprehensive plan. Orinda Ass'n v. Board of Supervisors, 182 Cal. App. 3d 1145 (1986) involved a situation in which a city attempted to issue a permit to perform a demolition that was part of a specifically announced plan to construct a new building, which plan was already the subject of a pending CEQA review. In that case the court held that the city could not approve this aspect of the project until the entire project had completed the CEQA review process. As discussed above, the Project that is the subject of this CEQA review does not include any specific future plans beyond those described in the proposed transaction and the Application. There is no specific plan to construct new tie-ins or new pumping stations and no specific plan to remediate and re-develop the Pump Station. As a result, both of these cases have little bearing on the subject Application.

Kings County Farm Bureau v. City of Hanford, 221 Cal. App. 3d 692 (1998) is similarly off point. This case involved the failure of a city to consider an array of issues when approving an EIR conducted in connection with the construction of a coal fired power plant, not the least of which was the fact that the city ignored the environmental impacts associated with the air emissions of vehicles that would supply coal to the facility. Other issues included, among other things, the failure to consider whether a mitigation measure intended to mitigate the impact on ground water was even feasible, the failure to adequately consider alternatives as required by CEQA, the failure to consider the full project life, and the failure to consider the cumulative

Richmond-to-Pittsburg Divestiture January 12, 2005 Page 9

impacts of the project. None of the issues supporting the court's decision in that case are present in the Draft MND.

Finally, Chevron cited Commission Decision 98-07-092, as a "relatively recent pipeline divesture proceeding"26 as support for its position that a full EIR had to be performed prior to approving the sale of assets. First, this decision did not address the sale of a pipeline. This decision addressed PG&E's ability to continue with the auction process for the sale of its Hunters Point, Potrero, Pittsburg and Contra Costa fossil-fuel plants and Geysers geothermal plants. These were not pipeline assets, Second, the cited decision deferred conclusion of the sale of any asset until the environmental impact of the proposed sale had been addressed. This environmental analysis is precisely what the Commission is doing now. Commission did not initiate its environmental assessment with the pre-conceived notion that a full EIR had to be prepared. In fact, the Commission specifically contemplated that the sale was subject to any conditions the Commission may impose "to avoid or reduce to non-significant levels any adverse environmental impacts that [the Commission] may determine will arise from the physical changes reasonably foreseeable in connection with the transfer of the plant."<sup>27</sup> The Application and the Draft MND are entirely consistent with this decision: SPBPC's acquisition of the Pipeline is being subject to those requirements necessary to mitigate the environmental impacts that will arise from the physical changes reasonably foreseeable in connection with the transfer of this asset.

#### 2. The Draft MND Correctly Identifies the Baseline For Purposes of the CEQA Review

To assess the environmental impacts of the sale of the Pipeline — and the foreseeable use of the pipeline for the transport of crude oil, black oils, and refined petroleum products — the Draft MND adopts a baseline that reflects "PG&E's historical use of the Pipeline for the transport of fuel oil and cutter stock." It does not, as Chevron asserts, adopt a baseline that includes "crude oils, black oils, and refined petroleum products," but instead compares historic uses of the pipeline (transporting fuel oil and cutter stock) with the proposed future uses (transporting crude oils, black oils and refined petroleum products). 30

Chevron argues that the MND should have used as the baseline the physical conditions existing at the time the environmental analysis was commenced (2000 for this project), citing Section 15125 of the Guidelines to Implementation of the California Environmental Quality Act ("CEQA Guidelines"). The Chevron further asserts that the pipeline "has not be operated for over 20 years" and "has been out of operation since 1982," so that the "existing conditions" would not include operation of the pipeline "in any capacity."

<sup>&</sup>lt;sup>26</sup> Chevron Comments at 21 (emphasis added).

<sup>&</sup>lt;sup>27</sup> D. 98-07-092, Order 2. 1998 Cal. PUC LEXIS 1105 at 22.

<sup>&</sup>lt;sup>28</sup> Draft MND at 1-3.

<sup>&</sup>lt;sup>29</sup> Chevron Comments at 10.

<sup>&</sup>lt;sup>30</sup> Draft MND at 1-3.

<sup>&</sup>lt;sup>31</sup> Chevron Comments at 10.

<sup>32</sup> *Id.* at 10.

Richmond-to-Pittsburg Divestiture January 12, 2005 Page 10

Chevron's baseline argument collapses on a faulty factual foundation. Although PG&E stopped transporting fuel oil from the Chevron Refinery through the Pipeline to its power plants in the mid-1980's, the Pipeline facilities were maintained to provide stand-by capability in case of natural gas supply interruptions or similar circumstances, and were periodically used to maintain the integrity of the Pipeline and to move oil between storage facilities at the Pittsburg and Contra Costa Power Plants and/or the Hercules Pumping Station. A relatively large number of shipments of oil (approximately 27) moved through the pipeline in 1996. The last movement of oil through the pipeline was in May 1998, when all oil remaining in the pipeline was pushed out with nitrogen and portions of the pipeline were capped to make way for construction of a train station in Martinez. See pipeline usage list showing pipeline usage in 1990's, attached hereto as Exhibit A. In 1999, PG&E sold its Pittsburg and Contra Costa Power Plants as well as the portion of the pipeline between those plants. The remaining pipeline facilities were offered for bid in 2000, resulting in the proposed sale.

Thus, although the Pipeline facilities were not being operated in 2000 when the application to the CPUC was filed, they had been operational shortly before the application was filed, had been used periodically to transport fuel oil and cutter stock within five years, and had been used to transport fuel oil and cutter stock for over 20 years. There is no question that, at a minimum, PG&E has a long-existing legal entitlement to transport fuel oil through these facilities. He authorized and historical use of the Pipeline as a baseline to assess project impacts is entirely logical and consistent with CEQA.

Section 15125 of the CEQA Guidelines provides no specific rule for determining the appropriate baseline in a particular case. Rather, the relevant CEQA Guideline states that the environmental setting when environmental analysis is commenced is "normally" the baseline for assessing impacts.<sup>37</sup> Because environmental conditions may vary from year to year, the "date for establishing baseline cannot be a rigid one."<sup>38</sup>

Where, as here, the project under review merely constitutes a modification of a previously-approved project previously subjected to environmental analysis, the baseline for CEQA analysis can be adjusted so that the originally-approved project is assumed to exist.<sup>39</sup> For example, in Temecula Band of Luiseno Mission Indians v. Rancho California Water District 43

<sup>39</sup> Benton v. Board of Supervisors 226 Cal. App. 3d 1467 (1991).

<sup>&</sup>lt;sup>33</sup> *Id.* at 2; see also p. 18.

<sup>&</sup>lt;sup>34</sup> *Id.* at 18; see also p. 10.

<sup>&</sup>lt;sup>35</sup> The pipeline facilities were on "caretaker" status with the State Fire Marshal once the lines were cleaned and free of all hazardous liquids. PG&E thus had fewer reporting and maintenance requirements than when the pipeline transported or contained cutter stock and/or fuel oil. As of January 15, 2003, PG&E requested and received an exemption from 49CFR Part 195.134,300,420,444, allowing the pipeline to convert to "inactive" status with fewer maintenance responsibilities. The Draft MND, at 1-2 should be corrected to reflect this history.

<sup>&</sup>lt;sup>36</sup> See CPCN, CPUC Decision 84448.

<sup>&</sup>lt;sup>37</sup> CEQA Guidelines, § 15125, subdiv. (a).

<sup>&</sup>lt;sup>38</sup> Save Our Peninsula Committee v. Monterey County Bd. Of Supervisors, 87 Cal. App. 4th 99, 125 (2001).

Richmond-to-Pittsburg Divestiture January 12, 2005 Page 11

Cal. App. 4th 425 (1996), the court approved an environmental analysis covering only the incremental impacts of realigning a pipeline that was part of a project approved five years earlier, even though the pipeline had not yet been constructed. Since there is no dispute that PG&E's previous approval allowed it to transport fuel oil and cutter stock (at a minimum), and this approval was supported by an EIR and vested with long usage, it is even more appropriate for the CPUC to consider only the incremental impacts of transporting "crude oils, black oils and refined petroleum products" rather than fuel oil and cutter stock.

The Draft MND's baseline is similar to that approved in <u>Fairview Neighbors v. County of Ventura</u> 70 Cal. App. 4th 238 (1999), where the court was asked to review the baseline used to analyze expansion of a mining operation. There, the original conditional use permit for the mine was issued in 1976, was supported by an EIR, and allowed mining that would generate the equivalent of 810 truck trips per day. The EIR for the expanded project, certified in 1996, adopted a baseline of 810 truck trips per day, even though fewer trips were being made at that time, and then examined only the incremental impacts of truck trips over 810 per day. In approving this baseline, the court pointed out that the mine had peaked at more than 810 truck trips per day in 1989, even though it currently was lower than 810 per day, and recognized that "[t]he flow of traffic for mining operation fluctuates considerably based on need, capacity and other factors." The court stated:

Discussing the possible environmental effects of the project based on actual traffic counts would have been misleading and illusory under the facts here. The flow of traffic for a mining operation fluctuates considerably based on need, capacity and other factors. (Citations omitted.) In Hansen, our Supreme Court stated that '[t]he volume of material that has been mined and quarried in past years has been driven by market forces and has varied from year to year. Demand for the aggregate is seasonal and fluctuates with the needs of the building industry.' So it is here.<sup>41</sup>

The court also noted that the case was similar to those in which categorical exemptions have been granted for existing facilities, such as <u>Committee for a Progressive Gilroy v. State</u> <u>Water Resources Control Board</u> 192 Cal. App. 3d 847, 864-865 (1987). There, a waste treatment facility proposed to resume operations at a higher level after operating at reduced capacity. The court found that it was an "existing facility" exempt from CEQA because the project had originally been approved for the higher capacity in compliance with CEQA.<sup>42</sup>

The <u>Fairview Neighbors</u> and <u>Progressive Gilroy</u> courts approved baselines that were consistent with the entitlements previously granted rather than ones that were fixed at the start of

<sup>&</sup>lt;sup>40</sup> 70 Cal. App. 4th 238 at 243.

<sup>41</sup> *Id.* at 244.

<sup>&</sup>lt;sup>42</sup> *Id*.

Richmond-to-Pittsburg Divestiture January 12, 2005 Page 12

the current environmental analysis. The Draft MND's baseline is entirely consistent with these cases, in particular in light of PG&E's 20-year history of actively using the Pipeline and the fact that fuel oil and cutter stock transport stopped only shortly before PG&E sought to sell the assets. Chevron has offered no logical reason why the Commission should adopt a baseline that is not representative of the authorized and actual historic use of the assets nor has Chevron offered any compelling explanation as to why CEQA requires such a result. The Draft MND's baseline is appropriate under CEQA and supported by the relevant case law.

#### 3. History of the Pipeline and Proceeding

Chevron's understanding of the history of the Pipeline, the Pump Station and the Commission's proceeding is frequently in error and skewed in an effort to support Chevron's position, thereby contributing to the errors that permeate its comments. Applicants hereby present an accurate history of the Pipeline and the instant proceeding.

#### (a) The Pipeline Certification

Chevron states that while "[t]he MND assumes that the pipeline 'has the capability to transport and was granted a license per its 1975 CPCN to transport 'oil, petroleum, and products thereof," Decision No. 84448 does not contain the phrase 'oil, petroleum and products thereof' such that the MND can not now claim that the Pipeline was somehow certified for this use. Chevron's comments show that it has not done its homework and therefore reached an incorrect conclusion. Chevron is technically correct that the Decision 84448 does not mention "oil, petroleum, and products thereof." But the analysis does not end with the text of the decision.

In Decision 84448, dated May 20, 1975, the Commission granted PG&E a certificate of public convenience and necessity to exercise the right, privilege and franchise granted to it by Resolution No. 74/1084 (the "Resolution") of the Board of Supervisors of Contra Costa County (the "County"). This Resolution accepted PG&E's bid to install pipelines in County highways pursuant to the County's franchise ordinance. PG&E's bid for such franchise was "for the grant of the franchise of installing, maintaining and using pipes and appurtenances in so many and in such parts of the public roads within the County of CONTRA COSTA as the grantee of such franchise may from time to time elect to use for the purpose of conveying and transporting oil, petroleum or products thereof, together with all manholes, service connection and other appurtenances necessary or convenient for the operation of said pipeline." By failing to complete the analysis by examining the Resolution 74/1084 that is the basis for the CPCN issued in Decision 84448 and examining PG&E's bid which was accepted in Resolution 74/1084, Chevron reached an incorrect conclusion.

<sup>&</sup>lt;sup>43</sup> Chevron Comments at 10, ftn. 7.

Richmond-to-Pittsburg Divestiture January 12, 2005 Page 13

#### (b) History of the Proceeding

Chevron's understanding of the history of this proceeding is similarly faulty and leads it to many of the same errors. To correct any misunderstanding, Applicants provide the following summary of this proceeding.

On May 15, 2000, PG&E filed A.00-05-035 requesting Commission approval to establish a competitive auction to value the Richmond to Pittsburg Pipeline and Hercules Pump Station for purposes of Public Utilities Code Section 367(b) and to sell these assets to the winning bidder pursuant to the provisions of Public Utilities Code Section 851. When PG&E filed A.00-05-035, the winning bidder had not been identified. Thus, Chevron's statement that PG&E's Application was filed on December 12, 2000 and that San Pablo Bay Pipeline Company ("SPBPC") was identified as the buyer is incorrect.<sup>44</sup>

Later that spring, PG&E held the auction and Tosco Corporation ("Tosco") was the winning bidder. On August 1, 2000, PG&E filed a supplement to the original application identifying the winning bidder and requesting final orders.

On November 8, 2000, PG&E supplemented its application by filing a Proponent's Environmental Assessment ("PEA"). Contrary to Chevron's statement that the PEA assumed that the pipeline would continue to be used for the same purposes for which it had historically and exclusively been used, the PEA stated on the very first page in the first paragraph that: "The sale of the Pipeline Assets is also based on their current CPUC-approved use: transport of 'oil, petroleum, and products thereof." Other portions of the PEA also state that it assumes that the Pipeline will be used for "fuel" transportation, which of course is totally different than "fuel oil" transportation.

On December 12, 2000, SPBPC, a wholly-owned Tosco subsidiary, filed A. 00-12-008, seeking authorization to purchase the Pipeline Assets and to operate them as a common carrier pipeline corporation.

On October 31, 2001, the Commission environmental staff issued its Draft Mitigated Negative Declaration ("2001 Draft MND"). The 2001 Draft MND states: "The Initial Study assumes the sale of the Pipeline would not change its current CPUC-approved use; the transportation of "oil, petroleum, and products thereof" (CPUC Decision No. 84448)."

Thereafter, on April 23, 2002, the environmental staff circulated Final Mitigated Negative Declaration ("2002 Final MND"). Again, the 2002 Final MND stated: "The Initial Study (i.e. the Final MND) assumes the sale of the Pipeline would not change its current CPUC

<sup>&</sup>lt;sup>44</sup> Chevron Comments at 2.

<sup>&</sup>lt;sup>45</sup> PEA, Chapter 1, Executive Summary, p.1-1.

<sup>&</sup>lt;sup>46</sup> 2001 Draft MND, Section 1.1 Introduction, p.1-2.

Richmond-to-Pittsburg Divestiture January 12, 2005 Page 14

approved use: transport of 'oil, petroleum and products thereof' (CPUC Decision No. 84448)."47

Elsewhere, however, in responding to various comments with respect to the products that would be conveyed in the Pipeline, the 2002 Final MND included Master Response 1 (pp 5-2 to 5-5). This response assumed that the existing permit issued by the City of Hercules for the Pump Station, which limited the use of the Pump Station to fuel oil, would have the effect of also limiting the use of the Pipeline to the transportation of fuel oil. Thus, while the Final MND assumed the sale would not change the approved use of the Pipeline, the Master Response had the effect of creating an ambiguity with respect to the products that the Pipeline could transport.

A prehearing conference was held on June 20, 2002, in which SPBPC raised this ambiguity. On August 14, 2002, the environmental staff requested that the parties advise it whether they desired to move forward with the existing 2002 Final MND or whether they wished the staff to prepare and re-circulate a draft MND or focused environmental report which would address an expanded list of pipeline uses.

On November 6, 2002, PG&E submitted Motion for an Order Requiring Additional Environmental Review. PG&E cited the perceived ambiguity in the Final MND and requested that the Commission issue an order requiring additional environmental review to augment the 2002 Final MND. PG&E suggested that the Commission undertake additional analysis to determine the environmental impact of all uses allowed by the CPCN. Contrary to Chevron's assertion, 48 PG&E did not amend its application. The motion notes that while the CPCN allows the transport of a wide range of petroleum products, the environmental staff seemingly had only studied the transport of hot oil. PG&E requested that the CPUC augment its review to consider all uses allowed by the CPCN.

Furthermore, Chevron's assertion that the 2002 proposal eliminated the Pumping Station is incorrect. PG&E's Motion did not eliminate the Pump Station, but simply correctly notes that the Pump Station is not necessary to the operation of the Pipeline itself.

Chevron errs again when it states that the 2002 proposal also provided for "SCVHG's brief ownership of SPBPC in order to transfer the Pumping Station Property to itself or an affiliate." SCVHG did not become involved as a potential owner of the Pump Station until 2004.

On May 6, 2004, PG&E, SPBPC, Shell and SCVHG filed First Amendment to A.00-05-035 and 00-12-008. On June 24, 2004, Chevron filed its Protest. Up to this point in the nearly four-year history of this proceeding, Chevron had never intervened in the consolidated applications or commented on the Draft MND or Final MND. It was only when the applications were amended on May 6, 2004 and it was disclosed that SPBPC now would be owned by Shell,

<sup>49</sup> *Id.* at 3.

<sup>&</sup>lt;sup>47</sup> 2002 Final MND, Section 1.1. p.1-2.

<sup>&</sup>lt;sup>48</sup> Chevron Comments at 3.

Richmond-to-Pittsburg Divestiture January 12, 2005 Page 15

rather than ConocoPhillips,<sup>50</sup> that Chevron became involved.

Thereafter, on September 9, 2004, PG&E, SPBPC, Shell and SCVHG, filed a Second Amendment to A.00-05-035 and A.00-12 008. Again, Chevron distorts the facts and misinterprets the filing. Chevron states: "Following Chevron's protest, the Application was amended again. Instead of claiming that the proposed use of the Pipeline was permitted by the 1975 CPCN, the Application now concedes that the proposed use requires authorization for the 'more expansive use of the pipeline for the transport of crude oil, black oils and refined petroleum products." <sup>51</sup> The Second Amendment, however, makes no such concession. In fact, just the opposite is true. Rather than conceding that the proposed use requires additional authorization, the Second Amendment voluntarily limits the existing uses for which the pipeline is certificated. The Second Amendment states that the Pipeline Assets will be used to transport "oil, petroleum, and products thereof," but then goes on to voluntarily to state that it will not be used to transport products other than crude oil, black oil and refined products without seeking further authority and environmental review.

#### 4. Other Issues Raised in the Chevron Comments

In addition to the misstated facts and misapplication of the applicable law discussed above, the Chevron Comments are filled with numerous other baseless challenges to the Draft MND and factual mistakes, discussed below. The plenitude of these mistakes and baseless assertions further calls into question the validity of all of Chevron's assertions. Below, Applicants briefly refute many of Chevron's misstatements (in addition to those discussed above).

- (i) <u>Chevron Comments at 2</u>: Chevron asserts that "the pipeline originates on property not owned by the Applicants ..." This statement mischaracterizes the facts. The Pipeline is located on a series of easements and other real property rights that are held by PG&E. Those easements and other real property rights will be transferred to SPBPC, giving SPBPC the real property interests that are required to own the Pipeline as it is currently configured.
- (ii) <u>Chevron Comments at 8</u>: Chevron asserts that "... the MND ... fails to provide adequate information to determine whether its design can accommodate the wider range of products it will be used to transport." The Draft MND specifically requires SPBPC to verify the pipeline's integrity and chemical compatibility with the California State Fire Marshal before operation of the Pipeline. *See* Mitigation Measure 2.H-1. This mitigation measure is sufficient to ensure that the Pipeline is not returned to operation if its design cannot accommodate the proposed use.

<sup>51</sup> Chevron Comments at 3.

<sup>&</sup>lt;sup>50</sup> As a result of a series of acquisitions or mergers, first an acquisition by Phillips Petroleum Company ("Phillips") of certain of Tosco's assets and subsequently a merger between Phillips and Conoco Inc., SPBPC became an indirect subsidiary of ConocoPhillips.

Richmond-to-Pittsburg Divestiture January 12, 2005 Page 16

- (iii) <u>Chevron Comments at 8</u>: Chevron asserts that "[t]he MND ... does not explain how SPBPC would gain access to property needed to conduct diagnostic and maintenance activities such as the 'smart pig' launcher/receiver at Richmond located on Chevron's property ...." This assertion incorrectly suggests that the "smart pig" launcher at Chevron's facility is the only launcher available to SPBPC. A "smart pig" launcher/receiver is also located at the Pump Station. To the extent that SPBPC requires access to additional location(s), it will need to obtain such access in order to comply with the Commission's mitigation measures. There is no reason to expect that there will be any significant environmental impact associated with obtaining such additional access if it is required.
- (iv) <u>Chevron Comments at 8</u>: Chevron asserts that "[t]the MND ... does not explain ... which refinery would have to furnish the water treatment facility needed to facilitate the maintenance process." This assertion incorrectly suggests that a refinery would be required to allow the use of a water treatment facility and that there is any significant environmental impact associated with providing such use. To the extent that SPBPC is able to make arrangements with a refinery to provide a water treatment facility, any resulting waste water discharges would be consistent with that refinery's permits, thereby having no significant environmental impact. Alternately, the water used for maintenance can be drained into vacuum trucks, transport trucks, or other suitable containers, after which it is transported to a treatment facility and discharged in accordance with that treatment facility's permits. Again, no significant environmental impact would result.
- (v) <u>Chevron Comments at 9-10</u>: Chevron asserts that the decision as to which products would be transported by the Pipeline would be made "without input from the public." The purpose of the current Draft MND is explicitly to evaluate the proposed use of the Pipeline to transport "crude oil, black oils and refined petroleum products." Comment from the public and the appropriate governmental agencies is currently being solicited by the Commission. As a result, the public and all appropriate governmental agencies have the opportunity to comment on the proposed use of the Pipeline.
- (vi) <u>Chevron Comments at 11</u>: Chevron inexplicably asserts that, with respect to biological resources, the Draft MND "... does not include any analysis or evaluation of the existing environmental which would be necessary to evaluate and mitigate the Project's impacts," and defers "preparation of required studies and surveys until after Project approval." However, the Draft MND includes a thorough analysis of the biological resources that may be impacted by the pipeline replacement project, based upon extensive background research and several biological surveys -- by ESA biologists in February 2001 and September 2004, by Applicants' biologists in May and August 2000, and by East Bay Regional Park District ("EBRPD") prior to marsh restoration activities in 1999. *See* Draft MND at 2.D-1 and 2.D-6 2.D-7, Supplement to Proponent's Environmental Assessment ("SPEA") at 9-1. The background research identified a broad range of species potentially present in the general project area. The

Richmond-to-Pittsburg Divestiture January 12, 2005 Page 17

> surveys assessed the vegetation and wildlife present, found no sensitive species within the immediate pipeline replacement corridor, and identified areas with potential to support sensitive plant and wildlife habitats. See generally Draft MND at 2.D-1 et seq.; SPEA at Ch. 9. The analyses recognized that the project area is "immediately adjacent to an existing railroad bridge, an industrial building, and other transportation facilities (e.g., roads, railway, and parking lots)" (2.D-11), with a generally low likelihood for sensitive species (see 2.D-6 – 2.D-7, 2.D-11; SPEA 9-7), but also that the adjacent marsh restoration project being undertaken by EBRPD is improving native marsh vegetation and habitat. (2.D-11.) Since sensitive habitats, including wetlands, and the presence of sensitive plants and wildlife vary with time, pre-construction surveys are a logical requirement to insure that no significant impacts will result from the pipeline replacement project. The Draft MND recognizes the likelihood that impacts to sensitive species, habitat and wetlands can be avoided, but provides for minimum measures as well as mandatory consultation with the appropriate wildlife agencies if later surveys prove such measures necessary. See Mitigation Measures 2.D-1 through 2.D-3b. As the Draft MND points out, these measures "are commonly used and approved by resource agencies to reduce potential adverse effects to less than significant levels for species that might be affected at this site." (2.D-11.)

> This is precisely the type of mitigation measures approved by the court in <u>Defend</u> the Bay v. City of Irvine, 119 Cal. App. 4<sup>th</sup> 1261 (2004), where the court rejected charges that the City improperly deferred mitigation of significant impacts to three species. The court approved mitigation measures that required the applicant to conduct surveys, consult with the United States Fish and Wildlife Service and the California Department of Fish and Game, obtain necessary permits, and coordinate avoidance measures with those agencies that included seven specific items. *Id.* at 1274. Under the circumstances presented here, where the pipeline replacement project could negatively impact biological resources in only a few isolated areas in any event, where detailed, commonly-used mitigation measures address any potential for impacts to sensitive species or habitat, and where the CPUC itself will monitor compliance with these measures, nothing more is required.

- (vii) <u>Chevron Comments at 12</u>: Chevron asserts that the Draft MND's conclusion that "that operation of the Pipeline along the entire 'pipeline corridor' will not result in any significant impacts on biological resources due to an accidental pipeline spill" is not "based upon substantial evidence." To the contrary, the Draft MND specifically discusses the evidence upon which this conclusion is reached at page 2.D10. The Draft MND contains further discussion of the evidence supporting this conclusion in Section 2.G.
- (viii) <u>Chevron Comments at 12</u>: Chevron asserts that the Draft MND improperly relies on "block valves" to the mitigate the risks of certain spills and that this proposed mitigation measure is "vague", "incomplete" and "untested." First, Chevron's comment ignores the fact that there are numerous block valves installed along the Pipeline. There

Richmond-to-Pittsburg Divestiture January 12, 2005 Page 18

are statutory requirements associated with the design of pipelines, which include the installation of block valves at certain intervals. In addition to those existing block valves, the Commission has required that additional block valves be installed to further mitigate any potential significant impact. The installation of block valves is also not the only mitigation measure proposed in the Draft MND. Mitigation Measure 2.G-4 requires that SPBPC develop a new spill prevention and containment plan covering the entire length of the Pipeline and submit that plan for approval by the Commission and the California Department of Fish & Game. Finally, these mitigation measures are not "vague, incomplete or untested." To the contrary, these are the industry standard measures imposed on pipelines under California and Federal law used to protect against potential pipeline spills, including spills into water resources. In fact, these measures are the same measures that Chevron and its affiliates are required to implement in connection with their operation of pipelines in California.

- (ix) <u>Chevron Comments at 13</u>: Chevron asserts that the Draft MND improperly relies an a "30-year old" leak detection system. This comment ignores the fact that the California State Fire Marshal and California Government Code Section 51010 *et seq.* impose express requirements on pipeline operators to maintain acceptable leak detection systems. To the extent that the existing leak detection system does not satisfy the applicable requirements, SPBPC will be responsible for making the necessary upgrades.
- (x) <u>Chevron Comments at 13</u>: Chevron asserts that "... pipeline maintenance that occurs only once every five years cannot be deemed 'frequent'." First, Chevron has misstated the facts. As indicated in the Draft MND, the Pipeline has been subject to frequent maintenance as required by the applicable regulations. The pipeline is <u>tested</u> once every five years as required by law. The Pipeline has been maintained and tested in accordance with the applicable laws and regulations; the same laws and regulations to which Chevron and its affiliates are subject. There is no reason to suggest that maintaining and testing pipeline in accordance with applicable laws and regulations is inadequate to maintain the integrity of a pipeline.
- (xi) <u>Chevron Comments at 13</u>: Chevron asserts that "[t]he MND ... concedes that it is unknown whether 'the Pipeline material is chemically compatible with the petroleum products to be transported'" and that "no additional mitigation measure is imposed." As noted above, this statement is simply incorrect. The Draft MND specifically requires that before operating the Pipeline SPBPC must verify with the California State Fire Marshal the chemical compatibility of the Pipeline with the products being transported. *See* Mitigation Measure 2.H-1. This mitigation measure is sufficient to ensure that the Pipeline is chemically compatible with the proposed use.
- (xii) <u>Chevron Comments at 13-15</u>: Chevron challenges the adequacy of the environmental assessment and mitigation measures proposed in connection with the protection of Special Status Species during the construction of the 5,500 foot replacement segment of pipeline. Chevron generally asserts that the mitigation measures do not allow

Richmond-to-Pittsburg Divestiture January 12, 2005 Page 19

impacts to sensitive species to be avoided through project redesign and the imposition of concrete mitigation measures. This comment clearly ignores the lead-in to Mitigation Measure 2.D-1, which clearly states that if pre-constructions surveys indicate that Special Status Species are present and a potential impact is unavoidable, "SPBPC shall develop a Special-Status Species Protection Plan to prevent significant impacts to Special-Status Species and provide the Plan to the CPUC staff as well as the applicable regulatory agencies ... for review and approval." This mitigation measure clearly affords the Commission and other regulatory agencies with the ability to impose any necessary "concrete mitigation measures." See also section (vi) supra.

- (xiii) Chevron Comments at 16: Chevron challenges the adequacy of the environmental assessment and mitigation measures proposed in connection with the ability of the existing Pipeline to withstand seismic events. Again, this comment clearly ignores the mitigation measures that are expressly set forth in the Draft MND. Specifically, the Draft MND requires that SPBPC evaluate the ability of the Pipeline to withstand a major seismic event of the Hayward or Concord fault, and to make the necessary repairs or modifications if, in its current state, it is unable to withstand such an event. See Mitigation Measure 2.F-1. Further, Mitigation Measure 2.F-2 specifically imposes certain requirements on SPBPC in connection with the seismic evaluation of the location of the 5,500 foot replacement pipeline segment and the design requirements associated with that segment. This mitigation measure also requires that the seismic evaluation and design be submitted to the CPUC for "review of the analysis and recommendations such as modifications to the proposed design to strengthen sections of the Pipeline."
- (xiv) <u>Chevron Comments at 17</u>: Chevron asserts that the Draft MND acknowledges that "construction activities will occur in areas known to have hazardous substances." This statement is false. The Draft MND contains no such acknowledgement. Further, the proposed mitigation measures adequately mitigate the potential environmental impacts that could arise should any such hazardous substances be encountered.
- (xv) <u>Chevron Comments at 17</u>: Chevron asserts that the Draft MND fails to require "SPBPC design its construction route or activities in a manner which minimizes aesthetic resource impacts, or any indication that it can be required to alter its plans if either the EBRPD or the City of Martinez determine that the potential impacts to resources in their jurisdictions require alterations." This comment ignores the express mitigation measures included in the Draft MND. Specifically, Mitigation Measure 2.A-1a provides that "SPBPC shall not commence construction activities along the replacement pipeline segment in Martinez until the aesthetics resource plan is reviewed and approved by EBRPD, the City of Martinez and the CPUC Staff." The mitigation measure squarely addresses Chevron's comment.

Richmond-to-Pittsburg Divestiture January 12, 2005 Page 20

#### 5. Conclusion

Chevron's comments miss the mark. They are based on (i) a misunderstanding of the scope of the Project, its history, and its context, (ii) a misapplication of the applicable law, (iii) reliance on irrelevant decisions, and (iv) a disregard for the environmental analysis and mitigation measures presented in the Draft MND. There is no support in Chevron's comments for the proposition that an EIR is required and no support for Chevron's position that the Commission has improperly segmented its environmental analysis. As a result, there is no need for the Commission to modify the Draft MND to accommodate these comments or to prepare an EIR. Such an effort would be a waste of time and resources, and afford the Commission no additional, meaningful information upon which to base its decision.

Very truly yours,

Lynn Lambert

for BEST BEST & KRIEGER LLP
Attorneys for Pacific Gas and Electric Company

JLL:lch

cc: Billie Blanchard (CPUC, Energy Division)

L. Elizabeth Strahlstrom (Chevron U.S.A. Inc.)

Edward V. Kurz (PG&E)

Peter W. Hanschen (ConocoPhillips and

San Pablo Bay Pipeline Company)

Paul C. Lacourciere (Shell Pipeline Company LP)

James D. Squeri (Santa Clara Valley Housing Group, Inc.)

Frank Nicoletti (Santa Clara Valley Housing Group, Inc.)

### **EXHIBIT A**

Hercules Pump Station and Pipeline			
	Operations Log entries		
	(NOTE: Not complete due to missing log books)		
	<u></u>		
Date	Comments		
12/6/91	Tested leak detection system by relieving pressure at the PPP end of pipeline.		
	Total of 24 barrels <sup>1</sup> of cutter stock moved from Hercules to PPP for test.		
11/16/92	CCPP received 1911 barrels of cutter stock from Hercules		
11/18/92	Hercules received 8826 barrels of cutter stock purge 16 inch line for a hydro test from PPP.		
11/19/92	Hercules receives 20,167 barrels of cutter stock from PPP		
11/20/92	Hercules receives 29,566 barrels of cutter stock from PPP		
11/23/92	Pressured up 16 inch line from Hercules to PPP for test		
11/25/92	Bled off pressure (at PPP end?) Hercules to PPP hydro test ended – small amount		
10/11/93	Hydro tested Richmond to Hercules pipeline, Hercules received 460 barrels of cutter stock		
10/12/93	Hercules receives 1820 barrels of cutter stock from Richmond		
10/13/93	Hercules receives 3,218 barrels of cutter stock displaced by city water at the		
	Richmond end		
10/14/93	Hercules receives 2,555 barrels of cutter stock from Richmond displaced by water		
6/21/94	Bled down pressure in pipe from Crockett to PPP at PPP end – small amount		
9/16/94	Bled down pressure in pipe from Richmond to Hercules at Hercules end – small amount of oil		
5/11/95	Ran pig from Hercules to PPP using water to push pig and in front of pig moving oil to PPP approximately 1335 barrels of cutter stock		
5/23/95	Ran pig from Hercules to PPP using cutter stock to push pig 16,000 barrels of cutter stock moved and in line		
5/24/95	Ran (2) more pigs from Hercules to CCPP pumped 18,914 barrels of cutter stock		
6/1/95	Pumped approximately 1,107 barrels to test pump system flow from Hercules to PPP		
7/24/95	Bled down pressure in pipe from Richmond to Hercules at Hercules end – small amount- could be only water		
9/19/95	Pumped 5905 barrels of cutter stock from CCPP to Hercules		
9/25/95	Pumped 30,874 barrels of cutter stock from Hercules to PPP		
9/27/95	Pumped 12,928 barrels of cutter stock from CCPP to Hercules		
9/28/95	Pumped 29,850 barrels of cutter stock from Hercules to PPP		
9/29/95	Pumped 8135 barrels from (not sure if from Richmond or PPP) to Hercules		
10/2/95	Ran pig and pumped 8182 barrels of cutter stock from Richmond to Hercules		
10/3/95	Ran pig and pumped 8494 barrels of cutter stock from Richmond to Hercules		
1/30/96	Pressurized PPP to Hercules pipeline – unknown amount of cutter stock used		


<sup>&</sup>lt;sup>1</sup> A barrel of oil is 42 U.S. gallons.

1/31/96	Pressurized PPP to Hercules pipeline – unknown amount of cutter stock used	
4/26/96	Received Catfeed <sup>2</sup> oil from Wickland Oil to Hercules, total approximately	
	22,081 barrels	
4/27/96	Received oil from Wickland Oil to Hercules, 29,749 barrels	
4/28/96	Received oil from Wickland Oil to Hercules, 407,992 barrels	
thru 4/29		
5/7/96	Pumped oil from Hercules to Wickland Oil, 11,586 barrels	
5/8/96	Pumped oil from Hercules to Wickland Oil, 58,700 barrels	
5/9/96	Pumped oil from Hercules to Wickland Oil, 90,446 barrels	
5/10/96	Pumped oil from Hercules to Wickland Oil, 31,228 barrels	
5/15/96	Pumped oil from Hercules to Wickland Oil, 14,152 barrels	
5/16/96	Received oil from Wickland Oil, 78,662 barrels	
5/18/96	Pumped oil from Hercules to Wickland Oil, 44,446 barrels	
5/19/96	Pumped oil from Hercules to Wickland Oil, 49,005 barrels	
5/29/96	Received oil from Wickland Oil to Hercules, 7640 barrels	
5/30/96	Received oil from Wickland Oil to Hercules, 38,265 barrels	
5/31/96	Received oil from Wickland Oil to Hercules, 15,879 barrels	
6/1/96	Received oil from Wickland Oil to Hercules, 45,606 barrels	
6/2/96	Received oil from Wickland Oil to Hercules, 56,557 barrels	
6/3/96	Received oil from Wickland Oil to Hercules, 13,103 barrels	
7/23/96	Pumped oil from Hercules to Wickland Oil, 21,705 barrels	
7/24/96	Pumped oil from Hercules to Wickland Oil, 58,799 barrels	
7/25/96	Pumped oil from Hercules to Wickland Oil, 39,155 barrels	
7/26/96	Pumped oil from Hercules to Wickland Oil, 14,875 barrels	
7/27/96	Pumped oil from Hercules to Wickland Oil, 62,186 barrels	
7/28/96	Pumped oil from Hercules to Wickland Oil, 59474 barrels	
7/29/96	Pumped oil from Hercules to Wickland Oil, 50,367 barrels	
7/30/96	Pumped oil from Hercules to Wickland Oil, 50,886 barrels	
7/31/96	Pumped oil from Hercules to Wickland Oil, 51,004 barrels	
8/1/96	Pumped oil from Hercules to Wickland Oil, 24,517 barrels	
5/27/98	Installed pigs and pushed oil (cutter stock) with Nitrogen from Hercules to	
	CCPP, approximately 11390 barrels	
5/28/98	Capped pipeline in two places in Martinez for AmTrack Station	
12/15/98	Filled Hercules to Richmond pipeline with water for a hydro test	

<sup>&</sup>lt;sup>2</sup> Partially-refined oil with viscosity characteristics similar to fuel oil. It was standard practice to follow each shipment of fuel or catfeed oil with cutter stock to clear the pipeline of the heavier oil.

#### **APPENDIX E**

CONFIRMATION CORRESPONDENCE RECEIVED ON THE DRAFT MND



#### STATE OF CALIFORNIA

#### Governor's Office of Planning and Research State Clearinghouse and Planning Unit



Jan Boel Acting Director

January 10, 2005

Billie C. Blanchard Public Utilities Commission Energy Division c/o Environmental Science Association 505 Van Ness Avenue, 4th Floor San Francisco, CA 94102-3298

Subject: Pacific Gas and Electric Company's Richmond-to-Pittsburg Pipeline Divestiture SCH#: 2001102139

Dear Billie C. Blanchard:

The State Clearinghouse submitted the above named Negative Declaration to selected state agencies for review. On the enclosed Document Details Report please note that the Clearinghouse has listed the state agencies that reviewed your document. The review period closed on January 7, 2005, and the comments from the responding agency (ies) is (are) enclosed. If this comment package is not in order, please notify the State Clearinghouse immediately. Please refer to the project's ten-digit State Clearinghouse number in future correspondence so that we may respond promptly.

Please note that Section 21104(c) of the California Public Resources Code states that:

"A responsible or other public agency shall only make substantive comments regarding those activities involved in a project which are within an area of expertise of the agency or which are required to be carried out or approved by the agency. Those comments shall be supported by specific documentation."

These comments are forwarded for use in preparing your final environmental document. Should you need more information or clarification of the enclosed comments, we recommend that you contact the commenting agency directly.

This letter acknowledges that you have complied with the State Clearinghouse review requirements for draft environmental documents, pursuant to the California Environmental Quality Act. Please contact the State Clearinghouse at (916) 445-0613 if you have any questions regarding the environmental review process.

Terry Roberts

Director, State Clearinghouse

Enclosures

cc: Resources Agency

#### **Document Details Report** State Clearinghouse Data Base

SCH#

2001102139

Project Title

Pacific Gas and Electric Company's Richmond-to-Pittsburg Pipeline Divestiture

Lead Agency

**Public Utilities Commission** 

Type

Negative Declaration Neg

Description

PG&E is seeking authority, through submittal of a Section 851 Application to the California Public Utilities Commission (CPUC), to sell its heated Richmond to Pittsburg Fuel Oil Pipeline to a new owner, the San Pablo Bay Pipeline Company (SPBPC), currently a subsidiary of ConocoPhillips Company. In a separate application common carrier pipeline corporation. The proposed sale would transfer ownership of PG&E's Hercules Pump Station (the "Pump Station") and its associated 44.2 acres of property.

#### Lead Agency Contact

Billie C. Blanchard Name

Agency

Public Utilities Commission Energy Division

(415) 703-2608 Phone

Fax

email

Address

c/o Environmental Science Association

505-Van Ness Avenue, 4th Floor

San Francisco City

Zip 94102-3298 State CA

#### **Project Location**

Contra Costa County

City

Richmond, Pittsburg, Hercules, Martinez

Region

**Cross Streets** 

Parcel No.

Township

Range

Section

Base

#### Proximity to:

1-80, 1-580, 1-680 Highways Airports

Railways

UPRR

Waterways

Schools Land Use San Francisco Bay and San Pablo Creek

The Pipeline is located primarily underground in Contra Costa County and primarily follows the San Francisco Bay Shoreline between the cities of Richmond and Pittsburg. The land uses traversed by the Pipeline are primarily characterized as urban; however, portions of the Pipeline cross open space/parklands.

#### Project Issues

Aesthetic/Visual; Agricultural Land; Air Quality; Archaeologic-Historic; Cumulative Effects; Flood Plain/Flooding; Forest Land/Fire Hazard; Geologic/Seismic; Landuse; Minerals; Noise; Public Services; Schools/Universities; Septic System; Sewer Capacity; Soil Erosion/Compaction/Grading; Solid Waste; Toxic/Hazardous; Traffic/Circulation; Vegetation; Water Quality; Water Supply; Wetland/Riparian; Wildlife

#### Reviewing Agencies

Resources Agency; Regional Water Quality Control Board, Region 2; Department of Parks and Recreation; Native American Heritage Commission; Department of Health Services; Office of Historic Preservation; Department of Forestry and Fire Protection; Department of Fish and Game, Region 3; Department of Water Resources; Caltrans, District 4; Department of Boating and Waterways; San Francisco Bay Conservation and Development Commission; Air Resources Board, Major Industrial Projects; Department of Toxic Substances Control

Date Received

11/24/2004

Start of Review 11/24/2004

End of Review 01/07/2005

Note: Blanks in data fields result from insufficient information provided by lead agency.

#### PUBLIC UTILITIES COMMISSION 505 VAN NESS AVENUE SAN FRANCISCO, CA 94102-3298



To:

**Interested Parties** 

From:

Billie Blanchard, Environmental Project Manager

Subject:

NOTICE OF INTENT TO ADOPT A MITIGATED NEGATIVE DECLARATION - Pacific Gas and

Electric Company's Richmond-to-Pittsburg Pipeline Divestiture (CPUC Application Numbers A,00-

05-035 and A.00-12-008)

Date:

November 24, 2004

Pacific Gas and Electric Company (PG&E)'s Application (No. A.00-05-035) seeks authority, pursuant to Section 851 of the Public Utilities Code from the California Public Utilities Commission (CPUC), to sell its heated Richmond-to-Pittsburg Fuel Oil Pipeline to a new owner, the San Pablo Bay Pipeline Company (SPBPC), currently a subsidiary of ConocoPhillips Corporation. In a separate application (No. A.00-12-008) (also analyzed as part of this project), SPBPC seeks authority from the CPUC under Sections 216 and 228 of the Public Utilities Code to own and operate the Pipeline as a common carrier pipeline corporation and to amend the Certificate of Public Convenience and Necessity (CPCN) to restrict the products that could be transported in the Pipeline to crude oil, black oils, and refined petroleum products.

The proposed sale would transfer ownership of PG&E's Hercules Pump station and its 44.2 acres of property, located in the city of Hercules, and the Pipeline from its point of origin in Castro Street in the city of Richmond to the Mirant Pittsburg Power Plant in the city of Pittsburg. SPBPC would abandon the Pump Station and remove it from public utility service. Any demolition, remediation, and future uses of the Pump Station property will be subject to a separate environmental review by the City of Hercules.

The Draft Mitigated Negative Declaration (Draft MND) for the project analyzes the potential impacts to the environment that would result from PG&E's sale of the Assets. The focus of the Draft MND analysis is on the potential environmental impacts associated with SPBPC's future operation and maintenance of the Pipeline and the construction of a 5,500-foot replacement pipeline segment to replace a missing 4,000-foot pipeline section along the Martinez, California shoreline.

The Draft MND for the project was released for public review on November 24, 2004. The Draft MND will be available for review at the repositories listed on the reverse side of this notice, and on the project website as listed at the bottom of this notice. Copies of the Draft MND may be requested by telephone at (415) 962-8446 or by e-mail at pgedivest@esassoc.com.

Written comments on the Draft MND must be postmarked or received by fax or e-mail no later than <u>December 27</u>, <u>2004</u>. Please be sure to include your name, address, and telephone number. Written comments on the <u>Draft MND</u> should be sent to:

Richmond-to-Pittsburg Pipeline Divestiture

c/o Environmental Science Associates 225 Bush Street, Suite 1700 San Francisco, CA 94104 Attn: Heidi Vonblum

Fax: (415) 896-0332 E-mail: pgedivest@esassoc.com

