APPENDIX B.3

CULTURAL RESOURCES INFORMATION



25 July 2007

5090 North Fruit Avenue Suite 101 Fresno, CA 93711-3064 (559) 229-1856 FAX (559) 229-2019

Native American Heritage Commission Attn: Dave Singleton 915 Capitol Mall, Room 364 Sacramento, CA 95814

RE: Gill Ranch Gas Storage Initial Assessment Project, Mendota, Fresno County, California.

Dear Mr. Singleton:

Applied Earthworks, Inc. (Æ) is currently assisting NW Natural (NWN) with the Gill Ranch Gas Storage project in Fresno County, California. On behalf of NWN, we are conducting Native American consultation and performing other cultural resources management tasks in support of a Phase I Initial Assessment of the project area. The project is subject to the requirements of the California Environmental Quality Act.

Æ formally requests that you review the Sacred Lands Inventory Files for sacred or sensitive areas that may be within or near the project area. The project lies approximately 20 miles west of Fresno, near the town of Mendota, California. It consists of a gas field along the northern bank of the San Joaquin River, primarily in Madera County, and two proposed pipeline routes that extend from the gas field approximately 20 miles west to a PG&E substation. The project area can be found within the Gravelly Ford, Mendota Dam, Coit Ranch, Tranquility, Chaney Ranch, and Chounet Ranch USGS 7.5' quadrangles. The gas field and proposed pipeline routes are indicated on the attached map.

Additionally, we request the names and contact information of the Native American representatives in the project vicinity in order to provide those individuals with information regarding the project. Thank you for your assistance. Please do not hesitate to contact me if you have questions or require further information (559-229-1856, ext. 18). Please FAX the results to us at (559) 229-2019.

Many Gali

Mary Baloian, Ph.D. Project Manager

STATE OF CALIFORNIA

Web Site <u>www.nahc.ca.gov</u> e-mail: ds_nahc@pecbell.net

NATIVE AMERICAN HERITAGE COMMISSION 915 CAPITOL MALL, ROOM 364 SACRAMENTO, CA 95814 (916) 653-6251 Fax (916) 657-6390



Amold Schwarzenegger, Governor

August 3, 2007

Mary Bałoian Earth Works 5090 North Fruit Avenue Fresno, CA 93711

Sent by Fax: 559-229-2019 Number of pages: 2

Re: Proposed Gill Ranch Gas Storage, Fresno County

Dear Ms. Baloian:

The Native American Heritage Commission was able to perform a record search of its Sacred Lands File (SLF) for the affected project area. The SLF failed to indicate the presence of Native American cultural resources in the immediate project area. The absence of specific site information in the Sacred Lands File does not guarantee the absence of cultural resources in any 'area of potential effect (APE).'

Early consultation with Native American tribes in your area is the best way to avoid unanticipated discoveries once a project is underway. Enclosed are the nearest tribes that may have knowledge of cultural resources in the project area. A List of Native American contacts are attached to assist you. The Commission makes no recommendation of a single individual or group over another. It is advisable to contact the person listed; if they cannot supply you with specific information about the impact on cultural resources, they may be able to refer you to another tribe or person knowledgeable of the cultural resources in or near the affected project area (APE).

Lack of surface evidence of archeological resources does not preclude the existence of archeological resources. Lead agencies should consider avoidance, as defined in Section 15370 of the California Environmental Quality Act (CEQA) when significant cultural resources could be affected by a project. Also, Public Resources Code Section 5097.98 and Health & Safety Code Section 7050.5 provide for provisions for accidentally discovered archeological resources during construction and mandate the processes to be followed in the event of an accidental discovery of any human remains in a project location other than a 'dedicated cemetery. Discussion of these should be included in your environmental documents, as appropriate.

If you have any questions about this response to your request, please do not hesitate to contact me at (916) 653-6251.

Sincerely ave Singleton **Program Analyst**

Attachment: Native American Contact List

NAHC

Ø002/003

Native American Contacts Fresno County August 2, 2007

Big Sandy Rancheria of Mono Indians Connie Lewis, Chairperson P.O. Box 337 / 7302 Rancheria Western Mono Auberry , CA 93602 cl@bigsandyrancheria.com (559) 855-4003 (559) 855-4129 Fax

North Fork Mono Tribe Ron Goode, Chairperson 13396 Tollhouse Road Mono Clovis , CA 93619 eagleye@cuip.net (559) 299-3729 Home Dumna Wo-Wah Tribal Goverment Keith F. Turner, Tribal Contact P.O. Box 306 Dumna/Foothill Auberry , CA 93602 Mono (559) 855-3128 Home (559) 696-0191 (Cell)

Table Mountain RancheriaJohn Goodfellow, Environmental CoordinatorP.O. Box 410YokutsFriant, CA 93626-0177(559) 822-2587(559) 822-2693 FAX

Santa Rosa Rancheria Clarence Atwell, Chairperson P.O. Box 8 Tache Lemoore, CA 93245 Tachi (559) 924-1278 Yokut (559) 924-3583 Fax

Table Mountain RancheriaLee Ann Walker Grant, ChairpersonP.O. Box 410YokutsFriant, CA 93626-0177(559) 822-2587(559) 822-2693 FAX

Kenneth Woodrow 1179 Rock Haven Ct.

Salinas , CA 93906 831-443-9702 Foothill Yokuts Mono

Chaushiha Tribe Jerry Brown 10553 N. Rice Road Fresno , CA 93720 559-434-3160

North Valley Yokuts

This list is current only as of the date of this document.

Distribution of this list does not relieve any person of statutory responsibility as defined in Section 7050.5 of the Health and Safety Code, Section 5097.98 of the Public Resources Code and Section 5097.98 of the Public Resources Code.

This list is only applicable for contacting local Native American with regard to cultural resources for the proposed GIR Ranch Gas Storage Project near the town of Mendota; Fresho County, California for which a Sacred Lands File search request was made.

.

Native American Contacts Fresno County August 2, 2007

Carol Bill - Tribal Administrator Cold Springs Rancheria of Mono Indians P.O. Box 209 Mono Tollhouse , CA 93667 (559) 855-5043 (559) 855-4445 - FAX coldsprgstribe@netpt

This list is current only as of the date of this document.

Distribution of this list does not relieve any person of statutory responsibility as defined in Section 7050.5 of the Hasith and Safety Code, Section 5097.94 of the Public Resources Code and Section 5097.98 of the Public Resources Code.

This list is only applicable for contacting local Native American with regard to cultural resources for the proposed Gill Ranch Gas Storage Project near the town of Mendota; Fresno County, California for which a Sacred Lands File search request was made.



19 November 2007

Santa Rosa Rancheria Clarence Atwell, Chairperson P.O. Box 8 Lemoore, CA 93245

RE: Gill Ranch Gas Storage Environmental Assessment Project, Mendota, Fresno County, California.

Dear Mr. Atwell:

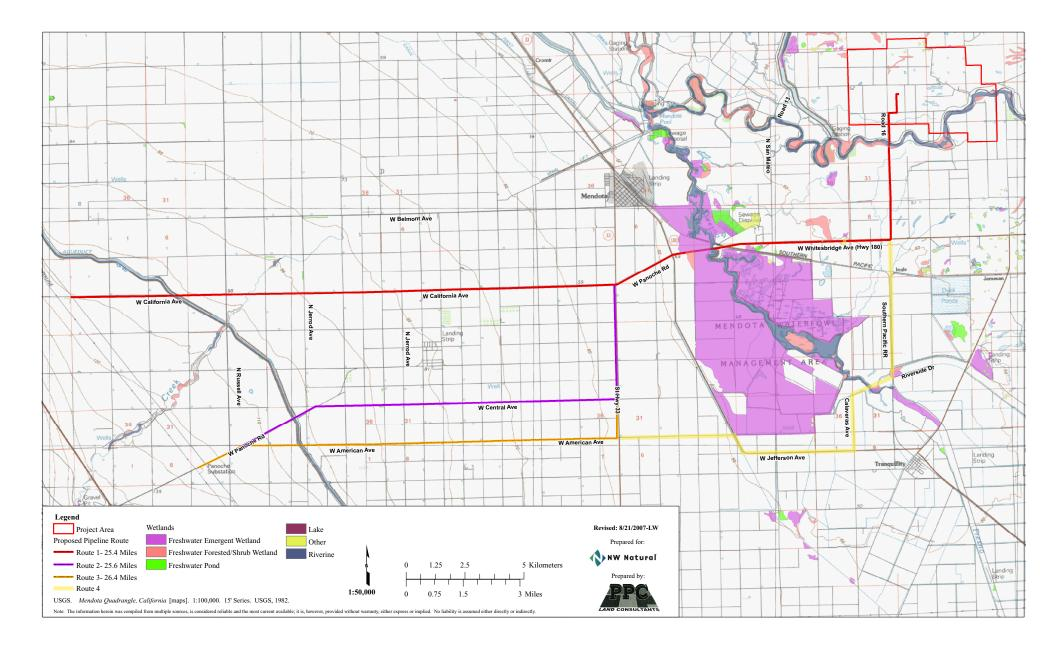
Applied Earthworks, Inc. (\mathbf{E}) is currently assisting NW Natural (NWN) with the Gill Ranch Gas Storage project in Fresno County, California. On behalf of NWN, we are conducting Native American consultation and a cultural resources survey in support of an environmental assessment of the project area. The Native American Heritage Commission has provided your name as a person who may have knowledge of cultural resources in the study area. This is why we are contacting you at this time.

The project lies approximately 20 miles west of Fresno, near the town of Mendota, California. It consists of a gas field along the northern bank of the San Joaquin River, primarily in Madera County, and four pipeline route options that extend from the gas field approximately 25 miles west to a PG&E substation. The project area can be found within the Gravelly Ford, Mendota Dam, Coit Ranch, Tranquility, Chaney Ranch, and Chounet Ranch USGS 7.5' quadrangles. The gas field and proposed pipeline route options are indicated on the attached map.

If you have and are willing to share information on any cultural resources (e.g., former village sites, traditional food gathering places, sacred sites, etc.) within the project area, please contact me by mail (see address above), email (<u>mbaloian@appliedearthworks.com</u>), or by phone (559-229-1856). I would be most grateful for any information you might provide. Be assured that any locations of archaeological sites, cemeteries, or sacred places will be treated confidentially, as required by law, and not disclosed in any document available to the general public. Additional information about the project is available on the project website at <u>www.gillranchstorage.com</u>. Thank you for your assistance.

Many Balaim

Mary Baloian, Ph.D. Project Manager





5090 North Fruit Avenue Suite 101 Fresno, CA 93711-3064 (559) 229-1856 FAX (559) 229-2019

6 June 2008

Native American Heritage Commission Attn: Dave Singleton 915 Capitol Mall, Room 364 Sacramento, CA 95814

RE: Gill Ranch Gas Storage Project, Mendota, Fresno County, California.

Dear Mr. Singleton:

Applied Earthworks, Inc. (**E**) is currently assisting NW Natural (NWN) with the Gill Ranch Gas Storage project in Fresno County, California. On behalf of NWN, we are conducting Native American consultation and performing other cultural resources management tasks in support of an Environmental Assessment of the project area. The project is subject to the requirements of the California Environmental Quality Act.

E first contacted you regarding this project 25 July 2007. At that time we sent you a map of the project area and formally requested that you review the Sacred Lands Inventory Files for sacred or sensitive areas that may be within or near the project area, as well as provide us names and contact information of the Native American representatives in the project vicinity so that we could provide these individuals with information regarding the project. You promptly responded to our request in a letter dated 3 August 2007.

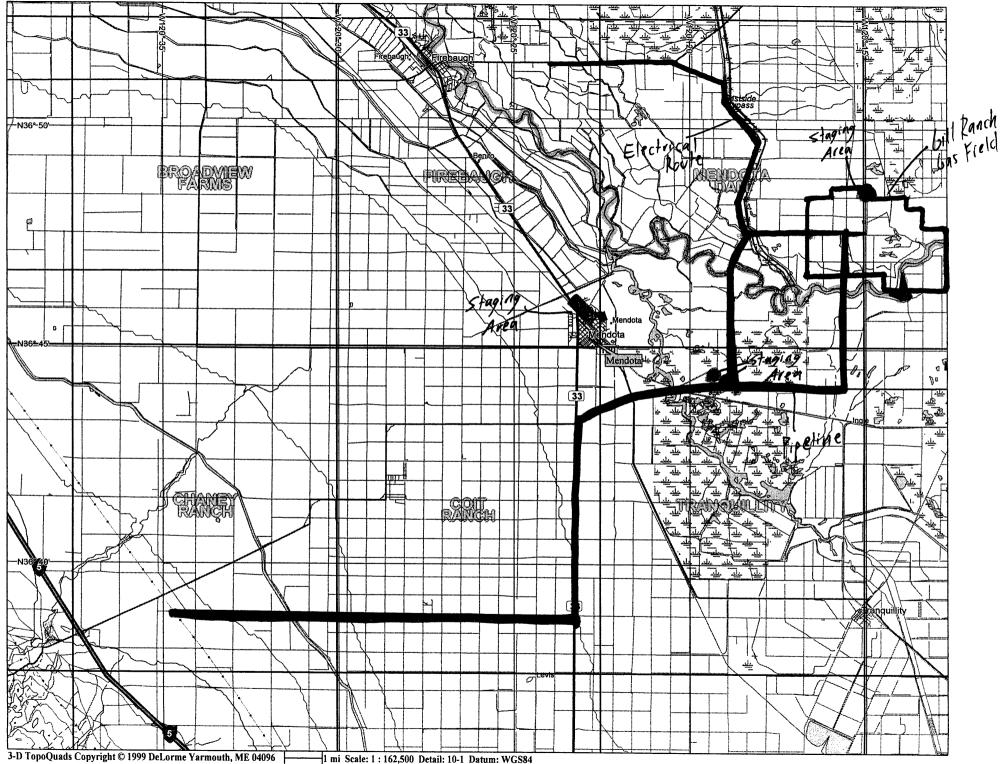
Since that time, however, the project area has been modified and new area has been added. Because of these changes we request that you review the Sacred Lands Inventory Files once more for sacred or sensitive areas that may be within or near the project area. Also, if there are additional Native American representatives who should be contacted regarding the project, other than those provided in your letter dated 3 August 2007, please give us their names and contact information.

The project lies approximately 20 miles west of Fresno, near the town of Mendota, California. It consists of a gas storage field along the northern bank of the San Joaquin River, primarily in Madera County, a proposed pipeline routes that extends from the gas field approximately 20 miles west to a PG&E substation, and an electrical transmission line that extends approximately 10 miles northwest of the gas storage field. The project area can be found within the Gravelly Ford, Mendota Dam, Coit Ranch, Tranquility, Chaney Ranch, and Firebau USGS 7.5' quadrangles. The gas field and proposed pipeline and transmission routes are indicated on the attached map.

Thank you for your assistance. Please do not hesitate to contact me if you have questions or require further information (559-229-1856, ext. 18). Please FAX the results to us at (559) 229-2019.

Many Balaim

Mary Baloian, Ph.D. Project Manager



STATE OF CALIFORNIA

NATIVE AMERICAN HERITAGE COMMISSION 915 CAPITOL MALL, ROOM 354 SACRAMENTO, CA 95914 (916) 653-6251 Fax (916) 657-5390 Web Site www.nshc.ca.gov e-mail: de_nahc@pacbell.net

Arnold Schwarzensoger, Governor



June 16, 2008

Mary Baloian, Ph.D. Applied EarthWorks, Inc. 1391 West Shaw Avenue, Suite C Fresno, CA 93711

Sent by Fax: 559-229-2019 Number of pages: 2

Re: Proposed Gill Ranch Gas Storage Project, Mendota, Fresno County

Dear Ms. Baloian:

The Native American Heritage Commission was able to perform a record search of its Sacred Lands File (SLF) for the affected project area. The SLF failed to indicate the presence of Native American cultural resources in the immediate project area. The absence of specific site information in the Sacred Lands File does not guarantee the absence of cultural resources in any 'area of potential effect (APE).'

Early consultation with Native American tribes in your area is the best way to avoid unanticipated discoveries once a project is underway. Enclosed are the nearest tribes that may have knowledge of cultural resources in the project area. A List of Native American contacts are attached to assist you. The Commission makes no recommendation of a single individual or group over another. It is advisable to contact the person listed; if they cannot supply you with specific information about the impact on cultural resources, they may be able to refer you to another tribe or person knowledgeable of the cultural resources in or near the affected project area (APE).

Lack of surface evidence of archeological resources does not preclude the existence of archeological resources. Lead agencies should consider avoidance, as defined in Section 15370 of the California Environmental Quality Act (CEQA) when significant cultural resources could be affected by a project. Also, Public Resources Code Section 5097.98 and Health & Safety Code Section 7050.5 provide for provisions for accidentally discovered archeological resources during construction and mandate the processes to be followed in the event of an accidental discovery of any human remains in a project location other than a 'dedicated cemetery. Discussion of these should be included in your environmental documents, as appropriate.

If you have any questions about this response to your request, please do not hesitate to contact me at (916) 653-6251.

Sindereiv ave Singletor Program Analyst

Attachment: Native American Contact List

7 5390 NAHC Native American Contacts

Fresno and Madera Counties June 13, 2008

Big Sandy Rancheria of Mono Indians Connie Lewis, Chairperson P.O. Box 337 / 7302 Rancheria Western Mono Auberry , CA 93602 cl@bigsandyrancheria.com (559) 855-4003 (559) 855-4129 Fax

North Fork Mono Tribe Ron Goode, Chairperson 13396 Tollhouse Road Mono Clovis , CA 93619 eagleye@cuip.net (559) 299-3729 Home Choinumni Tribe; Choinumni/Mono Lorrie Planas 2736 Palo Alto Choinumni Clovis , CA 93611 Mono

Kings River Choinumni Farm Tribe John Davis, Chairman 1051 Brookside Drive Foothill Yokuts Clovis , CA ⁹³⁶¹¹ Choinumni 559-324-9908

Santa Rosa Rancheria Clarence Atwell, Chairperson P.O. Box 8 Tache Lemoore, CA 93245 Tachi (559) 924-1278 Yokut (559) 924-3583 Fax

Table Mountain RancheriaLee Ann Walker Grant, ChairpersonP.O. Box 410YokutsFriant, CA 93626-0177(559) 822-2587(559) 822-2693 FAX

Kenneth Woodrow 1179 Rock Haven Ct. Salinas , CA 93906 831-443-9702

Foothill Yokuts Mono

Dumna Tribał Government Jim Redmoon - Cultural Resources Representative 1305 E. Sussex Way Dumna/Foothill Fresno , CA 93704 Choinumni 559-241-0226

This list is current only as of the date of this document.

Distribution of this list does not relieve any person of statutory responsibility as defined in Section 7050.5 of the Health and Safety Code, Section 5097.98 of the Public Resources Code and Section 5097.98 of the Public Resources Code.

This list is only applicable for contacting local Native Americans with regard to cultural resources for the propose Gill Ranch Gas Storage Project located in Fresno and Madera counties, California, along the banks of the San Joaquin River, for which a Sacrad Lands File saarch and Native American Critacts list were requested. 7 5390 NAHC Native American Contacts Fresno and Madera Counties June 13, 2008

Chaushiha Tribe Jerry Brown 10553 N. Rice Road North Valley Yokuts Fresno , CA 93720 559-434-3160

Carol Bill - Tribal Administrator Cold Springs Rancheria of Mono Indians P.O. Box 209 Mono Tollhouse , CA 93667 coldsprgstribe@netpt (559) 855-5043

(559) 855-4445 - FAX

This list is current only as of the date of this document.

Distribution of this liat does not relieve any person of statutory responsibility as defined in Section 7050.5 of the Haelth and Safety Code, Section 5097.94 of the Public Resources Code and Section 5097.98 of the Public Resources Code.

This list is only applicable for contacting local Native Americans with regard to cultural resources for the propose Gill Ranch Gas Storage Project located in Fresno and Madera counties, California, along the banks of the San Joaquin River, for which a Sacred Lands File search and Native American Critacts list were requested.



20 June 2008

Choinumni Tribe Lorrie Planas 2736 Palo Alto Clovis, CA 93611

RE: Gill Ranch Gas Storage Project, Mendota, Fresno County, California.

Dear Ms. Planas:


Applied Earthworks, Inc. (Æ) is currently assisting NW Natural (NWN) with the Gill Ranch Gas Storage project in Fresno County, California. On behalf of NWN, we are conducting Native American consultation and a cultural resources survey in support of an environmental assessment of the project area. The Native American Heritage Commission has provided your name as a person who may have knowledge of cultural resources in the study area. This is why we are contacting you at this time.

The project lies approximately 20 miles west of Fresno, near the town of Mendota, California. It consists of a gas field along the San Joaquin River, primarily in Madera County, a pipeline transmission route that extends from the gas field approximately 25 miles west to a PG&E substation, an electrical transmission line that extends approximately 10 miles northwest of the gas storage field, and four staging areas. The project area can be found within the Coit Ranch, Chaney Ranch, Firebaugh, Gravelly Ford, Mendota Dam, and Tranquility USGS 7.5' quadrangles. The gas field, proposed pipeline and electrical routes, and staging areas are indicated on the attached map.

If you have and are willing to share information on any cultural resources (e.g., former village sites, traditional food gathering places, sacred sites, etc.) within the project area, please contact me by mail (see address above), email (<u>mbaloian@appliedearthworks.com</u>), or by phone (559-229-1856). I would be most grateful for any information you might provide. Be assured that any locations of archaeological sites, cemeteries, or sacred places will be treated confidentially, as required by law, and not disclosed in any document available to the general public. Additional information about the project is available on the project website at <u>www.gillranchstorage.com</u>. Thank you for your assistance.

Many Balaim

Mary Baloian, Ph.D. Project Manager





COLD SPRINGS RANCHERIA Environmental Department

P.O. Box 209 32535 Sycamore Road Tollhouse, California 93667 Bus. (559) 855-4443 Fax (559) 855-4253

November 26, 2007

Ms. Mary Baloin Earth Works Project Manager 5090 North Fruit Avenue, Suite 101 Fresno, CA 93711

RE: Gill Ranch Gas Storage Environmental Assessment Project, Mendota, Fresno Co., CA

Dear Mary Baloin,

There is of concern on aboriginal areas of gathering near rivers, for instances of campsites, for instance, formation of camp-pits, so please send us some ground photos. Also on the old construction of roads and dams, is there any data on prior construction.

Please send the tribe more input on handling the pipeline over or under the rivers, and also emergency responses of environment to local plant life on disasters of gas leaks n/above grounds. Should you have any questions or concerns, please contact Eric Smith, Environmental Assistant at (559) 855-5043.

Robert Marquez Vice-Chairman Cold Springs Rancheria