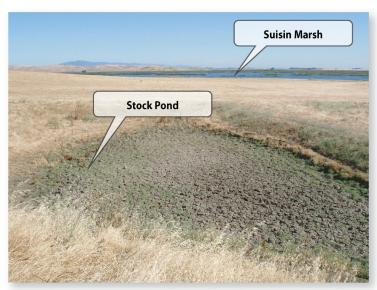




Compressor Station Access Road (Photo Looking East)



Stock Pond Located in the Kirby Hills Just West of the Compressor Station



Proposed Station Site (Photo Looking East Towards Shiloh Road)



Compressor Station Site and Flow Line (Photo Looking West)



Representative Photographs of the Compressor Station Site Area

Kirby Hills Natural Gas Storage Facility

Figure B-8

Source: LGS, 2005