

Figure 4.3.1-2. Aerial Photographs (1 of 6) Proposed Lake Switchyard and Vicinity Source: Natural Resource Conservation Service

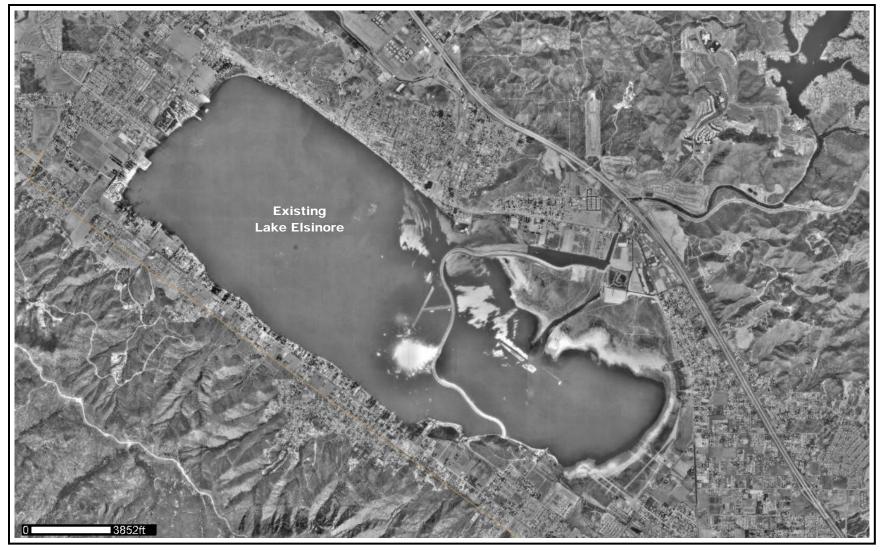


Figure 4.3.1-2. Aerial Photographs (2 of 6) Proposed LEAPS Lower Reservoir (Lake Elsinore) and Vicinity



Figure 4.3.1-2. Aerial Photographs (3 of 6) Proposed Santa Rosa Substation and LEAPS Powerhouse and Vicinity




Figure 4.3.1-2. Aerial Photographs (4 of 6) Proposed Decker Canyon Reservoir and Vicinity

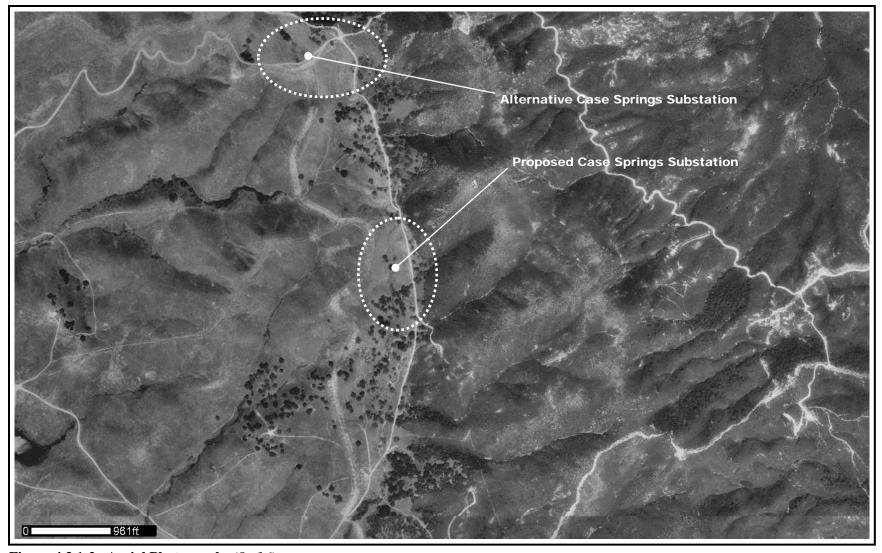


Figure 4.3.1-2. Aerial Photographs (5 of 6)
Proposed and Alternative Case Springs Substation and Vicinity

LEAPS TE/VS Interconnect









Figure 4.3.1-2. Aerial Photographs (6 of 6) Talgega, Escondido, Serrano, and Valley Substations and Vicinities Sources: SDG&E and Google Earth