

The EDR Radius Map with GeoCheck®

San Diego Community Power Project Santee Lakes Boulevard Santee, CA 92071

Inquiry Number: 2057603.7s

October 22, 2007

The Standard in Environmental Risk Information

440 Wheelers Farms Road Milford, Connecticut 06461

Nationwide Customer Service

Telephone: 1-800-352-0050 Fax: 1-800-231-6802 Internet: www.edrnet.com

TABLE OF CONTENTS

SECTION	PAGE
Executive Summary	ES1
Overview Map	2
Detail Map.	 3
Map Findings Summary.	4
Map Findings	6
Orphan Summary	
Government Records Searched/Data Currency Tracking	GR-1
GEOCHECK ADDENDUM	•
Physical Setting Source Addendum	A-1
Physical Setting Source Summary	A-2
Physical Setting Source Map	A-7
Physical Setting Source Map Findings	A-8
Physical Setting Source Records Searched	A-9
Orphan Details	OD-1

Thank you for your business.Please contact EDR at 1-800-352-0050 with any questions or comments.

Disclaimer - Copyright and Trademark Notice

This Report contains certain information obtained from a variety of public and other sources reasonably available to Environmental Data Resources, Inc. It cannot be concluded from this Report that coverage information for the target and surrounding properties does not exist from other sources. NO WARRANTY EXPRESSED OR IMPLIED, IS MADE WHATSOEVER IN CONNECTION WITH THIS REPORT. ENVIRONMENTAL DATA RESOURCES, INC. SPECIFICALLY DISCLAIMS THE MAKING OF ANY SUCH WARRANTIES, INCLUDING WITHOUT LIMITATION, MERCHANTABILITY OR FITNESS FOR A PARTICULAR USE OR PURPOSE. ALL RISK IS ASSUMED BY THE USER. IN NO EVENT SHALL ENVIRONMENTAL DATA RESOURCES, INC. BE LIABLE TO ANYONE, WHETHER ARISING OUT OF ERRORS OR OMISSIONS, NEGLIGENCE, ACCIDENT OR ANY OTHER CAUSE, FOR ANY LOSS OF DAMAGE, INCLUDING, WITHOUT LIMITATION, SPECIAL, INCIDENTAL, CONSEQUENTIAL, OR EXEMPLARY DAMAGES. ANY LIABILITY ON THE PART OF ENVIRONMENTAL DATA RESOURCES, INC. IS STRICTLY LIMITED TO A REFUND OF THE AMOUNT PAID FOR THIS REPORT. Purchaser accepts this Report "AS IS". Any analyses, estimates, ratings, environmental risk levels or risk codes provided in this Report are provided for illustrative purposes only, and are not intended to provide, nor should they be interpreted as providing any facts regarding, or prediction or forecast of, any environmental risk for any property. Only a Phase I Environmental Site Assessment performed by an environmental professional can provide information regarding the environmental risk for any property. Additionally, the information provided in this Report is not to be construed as legal advice.

Copyright 2007 by Environmental Data Resources, Inc. All rights reserved. Reproduction in any media or format, in whole or in part, of any report or map of Environmental Data Resources, Inc., or its affiliates, is prohibited without prior written permission.

EDR and its logos (including Sanborn and Sanborn Map) are trademarks of Environmental Data Resources, Inc. or its affiliates. All other trademarks used herein are the property of their respective owners.

A search of available environmental records was conducted by Environmental Data Resources, Inc (EDR). The report was designed to assist parties seeking to meet the search requirements of EPA's Standards and Practices for All Appropriate Inquiries (40 CFR Part 312), the ASTM Standard Practice for Environmental Site Assessments (E 1527-05) or custom requirements developed for the evaluation of environmental risk associated with a parcel of real estate.

TARGET PROPERTY INFORMATION

ADDRESS

SANTEE LAKES BOULEVARD SANTEE, CA 92071

COORDINATES

Latitude (North): 32.879500 - 32° 52' 46.2" Longitude (West): 117.006200 - 117° 0' 22.3"

Universal Tranverse Mercator: Zone 11 UTM X (Meters): 499420.0 UTM Y (Meters): 3637737.8

Elevation: 508 ft. above sea level

USGS TOPOGRAPHIC MAP ASSOCIATED WITH TARGET PROPERTY

Target Property Map: 32117-H1 POWAY, CA

Most Recent Revision: 1975

East Map: 32116-H8 SAN VICENTE RESERVOIR, CA

Most Recent Revision: 1975

Southeast Map: 32116-G8 EL CAJON, CA

Most Recent Revision: 1975

South Map: 32117-G1 LA MESA, CA

Most Recent Revision: 1975

TARGET PROPERTY SEARCH RESULTS

The target property was not listed in any of the databases searched by EDR.

DATABASES WITH NO MAPPED SITES

No mapped sites were found in EDR's search of available ("reasonably ascertainable ") government records either on the target property or within the search radius around the target property for the following databases:

FEDERAL RECORDS

NPL..... National Priority List

Proposed NPL..... Proposed National Priority List Sites Delisted NPL...... National Priority List Deletions

NPL LIENS Federal Superfund Liens

CERC-NFRAP..... CERCLIS No Further Remedial Action Planned

CORRACTS..... Corrective Action Report

RCRA-TSDF...... Resource Conservation and Recovery Act Information RCRA-LQG..... Resource Conservation and Recovery Act Information RCRA-SQG...... Resource Conservation and Recovery Act Information

ERNS..... Emergency Response Notification System

HMIRS..... Hazardous Materials Information Reporting System

US ENG CONTROLS..... Engineering Controls Sites List US INST CONTROL...... Sites with Institutional Controls US BROWNFIELDS..... A Listing of Brownfields Sites

CONSENT..... Superfund (CERCLA) Consent Decrees

ROD...... Records Of Decision UMTRA..... Uranium Mill Tailings Sites ODI Open Dump Inventory

TRIS...... Toxic Chemical Release Inventory System

TSCA..... Toxic Substances Control Act

FTTS______FIFRA/ TSCA Tracking System - FIFRA (Federal Insecticide, Fungicide, & Rodenticide

Act)/TSCA (Toxic Substances Control Act)

SSTS..... Section 7 Tracking Systems DOT OPS..... Incident and Accident Data

ICIS..... Integrated Compliance Information System LUCIS Land Use Control Information System

US CDL..... Clandestine Drug Labs RADINFO...... Radiation Information Database LIENS 2..... CERCLA Lien Information

HIST FTTS......FIFRA/TSCA Tracking System Administrative Case Listing

PADS PCB Activity Database System MLTS..... Material Licensing Tracking System

MINES..... Mines Master Index File

FINDS..... Facility Index System/Facility Registry System

STATE AND LOCAL RECORDS

HIST Cal-Sites Database CA BOND EXP. PLAN..... Bond Expenditure Plan

SCH...... School Property Evaluation Program Toxic Pits Cleanup Act Sites SWF/LF..... Solid Waste Information System

CA WDS Waste Discharge System
WMUDS/SWAT Waste Management Unit Database
Cortese "Cortese" Hazardous Waste & Substances Sites List
SWRCY Recycler Database

LUST..... Geotracker's Leaking Underground Fuel Tank Report

CA FID UST..... Facility Inventory Database SLIC Statewide SLIC Cases UST...... Active UST Facilities

HIST UST..... Hazardous Substance Storage Container Database AST..... Aboveground Petroleum Storage Tank Facilities

LIENS Environmental Liens Listing

SWEEPS UST Listing

CHMIRS..... California Hazardous Material Incident Report System

Notify 65..... Proposition 65 Records DEED..... Deed Restriction Listing

VCP..... Voluntary Cleanup Program Properties

CLEANERS...... Cleaner Facilities

WIP..... Well Investigation Program Case List

RESPONSE...... State Response Sites HAZNET Facility and Manifest Data Emissions Inventory Data SAN DIEGO CO. SAM..... Environmental Case Listing

HAULERS...... Registered Waste Tire Haulers Listing

ENVIROSTOR..... EnviroStor Database

TRIBAL RECORDS

INDIAN RESERV..... Indian Reservations

INDIAN LUST..... Leaking Underground Storage Tanks on Indian Land

INDIAN UST...... Underground Storage Tanks on Indian Land

EDR PROPRIETARY RECORDS

Manufactured Gas Plants ... EDR Proprietary Manufactured Gas Plants

SURROUNDING SITES: SEARCH RESULTS

Surrounding sites were identified in the following databases.

Elevations have been determined from the USGS Digital Elevation Model and should be evaluated on a relative (not an absolute) basis. Relative elevation information between sites of close proximity should be field verified. Sites with an elevation equal to or higher than the target property have been differentiated below from sites with an elevation lower than the target property.

Page numbers and map identification numbers refer to the EDR Radius Map report where detailed data on individual sites can be reviewed.

Sites listed in **bold italics** are in multiple databases.

Unmappable (orphan) sites are not considered in the foregoing analysis.

FEDERAL RECORDS

DOD: Consists of federally owned or administered lands, administered by the Department of Defense, that have any area equal to or greater than 640 acres of the United States, Puerto Rico, and the U.S. Virgin Islands.

A review of the DOD list, as provided by EDR, and dated 12/31/2005 has revealed that there is 1 DOD site within approximately 1 mile of the target property.

Equal/Higher Elevation	Address	Dist / Dir	Map ID	Page
EL CENTRO NAVAL AIR FACILITY		0 - 1/8	0	6

FUDS: The Listing includes locations of Formerly Used Defense Sites Properties where the US Army Corps Of Engineers is actively working or will take necessary cleanup actions.

A review of the FUDS list, as provided by EDR, and dated 12/31/2006 has revealed that there is 1 FUDS site within approximately 1 mile of the target property.

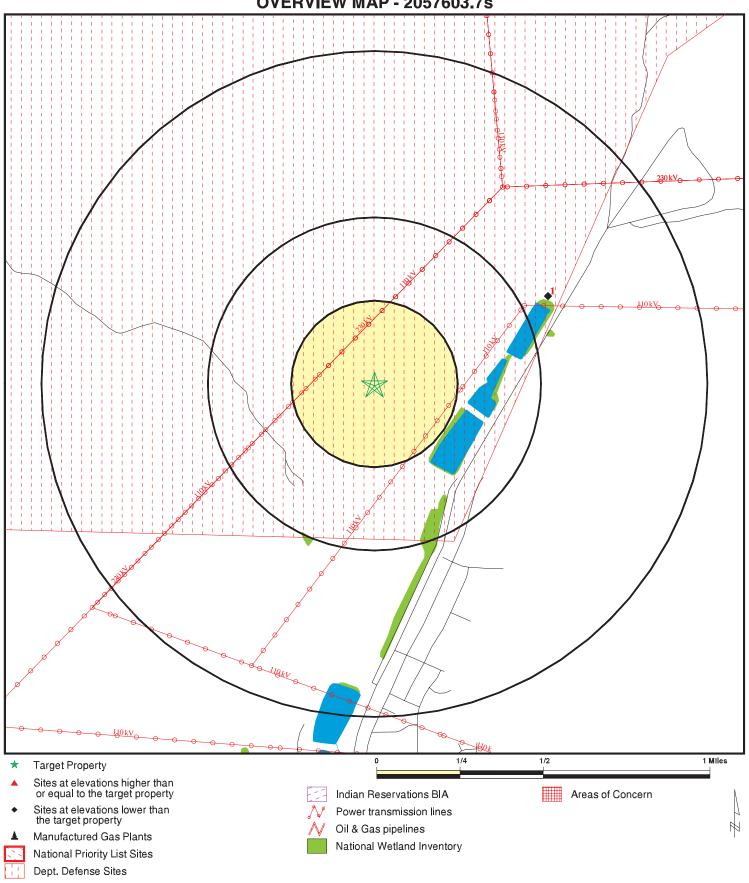
Lower Elevation	Address	Dist / Dir	Map ID	Page
MOUNT LAGUNA AF STATION		1/2 - 1 ENE	1	6

Due to poor or inadequate address information, the following sites were not mapped:

Site Name Database(s)

GILLESPIE FIELD/SAN DIEGO CNTY COMMUNITY TRANSIT SERVICE SAN DIEGO REGIONAL HHM PROGRAM SAN DIEGO CITY EAST MISSION GO San Diego Co. HMMD, SWEEPS UST Cortese HAZNET CA WDS

OVERVIEW MAP - 2057603.7s



SITE NAME: San Diego Community Power Project

ADDRESS: Santee Lakes Boulevard

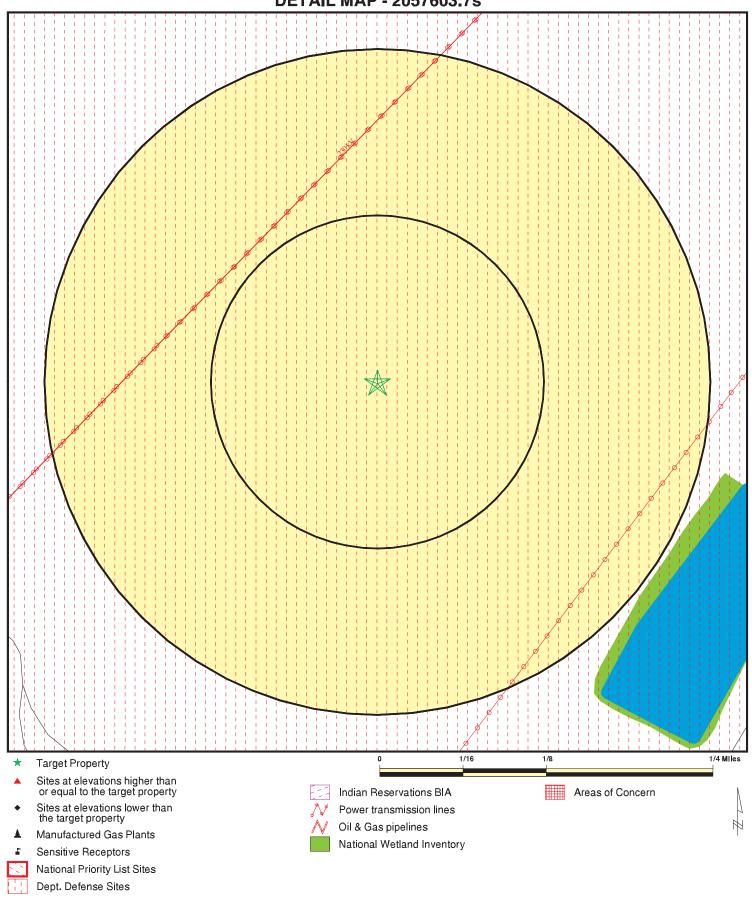
Santee CA 92071 LAT/LONG: 32.8795 / 117.0062 CLIENT: Geotechnical Co CONTACT: Aurie Patterson Geotechnical Conslt. Inc.

INQUIRY#: 2057603.7s

DATE: October 22, 2007 1:34 pm

Copyright © 2007 EDR, Inc. © 2007 Tele Atlas Rel. 07/2006.

DETAIL MAP - 2057603.7s



San Diego Community Power Project Santee Lakes Boulevard SITE NAME:

ADDRESS:

Santee CA 92071 LAT/LONG: 32.8795 / 117.0062 CLIENT: CONTACT: Geotechnical Conslt. Inc.

Aurie Patterson INQUIRY#: 2057603.7s

DATE: October 22, 2007 1:34 pm

Copyright © 2007 EDR, Inc. © 2007 Tele Atlas Rel. 07/2006.

MAP FINDINGS SUMMARY

Database	Target Property	Search Distance (Miles)	< 1/8	1/8 - 1/4	1/4 - 1/2	1/2 - 1	> 1	Total Plotted
FEDERAL RECORDS								
NPL Proposed NPL Delisted NPL NPL LIENS CERCLIS CERC-NFRAP CORRACTS RCRA TSD RCRA Lg. Quan. Gen. RCRA Sm. Quan. Gen. ERNS HMIRS US ENG CONTROLS US INST CONTROL DOD FUDS US BROWNFIELDS CONSENT ROD UMTRA ODI TRIS TSCA FTTS SSTS DOT OPS DEBRIS REGION 9 ICIS LUCIS CDL RADINFO LIENS 2 HIST FTTS PADS MLTS MINES FINDS		1.000 1.000 1.000 TP 0.500 0.500 1.000 0.250 0.250 TP TP 0.500 0.500 1.000 1.000 1.000 0.500 TP	0 0 0 R 0 0 0 0 0 0 R R 0 0 1 0 0 0 0 0	0 0 0 R 0 0 0 0 0 0 R R 0 0 0 0 0 0 0 0	0 0 0 R 0 0 0 0 R R R R 0 0 0 0 0 0 0 0	0 0 0 RR R R R R R R R R R R R R R R R	N N N N N N N N N N N N N N N N N N N	
RAATS STATE AND LOCAL RECOR	DS	TP	NR	NR	NR	NR	NR	0
Hist Cal-Sites CA Bond Exp. Plan SCH Toxic Pits State Landfill CA WDS WMUDS/SWAT		1.000 1.000 0.250 1.000 0.500 TP 0.500	0 0 0 0 0 NR 0	0 0 0 0 0 NR 0	0 0 NR 0 0 NR 0	0 NR 0 NR NR NR	NR NR NR NR NR NR	0 0 0 0 0 0

MAP FINDINGS SUMMARY

Database	Target Property	Search Distance (Miles)	< 1/8	1/8 - 1/4	1/4 - 1/2	1/2 - 1	> 1	Total Plotted
Cortese		0.500	0	0	0	NR	NR	0
SWRCY		0.500	0	0	0	NR	NR	0
LUST		0.500	0	0	0	NR	NR	0
CA FID UST		0.250	0	0	NR	NR	NR	0
SLIC		0.500	0	0	0	NR	NR	0
UST		0.250	0	0	NR	NR	NR	0
HIST UST		0.250	0	0	NR	NR	NR	0
AST		0.250	0	0	NR	NR	NR	0
LIENS		TP	NR	NR	NR	NR	NR	0
SWEEPS UST		0.250	0	0	NR	NR	NR	0
CHMIRS		TP	NR	NR	NR	NR	NR	0
Notify 65		1.000	0	0	0 0	0 NR	NR	0
DEED VCP		0.500 0.500	0 0	0 0	0	NR NR	NR NR	0 0
DRYCLEANERS		0.300	0	0	NR	NR	NR	0
WIP		0.250	0	0	NR	NR	NR	0
CDL		0.230 TP	NR	NR	NR	NR	NR	0
San Diego Co. HMMD		TP	NR	NR	NR	NR	NR	0
RESPONSE		1.000	0	0	0	0	NR	0
HAZNET		TP	NR	NR	NŘ	NŘ	NR	Ö
EMI		TP	NR	NR	NR	NR	NR	Ö
SAN DIEGO CO. SAM		0.500	0	0	0	NR	NR	0
HAULERS		TP	NR	NR	NR	NR	NR	0
ENVIROSTOR		1.000	0	0	0	0	NR	0
TRIBAL RECORDS								
INDIAN RESERV		1.000	0	0	0	0	NR	0
INDIAN LUST		0.500	0	0	0	NR	NR	0
INDIAN UST		0.250	0	0	NR	NR	NR	0
EDR PROPRIETARY RECOR	DS							
Manufactured Gas Plants		1.000	0	0	0	0	NR	0

NOTES:

TP = Target Property

NR = Not Requested at this Search Distance

Sites may be listed in more than one database

MAP FINDINGS Map ID

Direction Distance Distance (ft.)

EDR ID Number

Elevation Site Database(s) **EPA ID Number**

DOD **EL CENTRO NAVAL AIR FACILITY** DOD CUSA145303 Region N/A

EL CENTRO NAVAL AIR FACIL (County), CA

< 1/8 1 ft.

DOD:

Feature 1: Navy DOD Feature 2: Not reported Feature 3: Not reported URL: Not reported

Name 1: El Centro Naval Air Facility

Not reported Name 2: Not reported Name 3:

State: CA DOD Site: Yes

Tile name: CASAN_DIEGO

MOUNT LAGUNA AF STATION FUDS 1007372603 **ENE** N/A

CLEVELAND NAT'L FOREST, CA 1/2-1 3086 ft.

FUDS: Relative:

Federal Facility ID: CA9799F5909 Lower

FUDS #: J09CA1008

Actual: Facility Name: MOUNT LAGUNA AF STATION 463 ft. CLEVELAND NAT'L FOREST City:

State: CA EPA Region: 9

Not reported County:

Congressional District: 52

US Army District: Los Angeles District (SPL)

Fiscal Year: 2006

Telephone: 213-452-3921 NPL Status: Not Listed RAB: Not reported CTC: 93.96 Current Owner: FEDERAL; STATE Current Prog: Not reported

Future Prog: Not reported

FUDS Description Details:

The site comprises 132.44 acres. The 132.44-acre site was acquired by a special use permit dated 7 December 1949 from the U.S. Forest Service. Since the disposal of the facility, the site has not been

used by the Forest Service. In addition to the it

tem proposed for removal, the Forest Service requested removal of various buildings, an electrical distribution system, and other miscellaneous debris. These additional items are in sound condition

and are not considered unsafe. A number of the-build

dings are currently being used by the Federal Aviation Administration,

California Institute of Technology, and others.

FUDS History Details:

The Air Force used the Mount Laguna Air Force Station as a radar station from 1949 to 1981. The Air Force built facilities and installed radar and other electronic equipment to support the facility. The facility was determined to be excess to the Air r Force in 1981. The General Services Administration controlled this Map ID
Direction
Distance

Distance (ft.)
Elevation Site Datab

EDR ID Number Database(s) EPA ID Number

MOUNT LAGUNA AF STATION (Continued)

1007372603

facility until the property was transferred on 31 December 1984 to the Department of Agriculture. Custody and accountability for the site were assumed by the Department of Agricultu ure on 16 May 1985. The Department of Agriculture reassigned jurisdiction, custody, accountability, and control of the installation to the Forest Service on 30 September 1985.

ORPHAN SUMMARY

City	EDR ID	Site Name	Site Address	Zip	Database(s)
SANTEE	S105026540	COMMUNITY TRANSIT SERVICE	4656 CUYAMACA	92071	Cortese
SANTEE	S100732121	GILLESPIE FIELD/SAN DIEGO CNTY	MAGNOLIA/AIRPORT RD	92071	San Diego Co. HMMD, SWEEPS UST
SANTEE	S106105522	SAN DIEGO CITY EAST MISSION GO	15390 MISSION GORGE RD		CA WDS
SANTEE	S103986292	SAN DIEGO REGIONAL HHM PROGRAM	SANTANA HIGH SCHOOL	92071	HAZNET

To maintain currency of the following federal and state databases, EDR contacts the appropriate governmental agency on a monthly or quarterly basis, as required.

Number of Days to Update: Provides confirmation that EDR is reporting records that have been updated within 90 days from the date the government agency made the information available to the public.

FEDERAL RECORDS

NPL: National Priority List

National Priorities List (Superfund). The NPL is a subset of CERCLIS and identifies over 1,200 sites for priority cleanup under the Superfund Program. NPL sites may encompass relatively large areas. As such, EDR provides polygon coverage for over 1,000 NPL site boundaries produced by EPA's Environmental Photographic Interpretation Center (EPIC) and regional EPA offices.

Date of Government Version: 07/18/2007 Source: EPA Date Data Arrived at EDR: 08/03/2007 Telephone: N/A Date Made Active in Reports: 08/29/2007 Last EDR Contact: 07/31/2007

Number of Days to Update: 26

Next Scheduled EDR Contact: 10/29/2007 Data Release Frequency: Quarterly

NPL Site Boundaries

Sources:

EPA's Environmental Photographic Interpretation Center (EPIC)

Telephone: 202-564-7333

EPA Region 1 EPA Region 6

Telephone 617-918-1143 Telephone: 214-655-6659

EPA Region 3 EPA Region 7

Telephone 215-814-5418 Telephone: 913-551-7247

EPA Region 4 **EPA Region 8**

Telephone 404-562-8033 Telephone: 303-312-6774

EPA Region 5 EPA Region 9

Telephone 312-886-6686 Telephone: 415-947-4246

EPA Region 10

Telephone 206-553-8665

Proposed NPL: Proposed National Priority List Sites

A site that has been proposed for listing on the National Priorities List through the issuance of a proposed rule in the Federal Register. EPA then accepts public comments on the site, responds to the comments, and places on the NPL those sites that continue to meet the requirements for listing.

Date of Government Version: 08/09/2007 Source: EPA Date Data Arrived at EDR: 09/05/2007 Telephone: N/A

Date Made Active in Reports: 10/11/2007 Last EDR Contact: 08/31/2007

Number of Days to Update: 36 Next Scheduled EDR Contact: 10/29/2007 Data Release Frequency: Quarterly

DELISTED NPL: National Priority List Deletions

The National Oil and Hazardous Substances Pollution Contingency Plan (NCP) establishes the criteria that the EPA uses to delete sites from the NPL. In accordance with 40 CFR 300.425.(e), sites may be deleted from the NPL where no further response is appropriate.

Date of Government Version: 08/27/2007 Source: EPA Date Data Arrived at EDR: 08/29/2007 Telephone: N/A

Date Made Active in Reports: 10/11/2007 Last EDR Contact: 08/29/2007

Number of Days to Update: 43 Next Scheduled EDR Contact: 10/29/2007 Data Release Frequency: Quarterly

NPL LIENS: Federal Superfund Liens

Federal Superfund Liens. Under the authority granted the USEPA by CERCLA of 1980, the USEPA has the authority to file liens against real property in order to recover remedial action expenditures or when the property owner received notification of potential liability. USEPA compiles a listing of filed notices of Superfund Liens.

Date of Government Version: 10/15/1991 Date Data Arrived at EDR: 02/02/1994 Date Made Active in Reports: 03/30/1994

Number of Days to Update: 56

Source: EPA

Telephone: 202-564-4267 Last EDR Contact: 08/20/2007

Next Scheduled EDR Contact: 11/19/2007 Data Release Frequency: No Update Planned

CERCLIS: Comprehensive Environmental Response, Compensation, and Liability Information System

CERCLIS contains data on potentially hazardous waste sites that have been reported to the USEPA by states, municipalities, private companies and private persons, pursuant to Section 103 of the Comprehensive Environmental Response, Compensation, and Liability Act (CERCLA). CERCLIS contains sites which are either proposed to or on the National Priorities List (NPL) and sites which are in the screening and assessment phase for possible inclusion on the NPL.

Date of Government Version: 04/23/2007 Date Data Arrived at EDR: 06/20/2007 Date Made Active in Reports: 08/29/2007

Number of Days to Update: 70

Source: EPA

Telephone: 703-412-9810 Last EDR Contact: 09/19/2007

Next Scheduled EDR Contact: 12/17/2007 Data Release Frequency: Quarterly

CERCLIS-NFRAP: CERCLIS No Further Remedial Action Planned

Archived sites are sites that have been removed and archived from the inventory of CERCLIS sites. Archived status indicates that, to the best of EPA's knowledge, assessment at a site has been completed and that EPA has determined no further steps will be taken to list this site on the National Priorities List (NPL), unless information indicates this decision was not appropriate or other considerations require a recommendation for listing at a later time. This decision does not necessarily mean that there is no hazard associated with a given site; it only means that, based upon available information, the location is not judged to be a potential NPL site.

Date of Government Version: 06/21/2007 Date Data Arrived at EDR: 07/23/2007 Date Made Active in Reports: 08/29/2007

Number of Days to Update: 37

Source: EPA

Telephone: 703-412-9810 Last EDR Contact: 09/17/2007

Next Scheduled EDR Contact: 12/17/2007 Data Release Frequency: Quarterly

CORRACTS: Corrective Action Report

CORRACTS identifies hazardous waste handlers with RCRA corrective action activity.

Date of Government Version: 06/26/2007 Date Data Arrived at EDR: 08/08/2007 Date Made Active in Reports: 08/29/2007

Number of Days to Update: 21

Source: EPA

Telephone: 800-424-9346 Last EDR Contact: 09/04/2007

Next Scheduled EDR Contact: 12/03/2007 Data Release Frequency: Quarterly

RCRA: Resource Conservation and Recovery Act Information

RCRAInfo is EPA's comprehensive information system, providing access to data supporting the Resource Conservation and Recovery Act (RCRA) of 1976 and the Hazardous and Solid Waste Amendments (HSWA) of 1984. RCRAInfo replaces the data recording and reporting abilities of the Resource Conservation and Recovery Information System (RCRIS). The database includes selective information on sites which generate, transport, store, treat and/or dispose of hazardous waste as defined by the Resource Conservation and Recovery Act (RCRA). Conditionally exempt small quantity generators (CESQGs) generate less than 100 kg of hazardous waste, or less than 1 kg of acutely hazardous waste per month. Small quantity generators (SQGs) generate between 100 kg and 1,000 kg of hazardous waste per month. Large quantity generators (LQGs) generate over 1,000 kilograms (kg) of hazardous waste, or over 1 kg of acutely hazardous waste per month. Transporters are individuals or entities that move hazardous waste from the generator off-site to a facility that can recycle, treat, store, or dispose of the waste. TSDFs treat, store, or dispose of the waste.

Date of Government Version: 06/13/2006 Date Data Arrived at EDR: 06/28/2006 Date Made Active in Reports: 08/23/2006

Number of Days to Update: 56

Source: EPA

Telephone: (415) 495-8895 Last EDR Contact: 10/16/2007

Next Scheduled EDR Contact: 01/14/2008 Data Release Frequency: Quarterly

ERNS: Emergency Response Notification System

Emergency Response Notification System. ERNS records and stores information on reported releases of oil and hazardous substances.

Date of Government Version: 12/31/2006 Date Data Arrived at EDR: 01/24/2007 Date Made Active in Reports: 03/12/2007

Number of Days to Update: 47

Source: National Response Center, United States Coast Guard

Telephone: 202-267-2180 Last EDR Contact: 10/19/2007

Next Scheduled EDR Contact: 01/21/2008 Data Release Frequency: Annually

HMIRS: Hazardous Materials Information Reporting System

Hazardous Materials Incident Report System. HMIRS contains hazardous material spill incidents reported to DOT.

Date of Government Version: 07/02/2007 Date Data Arrived at EDR: 07/18/2007 Date Made Active in Reports: 09/18/2007

Number of Days to Update: 62

Source: U.S. Department of Transportation

Telephone: 202-366-4555 Last EDR Contact: 10/16/2007

Next Scheduled EDR Contact: 01/14/2008 Data Release Frequency: Annually

US ENG CONTROLS: Engineering Controls Sites List

A listing of sites with engineering controls in place. Engineering controls include various forms of caps, building foundations, liners, and treatment methods to create pathway elimination for regulated substances to enter environmental media or effect human health.

Date of Government Version: 07/16/2007 Date Data Arrived at EDR: 08/03/2007 Date Made Active in Reports: 10/11/2007

Number of Days to Update: 69

Source: Environmental Protection Agency

Telephone: 703-603-8905 Last EDR Contact: 10/01/2007

Next Scheduled EDR Contact: 12/31/2007 Data Release Frequency: Varies

US INST CONTROL: Sites with Institutional Controls

A listing of sites with institutional controls in place. Institutional controls include administrative measures, such as groundwater use restrictions, construction restrictions, property use restrictions, and post remediation care requirements intended to prevent exposure to contaminants remaining on site. Deed restrictions are generally required as part of the institutional controls.

Date of Government Version: 07/16/2007 Date Data Arrived at EDR: 08/03/2007 Date Made Active in Reports: 10/11/2007

Number of Days to Update: 69

Source: Environmental Protection Agency

Telephone: 703-603-8905 Last EDR Contact: 10/01/2007

Next Scheduled EDR Contact: 12/31/2007 Data Release Frequency: Varies

DOD: Department of Defense Sites

This data set consists of federally owned or administered lands, administered by the Department of Defense, that have any area equal to or greater than 640 acres of the United States, Puerto Rico, and the U.S. Virgin Islands.

Date of Government Version: 12/31/2005 Date Data Arrived at EDR: 11/10/2006 Date Made Active in Reports: 01/11/2007

Number of Days to Update: 62

Source: USGS Telephone: 703-692-8801 Last EDR Contact: 08/09/2007

Next Scheduled EDR Contact: 11/05/2007 Data Release Frequency: Semi-Annually

FUDS: Formerly Used Defense Sites

The listing includes locations of Formerly Used Defense Sites properties where the US Army Corps of Engineers is actively working or will take necessary cleanup actions.

Date of Government Version: 12/31/2006 Date Data Arrived at EDR: 08/31/2007 Date Made Active in Reports: 10/11/2007

Number of Days to Update: 41

Source: U.S. Army Corps of Engineers

Telephone: 202-528-4285 Last EDR Contact: 10/01/2007

Next Scheduled EDR Contact: 12/31/2007 Data Release Frequency: Varies

US BROWNFIELDS: A Listing of Brownfields Sites

Included in the listing are brownfields properties addresses by Cooperative Agreement Recipients and brownfields properties addressed by Targeted Brownfields Assessments. Targeted Brownfields Assessments-EPA's Targeted Brownfields Assessments (TBA) program is designed to help states, tribes, and municipalities--especially those without EPA Brownfields Assessment Demonstration Pilots--minimize the uncertainties of contamination often associated with brownfields. Under the TBA program, EPA provides funding and/or technical assistance for environmental assessments at brownfields sites throughout the country. Targeted Brownfields Assessments supplement and work with other efforts under EPA's Brownfields Initiative to promote cleanup and redevelopment of brownfields. Cooperative Agreement Recipients-States, political subdivisions, territories, and Indian tribes become Brownfields Cleanup Revolving Loan Fund (BCRLF) cooperative agreement recipients when they enter into BCRLF cooperative agreements with the U.S. EPA selects BCRLF cooperative agreement recipients based on a proposal and application process. BCRLF cooperative agreement recipients must use EPA funds provided through BCRLF cooperative agreement for specified brownfields-related cleanup activities.

Date of Government Version: 06/20/2007 Date Data Arrived at EDR: 07/09/2007 Date Made Active in Reports: 08/29/2007

Number of Days to Update: 51

Source: Environmental Protection Agency

Telephone: 202-566-2777 Last EDR Contact: 09/10/2007

Next Scheduled EDR Contact: 12/10/2007 Data Release Frequency: Semi-Annually

CONSENT: Superfund (CERCLA) Consent Decrees

Major legal settlements that establish responsibility and standards for cleanup at NPL (Superfund) sites. Released periodically by United States District Courts after settlement by parties to litigation matters.

Date of Government Version: 04/13/2007 Date Data Arrived at EDR: 07/16/2007 Date Made Active in Reports: 08/29/2007

Number of Days to Update: 44

Source: Department of Justice, Consent Decree Library

Telephone: Varies

Last EDR Contact: 09/21/2007

Next Scheduled EDR Contact: 01/21/2008 Data Release Frequency: Varies

ROD: Records Of Decision

Record of Decision. ROD documents mandate a permanent remedy at an NPL (Superfund) site containing technical and health information to aid in the cleanup.

Date of Government Version: 06/08/2007 Date Data Arrived at EDR: 07/03/2007 Date Made Active in Reports: 08/29/2007

Number of Days to Update: 57

Source: EPA

Telephone: 703-416-0223 Last EDR Contact: 10/01/2007

Next Scheduled EDR Contact: 12/31/2007 Data Release Frequency: Annually

UMTRA: Uranium Mill Tailings Sites

Uranium ore was mined by private companies for federal government use in national defense programs. When the mills shut down, large piles of the sand-like material (mill tailings) remain after uranium has been extracted from the ore. Levels of human exposure to radioactive materials from the piles are low; however, in some cases tailings were used as construction materials before the potential health hazards of the tailings were recognized.

Date of Government Version: 12/31/2005 Date Data Arrived at EDR: 11/08/2006 Date Made Active in Reports: 01/29/2007

Number of Days to Update: 82

Source: Department of Energy Telephone: 505-845-0011 Last EDR Contact: 09/19/2007

Next Scheduled EDR Contact: 12/17/2007

Data Release Frequency: Varies

ODI: Open Dump Inventory

An open dump is defined as a disposal facility that does not comply with one or more of the Part 257 or Part 258 Subtitle D Criteria.

Date of Government Version: 06/30/1985 Date Data Arrived at EDR: 08/09/2004 Date Made Active in Reports: 09/17/2004

Number of Days to Update: 39

Source: Environmental Protection Agency

Telephone: 800-424-9346 Last EDR Contact: 06/09/2004 Next Scheduled EDR Contact: N/A

Data Release Frequency: No Update Planned

TRIS: Toxic Chemical Release Inventory System

Toxic Release Inventory System. TRIS identifies facilities which release toxic chemicals to the air, water and land in reportable quantities under SARA Title III Section 313.

Date of Government Version: 12/31/2005 Date Data Arrived at EDR: 04/27/2007 Date Made Active in Reports: 07/05/2007

Number of Days to Update: 69

Source: EPA Telephone: 202-566-02

Telephone: 202-566-0250 Last EDR Contact: 09/18/2007

Next Scheduled EDR Contact: 12/17/2007 Data Release Frequency: Annually

TSCA: Toxic Substances Control Act

Toxic Substances Control Act. TSCA identifies manufacturers and importers of chemical substances included on the TSCA Chemical Substance Inventory list. It includes data on the production volume of these substances by plant site.

Date of Government Version: 12/31/2002 Date Data Arrived at EDR: 04/14/2006 Date Made Active in Reports: 05/30/2006

Number of Days to Update: 46

Source: EPA

Telephone: 202-260-5521 Last EDR Contact: 10/15/2007

Next Scheduled EDR Contact: 01/14/2008 Data Release Frequency: Every 4 Years

FTTS: FIFRA/ TSCA Tracking System - FIFRA (Federal Insecticide, Fungicide, & Rodenticide Act)/TSCA (Toxic Substances Control Act) FTTS tracks administrative cases and pesticide enforcement actions and compliance activities related to FIFRA,

TSCA and EPCRA (Emergency Planning and Community Right-to-Know Act). To maintain currency, EDR contacts the Agency on a quarterly basis.

Date of Government Version: 07/06/2007 Date Data Arrived at EDR: 07/20/2007 Date Made Active in Reports: 09/18/2007

Number of Days to Update: 60

Source: EPA/Office of Prevention, Pesticides and Toxic Substances

Telephone: 202-566-1667 Last EDR Contact: 09/17/2007

Next Scheduled EDR Contact: 12/17/2007 Data Release Frequency: Quarterly

FTTS INSP: FIFRA/ TSCA Tracking System - FIFRA (Federal Insecticide, Fungicide, & Rodenticide Act)/TSCA (Toxic Substances Control Act) A listing of FIFRA/TSCA Tracking System (FTTS) inspections and enforcements.

Date of Government Version: 07/06/2007 Date Data Arrived at EDR: 07/20/2007 Date Made Active in Reports: 09/18/2007

Number of Days to Update: 60

Source: EPA Telephone: 202-566-1667 Last EDR Contact: 09/17/2007

Next Scheduled EDR Contact: 12/17/2007 Data Release Frequency: Quarterly

SSTS: Section 7 Tracking Systems

Section 7 of the Federal Insecticide, Fungicide and Rodenticide Act, as amended (92 Stat. 829) requires all registered pesticide-producing establishments to submit a report to the Environmental Protection Agency by March 1st each year. Each establishment must report the types and amounts of pesticides, active ingredients and devices being produced, and those having been produced and sold or distributed in the past year.

Date of Government Version: 12/31/2005 Date Data Arrived at EDR: 03/13/2007 Date Made Active in Reports: 04/27/2007

Number of Days to Update: 45

Source: EPA

Telephone: 202-564-4203 Last EDR Contact: 10/15/2007

Next Scheduled EDR Contact: 01/14/2008 Data Release Frequency: Annually

LUCIS: Land Use Control Information System

LUCIS contains records of land use control information pertaining to the former Navy Base Realignment and Closure properties.

Date of Government Version: 12/09/2005 Date Data Arrived at EDR: 12/11/2006 Date Made Active in Reports: 01/11/2007

Number of Days to Update: 31

Source: Department of the Navy Telephone: 843-820-7326 Last EDR Contact: 09/12/2007

Next Scheduled EDR Contact: 12/10/2007 Data Release Frequency: Varies

DOT OPS: Incident and Accident Data

Department of Transporation, Office of Pipeline Safety Incident and Accident data.

Date of Government Version: 08/14/2007 Date Data Arrived at EDR: 08/29/2007 Date Made Active in Reports: 10/11/2007

Number of Days to Update: 43

Source: Department of Transporation, Office of Pipeline Safety

Telephone: 202-366-4595 Last EDR Contact: 08/29/2007

Next Scheduled EDR Contact: 11/26/2007

Data Release Frequency: Varies

ICIS: Integrated Compliance Information System

The Integrated Compliance Information System (ICIS) supports the information needs of the national enforcement and compliance program as well as the unique needs of the National Pollutant Discharge Elimination System (NPDES) program.

Date of Government Version: 07/27/2007 Date Data Arrived at EDR: 08/13/2007 Date Made Active in Reports: 10/11/2007

Number of Days to Update: 59

Source: Environmental Protection Agency

Telephone: 202-564-5088 Last EDR Contact: 10/15/2007

Next Scheduled EDR Contact: 01/14/2008 Data Release Frequency: Quarterly

DEBRIS REGION 9: Torres Martinez Reservation Illegal Dump Site Locations

A listing of illegal dump sites location on the Torres Martinez Indian Reservation located in eastern Riverside County and northern Imperial County, California.

Date of Government Version: 07/25/2007 Date Data Arrived at EDR: 07/31/2007 Date Made Active in Reports: 10/11/2007

Number of Days to Update: 72

Source: EPA, Region 9 Telephone: 415-972-3336 Last EDR Contact: 09/24/2007

Next Scheduled EDR Contact: 12/24/2007 Data Release Frequency: Varies

HIST FTTS: FIFRA/TSCA Tracking System Administrative Case Listing

A complete administrative case listing from the FIFRA/TSCA Tracking System (FTTS) for all ten EPA regions. The information was obtained from the National Compliance Database (NCDB). NCDB supports the implementation of FIFRA (Federal Insecticide, Fungicide, and Rodenticide Act) and TSCA (Toxic Substances Control Act). Some EPA regions are now closing out records. Because of that, and the fact that some EPA regions are not providing EPA Headquarters with updated records, it was decided to create a HIST FTTS database. It included records that may not be included in the newer FTTS database updates. This database is no longer updated.

Date of Government Version: 10/19/2006 Date Data Arrived at EDR: 03/01/2007 Date Made Active in Reports: 04/10/2007

Number of Days to Update: 40

Source: Environmental Protection Agency

Telephone: 202-564-2501 Last EDR Contact: 09/17/2007

Next Scheduled EDR Contact: 12/17/2007 Data Release Frequency: No Update Planned

CDL: Clandestine Drug Labs

A listing of clandestine drug lab locations. The U.S. Department of Justice ("the Department") provides this web site as a public service. It contains addresses of some locations where law enforcement agencies reported they found chemicals or other items that indicated the presence of either clandestine drug laboratories or dumpsites. In most cases, the source of the entries is not the Department, and the Department has not verified the entry and does not guarantee its accuracy. Members of the public must verify the accuracy of all entries by, for example, contacting local law enforcement and local health departments.

Date of Government Version: 12/01/2006 Date Data Arrived at EDR: 01/08/2007 Date Made Active in Reports: 01/11/2007

Number of Days to Update: 3

Source: Drug Enforcement Administration

Telephone: 202-307-1000 Last EDR Contact: 10/02/2007

Next Scheduled EDR Contact: 12/24/2007 Data Release Frequency: Quarterly

RADINFO: Radiation Information Database

The Radiation Information Database (RADINFO) contains information about facilities that are regulated by U.S. Environmental Protection Agency (EPA) regulations for radiation and radioactivity.

Date of Government Version: 07/31/2007 Date Data Arrived at EDR: 08/01/2007 Date Made Active in Reports: 08/29/2007

Number of Days to Update: 28

Source: Environmental Protection Agency

Telephone: 202-343-9775 Last EDR Contact: 08/01/2007

Next Scheduled EDR Contact: 10/29/2007 Data Release Frequency: Quarterly

LIENS 2: CERCLA Lien Information

A Federal CERCLA ('Superfund') lien can exist by operation of law at any site or property at which EPA has spent Superfund monies. These monies are spent to investigate and address releases and threatened releases of contamination. CERCLIS provides information as to the identity of these sites and properties.

Date of Government Version: 03/08/2007 Date Data Arrived at EDR: 04/12/2007 Date Made Active in Reports: 05/14/2007

Number of Days to Update: 32

Source: Environmental Protection Agency

Telephone: 202-564-6023 Last EDR Contact: 08/20/2007

Next Scheduled EDR Contact: 11/19/2007 Data Release Frequency: Varies

PADS: PCB Activity Database System

PCB Activity Database. PADS Identifies generators, transporters, commercial storers and/or brokers and disposers of PCB's who are required to notify the EPA of such activities.

Date of Government Version: 04/12/2007 Date Data Arrived at EDR: 06/08/2007 Date Made Active in Reports: 08/29/2007

Number of Days to Update: 82

Source: EPA

Telephone: 202-566-0500 Last EDR Contact: 08/09/2007

Next Scheduled EDR Contact: 11/05/2007 Data Release Frequency: Annually

MLTS: Material Licensing Tracking System

MLTS is maintained by the Nuclear Regulatory Commission and contains a list of approximately 8,100 sites which possess or use radioactive materials and which are subject to NRC licensing requirements. To maintain currency, EDR contacts the Agency on a quarterly basis.

Date of Government Version: 07/09/2007 Date Data Arrived at EDR: 07/24/2007 Date Made Active in Reports: 09/18/2007

Number of Days to Update: 56

Source: Nuclear Regulatory Commission

Telephone: 301-415-7169 Last EDR Contact: 10/01/2007

Next Scheduled EDR Contact: 12/31/2007 Data Release Frequency: Quarterly

MINES: Mines Master Index File

Contains all mine identification numbers issued for mines active or opened since 1971. The data also includes violation information

Date of Government Version: 05/09/2007 Date Data Arrived at EDR: 06/28/2007 Date Made Active in Reports: 08/29/2007

Number of Days to Update: 62

Source: Department of Labor, Mine Safety and Health Administration

Telephone: 303-231-5959 Last EDR Contact: 09/26/2007

Next Scheduled EDR Contact: 12/24/2007 Data Release Frequency: Semi-Annually

FINDS: Facility Index System/Facility Registry System

Facility Index System. FINDS contains both facility information and 'pointers' to other sources that contain more detail. EDR includes the following FINDS databases in this report: PCS (Permit Compliance System), AIRS (Aerometric Information Retrieval System), DOCKET (Enforcement Docket used to manage and track information on civil judicial enforcement cases for all environmental statutes), FURS (Federal Underground Injection Control), C-DOCKET (Criminal Docket System used to track criminal enforcement actions for all environmental statutes), FFIS (Federal Facilities Information System), STATE (State Environmental Laws and Statutes), and PADS (PCB Activity Data System).

Date of Government Version: 07/19/2007 Date Data Arrived at EDR: 07/25/2007 Date Made Active in Reports: 09/18/2007

Number of Days to Update: 55

Source: EPA

Telephone: (415) 947-8000 Last EDR Contact: 10/01/2007

Next Scheduled EDR Contact: 12/31/2007 Data Release Frequency: Quarterly

RAATS: RCRA Administrative Action Tracking System

RCRA Administration Action Tracking System. RAATS contains records based on enforcement actions issued under RCRA pertaining to major violators and includes administrative and civil actions brought by the EPA. For administration actions after September 30, 1995, data entry in the RAATS database was discontinued. EPA will retain a copy of the database for historical records. It was necessary to terminate RAATS because a decrease in agency resources made it impossible to continue to update the information contained in the database.

Date of Government Version: 04/17/1995 Date Data Arrived at EDR: 07/03/1995 Date Made Active in Reports: 08/07/1995

Number of Days to Update: 35

Source: EPA

Telephone: 202-564-4104 Last EDR Contact: 08/31/2007

Next Scheduled EDR Contact: 12/03/2007 Data Release Frequency: No Update Planned

BRS: Biennial Reporting System

The Biennial Reporting System is a national system administered by the EPA that collects data on the generation and management of hazardous waste. BRS captures detailed data from two groups: Large Quantity Generators (LQG) and Treatment, Storage, and Disposal Facilities.

Date of Government Version: 12/31/2005 Date Data Arrived at EDR: 03/06/2007 Date Made Active in Reports: 04/13/2007

Number of Days to Update: 38

Source: EPA/NTIS Telephone: 800-424-9346 Last EDR Contact: 09/12/2007

Next Scheduled EDR Contact: 12/10/2007 Data Release Frequency: Biennially

USGS WATER WELLS: National Water Information System (NWIS)

This database consists of well records in the United States. Available site descriptive information includes well location information (latitude and longitude, well depth, site use, water use, and aquifer).

Date of Government Version: 03/25/2005 Date Data Arrived at EDR: 03/25/2005 Date Made Active in Reports: N/A Number of Days to Update: 0 Source: USGS Telephone: N/A

Last EDR Contact: 03/25/2005 Next Scheduled EDR Contact: N/A Data Release Frequency: N/A

PWS: Public Water System Data

This Safe Drinking Water Information System (SDWIS) file contains public water systems name and address, population served and the primary source of water

Date of Government Version: 02/24/2000 Date Data Arrived at EDR: 04/27/2005 Date Made Active in Reports: N/A Number of Days to Update: 0 Source: EPA
Telephone: N/A
Last EDR Contact

Last EDR Contact: 08/20/2007

Next Scheduled EDR Contact: 11/19/2007

Data Release Frequency: N/A

STATE AND LOCAL RECORDS

HIST CAL-SITES: Calsites Database

The Calsites database contains potential or confirmed hazardous substance release properties. In 1996, California EPA reevaluated and significantly reduced the number of sites in the Calsites database. No longer updated by the state agency. It has been replaced by ENVIROSTOR.

Date of Government Version: 08/08/2005 Date Data Arrived at EDR: 08/03/2006 Date Made Active in Reports: 08/24/2006 Number of Days to Update: 21 Source: Department of Toxic Substance Control Telephone: 916-323-3400

Last EDR Contact: 08/27/2007

Next Scheduled EDR Contact: 11/26/2007 Data Release Frequency: No Update Planned

CA BOND EXP. PLAN: Bond Expenditure Plan

Department of Health Services developed a site-specific expenditure plan as the basis for an appropriation of Hazardous Substance Cleanup Bond Act funds. It is not updated.

Date of Government Version: 01/01/1989 Date Data Arrived at EDR: 07/27/1994 Date Made Active in Reports: 08/02/1994

Source: Department of Health Services

Telephone: 916-255-2118 Last EDR Contact: 05/31/1994 Next Scheduled EDR Contact: N/A

Number of Days to Update: 6

Data Release Frequency: No Update Planned

SCH: School Property Evaluation Program

This category contains proposed and existing school sites that are being evaluated by DTSC for possible hazardous materials contamination. In some cases, these properties may be listed in the CalSites category depending on the level of threat to public health and safety or the environment they pose.

Date of Government Version: 08/28/2007 Date Data Arrived at EDR: 08/29/2007 Date Made Active in Reports: 09/26/2007

Source: Department of Toxic Substances Control

Telephone: 916-323-3400 Last EDR Contact: 08/29/2007

Number of Days to Update: 28

Next Scheduled EDR Contact: 11/26/2007 Data Release Frequency: Quarterly

TOXIC PITS: Toxic Pits Cleanup Act Sites

Toxic PITS Cleanup Act Sites. TOXIC PITS identifies sites suspected of containing hazardous substances where cleanup has not yet been completed.

Date of Government Version: 07/01/1995 Date Data Arrived at EDR: 08/30/1995 Date Made Active in Reports: 09/26/1995

Source: State Water Resources Control Board

Telephone: 916-227-4364 Last EDR Contact: 07/30/2007

Number of Days to Update: 27

Next Scheduled EDR Contact: 10/29/2007 Data Release Frequency: No Update Planned

SWF/LF (SWIS): Solid Waste Information System

Active, Closed and Inactive Landfills. SWF/LF records typically contain an inventory of solid waste disposal facilities or landfills. These may be active or inactive facilities or open dumps that failed to meet RCRA Section 4004 criteria for solid waste landfills or disposal sites.

Date of Government Version: 09/10/2007 Date Data Arrived at EDR: 09/12/2007 Date Made Active in Reports: 09/28/2007 Number of Days to Update: 16 Source: Integrated Waste Management Board

Telephone: 916-341-6320 Last EDR Contact: 09/12/2007

Next Scheduled EDR Contact: 12/10/2007 Data Release Frequency: Quarterly

WMUDS/SWAT: Waste Management Unit Database

Waste Management Unit Database System. WMUDS is used by the State Water Resources Control Board staff and the Regional Water Quality Control Boards for program tracking and inventory of waste management units. WMUDS is composed of the following databases: Facility Information, Scheduled Inspections Information, Waste Management Unit Information, SWAT Program Information, SWAT Report Summary Information, SWAT Report Summary Data, Chapter 15 (formerly Subchapter 15) Information, Chapter 15 Monitoring Parameters, TPCA Program Information, RCRA Program Information, Closure Information, and Interested Parties Information.

Date of Government Version: 04/01/2000 Date Data Arrived at EDR: 04/10/2000 Date Made Active in Reports: 05/10/2000

Number of Days to Update: 30

Source: State Water Resources Control Board

Telephone: 916-227-4448 Last EDR Contact: 09/04/2007

Next Scheduled EDR Contact: 12/03/2007 Data Release Frequency: Quarterly

CA WDS: Waste Discharge System

Sites which have been issued waste discharge requirements.

Date of Government Version: 06/19/2007 Date Data Arrived at EDR: 06/20/2007 Date Made Active in Reports: 06/29/2007

Number of Days to Update: 9

Source: State Water Resources Control Board

Telephone: 916-341-5227 Last EDR Contact: 09/17/2007

Next Scheduled EDR Contact: 12/17/2007 Data Release Frequency: Quarterly

CORTESE: "Cortese" Hazardous Waste & Substances Sites List

The sites for the list are designated by the State Water Resource Control Board (LUST), the Integrated Waste Board (SWF/LS), and the Department of Toxic Substances Control (Cal-Sites). This listing is no longer updated by the state agency.

Date of Government Version: 04/01/2001 Date Data Arrived at EDR: 05/29/2001 Date Made Active in Reports: 07/26/2001

Number of Days to Update: 58

Source: CAL EPA/Office of Emergency Information

Telephone: 916-323-3400 Last EDR Contact: 10/19/2007

Next Scheduled EDR Contact: 01/21/2008 Data Release Frequency: No Update Planned

SWRCY: Recycler Database

A listing of recycling facilities in California.

Date of Government Version: 07/09/2007 Date Data Arrived at EDR: 07/11/2007 Date Made Active in Reports: 08/09/2007

Number of Days to Update: 29

Source: Department of Conservation

Telephone: 916-323-3836 Last EDR Contact: 10/11/2007

Next Scheduled EDR Contact: 01/07/2008 Data Release Frequency: Quarterly

LUST REG 9: Leaking Underground Storage Tank Report

Orange, Riverside, San Diego counties. For more current information, please refer to the State Water Resources Control Board's LUST database.

Date of Government Version: 03/01/2001 Date Data Arrived at EDR: 04/23/2001 Date Made Active in Reports: 05/21/2001

Number of Days to Update: 28

Source: California Regional Water Quality Control Board San Diego Region (9)

Telephone: 858-637-5595 Last EDR Contact: 10/15/2007

Next Scheduled EDR Contact: 01/14/2008 Data Release Frequency: No Update Planned

LUST REG 8: Leaking Underground Storage Tanks

California Regional Water Quality Control Board Santa Ana Region (8). For more current information, please refer to the State Water Resources Control Board's LUST database.

Date of Government Version: 02/14/2005 Date Data Arrived at EDR: 02/15/2005 Date Made Active in Reports: 03/28/2005

Number of Days to Update: 41

Source: California Regional Water Quality Control Board Santa Ana Region (8)

Telephone: 909-782-4496 Last EDR Contact: 08/06/2007

Next Scheduled EDR Contact: 11/05/2007 Data Release Frequency: Varies

LUST REG 6V: Leaking Underground Storage Tank Case Listing

Leaking Underground Storage Tank locations. Inyo, Kern, Los Angeles, Mono, San Bernardino counties.

Date of Government Version: 06/07/2005 Date Data Arrived at EDR: 06/07/2005 Date Made Active in Reports: 06/29/2005

Number of Days to Update: 22

Source: California Regional Water Quality Control Board Victorville Branch Office (6)

Telephone: 760-241-7365 Last EDR Contact: 10/01/2007

Next Scheduled EDR Contact: 12/31/2007 Data Release Frequency: No Update Planned

LUST REG 6L: Leaking Underground Storage Tank Case Listing

For more current information, please refer to the State Water Resources Control Board's LUST database.

Date of Government Version: 09/09/2003 Date Data Arrived at EDR: 09/10/2003 Date Made Active in Reports: 10/07/2003

Number of Days to Update: 27

Source: California Regional Water Quality Control Board Lahontan Region (6)

Telephone: 530-542-5572 Last EDR Contact: 09/04/2007

Next Scheduled EDR Contact: 12/03/2007 Data Release Frequency: No Update Planned

LUST REG 5: Leaking Underground Storage Tank Database

Leaking Underground Storage Tank locations. Alameda, Alpine, Amador, Butte, Colusa, Contra Costa, Calveras, El Dorado, Fresno, Glenn, Kern, Kings, Lake, Lassen, Madera, Mariposa, Merced, Modoc, Napa, Nevada, Placer, Plumas, Sacramento, San Joaquin, Shasta, Solano, Stanislaus, Sutter, Tehama, Tulare, Tuolumne, Yolo, Yuba counties.

Date of Government Version: 07/01/2007 Date Data Arrived at EDR: 08/01/2007 Date Made Active in Reports: 08/09/2007

Number of Days to Update: 8

Source: California Regional Water Quality Control Board Central Valley Region (5)

Telephone: 916-464-4834 Last EDR Contact: 10/03/2007

Next Scheduled EDR Contact: 12/31/2007 Data Release Frequency: Quarterly

LUST REG 4: Underground Storage Tank Leak List

Los Angeles, Ventura counties. For more current information, please refer to the State Water Resources Control

Board's LUST database.

Date of Government Version: 09/07/2004 Date Data Arrived at EDR: 09/07/2004 Date Made Active in Reports: 10/12/2004

Number of Days to Update: 35

Source: California Regional Water Quality Control Board Los Angeles Region (4)

Telephone: 213-576-6710 Last EDR Contact: 09/24/2007

Next Scheduled EDR Contact: 12/24/2007 Data Release Frequency: No Update Planned

LUST REG 3: Leaking Underground Storage Tank Database

Leaking Underground Storage Tank locations. Monterey, San Benito, San Luis Obispo, Santa Barbara, Santa Cruz counties.

Date of Government Version: 05/19/2003 Date Data Arrived at EDR: 05/19/2003 Date Made Active in Reports: 06/02/2003

Number of Days to Update: 14

Source: California Regional Water Quality Control Board Central Coast Region (3)

Telephone: 805-542-4786 Last EDR Contact: 08/13/2007

Next Scheduled EDR Contact: 11/12/2007 Data Release Frequency: No Update Planned

LUST REG 2: Fuel Leak List

Leaking Underground Storage Tank locations. Alameda, Contra Costa, Marin, Napa, San Francisco, San Mateo, Santa Clara, Solano, Sonoma counties.

Date of Government Version: 09/30/2004 Date Data Arrived at EDR: 10/20/2004 Date Made Active in Reports: 11/19/2004

Number of Days to Update: 30

Source: California Regional Water Quality Control Board San Francisco Bay Region (2)

Telephone: 510-622-2433 Last EDR Contact: 10/09/2007

Next Scheduled EDR Contact: 01/07/2008 Data Release Frequency: Quarterly

LUST REG 1: Active Toxic Site Investigation

Del Norte, Humboldt, Lake, Mendocino, Modoc, Siskiyou, Sonoma, Trinity counties. For more current information, please refer to the State Water Resources Control Board's LUST database.

Date of Government Version: 02/01/2001 Date Data Arrived at EDR: 02/28/2001 Date Made Active in Reports: 03/29/2001

Number of Days to Update: 29

Source: California Regional Water Quality Control Board North Coast (1)

Telephone: 707-570-3769 Last EDR Contact: 08/20/2007

Next Scheduled EDR Contact: 11/19/2007 Data Release Frequency: No Update Planned

LUST: Geotracker's Leaking Underground Fuel Tank Report

Leaking Underground Storage Tank Incident Reports. LUST records contain an inventory of reported leaking underground storage tank incidents. Not all states maintain these records, and the information stored varies by state. For more information on a particular leaking underground storage tank sites, please contact the appropriate regulatory agency.

Date of Government Version: 07/10/2007 Date Data Arrived at EDR: 07/11/2007 Date Made Active in Reports: 08/09/2007

Number of Days to Update: 29

Source: State Water Resources Control Board

Telephone: see region list Last EDR Contact: 10/11/2007

Next Scheduled EDR Contact: 01/07/2008 Data Release Frequency: Quarterly

LUST REG 7: Leaking Underground Storage Tank Case Listing

Leaking Underground Storage Tank locations. Imperial, Riverside, San Diego, Santa Barbara counties.

Date of Government Version: 02/26/2004 Date Data Arrived at EDR: 02/26/2004 Date Made Active in Reports: 03/24/2004

Number of Days to Update: 27

Source: California Regional Water Quality Control Board Colorado River Basin Region (7)

Telephone: 760-776-8943 Last EDR Contact: 08/20/2007

Next Scheduled EDR Contact: 11/19/2007 Data Release Frequency: No Update Planned

CA FID UST: Facility Inventory Database

The Facility Inventory Database (FID) contains a historical listing of active and inactive underground storage tank locations from the State Water Resource Control Board. Refer to local/county source for current data.

Date of Government Version: 10/31/1994 Date Data Arrived at EDR: 09/05/1995 Date Made Active in Reports: 09/29/1995

Number of Days to Update: 24

Source: California Environmental Protection Agency

Telephone: 916-341-5851 Last EDR Contact: 12/28/1998 Next Scheduled EDR Contact: N/A

Data Release Frequency: No Update Planned

SLIC: Statewide SLIC Cases

The SLIC (Spills, Leaks, Investigations and Cleanup) program is designed to protect and restore water quality from spills, leaks, and similar discharges.

Date of Government Version: 08/03/2007 Date Data Arrived at EDR: 08/03/2007 Date Made Active in Reports: 08/09/2007

Number of Days to Update: 6

Source: State Water Resources Control Board

Telephone: 866-480-1028 Last EDR Contact: 10/11/2007

Next Scheduled EDR Contact: 01/07/2008 Data Release Frequency: Varies

SLIC REG 1: Active Toxic Site Investigations

The SLIC (Spills, Leaks, Investigations and Cleanup) program is designed to protect and restore water quality from spills, leaks, and similar discharges.

Date of Government Version: 04/03/2003 Date Data Arrived at EDR: 04/07/2003 Date Made Active in Reports: 04/25/2003

Number of Days to Update: 18

Source: California Regional Water Quality Control Board, North Coast Region (1)

Telephone: 707-576-2220 Last EDR Contact: 08/20/2007

Next Scheduled EDR Contact: 11/19/2007 Data Release Frequency: No Update Planned

SLIC REG 2: Spills, Leaks, Investigation & Cleanup Cost Recovery Listing

The SLIC (Spills, Leaks, Investigations and Cleanup) program is designed to protect and restore water quality

from spills, leaks, and similar discharges.

Date of Government Version: 09/30/2004 Date Data Arrived at EDR: 10/20/2004 Date Made Active in Reports: 11/19/2004

Number of Days to Update: 30

Source: Regional Water Quality Control Board San Francisco Bay Region (2)

Telephone: 510-286-0457 Last EDR Contact: 10/09/2007

Next Scheduled EDR Contact: 01/07/2008 Data Release Frequency: Quarterly

SLIC REG 3: Spills, Leaks, Investigation & Cleanup Cost Recovery Listing

The SLIC (Spills, Leaks, Investigations and Cleanup) program is designed to protect and restore water quality

from spills, leaks, and similar discharges.

Date of Government Version: 05/18/2006 Date Data Arrived at EDR: 05/18/2006 Date Made Active in Reports: 06/15/2006

Number of Days to Update: 28

Source: California Regional Water Quality Control Board Central Coast Region (3)

Telephone: 805-549-3147 Last EDR Contact: 08/13/2007

Next Scheduled EDR Contact: 11/12/2007 Data Release Frequency: Semi-Annually

SLIC REG 4: Spills, Leaks, Investigation & Cleanup Cost Recovery Listing

The SLIC (Spills, Leaks, Investigations and Cleanup) program is designed to protect and restore water quality

from spills, leaks, and similar discharges.

Date of Government Version: 11/17/2004 Date Data Arrived at EDR: 11/18/2004 Date Made Active in Reports: 01/04/2005

Number of Days to Update: 47

Source: Region Water Quality Control Board Los Angeles Region (4)

Telephone: 213-576-6600 Last EDR Contact: 10/19/2007

Next Scheduled EDR Contact: 01/21/2008 Data Release Frequency: Varies

SLIC REG 5: Spills, Leaks, Investigation & Cleanup Cost Recovery Listing

The SLIC (Spills, Leaks, Investigations and Cleanup) program is designed to protect and restore water quality

from spills, leaks, and similar discharges.

Date of Government Version: 04/01/2005 Date Data Arrived at EDR: 04/05/2005 Date Made Active in Reports: 04/21/2005

Number of Days to Update: 16

Source: Regional Water Quality Control Board Central Valley Region (5)

Telephone: 916-464-3291 Last EDR Contact: 10/01/2007

Next Scheduled EDR Contact: 12/31/2007 Data Release Frequency: Semi-Annually

SLIC REG 6V: Spills, Leaks, Investigation & Cleanup Cost Recovery Listing

The SLIC (Spills, Leaks, Investigations and Cleanup) program is designed to protect and restore water quality

from spills, leaks, and similar discharges.

Date of Government Version: 05/24/2005 Date Data Arrived at EDR: 05/25/2005 Date Made Active in Reports: 06/16/2005

Number of Days to Update: 22

Source: Regional Water Quality Control Board, Victorville Branch

Telephone: 619-241-6583 Last EDR Contact: 10/01/2007

Next Scheduled EDR Contact: 12/31/2007 Data Release Frequency: Semi-Annually

SLIC REG 6L: SLIC Sites

The SLIC (Spills, Leaks, Investigations and Cleanup) program is designed to protect and restore water quality

from spills, leaks, and similar discharges.

Date of Government Version: 09/07/2004 Date Data Arrived at EDR: 09/07/2004 Date Made Active in Reports: 10/12/2004

Number of Days to Update: 35

Source: California Regional Water Quality Control Board, Lahontan Region

Telephone: 530-542-5574 Last EDR Contact: 09/04/2007

Next Scheduled EDR Contact: 12/03/2007 Data Release Frequency: No Update Planned

SLIC REG 7: SLIC List

The SLIC (Spills, Leaks, Investigations and Cleanup) program is designed to protect and restore water quality

from spills, leaks, and similar discharges.

Date of Government Version: 11/24/2004 Date Data Arrived at EDR: 11/29/2004 Date Made Active in Reports: 01/04/2005

Number of Days to Update: 36

Source: California Regional Quality Control Board, Colorado River Basin Region

Telephone: 760-346-7491 Last EDR Contact: 08/20/2007

Next Scheduled EDR Contact: 11/19/2007 Data Release Frequency: No Update Planned

SLIC REG 8: Spills, Leaks, Investigation & Cleanup Cost Recovery Listing

The SLIC (Spills, Leaks, Investigations and Cleanup) program is designed to protect and restore water quality

from spills, leaks, and similar discharges.

Date of Government Version: 07/17/2007 Date Data Arrived at EDR: 07/18/2007 Date Made Active in Reports: 08/09/2007

Number of Days to Update: 22

Source: California Region Water Quality Control Board Santa Ana Region (8)

Telephone: 951-782-3298 Last EDR Contact: 10/01/2007

Next Scheduled EDR Contact: 12/31/2007 Data Release Frequency: Semi-Annually

SLIC REG 9: Spills, Leaks, Investigation & Cleanup Cost Recovery Listing

The SLIC (Spills, Leaks, Investigations and Cleanup) program is designed to protect and restore water quality

from spills, leaks, and similar discharges.

Date of Government Version: 09/10/2007 Date Data Arrived at EDR: 09/11/2007 Date Made Active in Reports: 09/28/2007

Number of Days to Update: 17

Source: California Regional Water Quality Control Board San Diego Region (9)

Telephone: 858-467-2980 Last EDR Contact: 09/10/2007

Next Scheduled EDR Contact: 11/26/2007 Data Release Frequency: Annually

UST: Active UST Facilities

Active UST facilities gathered from the local regulatory agencies

Date of Government Version: 07/10/2007 Date Data Arrived at EDR: 07/11/2007 Date Made Active in Reports: 07/25/2007

Number of Days to Update: 14

Source: SWRCB Telephone: 916-480-1028

Last EDR Contact: 10/11/2007 Next Scheduled EDR Contact: 01/07/2008

Data Release Frequency: Semi-Annually

UST MENDOCINO: Mendocino County UST Database

A listing of underground storage tank locations in Mendocino County.

Date of Government Version: 06/25/2007 Date Data Arrived at EDR: 06/26/2007 Date Made Active in Reports: 07/25/2007

Number of Days to Update: 29

Source: Department of Public Health

Telephone: 707-463-4466 Last EDR Contact: 09/24/2007

Next Scheduled EDR Contact: 12/24/2007 Data Release Frequency: Varies

HIST UST: Hazardous Substance Storage Container Database

The Hazardous Substance Storage Container Database is a historical listing of UST sites. Refer to local/county

source for current data.

Date of Government Version: 10/15/1990 Date Data Arrived at EDR: 01/25/1991 Date Made Active in Reports: 02/12/1991

Number of Days to Update: 18

Source: State Water Resources Control Board

Telephone: 916-341-5851 Last EDR Contact: 07/26/2001 Next Scheduled EDR Contact: N/A

Data Release Frequency: No Update Planned

LIENS: Environmental Liens Listing

A listing of property locations with environmental liens for California where DTSC is a lien holder.

Date of Government Version: 08/27/2007 Date Data Arrived at EDR: 08/28/2007 Date Made Active in Reports: 09/26/2007

Number of Days to Update: 29

Source: Department of Toxic Substances Control

Telephone: 916-323-3400 Last EDR Contact: 08/20/2007

Next Scheduled EDR Contact: 11/05/2007 Data Release Frequency: Varies

AST: Aboveground Petroleum Storage Tank Facilities

Registered Aboveground Storage Tanks.

Date of Government Version: 05/01/2007 Date Data Arrived at EDR: 05/01/2007 Date Made Active in Reports: 05/25/2007

Number of Days to Update: 24

Source: State Water Resources Control Board

Telephone: 916-341-5712 Last EDR Contact: 07/30/2007

Next Scheduled EDR Contact: 10/29/2007 Data Release Frequency: Quarterly

SWEEPS UST: SWEEPS UST Listing

Statewide Environmental Evaluation and Planning System. This underground storage tank listing was updated and maintained by a company contacted by the SWRCB in the early 1980's. The listing is no longer updated or maintained.

The local agency is the contact for more information on a site on the SWEEPS list.

Date of Government Version: 06/01/1994 Date Data Arrived at EDR: 07/07/2005 Date Made Active in Reports: 08/11/2005

Number of Days to Update: 35

Source: State Water Resources Control Board

Telephone: N/A

Last EDR Contact: 06/03/2005 Next Scheduled EDR Contact: N/A

Data Release Frequency: No Update Planned

CHMIRS: California Hazardous Material Incident Report System

California Hazardous Material Incident Reporting System. CHMIRS contains information on reported hazardous material incidents (accidental releases or spills).

Date of Government Version: 12/31/2005 Date Data Arrived at EDR: 02/23/2007 Date Made Active in Reports: 04/06/2007

Number of Days to Update: 42

Source: Office of Emergency Services

Telephone: 916-845-8400 Last EDR Contact: 08/20/2007

Next Scheduled EDR Contact: 11/19/2007

Data Release Frequency: Varies

NOTIFY 65: Proposition 65 Records

Proposition 65 Notification Records. NOTIFY 65 contains facility notifications about any release which could impact drinking water and thereby expose the public to a potential health risk.

Date of Government Version: 10/21/1993 Date Data Arrived at EDR: 11/01/1993 Date Made Active in Reports: 11/19/1993

Number of Days to Update: 18

Source: State Water Resources Control Board

Telephone: 916-445-3846 Last EDR Contact: 10/15/2007

Next Scheduled EDR Contact: 01/14/2008 Data Release Frequency: No Update Planned

DEED: Deed Restriction Listing

Site Mitigation and Brownfields Reuse Program Facility Sites with Deed Restrictions & Hazardous Waste Management Program Facility Sites with Deed / Land Use Restriction. The DTSC Site Mitigation and Brownfields Reuse Program (SMBRP) list includes sites cleaned up under the program's oversight and generally does not include current or former hazardous waste facilities that required a hazardous waste facility permit. The list represents deed restrictions that are active. Some sites have multiple deed restrictions. The DTSC Hazardous Waste Management Program (HWMP) has developed a list of current or former hazardous waste facilities that have a recorded land use restriction at the local county recorder's office. The land use restrictions on this list were required by the DTSC HWMP as a result of the presence of hazardous substances that remain on site after the facility (or part of the facility) has been closed or cleaned up. The types of land use restriction include deed notice, deed restriction, or a land use restriction that binds current and future owners.

Date of Government Version: 07/02/2007 Date Data Arrived at EDR: 07/03/2007 Date Made Active in Reports: 08/09/2007

Number of Days to Update: 37

Source: Department of Toxic Substances Control

Telephone: 916-323-3400 Last EDR Contact: 10/03/2007

Next Scheduled EDR Contact: 12/31/2007 Data Release Frequency: Semi-Annually

VCP: Voluntary Cleanup Program Properties

Contains low threat level properties with either confirmed or unconfirmed releases and the project proponents have request that DTSC oversee investigation and/or cleanup activities and have agreed to provide coverage for DTSC's costs.

Date of Government Version: 08/28/2007 Date Data Arrived at EDR: 08/29/2007 Date Made Active in Reports: 09/26/2007

Number of Days to Update: 28

Source: Department of Toxic Substances Control

Telephone: 916-323-3400 Last EDR Contact: 08/29/2007

Next Scheduled EDR Contact: 11/26/2007 Data Release Frequency: Quarterly

DRYCLEANERS: Cleaner Facilities

A list of drycleaner related facilities that have EPA ID numbers. These are facilities with certain SIC codes: power laundries, family and commercial; garment pressing and cleaner's agents; linen supply; coin-operated laundries and cleaning; drycleaning plants, except rugs; carpet and upholster cleaning; industrial launderers; laundry and garment services.

Date of Government Version: 07/31/2007 Date Data Arrived at EDR: 07/31/2007 Date Made Active in Reports: 08/09/2007

Number of Days to Update: 9

Source: Department of Toxic Substance Control

Telephone: 916-327-4498 Last EDR Contact: 10/15/2007

Next Scheduled EDR Contact: 12/31/2007 Data Release Frequency: Annually

WIP: Well Investigation Program Case List

Well Investigation Program case in the San Gabriel and San Fernando Valley area.

Date of Government Version: 03/01/2007 Date Data Arrived at EDR: 03/13/2007 Date Made Active in Reports: 04/06/2007

Number of Days to Update: 24

Source: Los Angeles Water Quality Control Board

Telephone: 213-576-6726 Last EDR Contact: 07/27/2007

Next Scheduled EDR Contact: 10/22/2007

Data Release Frequency: Varies

CDL: Clandestine Drug Labs

A listing of drug lab locations. Listing of a location in this database does not indicate that any illegal drug lab materials were or were not present there, and does not constitute a determination that the location either requires or does not require additional cleanup work.

Date of Government Version: 12/31/2006 Date Data Arrived at EDR: 03/07/2007 Date Made Active in Reports: 04/06/2007

Number of Days to Update: 30

Source: Department of Toxic Substances Control

Telephone: 916-255-6504 Last EDR Contact: 10/15/2007

Next Scheduled EDR Contact: 01/21/2008

Data Release Frequency: Varies

RESPONSE: State Response Sites

Identifies confirmed release sites where DTSC is involved in remediation, either in a lead or oversight capacity. These confirmed release sites are generally high-priority and high potential risk.

Date of Government Version: 08/28/2007 Date Data Arrived at EDR: 08/29/2007 Date Made Active in Reports: 09/26/2007

Number of Days to Update: 28

Source: Department of Toxic Substances Control

Telephone: 916-323-3400 Last EDR Contact: 08/29/2007

Next Scheduled EDR Contact: 11/26/2007 Data Release Frequency: Quarterly

HAZNET: Facility and Manifest Data

Facility and Manifest Data. The data is extracted from the copies of hazardous waste manifests received each year by the DTSC. The annual volume of manifests is typically 700,000 - 1,000,000 annually, representing approximately 350,000 - 500,000 shipments. Data are from the manifests submitted without correction, and therefore many contain some invalid values for data elements such as generator ID, TSD ID, waste category, and disposal method.

Date of Government Version: 12/31/2005 Date Data Arrived at EDR: 11/20/2006 Date Made Active in Reports: 01/03/2007

Number of Days to Update: 44

Source: California Environmental Protection Agency

Telephone: 916-255-1136 Last EDR Contact: 10/04/2007

Next Scheduled EDR Contact: 11/05/2007 Data Release Frequency: Annually

EMI: Emissions Inventory Data

Toxics and criteria pollutant emissions data collected by the ARB and local air pollution agencies.

Date of Government Version: 12/31/2005 Date Data Arrived at EDR: 04/17/2007 Date Made Active in Reports: 05/10/2007

Number of Days to Update: 23

Source: California Air Resources Board

Telephone: 916-322-2990 Last EDR Contact: 10/18/2007

Next Scheduled EDR Contact: 01/14/2008 Data Release Frequency: Varies

HAULERS: Registered Waste Tire Haulers Listing A listing of registered waste tire haulers.

Date of Government Version: 09/17/2007 Date Data Arrived at EDR: 09/18/2007 Date Made Active in Reports: 09/28/2007

Number of Days to Update: 10

Source: Integrated Waste Management Board

Telephone: 916-341-6422 Last EDR Contact: 09/10/2007

Next Scheduled EDR Contact: 12/10/2007

Data Release Frequency: Varies

ENVIROSTOR: EnviroStor Database

The Department of Toxic Substances Control's (DTSC's) Site Mitigation and Brownfields Reuse Program's (SMBRP's) EnviroStor database identifes sites that have known contamination or sites for which there may be reasons to investigate further. The database includes the following site types: Federal Superfund sites (National Priorities List (NPL)); State Response, including Military Facilities and State Superfund; Voluntary Cleanup; and School sites. EnviroStor provides similar information to the information that was available in CalSites, and provides additional site information, including, but not limited to, identification of formerly-contaminated properties that have been released for reuse, properties where environmental deed restrictions have been recorded to prevent inappropriate land uses, and risk characterization information that is used to assess potential impacts to public health and the environment at contaminated sites

Date of Government Version: 08/28/2007 Date Data Arrived at EDR: 08/29/2007 Date Made Active in Reports: 09/26/2007

Number of Days to Update: 28

Source: Department of Toxic Substances Control

Telephone: 916-323-3400 Last EDR Contact: 08/29/2007

Next Scheduled EDR Contact: 11/26/2007 Data Release Frequency: Quarterly

TRIBAL RECORDS

INDIAN RESERV: Indian Reservations

This map layer portrays Indian administered lands of the United States that have any area equal to or greater than 640 acres.

Date of Government Version: 12/31/2005 Date Data Arrived at EDR: 12/08/2006 Date Made Active in Reports: 01/11/2007

Number of Days to Update: 34

Source: USGS

Telephone: 202-208-3710 Last EDR Contact: 08/09/2007

Next Scheduled EDR Contact: 11/05/2007 Data Release Frequency: Semi-Annually

INDIAN LUST R7: Leaking Underground Storage Tanks on Indian Land

LUSTs on Indian land in Iowa, Kansas, and Nebraska

Date of Government Version: 06/01/2007 Date Data Arrived at EDR: 06/14/2007 Date Made Active in Reports: 07/05/2007

Number of Days to Update: 21

Source: EPA Region 7 Telephone: 913-551-7003 Last EDR Contact: 08/20/2007

Next Scheduled EDR Contact: 11/19/2007 Data Release Frequency: Varies

INDIAN LUST R6: Leaking Underground Storage Tanks on Indian Land

LUSTs on Indian land in New Mexico and Oklahoma.

Date of Government Version: 01/04/2005 Date Data Arrived at EDR: 01/21/2005 Date Made Active in Reports: 02/28/2005

Number of Days to Update: 38

Source: EPA Region 6 Telephone: 214-665-6597 Last EDR Contact: 10/18/2007

Next Scheduled EDR Contact: 11/19/2007 Data Release Frequency: Varies

INDIAN LUST R8: Leaking Underground Storage Tanks on Indian Land

LUSTs on Indian land in Colorado, Montana, North Dakota, South Dakota, Utah and Wyoming.

Date of Government Version: 08/27/2007 Date Data Arrived at EDR: 09/07/2007 Date Made Active in Reports: 10/11/2007

Number of Days to Update: 34

Source: EPA Region 8 Telephone: 303-312-6271 Last EDR Contact: 08/20/2007

Next Scheduled EDR Contact: 11/19/2007 Data Release Frequency: Quarterly

INDIAN LUST R4: Leaking Underground Storage Tanks on Indian Land LUSTs on Indian land in Florida, Mississippi and North Carolina.

Date of Government Version: 09/05/2007 Date Data Arrived at EDR: 10/02/2007 Date Made Active in Reports: 10/11/2007

Number of Days to Update: 9

Source: EPA Region 4 Telephone: 404-562-8677 Last EDR Contact: 08/20/2007

Next Scheduled EDR Contact: 11/19/2007 Data Release Frequency: Semi-Annually

INDIAN LUST R1: Leaking Underground Storage Tanks on Indian Land
A listing of leaking underground storage tank locations on Indian Land.

Date of Government Version: 12/01/2006 Date Data Arrived at EDR: 12/01/2006 Date Made Active in Reports: 01/29/2007

Number of Days to Update: 59

Source: EPA Region 1 Telephone: 617-918-1313 Last EDR Contact: 08/20/2007

Next Scheduled EDR Contact: 11/19/2007 Data Release Frequency: Varies

INDIAN LUST R10: Leaking Underground Storage Tanks on Indian Land LUSTs on Indian land in Alaska, Idaho, Oregon and Washington.

Date of Government Version: 09/12/2007 Date Data Arrived at EDR: 09/14/2007 Date Made Active in Reports: 10/11/2007

Number of Days to Update: 27

Source: EPA Region 10 Telephone: 206-553-2857 Last EDR Contact: 08/20/2007

Next Scheduled EDR Contact: 11/19/2007 Data Release Frequency: Quarterly

INDIAN LUST R9: Leaking Underground Storage Tanks on Indian Land LUSTs on Indian land in Arizona, California, New Mexico and Nevada

Date of Government Version: 09/11/2007 Date Data Arrived at EDR: 09/14/2007 Date Made Active in Reports: 10/11/2007

Number of Days to Update: 27

Source: Environmental Protection Agency

Telephone: 415-972-3372 Last EDR Contact: 08/20/2007

Next Scheduled EDR Contact: 11/19/2007 Data Release Frequency: Quarterly

INDIAN UST R7: Underground Storage Tanks on Indian Land

Date of Government Version: 06/01/2007 Date Data Arrived at EDR: 06/14/2007 Date Made Active in Reports: 07/05/2007

Number of Days to Update: 21

Source: EPA Region 7 Telephone: 913-551-7003 Last EDR Contact: 08/20/2007

Next Scheduled EDR Contact: 11/19/2007 Data Release Frequency: Varies

INDIAN UST R6: Underground Storage Tanks on Indian Land

Date of Government Version: 08/31/2007 Date Data Arrived at EDR: 08/31/2007 Date Made Active in Reports: 10/11/2007

Number of Days to Update: 41

Source: EPA Region 6 Telephone: 214-665-7591 Last EDR Contact: 08/20/2007

Next Scheduled EDR Contact: 11/19/2007 Data Release Frequency: Semi-Annually

INDIAN UST R9: Underground Storage Tanks on Indian Land

Date of Government Version: 09/11/2007 Date Data Arrived at EDR: 09/14/2007 Date Made Active in Reports: 10/11/2007

Number of Days to Update: 27

Source: EPA Region 9 Telephone: 415-972-3368 Last EDR Contact: 08/20/2007

Next Scheduled EDR Contact: 11/19/2007 Data Release Frequency: Quarterly

INDIAN UST R1: Underground Storage Tanks on Indian Land
A listing of underground storage tank locations on Indian Land.

Date of Government Version: 12/01/2006 Date Data Arrived at EDR: 12/01/2006 Date Made Active in Reports: 01/29/2007

Number of Days to Update: 59

Source: EPA, Region 1 Telephone: 617-918-1313 Last EDR Contact: 08/20/2007

Next Scheduled EDR Contact: 11/19/2007 Data Release Frequency: Varies

INDIAN UST R8: Underground Storage Tanks on Indian Land

Date of Government Version: 08/27/2007 Date Data Arrived at EDR: 09/07/2007 Date Made Active in Reports: 10/11/2007

Number of Days to Update: 34

Source: EPA Region 8 Telephone: 303-312-6137 Last EDR Contact: 08/20/2007

Next Scheduled EDR Contact: 11/19/2007 Data Release Frequency: Quarterly

INDIAN UST R4: Underground Storage Tanks on Indian Land

Date of Government Version: 09/05/2007 Date Data Arrived at EDR: 10/02/2007 Date Made Active in Reports: 10/11/2007

Number of Days to Update: 9

Source: EPA Region 4 Telephone: 404-562-9424 Last EDR Contact: 08/20/2007

Next Scheduled EDR Contact: 11/19/2007 Data Release Frequency: Semi-Annually

INDIAN UST R10: Underground Storage Tanks on Indian Land

Date of Government Version: 09/12/2007 Date Data Arrived at EDR: 09/14/2007 Date Made Active in Reports: 10/11/2007

Number of Days to Update: 27

Source: EPA Region 10 Telephone: 206-553-2857 Last EDR Contact: 08/20/2007

Next Scheduled EDR Contact: 11/19/2007 Data Release Frequency: Quarterly

INDIAN UST R5: Underground Storage Tanks on Indian Land

Date of Government Version: 12/02/2004 Date Data Arrived at EDR: 12/29/2004 Date Made Active in Reports: 02/04/2005

Number of Days to Update: 37

Source: EPA Region 5 Telephone: 312-886-6136 Last EDR Contact: 08/20/2007

Next Scheduled EDR Contact: 11/19/2007 Data Release Frequency: Varies

EDR PROPRIETARY RECORDS

Manufactured Gas Plants: EDR Proprietary Manufactured Gas Plants

The EDR Proprietary Manufactured Gas Plant Database includes records of coal gas plants (manufactured gas plants) compiled by EDR's researchers. Manufactured gas sites were used in the United States from the 1800's to 1950's to produce a gas that could be distributed and used as fuel. These plants used whale oil, rosin, coal, or a mixture of coal, oil, and water that also produced a significant amount of waste. Many of the byproducts of the gas production, such as coal tar (oily waste containing volatile and non-volatile chemicals), sludges, oils and other compounds are potentially hazardous to human health and the environment. The byproduct from this process was frequently disposed of directly at the plant site and can remain or spread slowly, serving as a continuous source of soil and groundwater contamination.

Date of Government Version: N/A Source: EDR, Inc.
Date Data Arrived at EDR: N/A Telephone: N/A
Date Made Active in Reports: N/A Last EDR Contact: N/A

Number of Days to Update: N/A Next Scheduled EDR Contact: N/A

FEDERAL RECORDS

COLLEGES: Integrated Postsecondary Education Data

The National Center for Education Statistics' primary database on integrated postsecondary education in the United

States.

Date of Government Version: N/A
Date Data Arrived at EDR: 10/12/2005
Date Made Active in Reports: N/A
Number of Days to Update: 0

Source: National Center for Education Statistics
Telephone: 202-502-7300
Last EDR Contact: 09/22/2006
Next Scheduled EDR Contact: N/A

Data Release Frequency: N/A

Data Release Frequency: No Update Planned

PUBLIC SCHOOLS: Public Schools

The National Center for Education Statistics' primary database on elementary and secondary public education in the United States. It is a comprehensive, annual, national statistical database of all public elementary and secondary

schools and school districts, which contains data that are comparable across all states.

Date of Government Version: N/A Source: National Center for Education statistics
Date Data Arrived at EDR: 07/13/2004
Date Made Active in Reports: N/A Last EDR Contact: 10/10/2007

Number of Days to Update: 0 Next Scheduled EDR Contact: 01/07/2008

Data Release Frequency: N/A

PRIVATE SCHOOLS: Private Schools of the United States

The National Center for Education Statistics' primary database on private school locations in the United States.

Date of Government Version: N/A
Date Data Arrived at EDR: 10/07/2005
Date Made Active in Reports: N/A
Number of Days to Update: 0

Source: National Center for Education Statistics
Telephone: 202-502-7300
Last EDR Contact: 09/22/2006
Next Scheduled EDR Contact: N/A

Data Release Frequency: N/A

NURSING HOMES: Directory of Nursing Homes

Information on Medicare and Medicaid certified nursing homes in the United States.

Date of Government Version: N/A Source: N/A

Date Data Arrived at EDR: 10/11/2005

Date Made Active in Reports: N/A

Number of Days to Update: 0

Date Date Arrived at EDR: 10/11/2005

Last EDR Contact: 09/22/2006

Next Scheduled EDR Contact: N/A

Data Release Frequency: N/A

MEDICAL CENTERS: Provider of Services Listing

A listing of hospitals with Medicare provider number, produced by Centers of Medicare & Medicaid Services, a federal

agency within the U.S. Department of Health & Human Services.

Date of Government Version: 06/01/1998
Date Data Arrived at EDR: 11/10/2005
Date Made Active in Reports: N/A
Number of Days to Update: 0

Source: Centers for Medicare & Medicaid Services

Telephone: 410-786-3000 Last EDR Contact: 01/12/2007 Next Scheduled EDR Contact: N/A Data Release Frequency: N/A

HOSPITALS: AHA Hospital Guide

The database includes a listing of hospitals based on the American Hospital Association's annual survey of hospitals.

Date of Government Version: N/A Date Data Arrived at EDR: 10/19/1994 Date Made Active in Reports: N/A Number of Days to Update: 0

Source: American Hospital Association Telephone: 800-242-2626 Last EDR Contact: 09/22/2006 Next Scheduled EDR Contact: N/A Data Release Frequency: N/A

COUNTY RECORDS

ALAMEDA COUNTY:

Contaminated Sites

A listing of contaminated sites overseen by the Toxic Release Program (oil and groundwater contamination from chemical releases and spills) and the Leaking Underground Storage Tank Program (soil and ground water contamination from leaking petroleum USTs).

Date of Government Version: 08/03/2007 Date Data Arrived at EDR: 08/07/2007 Date Made Active in Reports: 09/26/2007

Number of Days to Update: 50

Source: Alameda County Environmental Health Services

Telephone: 510-567-6700 Last EDR Contact: 10/22/2007

Next Scheduled EDR Contact: 01/21/2008 Data Release Frequency: Semi-Annually

Underground Tanks

Underground storage tank sites located in Alameda county.

Date of Government Version: 08/03/2007 Date Data Arrived at EDR: 08/07/2007 Date Made Active in Reports: 09/24/2007

Number of Days to Update: 48

Source: Alameda County Environmental Health Services

Telephone: 510-567-6700 Last EDR Contact: 10/22/2007

Next Scheduled EDR Contact: 01/21/2008 Data Release Frequency: Semi-Annually

CONTRA COSTA COUNTY:

Site List

List includes sites from the underground tank, hazardous waste generator and business plan/2185 programs.

Date of Government Version: 09/11/2007 Date Data Arrived at EDR: 09/14/2007 Date Made Active in Reports: 09/28/2007

Number of Days to Update: 14

Source: Contra Costa Health Services Department

Telephone: 925-646-2286 Last EDR Contact: 09/10/2007

Next Scheduled EDR Contact: 11/26/2007 Data Release Frequency: Semi-Annually

FRESNO COUNTY:

CUPA Resources List

Certified Unified Program Agency. CUPA's are responsible for implementing a unified hazardous materials and hazardous waste management regulatory program. The agency provides oversight of businesses that deal with hazardous materials, operate underground storage tanks or aboveground storage tanks.

Date of Government Version: 07/16/2007 Date Data Arrived at EDR: 07/17/2007 Date Made Active in Reports: 08/09/2007

Number of Days to Update: 23

Source: Dept. of Community Health Telephone: 559-445-3271 Last EDR Contact: 08/06/2007

Next Scheduled EDR Contact: 11/05/2007 Data Release Frequency: Semi-Annually

KERN COUNTY:

Underground Storage Tank Sites & Tank Listing

Kern County Sites and Tanks Listing.

Date of Government Version: 06/20/2007 Date Data Arrived at EDR: 06/21/2007 Date Made Active in Reports: 07/25/2007

Number of Days to Update: 34

Source: Kern County Environment Health Services Department

Telephone: 661-862-8700 Last EDR Contact: 09/17/2007

Next Scheduled EDR Contact: 12/03/2007 Data Release Frequency: Quarterly

LOS ANGELES COUNTY:

San Gabriel Valley Areas of Concern

San Gabriel Valley areas where VOC contamination is at or above the MCL as designated by region 9 EPA office.

Date of Government Version: 12/31/1998 Date Data Arrived at EDR: 07/07/1999 Date Made Active in Reports: N/A

Number of Days to Update: 0

Source: EPA Region 9 Telephone: 415-972-3178 Last EDR Contact: 07/16/2007

Next Scheduled EDR Contact: 10/15/2007 Data Release Frequency: No Update Planned

HMS: Street Number List

Industrial Waste and Underground Storage Tank Sites.

Date of Government Version: 05/31/2007 Date Data Arrived at EDR: 08/27/2007 Date Made Active in Reports: 09/26/2007

Number of Days to Update: 30

Source: Department of Public Works

Telephone: 626-458-3517 Last EDR Contact: 08/13/2007

Next Scheduled EDR Contact: 11/12/2007 Data Release Frequency: Semi-Annually

List of Solid Waste Facilities

Solid Waste Facilities in Los Angeles County.

Date of Government Version: 08/17/2007 Date Data Arrived at EDR: 09/24/2007 Date Made Active in Reports: 09/28/2007

Number of Days to Update: 4

Source: La County Department of Public Works

Telephone: 818-458-5185 Last EDR Contact: 08/17/2007

Next Scheduled EDR Contact: 11/12/2007 Data Release Frequency: Varies

City of Los Angeles Landfills

Landfills owned and maintained by the City of Los Angeles.

Date of Government Version: 03/01/2007 Date Data Arrived at EDR: 03/27/2007 Date Made Active in Reports: 04/27/2007

Number of Days to Update: 31

Source: Engineering & Construction Division

Telephone: 213-473-7869 Last EDR Contact: 09/10/2007

Next Scheduled EDR Contact: 12/10/2007 Data Release Frequency: Varies

Site Mitigation List

Industrial sites that have had some sort of spill or complaint.

Date of Government Version: 05/30/2007 Date Data Arrived at EDR: 07/11/2007 Date Made Active in Reports: 08/09/2007

Number of Days to Update: 29

Source: Community Health Services Telephone: 323-890-7806 Last EDR Contact: 09/20/2007

Next Scheduled EDR Contact: 11/12/2007 Data Release Frequency: Annually

City of El Segundo Underground Storage Tank

Underground storage tank sites located in El Segundo city.

Date of Government Version: 05/14/2007 Date Data Arrived at EDR: 05/15/2007 Date Made Active in Reports: 06/25/2007

Number of Days to Update: 41

Source: City of El Segundo Fire Department

Telephone: 310-524-2236 Last EDR Contact: 08/13/2007

Next Scheduled EDR Contact: 11/12/2007 Data Release Frequency: Semi-Annually

City of Long Beach Underground Storage Tank

Underground storage tank sites located in the city of Long Beach.

Date of Government Version: 03/28/2003 Date Data Arrived at EDR: 10/23/2003 Date Made Active in Reports: 11/26/2003

Number of Days to Update: 34

Source: City of Long Beach Fire Department

Telephone: 562-570-2563 Last EDR Contact: 08/23/2007

Next Scheduled EDR Contact: 11/19/2007 Data Release Frequency: Annually

City of Torrance Underground Storage Tank

Underground storage tank sites located in the city of Torrance.

Date of Government Version: 05/29/2007 Date Data Arrived at EDR: 05/29/2007 Date Made Active in Reports: 06/25/2007

Number of Days to Update: 27

Source: City of Torrance Fire Department

Telephone: 310-618-2973 Last EDR Contact: 09/24/2007

Next Scheduled EDR Contact: 11/12/2007 Data Release Frequency: Semi-Annually

MARIN COUNTY:

Underground Storage Tank Sites

Currently permitted USTs in Marin County.

Date of Government Version: 05/08/2007 Date Data Arrived at EDR: 06/08/2007 Date Made Active in Reports: 07/25/2007

Number of Days to Update: 47

Source: Public Works Department Waste Management

Telephone: 415-499-6647 Last EDR Contact: 07/30/2007

Next Scheduled EDR Contact: 10/29/2007 Data Release Frequency: Semi-Annually

NAPA COUNTY:

Sites With Reported Contamination

A listing of leaking underground storage tank sites located in Napa county.

Date of Government Version: 09/24/2007 Date Data Arrived at EDR: 09/25/2007 Date Made Active in Reports: 09/28/2007

Number of Days to Update: 3

Source: Napa County Department of Environmental Management

Telephone: 707-253-4269 Last EDR Contact: 09/24/2007

Next Scheduled EDR Contact: 12/24/2007 Data Release Frequency: Semi-Annually

Closed and Operating Underground Storage Tank Sites

Underground storage tank sites located in Napa county.

Date of Government Version: 07/24/2007 Date Data Arrived at EDR: 07/27/2007 Date Made Active in Reports: 09/07/2007

Number of Days to Update: 42

Source: Napa County Department of Environmental Management

Telephone: 707-253-4269 Last EDR Contact: 09/24/2007

Next Scheduled EDR Contact: 12/24/2007 Data Release Frequency: Annually

ORANGE COUNTY:

List of Industrial Site Cleanups

Petroleum and non-petroleum spills.

Date of Government Version: 06/01/2007 Date Data Arrived at EDR: 06/19/2007 Date Made Active in Reports: 06/29/2007

Number of Days to Update: 10

Source: Health Care Agency Telephone: 714-834-3446 Last EDR Contact: 08/31/2007

Next Scheduled EDR Contact: 12/03/2007 Data Release Frequency: Annually

List of Underground Storage Tank Cleanups

Orange County Underground Storage Tank Cleanups (LUST).

Date of Government Version: 06/01/2007 Date Data Arrived at EDR: 06/19/2007 Date Made Active in Reports: 06/29/2007

Number of Days to Update: 10

Source: Health Care Agency Telephone: 714-834-3446 Last EDR Contact: 08/31/2007

Next Scheduled EDR Contact: 12/03/2007 Data Release Frequency: Quarterly

List of Underground Storage Tank Facilities

Orange County Underground Storage Tank Facilities (UST).

Date of Government Version: 06/01/2007 Date Data Arrived at EDR: 06/19/2007 Date Made Active in Reports: 07/25/2007

Number of Days to Update: 36

Source: Health Care Agency Telephone: 714-834-3446 Last EDR Contact: 08/31/2007

Next Scheduled EDR Contact: 12/03/2007 Data Release Frequency: Quarterly

PLACER COUNTY:

Master List of Facilities

List includes aboveground tanks, underground tanks and cleanup sites.

Date of Government Version: 07/23/2007 Date Data Arrived at EDR: 07/23/2007 Date Made Active in Reports: 08/09/2007

Number of Days to Update: 17

Source: Placer County Health and Human Services

Telephone: 530-889-7312 Last EDR Contact: 09/17/2007

Next Scheduled EDR Contact: 12/17/2007 Data Release Frequency: Semi-Annually

RIVERSIDE COUNTY:

Listing of Underground Tank Cleanup Sites

Riverside County Underground Storage Tank Cleanup Sites (LUST).

Date of Government Version: 08/06/2007 Date Data Arrived at EDR: 08/07/2007 Date Made Active in Reports: 09/26/2007

Number of Days to Update: 50

Source: Department of Public Health

Telephone: 951-358-5055 Last EDR Contact: 10/15/2007

Next Scheduled EDR Contact: 01/14/2008 Data Release Frequency: Quarterly

Underground Storage Tank Tank List

Underground storage tank sites located in Riverside county.

Date of Government Version: 08/06/2007 Date Data Arrived at EDR: 08/07/2007 Date Made Active in Reports: 09/24/2007

Number of Days to Update: 48

Source: Health Services Agency Telephone: 951-358-5055 Last EDR Contact: 10/15/2007

Next Scheduled EDR Contact: 01/14/2008 Data Release Frequency: Quarterly

SACRAMENTO COUNTY:

Contaminated Sites

List of sites where unauthorized releases of potentially hazardous materials have occurred.

Date of Government Version: 08/07/2007 Date Data Arrived at EDR: 08/08/2007 Date Made Active in Reports: 09/26/2007

Number of Days to Update: 49

Source: Sacramento County Environmental Management

Telephone: 916-875-8406 Last EDR Contact: 07/31/2007

Next Scheduled EDR Contact: 10/29/2007 Data Release Frequency: Quarterly

ML - Regulatory Compliance Master List

Any business that has hazardous materials on site - hazardous material storage sites, underground storage tanks, waste generators.

Date of Government Version: 08/07/2007 Date Data Arrived at EDR: 08/08/2007 Date Made Active in Reports: 09/26/2007

Number of Days to Update: 49

Source: Sacramento County Environmental Management

Telephone: 916-875-8406 Last EDR Contact: 07/31/2007

Next Scheduled EDR Contact: 10/29/2007 Data Release Frequency: Quarterly

SAN BERNARDINO COUNTY:

Hazardous Material Permits

This listing includes underground storage tanks, medical waste handlers/generators, hazardous materials handlers, hazardous waste generators, and waste oil generators/handlers.

Date of Government Version: 06/27/2007 Date Data Arrived at EDR: 06/29/2007 Date Made Active in Reports: 08/09/2007

Number of Days to Update: 41

Source: San Bernardino County Fire Department Hazardous Materials Division

Telephone: 909-387-3041 Last EDR Contact: 09/04/2007

Next Scheduled EDR Contact: 12/03/2007 Data Release Frequency: Quarterly

SAN DIEGO COUNTY:

Hazardous Materials Management Division Database

The database includes: HE58 - This report contains the business name, site address, business phone number, establishment 'H' permit number, type of permit, and the business status. HE17 - In addition to providing the same information provided in the HE58 listing, HE17 provides inspection dates, violations received by the establishment, hazardous waste generated, the quantity, method of storage, treatment/disposal of waste and the hauler, and information on underground storage tanks. Unauthorized Release List - Includes a summary of environmental contamination cases in San Diego County (underground tank cases, non-tank cases, groundwater contamination, and soil contamination are included.)

Date of Government Version: 05/16/2005 Date Data Arrived at EDR: 05/18/2005 Date Made Active in Reports: 06/16/2005

Number of Days to Update: 29

Source: Hazardous Materials Management Division

Telephone: 619-338-2268 Last EDR Contact: 10/05/2007

Next Scheduled EDR Contact: 12/31/2007 Data Release Frequency: Quarterly

Solid Waste Facilities

San Diego County Solid Waste Facilities.

Date of Government Version: 11/01/2006 Date Data Arrived at EDR: 01/03/2007 Date Made Active in Reports: 01/24/2007

Number of Days to Update: 21

Source: Department of Health Services

Telephone: 619-338-2209 Last EDR Contact: 09/04/2007

Next Scheduled EDR Contact: 11/19/2007

Data Release Frequency: Varies

Environmental Case Listing

The listing contains all underground tank release cases and projects pertaining to properties contaminated with hazardous substances that are actively under review by the Site Assessment and Mitigation Program.

Date of Government Version: 06/27/2007 Date Data Arrived at EDR: 07/20/2007 Date Made Active in Reports: 08/09/2007

Number of Days to Update: 20

Source: San Diego County Department of Environmental Health

Telephone: 619-338-2371 Last EDR Contact: 10/03/2007

Next Scheduled EDR Contact: 12/31/2007 Data Release Frequency: Varies

SAN FRANCISCO COUNTY:

Local Oversite Facilities

A listing of leaking underground storage tank sites located in San Francisco county.

Date of Government Version: 09/07/2007 Date Data Arrived at EDR: 09/07/2007 Date Made Active in Reports: 09/28/2007

Number of Days to Update: 21

Source: Department Of Public Health San Francisco County

Telephone: 415-252-3920 Last EDR Contact: 09/04/2007

Next Scheduled EDR Contact: 12/03/2007 Data Release Frequency: Quarterly

Underground Storage Tank Information

Underground storage tank sites located in San Francisco county.

Date of Government Version: 09/07/2007 Date Data Arrived at EDR: 09/07/2007 Date Made Active in Reports: 09/24/2007

Number of Days to Update: 17

Source: Department of Public Health Telephone: 415-252-3920

Last EDR Contact: 09/04/2007

Next Scheduled EDR Contact: 12/03/2007 Data Release Frequency: Quarterly

SAN JOAQUIN COUNTY:

San Joaquin Co. UST

A listing of underground storage tank locations in San Joaquin county.

Date of Government Version: 08/21/2007 Date Data Arrived at EDR: 08/22/2007 Date Made Active in Reports: 09/24/2007

Number of Days to Update: 33

Source: Environmental Health Department

Telephone: N/A

Last EDR Contact: 10/15/2007

Next Scheduled EDR Contact: 01/14/2008 Data Release Frequency: Semi-Annually

SAN MATEO COUNTY:

Business Inventory

List includes Hazardous Materials Business Plan, hazardous waste generators, and underground storage tanks.

Date of Government Version: 07/30/2007 Date Data Arrived at EDR: 07/30/2007 Date Made Active in Reports: 08/09/2007

Number of Days to Update: 10

Source: San Mateo County Environmental Health Services Division

Telephone: 650-363-1921 Last EDR Contact: 10/09/2007

Next Scheduled EDR Contact: 01/07/2008 Data Release Frequency: Annually

Fuel Leak List

A listing of leaking underground storage tank sites located in San Mateo county.

Date of Government Version: 07/09/2007 Date Data Arrived at EDR: 07/10/2007 Date Made Active in Reports: 08/09/2007

Number of Days to Update: 30

Source: San Mateo County Environmental Health Services Division

Telephone: 650-363-1921 Last EDR Contact: 10/09/2007

Next Scheduled EDR Contact: 01/07/2008 Data Release Frequency: Semi-Annually

SANTA CLARA COUNTY:

HIST LUST - Fuel Leak Site Activity Report

A listing of open and closed leaking underground storage tanks. This listing is no longer updated by the county. Leaking underground storage tanks are now handled by the Department of Environmental Health.

Date of Government Version: 03/29/2005 Date Data Arrived at EDR: 03/30/2005 Date Made Active in Reports: 04/21/2005

Number of Days to Update: 22

Source: Santa Clara Valley Water District

Telephone: 408-265-2600 Last EDR Contact: 09/24/2007

Next Scheduled EDR Contact: 12/24/2007 Data Release Frequency: No Update Planned

LOP Listing

A listing of leaking underground storage tanks located in Santa Clara county.

Date of Government Version: 03/26/2007 Date Data Arrived at EDR: 03/27/2007 Date Made Active in Reports: 04/27/2007

Number of Days to Update: 31

Source: Department of Environmental Health

Telephone: 408-918-3417 Last EDR Contact: 09/24/2007

Next Scheduled EDR Contact: 12/24/2007 Data Release Frequency: Varies

Hazardous Material Facilities

Hazardous material facilities, including underground storage tank sites.

Date of Government Version: 09/17/2007 Date Data Arrived at EDR: 09/17/2007 Date Made Active in Reports: 09/28/2007

Number of Days to Update: 11

Source: City of San Jose Fire Department

Telephone: 408-277-4659 Last EDR Contact: 09/17/2007

Next Scheduled EDR Contact: 12/03/2007 Data Release Frequency: Annually

SOLANO COUNTY:

Leaking Underground Storage Tanks

A listing of leaking underground storage tank sites located in Solano county.

Date of Government Version: 07/09/2007 Date Data Arrived at EDR: 08/03/2007 Date Made Active in Reports: 08/09/2007

Number of Days to Update: 6

Source: Solano County Department of Environmental Management

Telephone: 707-784-6770 Last EDR Contact: 09/24/2007

Next Scheduled EDR Contact: 12/24/2007 Data Release Frequency: Quarterly

Underground Storage Tanks

Underground storage tank sites located in Solano county.

Date of Government Version: 07/09/2007 Date Data Arrived at EDR: 08/03/2007 Date Made Active in Reports: 09/24/2007

Number of Days to Update: 52

Source: Solano County Department of Environmental Management

Telephone: 707-784-6770 Last EDR Contact: 09/24/2007

Next Scheduled EDR Contact: 12/24/2007 Data Release Frequency: Quarterly

SONOMA COUNTY:

Leaking Underground Storage Tank Sites

A listing of leaking underground storage tank sites located in Sonoma county.

Date of Government Version: 07/09/2007 Date Data Arrived at EDR: 07/09/2007 Date Made Active in Reports: 08/09/2007

Number of Days to Update: 31

Source: Department of Health Services

Telephone: 707-565-6565 Last EDR Contact: 10/22/2007

Next Scheduled EDR Contact: 01/21/2008 Data Release Frequency: Quarterly

SUTTER COUNTY:

Underground Storage Tanks

Underground storage tank sites located in Sutter county.

Date of Government Version: 05/04/2007 Date Data Arrived at EDR: 05/04/2007 Date Made Active in Reports: 05/24/2007

Number of Days to Update: 20

Source: Sutter County Department of Agriculture

Telephone: 530-822-7500 Last EDR Contact: 10/01/2007

Next Scheduled EDR Contact: 12/31/2007 Data Release Frequency: Semi-Annually

VENTURA COUNTY:

Business Plan, Hazardous Waste Producers, and Operating Underground Tanks

The BWT list indicates by site address whether the Environmental Health Division has Business Plan (B), Waste Producer (W), and/or Underground Tank (T) information.

Date of Government Version: 05/30/2007 Date Data Arrived at EDR: 06/22/2007 Date Made Active in Reports: 06/29/2007

Number of Days to Update: 7

Source: Ventura County Environmental Health Division

Telephone: 805-654-2813 Last EDR Contact: 09/12/2007

Next Scheduled EDR Contact: 12/10/2007 Data Release Frequency: Quarterly

Inventory of Illegal Abandoned and Inactive Sites

Ventura County Inventory of Closed, Illegal Abandoned, and Inactive Sites.

Date of Government Version: 08/01/2007 Date Data Arrived at EDR: 08/29/2007 Date Made Active in Reports: 09/26/2007

Number of Days to Update: 28

Source: Environmental Health Division

Telephone: 805-654-2813 Last EDR Contact: 08/21/2007

Next Scheduled EDR Contact: 11/19/2007 Data Release Frequency: Annually

Listing of Underground Tank Cleanup Sites

Ventura County Underground Storage Tank Cleanup Sites (LUST).

Date of Government Version: 06/05/2007 Date Data Arrived at EDR: 06/21/2007 Date Made Active in Reports: 06/29/2007

Number of Days to Update: 8

Source: Environmental Health Division

Telephone: 805-654-2813 Last EDR Contact: 09/12/2007

Next Scheduled EDR Contact: 12/10/2007 Data Release Frequency: Quarterly

Underground Tank Closed Sites List

Ventura County Operating Underground Storage Tank Sites (UST)/Underground Tank Closed Sites List.

Date of Government Version: 06/26/2007 Date Data Arrived at EDR: 07/27/2007 Date Made Active in Reports: 09/07/2007

Number of Days to Update: 42

Source: Environmental Health Division

Telephone: 805-654-2813 Last EDR Contact: 10/11/2007

Next Scheduled EDR Contact: 01/07/2008 Data Release Frequency: Quarterly

YOLO COUNTY:

Underground Storage Tank Comprehensive Facility Report

Underground storage tank sites located in Yolo county.

Date of Government Version: 07/30/2007 Date Data Arrived at EDR: 09/04/2007 Date Made Active in Reports: 09/24/2007

Number of Days to Update: 20

Source: Yolo County Department of Health

Telephone: 530-666-8646 Last EDR Contact: 10/15/2007

Next Scheduled EDR Contact: 01/14/2008 Data Release Frequency: Annually

OTHER DATABASE(S)

Depending on the geographic area covered by this report, the data provided in these specialty databases may or may not be complete. For example, the existence of wetlands information data in a specific report does not mean that all wetlands in the area covered by the report are included. Moreover, the absence of any reported wetlands information does not necessarily mean that wetlands do not exist in the area covered by the report.

CT MANIFEST: Hazardous Waste Manifest Data

Facility and manifest data. Manifest is a document that lists and tracks hazardous waste from the generator through transporters to a tsd facility.

Date of Government Version: 12/31/2005 Date Data Arrived at EDR: 06/15/2007 Date Made Active in Reports: 08/20/2007

Number of Days to Update: 66

Source: Department of Environmental Protection

Telephone: 860-424-3375 Last EDR Contact: 09/12/2007

Next Scheduled EDR Contact: 12/10/2007 Data Release Frequency: Annually

NJ MANIFEST: Manifest Information

Hazardous waste manifest information.

Date of Government Version: 04/01/2007 Date Data Arrived at EDR: 04/05/2007 Date Made Active in Reports: 05/08/2007

Number of Days to Update: 33

Source: Department of Environmental Protection

Telephone: N/A

Last EDR Contact: 10/16/2007

Next Scheduled EDR Contact: 12/31/2007 Data Release Frequency: Annually

NY MANIFEST: Facility and Manifest Data

Manifest is a document that lists and tracks hazardous waste from the generator through transporters to a TSD

facility.

Date of Government Version: 08/27/2007 Date Data Arrived at EDR: 08/30/2007 Date Made Active in Reports: 09/21/2007

Number of Days to Update: 22

Source: Department of Environmental Conservation

Telephone: 518-402-8651 Last EDR Contact: 08/30/2007

Next Scheduled EDR Contact: 11/26/2007 Data Release Frequency: Annually

PA MANIFEST: Manifest Information

Hazardous waste manifest information.

Date of Government Version: 12/31/2006 Date Data Arrived at EDR: 08/23/2007 Date Made Active in Reports: 09/27/2007

Number of Days to Update: 35

Source: Department of Environmental Protection

Telephone: N/A

Last EDR Contact: 09/10/2007

Next Scheduled EDR Contact: 12/10/2007 Data Release Frequency: Annually

RI MANIFEST: Manifest information

Hazardous waste manifest information

Date of Government Version: 04/09/2007 Date Data Arrived at EDR: 04/12/2007 Date Made Active in Reports: 04/27/2007

Number of Days to Update: 15

Source: Department of Environmental Management

Telephone: 401-222-2797 Last EDR Contact: 10/16/2007

Next Scheduled EDR Contact: 12/17/2007 Data Release Frequency: Annually

WI MANIFEST: Manifest Information

Hazardous waste manifest information.

Date of Government Version: 12/31/2006 Date Data Arrived at EDR: 04/27/2007 Date Made Active in Reports: 06/08/2007

Number of Days to Update: 42

Source: Department of Natural Resources

Telephone: N/A

Last EDR Contact: 10/09/2007

Next Scheduled EDR Contact: 01/07/2008 Data Release Frequency: Annually

Oil/Gas Pipelines: This data was obtained by EDR from the USGS in 1994. It is referred to by USGS as GeoData Digital Line Graphs from 1:100,000-Scale Maps. It was extracted from the transportation category including some oil, but primarily gas pipelines.

Electric Power Transmission Line Data

Source: PennWell Corporation Telephone: (800) 823-6277

This map includes information copyrighted by PennWell Corporation. This information is provided on a best effort basis and PennWell Corporation does not guarantee its accuracy nor warrant its fitness for any particular purpose. Such information has been reprinted with the permission of PennWell.

Sensitive Receptors: There are individuals deemed sensitive receptors due to their fragile immune systems and special sensitivity to environmental discharges. These sensitive receptors typically include the elderly, the sick, and children. While the location of all sensitive receptors cannot be determined, EDR indicates those buildings and facilities - schools, daycares, hospitals, medical centers, and nursing homes - where individuals who are sensitive receptors are likely to be located.

AHA Hospitals:

Source: American Hospital Association, Inc.

Telephone: 312-280-5991

The database includes a listing of hospitals based on the American Hospital Association's annual survey of hospitals.

Medical Centers: Provider of Services Listing

Source: Centers for Medicare & Medicaid Services

Telephone: 410-786-3000

A listing of hospitals with Medicare provider number, produced by Centers of Medicare & Medicaid Services,

a federal agency within the U.S. Department of Health and Human Services.

Nursing Homes

Source: National Institutes of Health

Telephone: 301-594-6248

Information on Medicare and Medicaid certified nursing homes in the United States.

Public Schools

Source: National Center for Education Statistics

Telephone: 202-502-7300

The National Center for Education Statistics' primary database on elementary

and secondary public education in the United States. It is a comprehensive, annual, national statistical database of all public elementary and secondary schools and school districts, which contains data that are comparable across all states.

Private Schools

Source: National Center for Education Statistics

Telephone: 202-502-7300

The National Center for Education Statistics' primary database on private school locations in the United States.

Daycare Centers: Licensed Facilities Source: Department of Social Services

Telephone: 916-657-4041

Flood Zone Data: This data, available in select counties across the country, was obtained by EDR in 1999 from the Federal Emergency Management Agency (FEMA). Data depicts 100-year and 500-year flood zones as defined by FEMA.

NWI: National Wetlands Inventory. This data, available in select counties across the country, was obtained by EDR in 2002 and 2005 from the U.S. Fish and Wildlife Service.

STREET AND ADDRESS INFORMATION

© 2007 Tele Atlas North America, Inc. All rights reserved. This material is proprietary and the subject of copyright protection and other intellectual property rights owned by or licensed to Tele Atlas North America, Inc. The use of this material is subject to the terms of a license agreement. You will be held liable for any unauthorized copying or disclosure of this material.

GEOCHECK®- PHYSICAL SETTING SOURCE ADDENDUM

TARGET PROPERTY ADDRESS

SAN DIEGO COMMUNITY POWER PROJECT SANTEE LAKES BOULEVARD SANTEE, CA 92071

TARGET PROPERTY COORDINATES

Latitude (North): 32.87950 - 32° 52′ 46.2″ Longitude (West): 117.0062 - 117° 0′ 22.3″

Universal Tranverse Mercator: Zone 11 UTM X (Meters): 499420.0 UTM Y (Meters): 3637737.8

Elevation: 508 ft. above sea level

USGS TOPOGRAPHIC MAP

Target Property Map: 32117-H1 POWAY, CA

Most Recent Revision: 1975

East Map: 32116-H8 SAN VICENTE RESERVOIR, CA

Most Recent Revision: 1975

Southeast Map: 32116-G8 EL CAJON, CA

Most Recent Revision: 1975

South Map: 32117-G1 LA MESA, CA

Most Recent Revision: 1975

EDR's GeoCheck Physical Setting Source Addendum is provided to assist the environmental professional in forming an opinion about the impact of potential contaminant migration.

Assessment of the impact of contaminant migration generally has two principle investigative components:

- 1. Groundwater flow direction, and
- 2. Groundwater flow velocity.

Groundwater flow direction may be impacted by surface topography, hydrology, hydrogeology, characteristics of the soil, and nearby wells. Groundwater flow velocity is generally impacted by the nature of the geologic strata.

GROUNDWATER FLOW DIRECTION INFORMATION

Groundwater flow direction for a particular site is best determined by a qualified environmental professional using site-specific well data. If such data is not reasonably ascertainable, it may be necessary to rely on other sources of information, such as surface topographic information, hydrologic information, hydrogeologic data collected on nearby properties, and regional groundwater flow information (from deep aquifers).

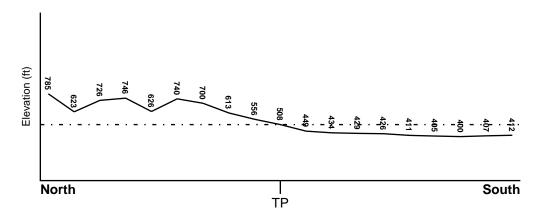
TOPOGRAPHIC INFORMATION

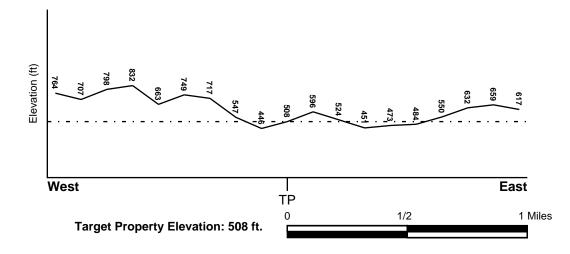
Surface topography may be indicative of the direction of surficial groundwater flow. This information can be used to assist the environmental professional in forming an opinion about the impact of nearby contaminated properties or, should contamination exist on the target property, what downgradient sites might be impacted.

TARGET PROPERTY TOPOGRAPHY

General Topographic Gradient: General SSE

SURROUNDING TOPOGRAPHY: ELEVATION PROFILES





Source: Topography has been determined from the USGS 7.5' Digital Elevation Model and should be evaluated on a relative (not an absolute) basis. Relative elevation information between sites of close proximity should be field verified.

HYDROLOGIC INFORMATION

Surface water can act as a hydrologic barrier to groundwater flow. Such hydrologic information can be used to assist the environmental professional in forming an opinion about the impact of nearby contaminated properties or, should contamination exist on the target property, what downgradient sites might be impacted.

Refer to the Physical Setting Source Map following this summary for hydrologic information (major waterways and bodies of water).

FEMA FLOOD ZONE

Target Property County FEMA Flood
Electronic Data

SAN DIEGO, CA Not Available

Flood Plain Panel at Target Property: Not Reported

Additional Panels in search area: Not Reported

NATIONAL WETLAND INVENTORY

NWI Quad at Target Property Data Coverage

POWAY YES - refer to the Overview Map and Detail Map

HYDROGEOLOGIC INFORMATION

Hydrogeologic information obtained by installation of wells on a specific site can often be an indicator of groundwater flow direction in the immediate area. Such hydrogeologic information can be used to assist the environmental professional in forming an opinion about the impact of nearby contaminated properties or, should contamination exist on the target property, what downgradient sites might be impacted.

Site-Specific Hydrogeological Data*:

Search Radius: 1.25 miles Status: Not found

AQUIFLOW®

Search Radius: 1.000 Mile.

EDR has developed the AQUIFLOW Information System to provide data on the general direction of groundwater flow at specific points. EDR has reviewed reports submitted by environmental professionals to regulatory authorities at select sites and has extracted the date of the report, groundwater flow direction as determined hydrogeologically, and the depth to water table.

 MAP ID
 FROM TP
 GROUNDWATER FLOW

 Not Reported
 GROUNDWATER FLOW

^{*©1996} Site-specific hydrogeological data gathered by CERCLIS Alerts, Inc., Bainbridge Island, WA. All rights reserved. All of the information and opinions presented are those of the cited EPA report(s), which were completed under a Comprehensive Environmental Response Compensation and Liability Information System (CERCLIS) investigation.

GROUNDWATER FLOW VELOCITY INFORMATION

Groundwater flow velocity information for a particular site is best determined by a qualified environmental professional using site specific geologic and soil strata data. If such data are not reasonably ascertainable, it may be necessary to rely on other sources of information, including geologic age identification, rock stratigraphic unit and soil characteristics data collected on nearby properties and regional soil information. In general, contaminant plumes move more quickly through sandy-gravelly types of soils than silty-clayey types of soils.

GEOLOGIC INFORMATION IN GENERAL AREA OF TARGET PROPERTY

Geologic information can be used by the environmental professional in forming an opinion about the relative speed at which contaminant migration may be occurring.

ROCK STRATIGRAPHIC UNIT

GEOLOGIC AGE IDENTIFICATION

Era: Mesozoic Category: Plutonic and Intrusive Rocks

System: Cretaceous

Series: Cretaceous granitic rocks

Code: Kg (decoded above as Era, System & Series)

Geologic Age and Rock Stratigraphic Unit Source: P.G. Schruben, R.E. Arndt and W.J. Bawiec, Geology of the Conterminous U.S. at 1:2,500,000 Scale - a digital representation of the 1974 P.B. King and H.M. Beikman Map, USGS Digital Data Series DDS - 11 (1994).

DOMINANT SOIL COMPOSITION IN GENERAL AREA OF TARGET PROPERTY

The U.S. Department of Agriculture's (USDA) Soil Conservation Service (SCS) leads the National Cooperative Soil Survey (NCSS) and is responsible for collecting, storing, maintaining and distributing soil survey information for privately owned lands in the United States. A soil map in a soil survey is a representation of soil patterns in a landscape. Soil maps for STATSGO are compiled by generalizing more detailed (SSURGO) soil survey maps. The following information is based on Soil Conservation Service STATSGO data.

Soil Component Name: REDDING

Soil Surface Texture: gravelly - clay loam

Hydrologic Group: Class D - Very slow infiltration rates. Soils are clayey, have a high

water table, or are shallow to an impervious layer.

Soil Drainage Class: Well drained. Soils have intermediate water holding capacity. Depth to

water table is more than 6 feet.

Hydric Status: Soil does not meet the requirements for a hydric soil.

Corrosion Potential - Uncoated Steel: HIGH

Depth to Bedrock Min: > 60 inches

Depth to Bedrock Max: > 60 inches

Soil Layer Information									
	Boundary			Classification					
Layer	Upper	Lower	Soil Texture Class	AASHTO Group	Unified Soil	Permeability Rate (in/hr)	Soil Reaction (pH)		
1	0 inches	5 inches	gravelly - clay loam	Silt-Clay Materials (more than 35 pct. passing No. 200), Clayey Soils.	FINE-GRAINED SOILS, Silts and Clays (liquid limit less than 50%), Lean Clay	Max: 0.60 Min: 0.20	Max: 6.50 Min: 5.10		
2	5 inches	10 inches	clay	Silt-Clay Materials (more than 35 pct. passing No. 200), Clayey Soils.	FINE-GRAINED SOILS, Silts and Clays (liquid limit 50% or more), Fat Clay.	Max: 0.06 Min: 0.00	Max: 6.00 Min: 4.50		
3	10 inches	20 inches	indurated	Not reported	Not reported	Max: 0.00 Min: 0.00	Max: 0.00 Min: 0.00		

OTHER SOIL TYPES IN AREA

Based on Soil Conservation Service STATSGO data, the following additional subordinant soil types may appear within the general area of target property.

Soil Surface Textures: cobbly - loam

gravelly - loam unweathered bedrock

clay loam clay sand

gravelly - sand fragmental material

Surficial Soil Types: cobbly - loam

gravelly - loam

unweathered bedrock

clay loam clay sand

gravelly - sand fragmental material

Shallow Soil Types: gravelly - loam

clay silty clay

Deeper Soil Types: cobbly - loam

unweathered bedrock weathered bedrock

stratified

fragmental material

LOCAL / REGIONAL WATER AGENCY RECORDS

EDR Local/Regional Water Agency records provide water well information to assist the environmental professional in assessing sources that may impact ground water flow direction, and in forming an opinion about the impact of contaminant migration on nearby drinking water wells.

WELL SEARCH DISTANCE INFORMATION

DATABASE SEARCH DISTANCE (miles)

Federal USGS 1.000

Federal FRDS PWS Nearest PWS within 1 mile

State Database 1.000

FEDERAL USGS WELL INFORMATION

LOCATION

MAP ID WELL ID FROM TP

No Wells Found

FEDERAL FRDS PUBLIC WATER SUPPLY SYSTEM INFORMATION

LOCATION MAP ID WELL ID FROM TP

No PWS System Found

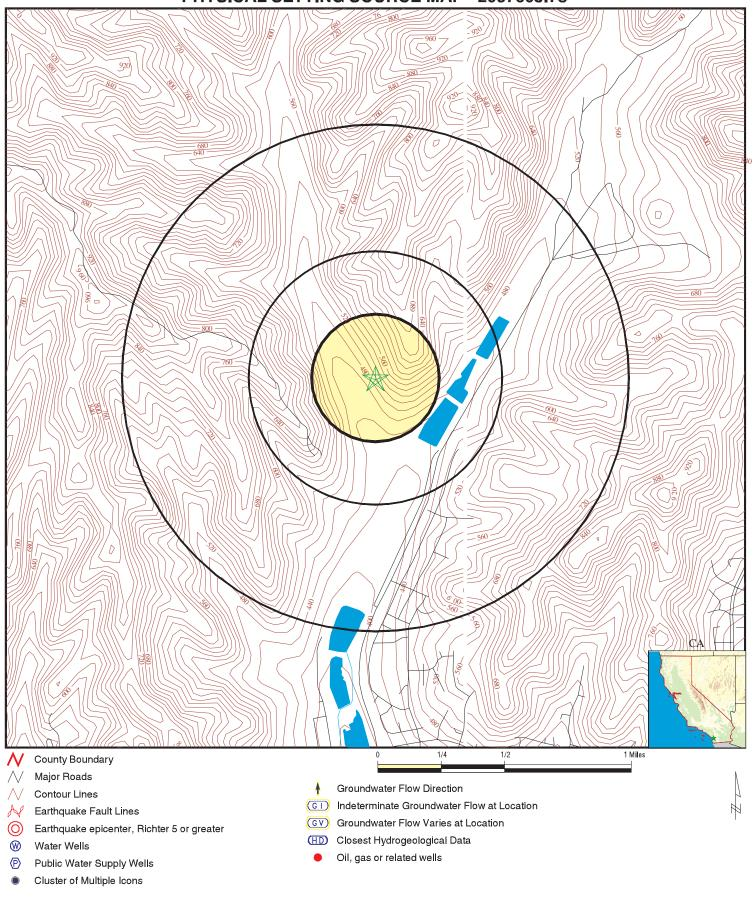
Note: PWS System location is not always the same as well location.

STATE DATABASE WELL INFORMATION

LOCATION MAP ID WELL ID FROM TP

No Wells Found

PHYSICAL SETTING SOURCE MAP - 2057603.7s



SITE NAME: San Diego Community Power Project ADDRESS: Santee Lakes Boulevard

Santee CA 92071 LAT/LONG: 32.8795 / 117.0062 Geotechnical Conslt. Inc.

CLIENT: Geotechnical Co CONTACT: Aurie Patterson

INQUIRY#: 2057603.7s

DATE: October 22, 2007 1:34 pm

GEOCHECK® - PHYSICAL SETTING SOURCE MAP FINDINGS RADON

AREA RADON INFORMATION

State Database: CA Radon

Radon Test Results

Zip	Total Sites	> 4 Pci/L	Pct. > 4 Pci/L
_			
92071	23	2	8.70

Federal EPA Radon Zone for SAN DIEGO County: 3

Note: Zone 1 indoor average level > 4 pCi/L.

: Zone 2 indoor average level >= 2 pCi/L and <= 4 pCi/L.

: Zone 3 indoor average level < 2 pCi/L.

Federal Area Radon Information for Zip Code: 92071

Number of sites tested: 1

Area Average Activity % <4 pCi/L % 4-20 pCi/L % >20 pCi/L Living Area - 1st Floor -0.100 pCi/L 100% 0% Living Area - 2nd Floor Not Reported Not Reported Not Reported Not Reported **Basement** Not Reported Not Reported Not Reported Not Reported

PHYSICAL SETTING SOURCE RECORDS SEARCHED

TOPOGRAPHIC INFORMATION

USGS 7.5' Digital Elevation Model (DEM)

Source: United States Geologic Survey

EDR acquired the USGS 7.5' Digital Elevation Model in 2002 and updated it in 2006. The 7.5 minute DEM corresponds to the USGS 1:24,000- and 1:25,000-scale topographic quadrangle maps. The DEM provides elevation data with consistent elevation units and projection.

HYDROLOGIC INFORMATION

Flood Zone Data: This data, available in select counties across the country, was obtained by EDR in 1999 from the Federal Emergency Management Agency (FEMA). Data depicts 100-year and 500-year flood zones as defined by FEMA.

NWI: National Wetlands Inventory. This data, available in select counties across the country, was obtained by EDR in 2002 and 2005 from the U.S. Fish and Wildlife Service.

HYDROGEOLOGIC INFORMATION

AQUIFLOWR Information System

Source: EDR proprietary database of groundwater flow information

EDR has developed the AQUIFLOW Information System (AIS) to provide data on the general direction of groundwater flow at specific points. EDR has reviewed reports submitted to regulatory authorities at select sites and has extracted the date of the report, hydrogeologically determined groundwater flow direction and depth to water table information.

GEOLOGIC INFORMATION

Geologic Age and Rock Stratigraphic Unit

Source: P.G. Schruben, R.E. Arndt and W.J. Bawiec, Geology of the Conterminous U.S. at 1:2,500,000 Scale - A digital representation of the 1974 P.B. King and H.M. Beikman Map, USGS Digital Data Series DDS - 11 (1994).

STATSGO: State Soil Geographic Database

Source: Department of Agriculture, Natural Resources Conservation Services

The U.S. Department of Agriculture's (USDA) Natural Resources Conservation Service (NRCS) leads the national Conservation Soil Survey (NCSS) and is responsible for collecting, storing, maintaining and distributing soil survey information for privately owned lands in the United States. A soil map in a soil survey is a representation of soil patterns in a landscape. Soil maps for STATSGO are compiled by generalizing more detailed (SSURGO) soil survey maps.

SSURGO: Soil Survey Geographic Database

Source: Department of Agriculture, Natural Resources Conservation Services (NRCS)

Telephone: 800-672-5559

SSURGO is the most detailed level of mapping done by the Natural Resources Conservation Services, mapping scales generally range from 1:12,000 to 1:63,360. Field mapping methods using national standards are used to construct the soil maps in the Soil Survey Geographic (SSURGO) database. SSURGO digitizing duplicates the original soil survey maps. This level of mapping is designed for use by landowners, townships and county natural resource planning and management.

LOCAL / REGIONAL WATER AGENCY RECORDS

FEDERAL WATER WELLS

PWS: Public Water Systems

Source: EPA/Office of Drinking Water

Telephone: 202-564-3750

Public Water System data from the Federal Reporting Data System. A PWS is any water system which provides water to at least 25 people for at least 60 days annually. PWSs provide water from wells, rivers and other sources.

PHYSICAL SETTING SOURCE RECORDS SEARCHED

PWS ENF: Public Water Systems Violation and Enforcement Data

Source: EPA/Office of Drinking Water

Telephone: 202-564-3750

Violation and Enforcement data for Public Water Systems from the Safe Drinking Water Information System (SDWIS) after

August 1995. Prior to August 1995, the data came from the Federal Reporting Data System (FRDS).

USGS Water Wells: USGS National Water Inventory System (NWIS)

This database contains descriptive information on sites where the USGS collects or has collected data on surface water and/or groundwater. The groundwater data includes information on wells, springs, and other sources of groundwater.

STATE RECORDS

Water Well Database

Source: Department of Water Resources

Telephone: 916-651-9648

California Drinking Water Quality Database

Source: Department of Health Services

Telephone: 916-324-2319

The database includes all drinking water compliance and special studies monitoring for the state of California since 1984. It consists of over 3,200,000 individual analyses along with well and water system information.

OTHER STATE DATABASE INFORMATION

California Oil and Gas Well Locations

Source: Department of Conservation

Telephone: 916-323-1779

RADON

State Database: CA Radon

Source: Department of Health Services

Telephone: 916-324-2208 Radon Database for California

Area Radon Information

Source: USGS

Telephone: 703-356-4020

The National Radon Database has been developed by the U.S. Environmental Protection Agency

(USEPA) and is a compilation of the EPA/State Residential Radon Survey and the National Residential Radon Survey. The study covers the years 1986 - 1992. Where necessary data has been supplemented by information collected at

private sources such as universities and research institutions.

EPA Radon Zones

Source: EPA

Telephone: 703-356-4020

Sections 307 & 309 of IRAA directed EPA to list and identify areas of U.S. with the potential for elevated indoor

radon levels.

OTHER

Airport Landing Facilities: Private and public use landing facilities

Source: Federal Aviation Administration, 800-457-6656

Epicenters: World earthquake epicenters, Richter 5 or greater

Source: Department of Commerce, National Oceanic and Atmospheric Administration

California Earthquake Fault Lines: The fault lines displayed on EDR's Topographic map are digitized quaternary fault lines, prepared in 1975 by the United State Geological Survey. Additional information (also from 1975) regarding activity at specific fault lines comes from California's Preliminary Fault Activity Map prepared by the California Division of Mines and Geology.

PHYSICAL SETTING SOURCE RECORDS SEARCHED

STREET AND ADDRESS INFORMATION

© 2007 Tele Atlas North America, Inc. All rights reserved. This material is proprietary and the subject of copyright protection and other intellectual property rights owned by or licensed to Tele Atlas North America, Inc. The use of this material is subject to the terms of a license agreement. You will be held liable for any unauthorized copying or disclosure of this material.

ORPHAN SUMMARY

City	EDR ID	Site Name	Site Address	Zip	Database(s)
SANTEE	S105026540	COMMUNITY TRANSIT SERVICE	4656 CUYAMACA	92071	Cortese
SANTEE	S100732121	GILLESPIE FIELD/SAN DIEGO CNTY	MAGNOLIA/AIRPORT RD	92071	SWEEPS UST, San Diego Co. HMMD
SANTEE	S106105522	SAN DIEGO CITY EAST MISSION GO	15390 MISSION GORGE RD	92071	CA WDS
SANTEE	S103986292	SAN DIEGO REGIONAL HHM PROGRAM	SANTANA HIGH SCHOOL	92071	HAZNET

COMMUNITY TRANSIT SERVICE Cortese S105026540 4656 CUYAMACA N/A

SANTEE, CA 92071

Cortese:

Region: CORTESE Facility Addr2: Not reported

GILLESPIE FIELD/SAN DIEGO CNTY
MAGNOLIA/AIRPORT RD
SANTEE, CA 92071

SWEEPS UST:

Not reported Status: Comp Number: 21355 Number: Not reported Board Of Equalization: 44-022036 Not reported Ref Date: Act Date: Not reported Created Date: Not reported Tank Status: Not reported Owner Tank Id: Not reported

Swrcb Tank Id: 37-000-021355-000001

Actv Date: Not reported
Capacity: 8000
Tank Use: UNKNOWN
Stg: PRODUCT
Content: Not reported

Number Of Tanks: 3

Status: Not reported Comp Number: 21355 Number: Not reported Board Of Equalization: 44-022036 Ref Date: Not reported Act Date: Not reported Not reported Created Date: Tank Status: Not reported Owner Tank Id: Not reported

Swrcb Tank Id: 37-000-021355-000002

Actv Date: Not reported
Capacity: 8000
Tank Use: UNKNOWN
Stg: PRODUCT
Content: Not reported
Number Of Tanks: Not reported

Status: Not reported Comp Number: 21355 Number: Not reported 44-022036 Board Of Equalization: Not reported Ref Date: Act Date: Not reported Created Date: Not reported Tank Status: Not reported Owner Tank Id: Not reported

Swrcb Tank Id: 37-000-021355-000003

Actv Date: Not reported

Capacity: 8000

ORPHAN DETAIL TC2057603.7s Page 1

SWEEPS UST

San Diego Co. HMMD

S100732121

N/A

GILLESPIE FIELD/SAN DIEGO CNTY (Continued)

S100732121

Tank Use: UNKNOWN
Stg: PRODUCT
Content: Not reported
Number Of Tanks: Not reported

San Diego Co. HMMD:

Facility ID: 121355
Inactive Indicator: Active
Business Code: 6HK03
SIC: Not reported
Permit Expiration: Not reported
Owner: Not reported
2nd Name: Not reported

Mailing Address: 5555 OVERLAND AV MS Mailing City,St,Zip: SAN DIEGO, CA 92123

Map Code/Business Plan on File: Not reported Corporate Code: Not reported Fire Dept District: Not reported Census Tract Number: Not reported EPA ID: Not reported Gas Station: Not reported Inspection Date: Not reported Reinspection Date: Not reported Not reported Inspector Name: Violation Notice Issued: Not reported **Facility Contact:** Not reported Delinquent Flag: Not Delinquent Last Update: 05/10/05 Last Delinquent Letter: Not reported **Delinquent Comment:** Not reported Last Letter Type: Not reported Property Owner: Not reported Property Address: Not reported Property City, St, Zip: Not reported

Tank Owner: COUNTY OF SAN DIEGO/PUBLIC WKS

Tank Address: 5555 OVERLAND AV MS Tank City, St, Zip: San Diego, CA 92123

Business Plan Acceptance Date: Not reported Reinspection Date Y2K Compatible: Not reported Facility Phone: 858-565-5381

HMMD DISCLOSURE INVENTORY:

Item Number: Not reported Chemical Name: Not reported Case Number: Not reported Quantity Stored At One Time: Not reported Quantity Stored at One Time: Not reported Annual Quantity String: Not reported Annual Quantity String: Not reported Measurement Units: Not reported Carcinogen: No

1st Hazard Category: Not reported 2nd Hazard Category: Not reported

HMMD UNDERGROUND TANKS:

Tank Number: T001

GILLESPIE FIELD/SAN DIEGO CNTY (Continued)

S100732121

Tank ID Number:

Waste or Product: Not reported Tank Contents: Not reported

Tank Number: T002 Tank ID Number: 2

Waste or Product: Not reported Tank Contents: Not reported

Tank Number: T003 Tank ID Number: 3

Waste or Product: Not reported Tank Contents: Not reported

HMMD VIOLATIONS:

Inspection Date: Not reported Waste Code: Not reported Type of Violation: Not reported Occurrences: Not reported Item Number: Not reported Violation Desc: Not reported

HMMD WASTE STREAMS:

Inspection Date: Not reported Waste Item #: Not reported Waste Code: Not reported Not reported Waste Name: Qnty at Inspection: Not reported Quantity String: Not reported Annual Qty: Not reported Annual Qty String: Not reported Measurement Unit: Not reported Treatment Method: Not reported Storage Method: Not reported Haz Waste Hauler: Not reported Waste Desc: Not reported Carcinogen: No

SAN DIEGO CITY EAST MISSION GO 15390 MISSION GORGE RD SANTEE, CA 92071 CA WDS S106105522 N/A

CA WDS:

Facility ID: San Diego 37I017729

Facility Type: Industrial - Facility that treats and/or disposes of liquid or

semisolid wastes from any servicing, producing, manufacturing or processing operation of whatever nature, including mining, gravel washing, geothermal operations, air conditioning, ship building and repairing, oil production, storage and disposal operations, water

pumping.

Facility Status: Active - Any facility with a continuous or seasonal discharge that is

under Waste Discharge Requirements.

NPDES Number: CAS000001 The 1st 2 characters designate the state. The remaining 7

are assigned by the Regional Board

Subregion: 9

SAN DIEGO CITY EAST MISSION GO (Continued)

S106105522

Facility Telephone: 6196682069
Facility Contact: STANLEY RIM
Agency Name: SAN DIEGOCITY OF
Agency Address: 4918 N Harbor Dr Ste 201
Agency City,St,Zip: San Diego 921062358
Agency Contact: WASSERMAN LARRY

Agency Telephone: 6196924944

Agency Type: City SIC Code: 0

SIC Code 2: Not reported Primary Waste: Not reported Primary Waste Type: Not reported Secondary Waste: Not reported Secondary Waste Type: Not reported

Design Flow: 0
Baseline Flow: 0

Reclamation: Not reported POTW: Not reported

Treat To Water: Minor Threat to Water Quality. A violation of a regional board order

should cause a relatively minor impairment of beneficial uses compared to a major or minor threat. Not: All nurds without a TTWQ will be considered a minor threat to water quality unless coded at a higher Level. A Zero (0) may be used to code those NURDS that are found to

represent no threat to water quality.

Complexity: Category C - Facilities having no waste treatment systems, such as

cooling water dischargers or thosewho must comply through best management practices, facilities with passive waste treatment and disposal systems, such as septic systems with subsurface disposal, or dischargers having waste storage systems with land disposal such as

dairy waste ponds.

SAN DIEGO REGIONAL HHM PROGRAM SANTANA HIGH SCHOOL SANTEE, CA 92071

N/A

HAZNET

S103986292 N/A

HAZNET:

Gepaid: CAH777000627

Contact: ELLEN SCHULTE HAZ MAT SPEC

Telephone: 0000000000 Facility Addr2: Not reported Mailing Name: Not reported

Mailing Address: 4950 MURPHY CANYON ROAD Mailing City,St,Zip: SAN DIEGO, CA 921234325

Gen County: San Diego
TSD EPA ID: CAT080010101
TSD County: San Diego
Waste Category: Household waste
Disposal Method: Transfer Station
Tons: 4.3858

Gepaid: CAH777000627

Facility County:

Contact: ELLEN SCHULTE HAZ MAT SPEC

San Diego

Telephone: 0000000000
Facility Addr2: Not reported Mailing Name: Not reported

Mailing Address: 4950 MURPHY CANYON ROAD

Site EDR ID Number

Database(s) EPA ID Number

SAN DIEGO REGIONAL HHM PROGRAM (Continued)

Mailing City, St, Zip: SAN DIEGO, CA 921234325

Gen County: San Diego
TSD EPA ID: CAD981696420
TSD County: Los Angeles

Waste Category: Aqueous solution with less than 10% total organic residues

Disposal Method: Transfer Station

Tons: .8757
Facility County: San Diego

Gepaid: CAH777000627

Contact: ELLEN SCHULTE HAZ MAT SPEC

Telephone: 0000000000
Facility Addr2: Not reported
Mailing Name: Not reported

Mailing Address: 4950 MURPHY CANYON ROAD Mailing City,St,Zip: SAN DIEGO, CA 921234325

Gen County: San Diego
TSD EPA ID: CAD981696420
TSD County: Los Angeles

Waste Category: Waste oil and mixed oil

Disposal Method: Transfer Station

Tons: .4587 Facility County: San Diego S103986292