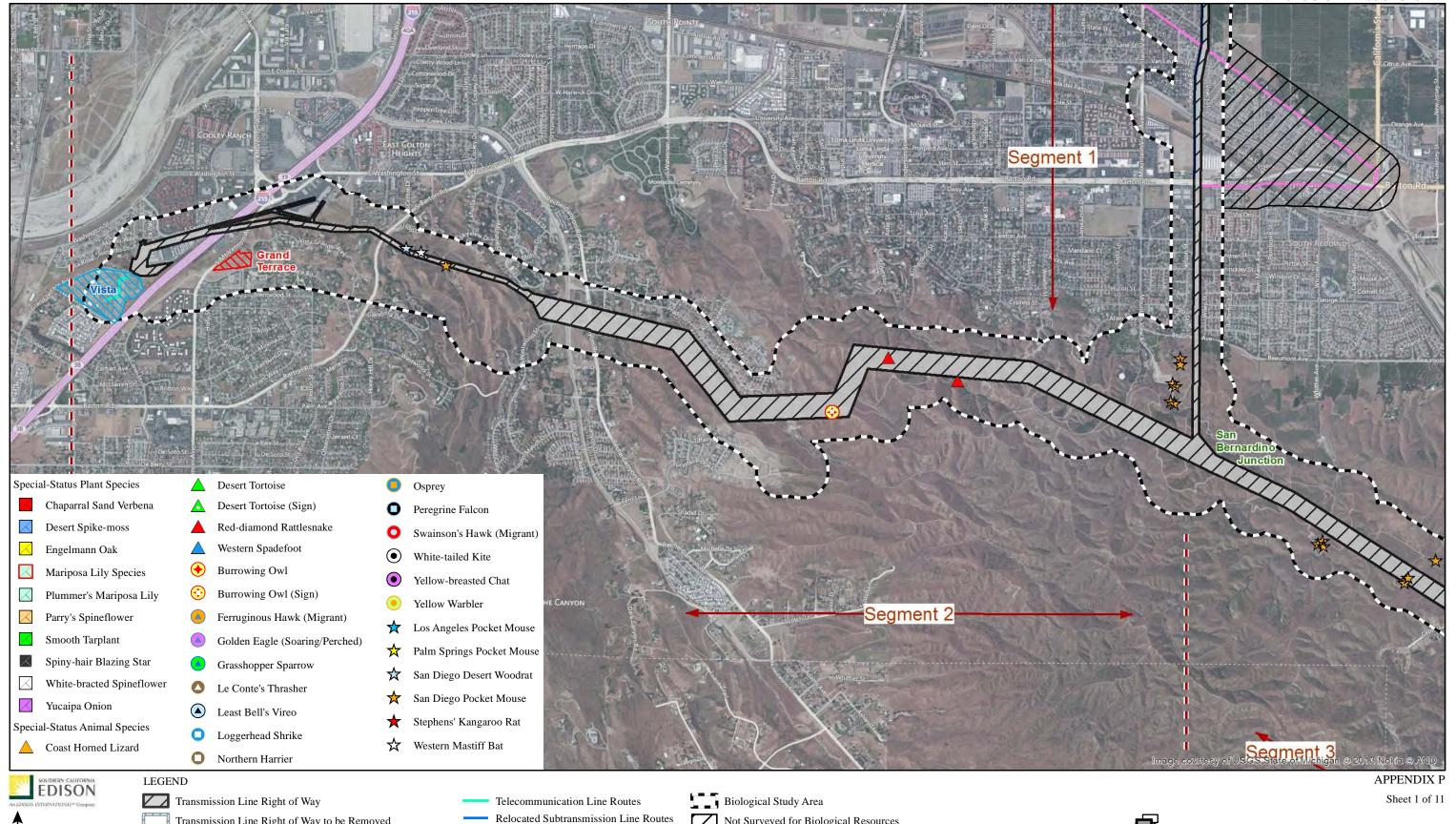
APPENDIX P SPECIAL-STATUS SPECIES OBSERVATIONS FIGURE



Not Surveyed for Biological Resources

Morongo Reservation

U.S. Bureau of Land

Management

- Segment Breaks

Relocated Distribution Line Routes

Substation

Staging Yard

Proposed Transmission Line Right of Way Common to Both SOURCE: Bing Maps (c. 2010); SCE (5/2012, 3/2013); Morongo Band of Mission Indians (7/2012); BIA (10/2009)

Transmission Line Right of Way to be Removed

Proposed Alternative Transmission Line Right of Way

Proposed Transmission Line Right of Way

I:\SCE1110\GIS\MXD\Biology\BRTR_SpecialStatusSpecies.mxd (9/27/2013)

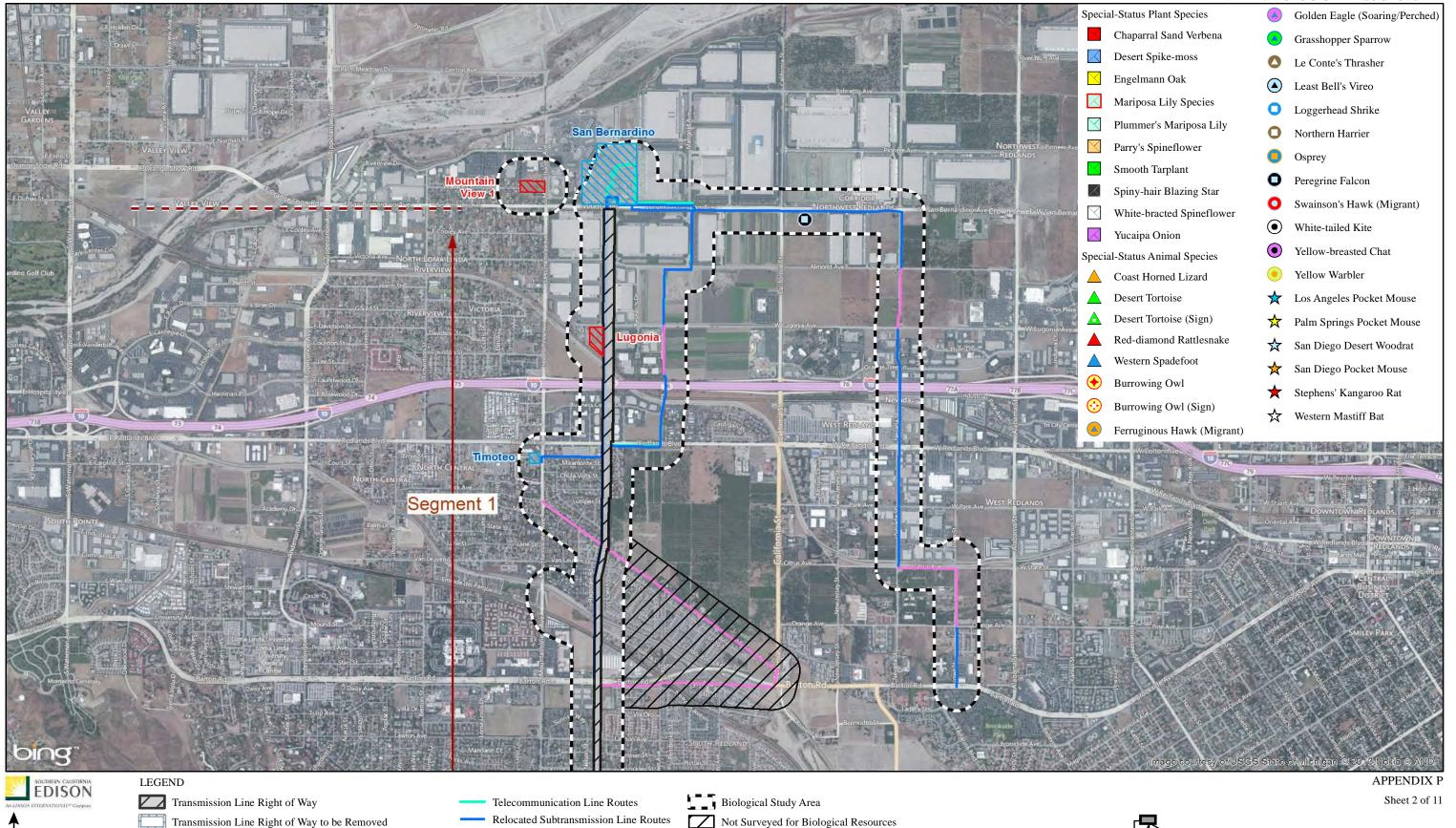
Page F-1567 October 2013

Southern California Edison

West of Devers Upgrade Project

Special-Status Species Observations

Sheet Index



Morongo Reservation

U.S. Bureau of Land

Management

- Segment Breaks

Relocated Distribution Line Routes

Substation

Staging Yard

SOURCE: Bing Maps (c. 2010); SCE (5/2012, 3/2013); Morongo Band of Mission Indians (7/2012); BIA (10/2009)

Proposed Transmission Line Right of Way

Proposed Alternative Transmission Line Right of Way

Proposed Transmission Line Right of Way Common to Both

I:\SCE1110\GIS\MXD\Biology\BRTR_SpecialStatusSpecies.mxd (9/27/2013)

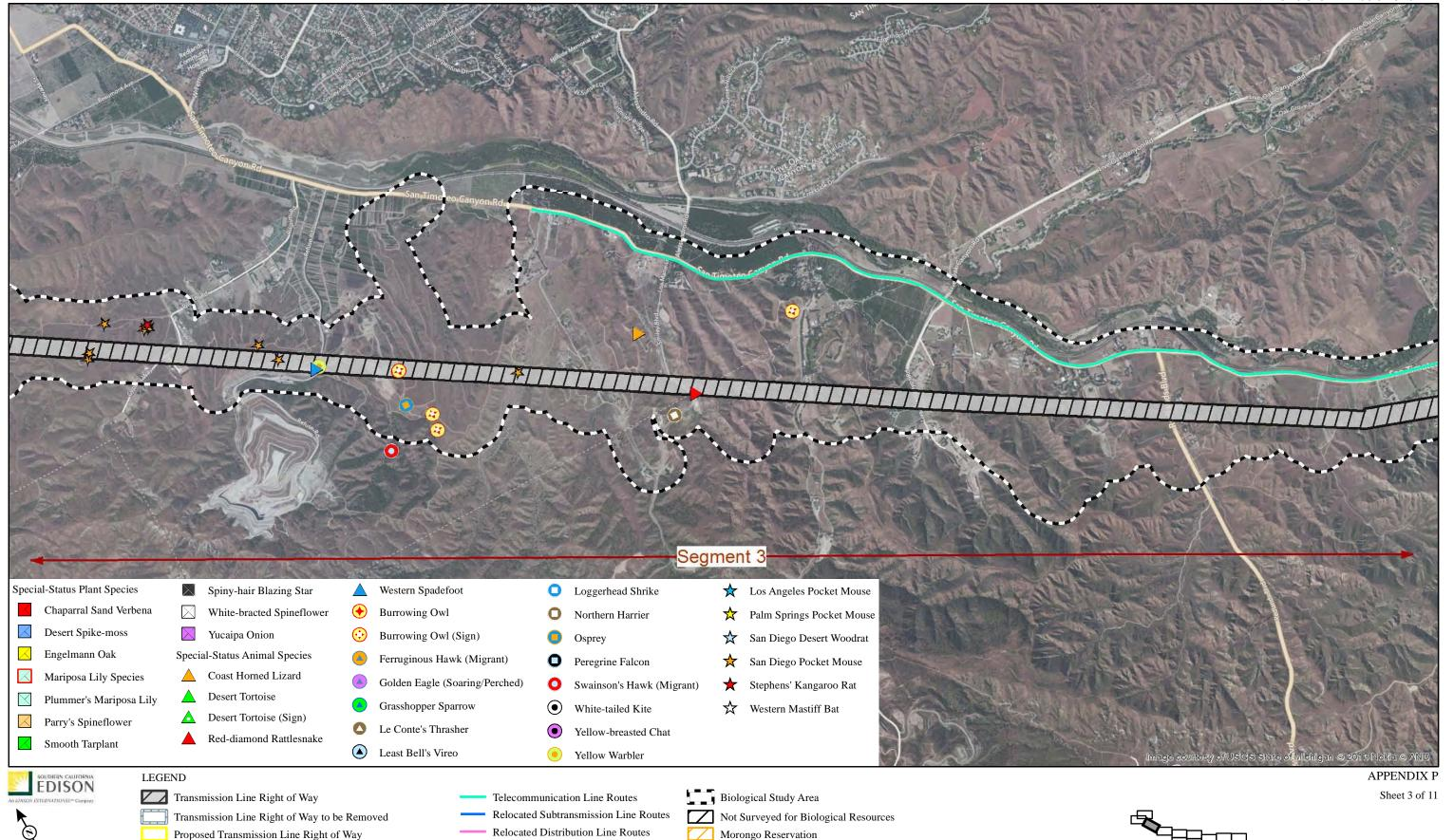
Page F-1569 October 2013

Southern California Edison

West of Devers Upgrade Project

Special-Status Species Observations

Sheet Index



U.S. Bureau of Land

Management

- Segment Breaks

SOURCE: Bing Maps (c. 2010); SCE (5/2012, 3/2013); Morongo Band of Mission Indians (7/2012); BIA (10/2009)

Proposed Transmission Line Right of Way

Proposed Alternative Transmission Line Right of Way

Proposed Transmission Line Right of Way Common to Both

Substation

Staging Yard

I:\SCE1110\GIS\MXD\Biology\BRTR_SpecialStatusSpecies.mxd (9/27/2013)

Page F-1571

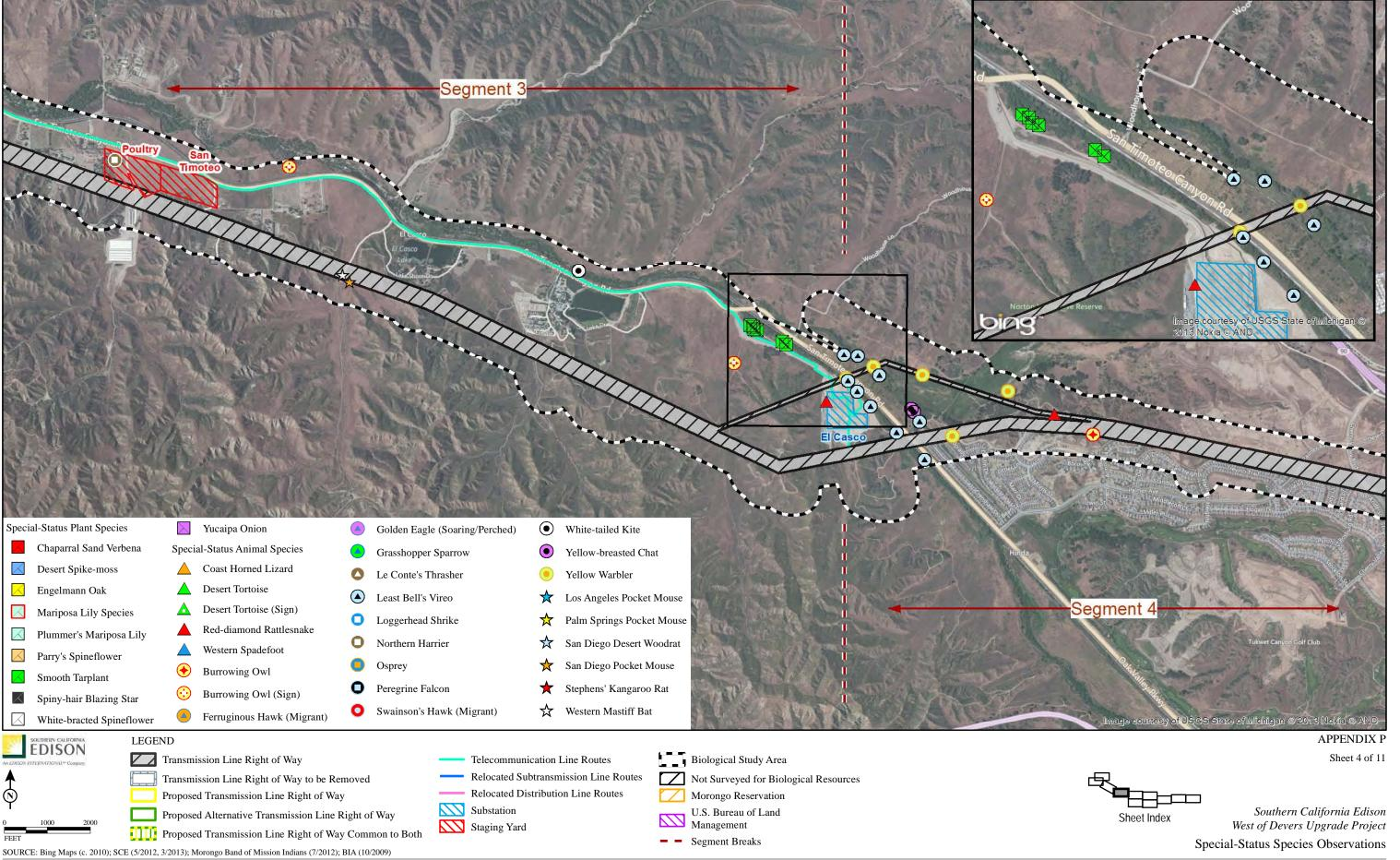
October 2013

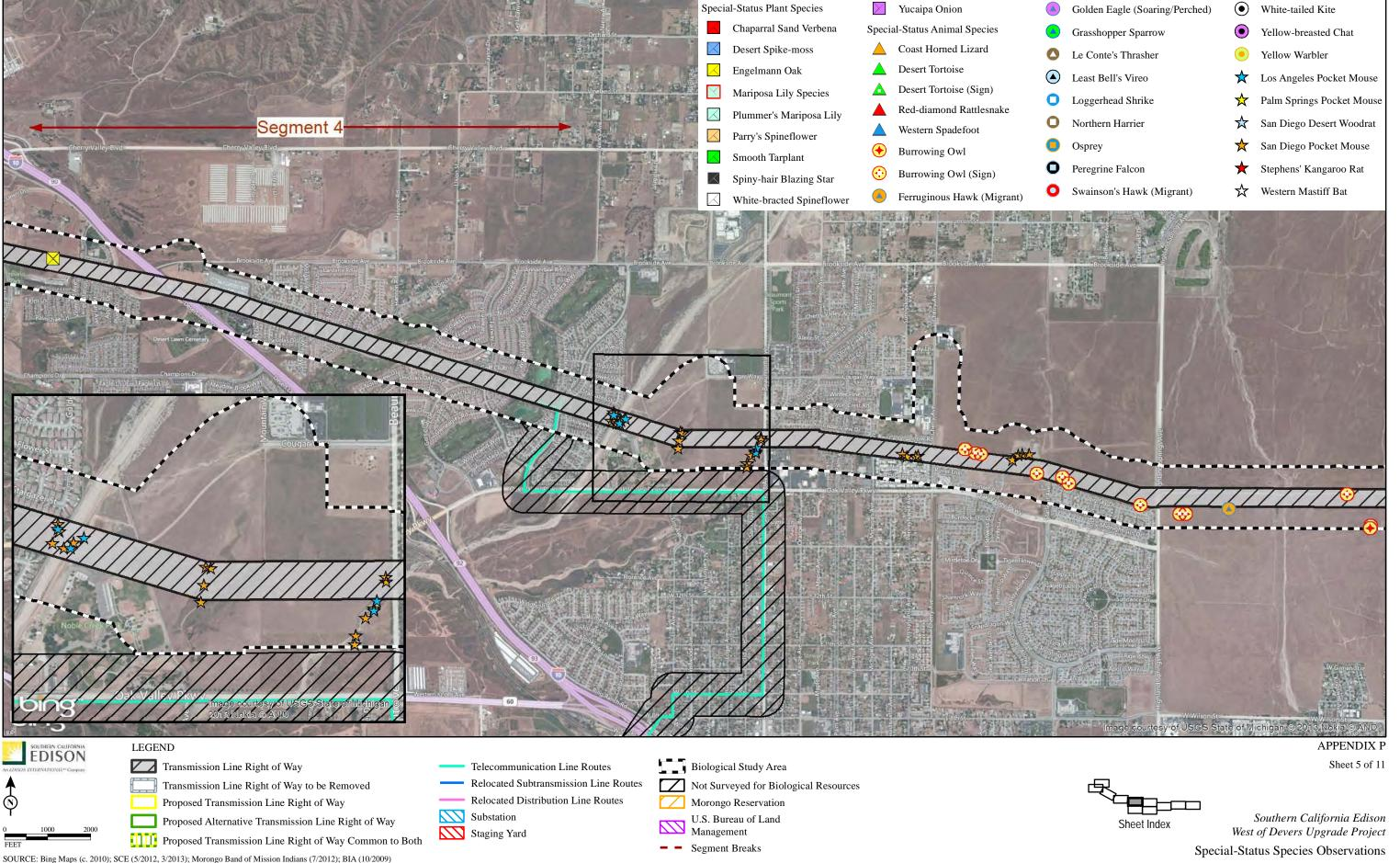
West of Devers Upgrade Project

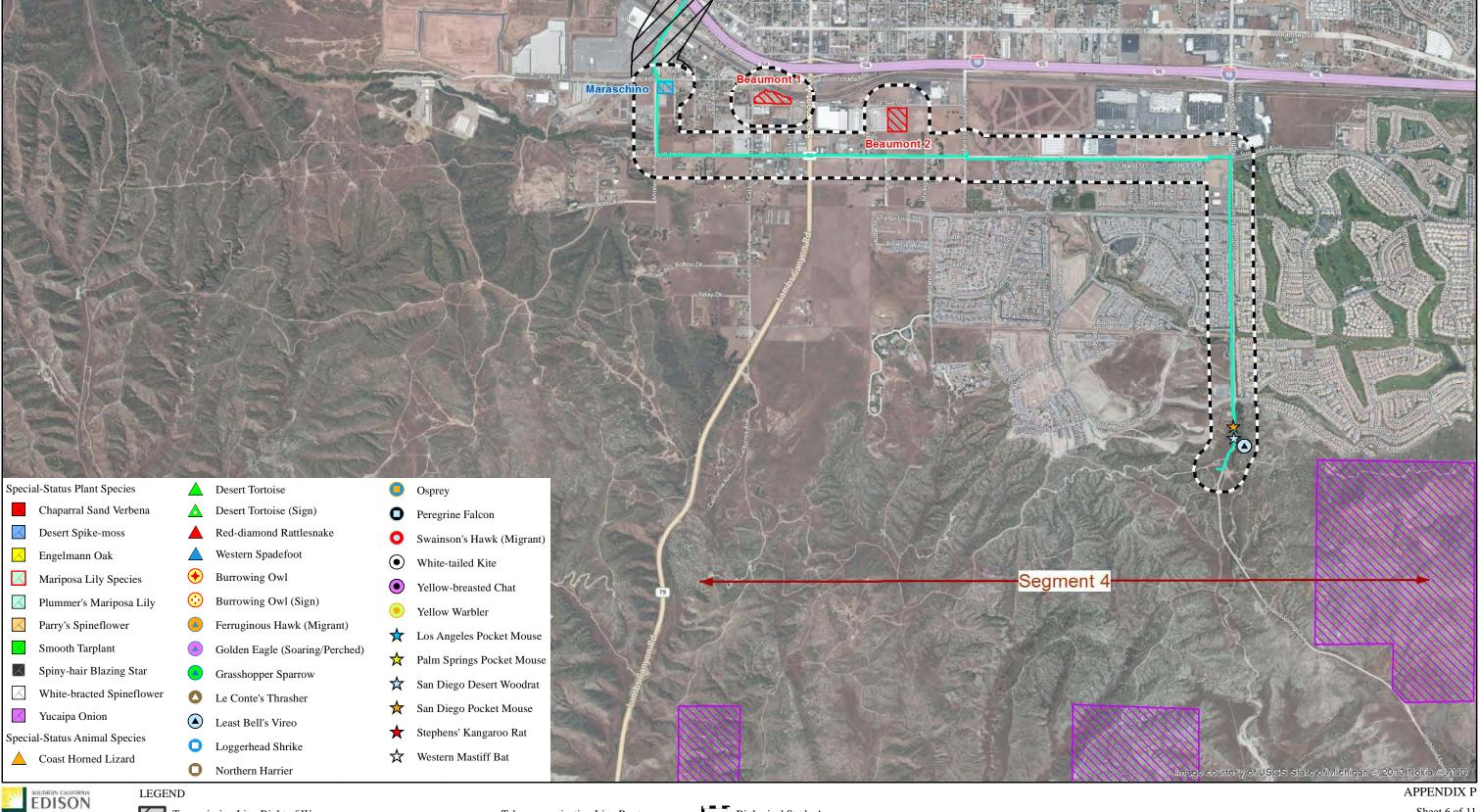
Special-Status Species Observations

Southern California Edison

Sheet Index









Transmission Line Right of Way

Transmission Line Right of Way to be Removed

Proposed Transmission Line Right of Way Proposed Alternative Transmission Line Right of Way

Proposed Transmission Line Right of Way Common to Both

Telecommunication Line Routes Relocated Subtransmission Line Routes Relocated Distribution Line Routes Substation

Staging Yard

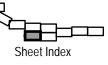
Biological Study Area

Not Surveyed for Biological Resources

Morongo Reservation

U.S. Bureau of Land Management

- Segment Breaks

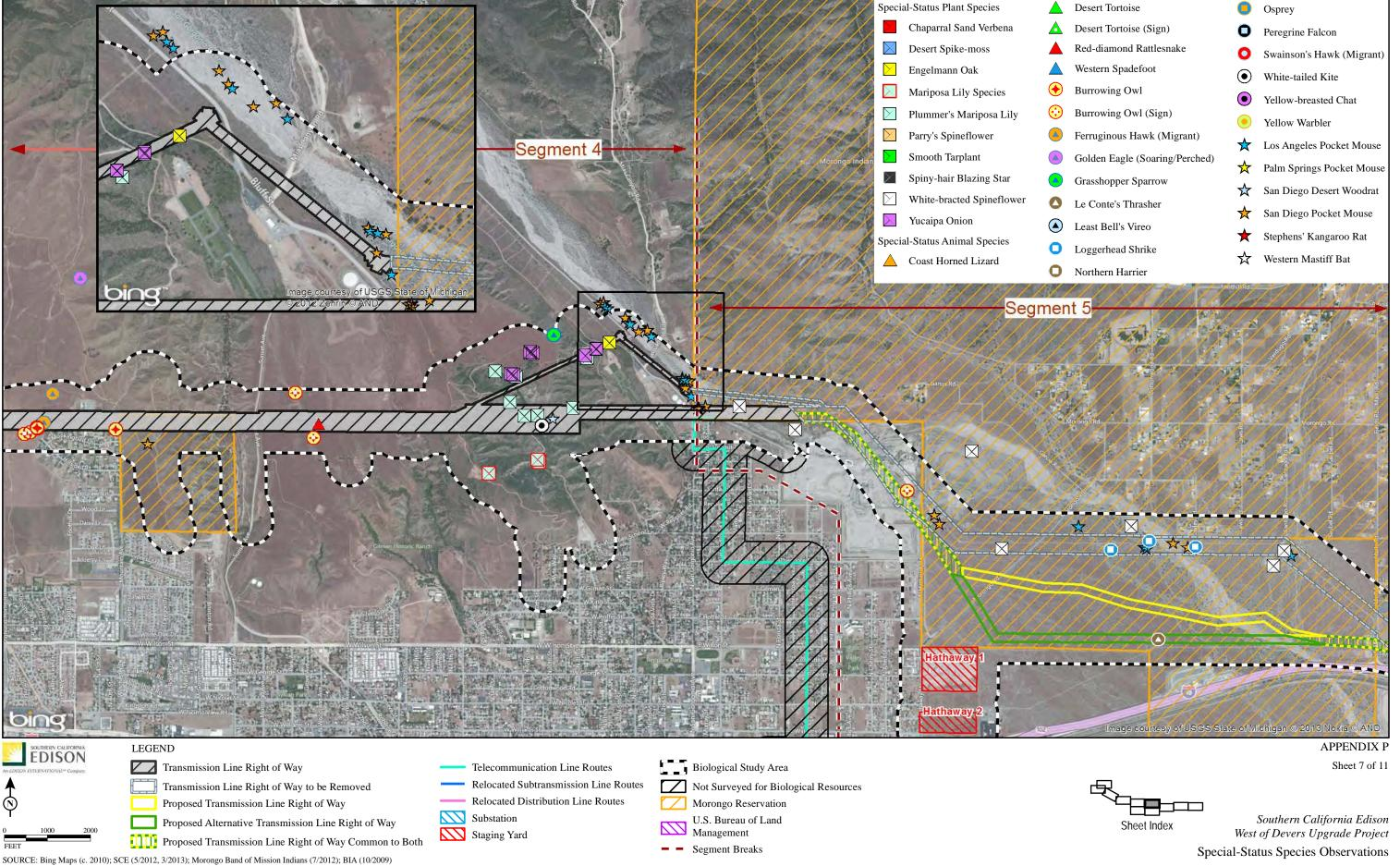


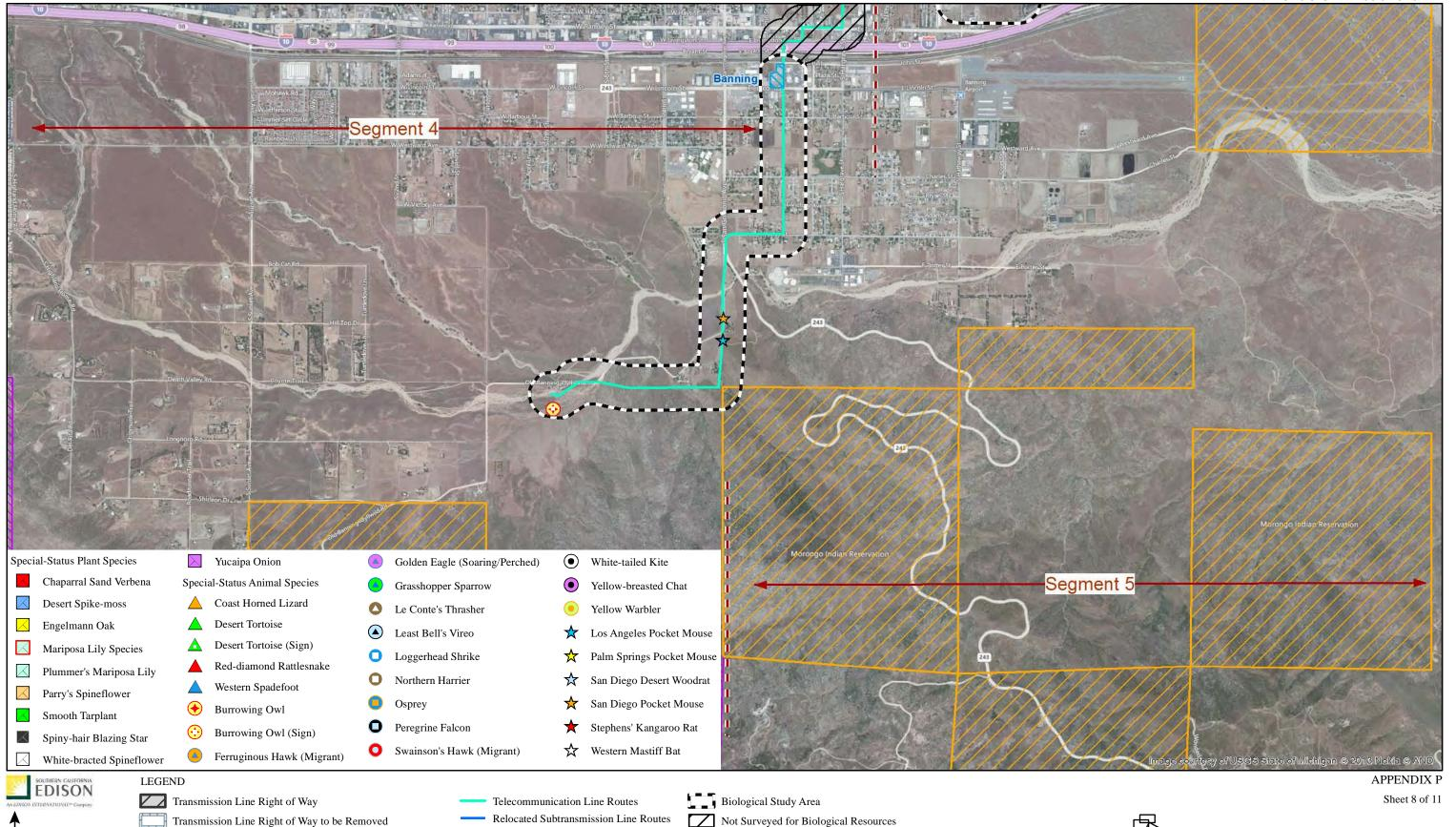
Sheet 6 of 11

Southern California Edison West of Devers Upgrade Project

Special-Status Species Observations

West of Devers Upgrade Project





Morongo Reservation

U.S. Bureau of Land

Management

- Segment Breaks

Relocated Distribution Line Routes

Substation

Staging Yard

FEET Proposed Transmission Line Right of Way Common to Both SOURCE: Bing Maps (c. 2010); SCE (5/2012, 3/2013); Morongo Band of Mission Indians (7/2012); BIA (10/2009)

Proposed Transmission Line Right of Way

Proposed Alternative Transmission Line Right of Way

I:\SCE1110\GIS\MXD\Biology\BRTR_SpecialStatusSpecies.mxd (9/27/2013)

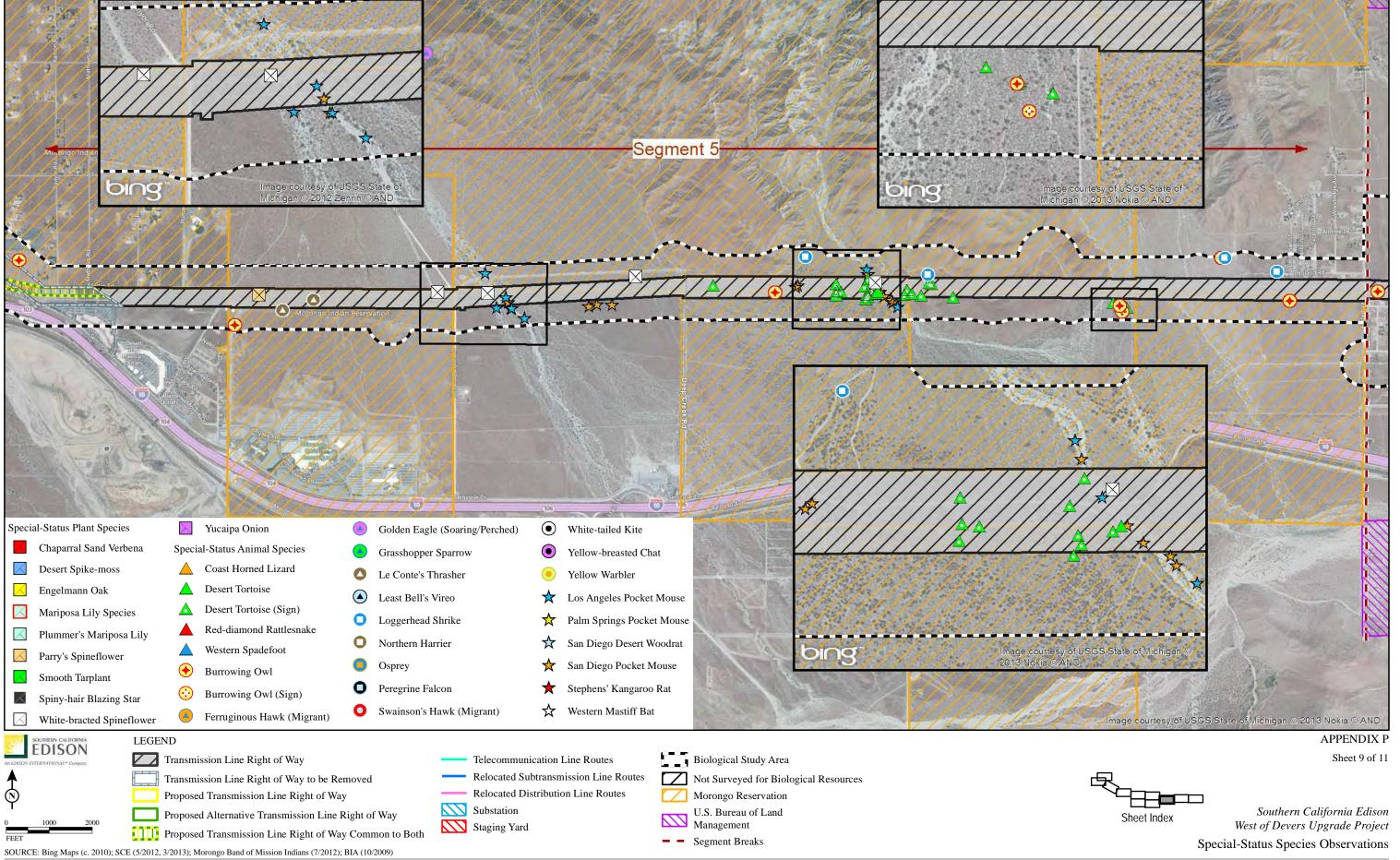
Page F-1581 October 2013

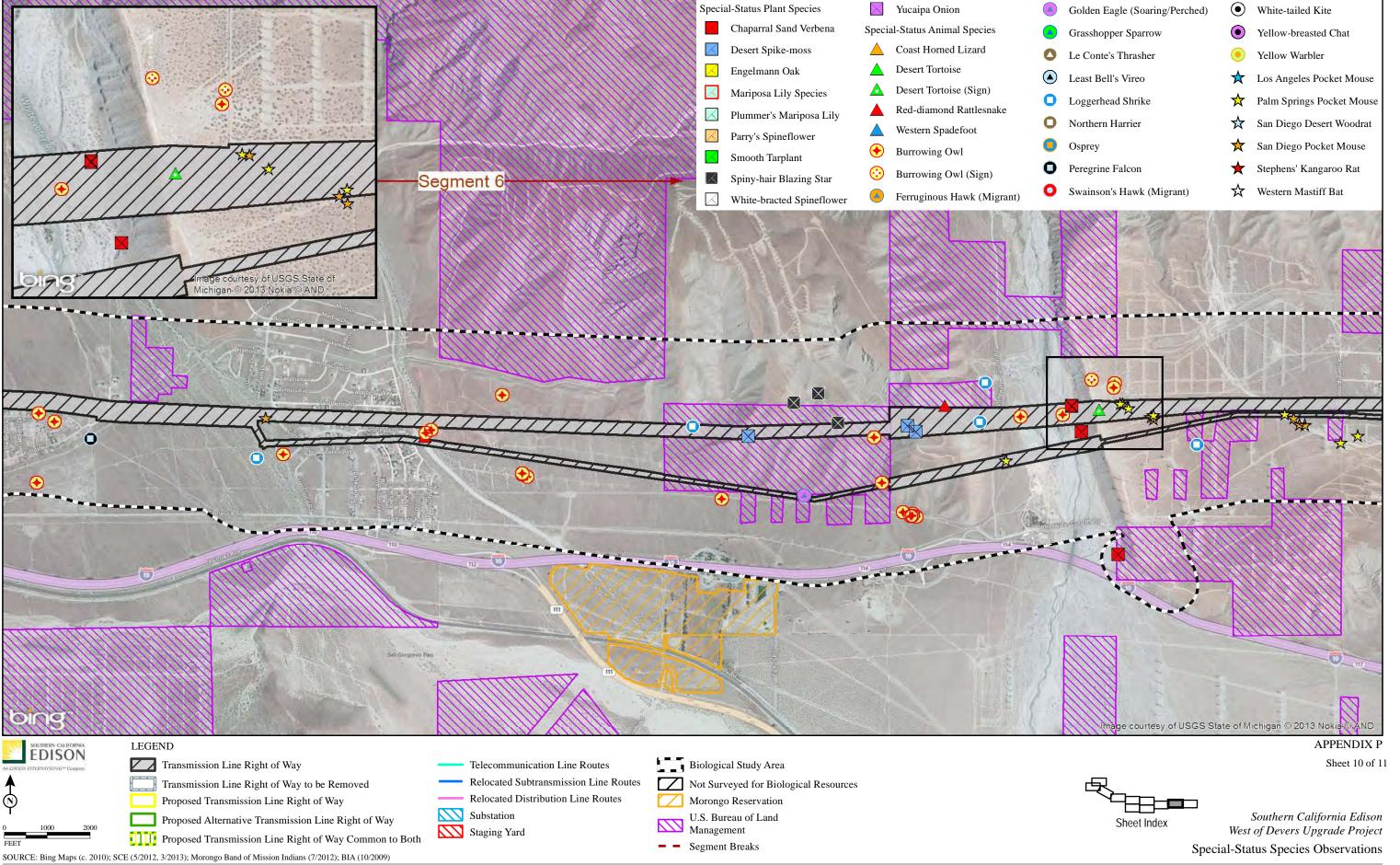
Southern California Edison

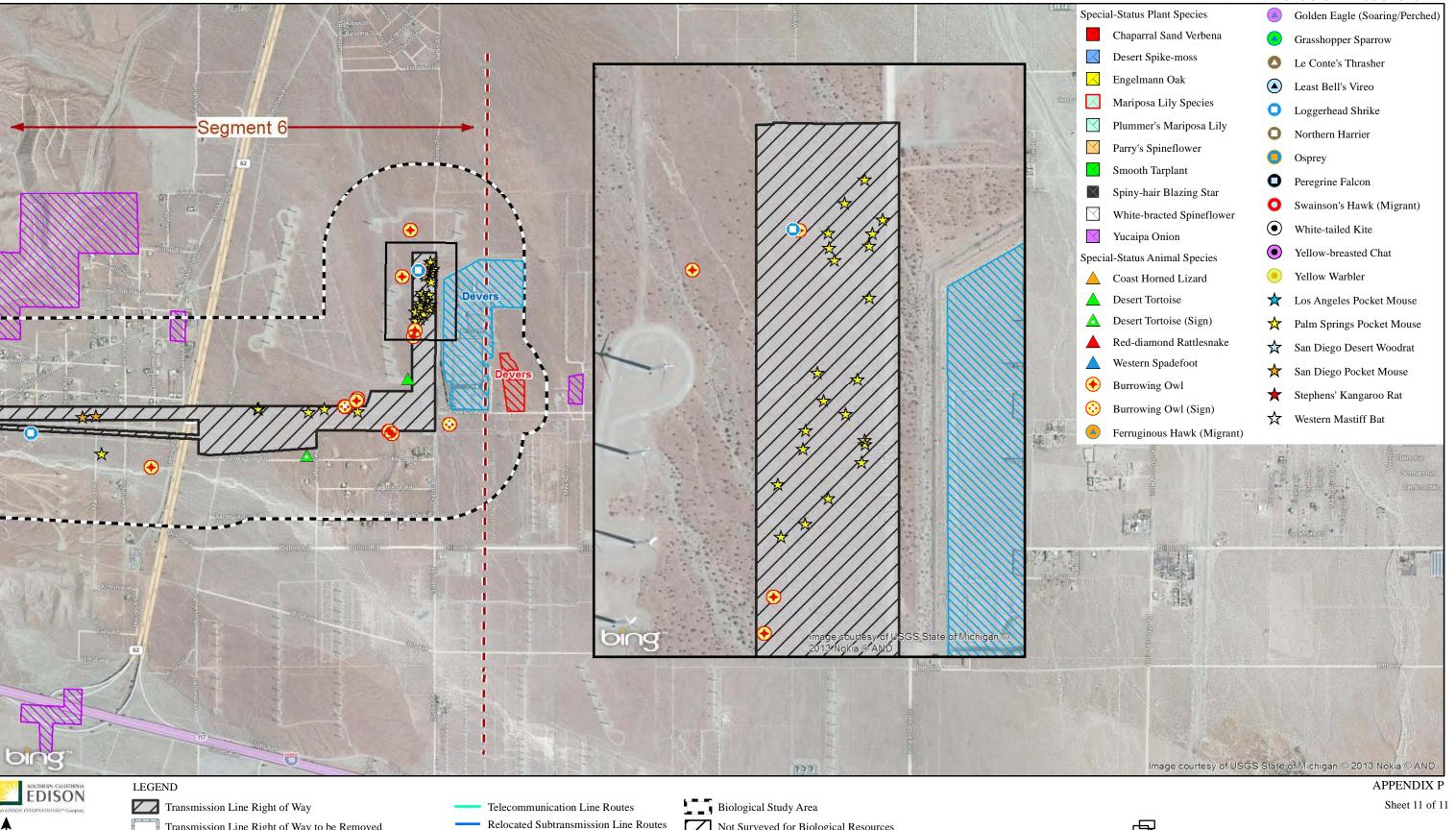
West of Devers Upgrade Project

Special-Status Species Observations

Sheet Index







Not Surveyed for Biological Resources

Morongo Reservation

U.S. Bureau of Land

Management

- Segment Breaks

Relocated Distribution Line Routes

Substation

Staging Yard

Proposed Transmission Line Right of Way Common to Both

SOURCE: Bing Maps (c. 2010); SCE (5/2012, 3/2013); Morongo Band of Mission Indians (7/2012); BIA (10/2009) I:\SCE1110\GIS\MXD\Biology\BRTR_SpecialStatusSpecies.mxd (9/27/2013)

Transmission Line Right of Way to be Removed

Proposed Alternative Transmission Line Right of Way

Proposed Transmission Line Right of Way

Sheet Index

Southern California Edison West of Devers Upgrade Project

Special-Status Species Observations