USAF NORTON AFB (Continued)

Action Anomaly:

1000417274

Date Completed: 11/24/1993
Priority Level: Not reported

Operable Unit: CENTRAL BASE AREA
Primary Responsibility: Federal Facilities
Planning Status: Primary
Urgency Indicator: Not reported

For detailed financial records, contact EDR for a Site Report.:

Action Code: 001

Action: FEDERAL FACILITY REMEDIAL DESIGN

Not reported

Date Started: 11/24/1993
Date Completed: 09/16/1994
Priority Level: Not reported

Operable Unit: CENTRAL BASE AREA

Primary Responsibility: Federal Facilities
Planning Status: Primary
Urgency Indicator: Not reported

Action Anomaly: Not reported

Not reported

For detailed financial records, contact EDR for a Site Report.:

Action Code: 001

Action: Restoration Advisory Board

Date Started: 12/01/1994 Date Completed: Not reported Priority Level: Not reported SITEWIDE Operable Unit: Primary Responsibility: Federal Facilities Planning Status: Not reported Urgency Indicator: Not reported Action Anomaly: Not reported

For detailed financial records, contact EDR for a Site Report.:

Action Code: 001

Action: ENGINEERING EVALUATION/COST ANALYSIS

Date Started: Not reported Date Completed: 03/29/1996 Priority Level: Not reported **BASEWIDE** Operable Unit: Primary Responsibility: Federal Facilities Planning Status: Not reported Urgency Indicator: Not reported Action Anomaly: Not reported

For detailed financial records, contact EDR for a Site Report.:

Action Code: 001

Action: FEDERAL FACILITY REMEDIAL ACTION

Date Started: 09/16/1994
Date Completed: 07/26/1996
Priority Level: Not reported

Operable Unit: CENTRAL BASE AREA Primary Responsibility: Federal Facilities

USAF NORTON AFB (Continued)

1000417274

Planning Status: Primary
Urgency Indicator: Not reported
Action Anomaly: Not reported

For detailed financial records, contact EDR for a Site Report.:

Action Code: 017

Action: FEDERAL FACILITY REMOVAL

Date Started: 09/20/1996 Date Completed: 11/15/1996 Priority Level: Not reported Operable Unit: **BASEWIDE** Primary Responsibility: Federal Facilities Planning Status: Not reported Urgency Indicator: Not reported Action Anomaly: Not reported

For detailed financial records, contact EDR for a Site Report.:

Action Code: 006

Action: FEDERAL FACILITY REMOVAL

Date Started: 03/25/1996 Date Completed: 04/22/1997

Priority Level: Partially Cleaned up

Operable Unit:
Primary Responsibility:
Planning Status:
Urgency Indicator:
Action Anomaly:

BASEWIDE
Federal Facilities
Not reported
Not reported
Not reported

For detailed financial records, contact EDR for a Site Report.:

Action Code: 003

Action: RECORD OF DECISION

Date Started: Not reported 06/25/1997 Date Completed: Priority Level: Not reported Operable Unit: **BASEWIDE** Primary Responsibility: **Federal Facilities** Planning Status: Not reported Urgency Indicator: Not reported Action Anomaly: Not reported

For detailed financial records, contact EDR for a Site Report.:

Action Code: 012

Action: FEDERAL FACILITY REMOVAL

Date Started: 04/15/1996 Date Completed: 07/22/1997 Priority Level: Not reported BASEWIDE Operable Unit: Primary Responsibility: Federal Facilities Planning Status: Not reported Urgency Indicator: Not reported Action Anomaly: Not reported

USAF NORTON AFB (Continued)

1000417274

For detailed financial records, contact EDR for a Site Report.:

Action Code: 008

Action: FEDERAL FACILITY REMOVAL

Date Started: 04/18/1996
Date Completed: 12/19/1997

Priority Level:
Operable Unit:
Primary Responsibility:
Planning Status:
Urgency Indicator:
Action Anomaly:
Partially Cleaned up
BASEWIDE
Federal Facilities
Not reported
Non-Time Critical
Not reported

For detailed financial records, contact EDR for a Site Report.:

Action Code: 009

Action: FEDERAL FACILITY REMOVAL

Date Started: 06/30/1997 Date Completed: 12/08/1998 Priority Level: Not reported Operable Unit: **BASEWIDE** Primary Responsibility: Federal Facilities Planning Status: Not reported Urgency Indicator: Not reported Action Anomaly: Not reported

For detailed financial records, contact EDR for a Site Report.:

Action Code: 011

Action: FEDERAL FACILITY REMOVAL

Date Started: 06/25/1997 Date Completed: 12/08/1998 Priority Level: Not reported Operable Unit: **BASEWIDE** Primary Responsibility: Federal Facilities Planning Status: Not reported Urgency Indicator: Not reported Action Anomaly: Not reported

For detailed financial records, contact EDR for a Site Report.:

Action Code: 002

Action: FEDERAL FACILITY REMOVAL

Date Started: 12/21/1995
Date Completed: 07/28/1999
Priority Level: Not reported
Operable Unit: BASEWIDE
Primary Responsibility: Federal Facilities

Planning Status: Primary
Urgency Indicator: Not reported
Action Anomaly: Not reported

For detailed financial records, contact EDR for a Site Report.:

USAF NORTON AFB (Continued)

1000417274

Action Code: 007

Action: FEDERAL FACILITY REMOVAL

Date Started: 04/25/1996 Date Completed: 09/30/1999 Priority Level: Stabilized Operable Unit: **BASEWIDE** Primary Responsibility: Federal Facilities Planning Status: Approved Urgency Indicator: Non-Time Critical Action Anomaly: Not reported

For detailed financial records, contact EDR for a Site Report.:

Action Code: 001

Action: FEDERAL FACILITY FIVE YEAR REVIEW

03/05/1999 Date Started: 10/27/1999 Date Completed: Priority Level: Not reported Operable Unit: **SITEWIDE** Primary Responsibility: Federal Facilities Planning Status: Not reported Urgency Indicator: Not reported Action Anomaly: Not reported

For detailed financial records, contact EDR for a Site Report.:

Action Code: 002

Action: OPERATIONS AND MAINTENANCE

Date Started: 11/28/1999 Date Completed: Not reported Priority Level: Not reported Operable Unit: **BASEWIDE** Primary Responsibility: Federal Facilities Planning Status: Not reported Urgency Indicator: Not reported Action Anomaly: Not reported

For detailed financial records, contact EDR for a Site Report.:

Action Code: 003

Action: FEDERAL FACILITY REMEDIAL INVESTIGATION/FEASIBILITY STUDY

Date Started: 10/01/1998 Date Completed: 06/10/2003 Priority Level: Not reported Operable Unit: **BASEWIDE** Primary Responsibility: Federal Facilities Planning Status: Not reported Urgency Indicator: Not reported Action Anomaly: Not reported

For detailed financial records, contact EDR for a Site Report.:

Action Code: 016

Action: FEDERAL FACILITY REMOVAL

Date Started: 12/11/2003
Date Completed: 12/03/2004
Priority Level: Not reported

USAF NORTON AFB (Continued)

1000417274

Operable Unit: BASEWIDE
Primary Responsibility: Federal Facilities
Planning Status: Not reported
Urgency Indicator: Not reported
Action Anomaly: Not reported

For detailed financial records, contact EDR for a Site Report.:

Action Code: 002

Action: FEDERAL FACILITY FIVE YEAR REVIEW

Date Started: 02/28/2005 Date Completed: 09/20/2005 Priority Level: Not reported Operable Unit: **SITEWIDE** Primary Responsibility: Federal Facilities Planning Status: Not reported Urgency Indicator: Not reported Action Anomaly: Not reported

For detailed financial records, contact EDR for a Site Report.:

Action Code: 002

Action: RECORD OF DECISION

Date Started: Not reported
Date Completed: 09/29/2005

Priority Level: Final Remedy Selected at Site

Operable Unit: BASEWIDE
Primary Responsibility: Federal Facilities
Planning Status: Primary

Urgency Indicator: Not reported Action Anomaly: Not reported

For detailed financial records, contact EDR for a Site Report.:

Action Code: 014

Action: FEDERAL FACILITY REMOVAL

Date Started: 11/24/2003 Date Completed: 09/29/2005 Priority Level: Not reported Operable Unit: **BASEWIDE** Primary Responsibility: Federal Facilities Planning Status: Not reported Urgency Indicator: Not reported Action Anomaly: Not reported

For detailed financial records, contact EDR for a Site Report.:

Action Code: 013

Action: FEDERAL FACILITY REMOVAL

Date Started: 02/02/2004
Date Completed: 09/29/2005
Priority Level: Not reported
Operable Unit: BASEWIDE
Primary Responsibility: Federal Facilities
Planning Status: Not reported

USAF NORTON AFB (Continued)

1000417274

Urgency Indicator: Not reported Action Anomaly: Not reported

For detailed financial records, contact EDR for a Site Report.:

Action Code: 015

Action: FEDERAL FACILITY REMOVAL

Date Started: 12/17/2003 Date Completed: 09/29/2005 Priority Level: Not reported Operable Unit: **BASEWIDE** Primary Responsibility: Federal Facilities Planning Status: Not reported Urgency Indicator: Not reported Action Anomaly: Not reported

For detailed financial records, contact EDR for a Site Report.:

Action Code: 001

Action: OPERATIONS AND MAINTENANCE

Date Started: 07/26/1996
Date Completed: 12/21/2005
Priority Level: Not reported

Operable Unit: CENTRAL BASE AREA

Primary Responsibility: Federal Facilities

Planning Status: Primary
Urgency Indicator: Not reported
Action Anomaly: Not reported

For detailed financial records, contact EDR for a Site Report.:

Action Code: 001

Action: PRELIMINARY CLOSE-OUT REPORT PREPARED

Date Started: Not reported
Date Completed: 05/16/2006
Priority Level: Not reported
Operable Unit: BASEWIDE
Primary Responsibility: EPA Fund-Financed

Planning Status: Primary
Urgency Indicator: Not reported
Action Anomaly: Not reported

For detailed financial records, contact EDR for a Site Report.:

Action Code: 003

Action: FEDERAL FACILITY FIVE YEAR REVIEW

Not reported Date Started: Date Completed: 09/30/2010 Priority Level: Not reported Operable Unit: **SITEWIDE** Primary Responsibility: Federal Facilities Planning Status: Not reported Not reported Urgency Indicator: Action Anomaly: Not reported

For detailed financial records, contact EDR for a Site Report.:

USAF NORTON AFB (Continued)

1000417274

Federal Register Details:

Fed Register Date: 07/22/1987
Fed Register Volume: 52
Page Number: 27620

Fed Register Date: 10/15/1984 Fed Register Volume: 49 Page Number: 40320

Click this hyperlink while viewing on your computer to access

49 additional US CERCLIS Financial: record(s) in the EDR Site Report.

CORRACTS:

EPA ID: CA4570024345

EPA Region: 09

Area Name: ENTIRE FACILITY
Actual Date: 01/01/1996

Action: CA210SF - CA Responsibility Referred To A Non-RCRA Federal Authority,

Corrective Action at the facility or area referred to CERCLA

NAICS Code(s): 332813 92811 92811

Electroplating, Plating, Polishing, Anodizing, and Coloring

National Security National Security Not reported

Original schedule date: Not reported Schedule end date: Not reported

EPA ID: CA4570024345

EPA Region: 09

Area Name: CENTRAL BASE AREA OU

Actual Date: 02/05/1993

Action: CA300 - CMS Workplan Approved

NAICS Code(s): 332813 92811 92811

Electroplating, Plating, Polishing, Anodizing, and Coloring

National Security National Security

Original schedule date: Not reported Schedule end date: Not reported

EPA ID: CA4570024345

EPA Region: 09

Area Name: CENTRAL BASE AREA OU

Actual Date: 02/05/1993

Action: CA350 - CMS Approved NAICS Code(s): 332813 92811 92811

Electroplating, Plating, Polishing, Anodizing, and Coloring

National Security National Security

Original schedule date: Not reported Schedule end date: Not reported

EPA ID: CA4570024345

EPA Region: 09

Area Name: CENTRAL BASE AREA OU

Actual Date: 02/05/1993

USAF NORTON AFB (Continued)

1000417274

Action: CA200 - RFI Approved NAICS Code(s): 332813 92811 92811

Electroplating, Plating, Polishing, Anodizing, and Coloring

National Security National Security

Original schedule date: Not reported Schedule end date: Not reported

EPA ID: CA4570024345

EPA Region: 09

Area Name: CENTRAL BASE AREA OU

Actual Date: 02/05/1993

Action: CA150 - RFI Workplan Approved

NAICS Code(s): 332813 92811 92811

Electroplating, Plating, Polishing, Anodizing, and Coloring

National Security
National Security
Not reported

Original schedule date: Not reported Schedule end date: Not reported

EPA ID: CA4570024345

EPA Region: 09

Area Name: ENTIRE FACILITY
Actual Date: 04/01/1984
Action: CA049SI

NAICS Code(s): 332813 92811 92811

Electroplating, Plating, Polishing, Anodizing, and Coloring

National Security National Security

Original schedule date: Not reported Schedule end date: Not reported

EPA ID: CA4570024345

EPA Region: 09

Area Name: CENTRAL BASE AREA OU

Actual Date: 05/01/1992

Action: CA650 - Stabilization Construction Completed

NAICS Code(s): 332813 92811 92811

Electroplating, Plating, Polishing, Anodizing, and Coloring National Security

National Security
Not reported
Not reported

Schedule end date: Not reported

EPA ID: CA4570024345

EPA Region: 09

Original schedule date:

Area Name: ENTIRE FACILITY
Actual Date: 05/22/2000

Action: CA725YE - Current Human Exposures Under Control, Yes, Current Human

Exposures Under Control has been verified

NAICS Code(s): 332813 92811 92811

Electroplating, Plating, Polishing, Anodizing, and Coloring

National Security National Security

Original schedule date: Not reported Schedule end date: Not reported

USAF NORTON AFB (Continued)

1000417274

EPA ID: CA4570024345

EPA Region: 09

Area Name: ENTIRE FACILITY
Actual Date: 05/22/2000

Action: CA750NO - Migration of Contaminated Groundwater under Control,

Unacceptable migration of contaminated groundwater is observed or

expected

NAICS Code(s): 332813 92811 92811

Electroplating, Plating, Polishing, Anodizing, and Coloring

National Security National Security Not reported

Original schedule date: Not reported Schedule end date: Not reported

EPA ID: CA4570024345

EPA Region: 09

Area Name: ENTIRE FACILITY
Actual Date: 06/01/1984
Action: CA049PA

NAICS Code(s): 332813 92811 92811

Electroplating, Plating, Polishing, Anodizing, and Coloring

National Security National Security

Original schedule date: Not reported Schedule end date: Not reported

EPA ID: CA4570024345

EPA Region: 09

Area Name: ENTIRE FACILITY
Actual Date: 06/01/1984
Action: CA029SF

NAICS Code(s): 332813 92811 92811

Electroplating, Plating, Polishing, Anodizing, and Coloring

National Security National Security

Original schedule date: Not reported Schedule end date: Not reported

EPA ID: CA4570024345

EPA Region: 09

Area Name: ENTIRE FACILITY
Actual Date: 06/01/1984

Action: CA050 - RFA Completed NAICS Code(s): 332813 92811 92811

Electroplating, Plating, Polishing, Anodizing, and Coloring

National Security National Security

Original schedule date: Not reported Schedule end date: Not reported

EPA ID: CA4570024345

EPA Region: 09

Area Name: CENTRAL BASE AREA OU

Actual Date: 06/01/1995

Action: CA550 - Certification Of Remedy Completion Or Construction Completion

NAICS Code(s): 332813 92811 92811

Electroplating, Plating, Polishing, Anodizing, and Coloring

USAF NORTON AFB (Continued)

1000417274

National Security
National Security

Original schedule date: Not reported Schedule end date: Not reported

EPA ID: CA4570024345

EPA Region: 09

Area Name: ENTIRE FACILITY
Actual Date: 06/18/1998

Action: CA725YE - Current Human Exposures Under Control, Yes, Current Human

Exposures Under Control has been verified

NAICS Code(s): 332813 92811 92811

Electroplating, Plating, Polishing, Anodizing, and Coloring

National Security National Security Not reported

Original schedule date: Not reported Schedule end date: Not reported

EPA ID: CA4570024345

EPA Region: 09

Area Name: ENTIRE FACILITY
Actual Date: 06/18/1998

Action: CA210 - CA Responsibility Referred To A Non-RCRA Federal Authority

NAICS Code(s): 332813 92811 92811

Electroplating, Plating, Polishing, Anodizing, and Coloring

National Security National Security

Original schedule date: Not reported Schedule end date: Not reported

EPA ID: CA4570024345

EPA Region: 09

Area Name: ENTIRE FACILITY
Actual Date: 06/18/1998

Action: CA225NR - Stabilization Measures Evaluation, This facility is, not

amenable to stabilization activity at the, present time for reasons

other than (1) it appears to be technically, infeasible or

inappropriate (NF) or (2) there is a lack of technical, information (IN). Reasons for this conclusion may be the status of, closure at the facility, the degree of risk, timing considerations, the status of corrective action work at the facility, or other, administrative

considerations

NAICS Code(s): 332813 92811 92811

Electroplating, Plating, Polishing, Anodizing, and Coloring

National Security
National Security

Original schedule date: Not reported Schedule end date: Not reported

EPA ID: CA4570024345

EPA Region: 09

Area Name: ENTIRE FACILITY
Actual Date: 06/18/1998

Action: CA750YE - Migration of Contaminated Groundwater under Control, Yes,

Migration of Contaminated Groundwater Under Control has been verified

NAICS Code(s): 332813 92811 92811

Electroplating, Plating, Polishing, Anodizing, and Coloring

USAF NORTON AFB (Continued)

1000417274

National Security National Security

Original schedule date: Not reported Schedule end date: Not reported

EPA ID: CA4570024345

EPA Region: 09

Area Name: ENTIRE FACILITY
Actual Date: 06/18/1998

Action: CA075ME - CA Prioritization, Facility or area was assigned a medium

corrective action priority

NAICS Code(s): 332813 92811 92811

Electroplating, Plating, Polishing, Anodizing, and Coloring

National Security National Security Not reported

Original schedule date: Not reported Schedule end date: Not reported

EPA ID: CA4570024345

EPA Region: 09

Area Name: CENTRAL BASE AREA OU

Actual Date: 07/13/1989

Action: CA600GW - Stabilization Measures Implemented, Groundwater extraction

and treatment

NAICS Code(s): 332813 92811 92811

Electroplating, Plating, Polishing, Anodizing, and Coloring

National Security National Security Not reported

Original schedule date: Not reported Schedule end date: Not reported

EPA ID: CA4570024345

EPA Region: 09

Area Name: ENTIRE FACILITY

Actual Date: 07/13/1989

Action: CA250 - CMS Imposition NAICS Code(s): 332813 92811 92811

Electroplating, Plating, Polishing, Anodizing, and Coloring

National Security National Security

Original schedule date: Not reported Schedule end date: Not reported

EPA ID: CA4570024345

EPA Region: 09

Area Name: ENTIRE FACILITY
Actual Date: 07/13/1989

Action: CA100 - RFI Imposition NAICS Code(s): 332813 92811 92811

Electroplating, Plating, Polishing, Anodizing, and Coloring

National Security National Security

Original schedule date: Not reported Schedule end date: Not reported

EPA ID: CA4570024345

EPA Region: 09

USAF NORTON AFB (Continued)

1000417274

Area Name: CENTRAL BASE AREA OU

Actual Date: 10/07/1994

CA450 - Corrective Measures Design Approved Action:

NAICS Code(s): 332813 92811 92811

Electroplating, Plating, Polishing, Anodizing, and Coloring

National Security **National Security** Original schedule date: Not reported

Not reported

EPA ID: CA4570024345

EPA Region:

Schedule end date:

Area Name: CENTRAL BASE AREA OU

Actual Date: 10/07/1994

Action: CA500 - CMI Workplan Approved

NAICS Code(s): 332813 92811 92811

Electroplating, Plating, Polishing, Anodizing, and Coloring

National Security National Security Original schedule date: Not reported Not reported

EPA ID: CA4570024345

EPA Region: 09

Schedule end date:

Area Name: CENTRAL BASE AREA OU

Actual Date: 11/24/1993

Action: CA400 - Date For Remedy Selection (CM Imposed)

NAICS Code(s): 332813 92811 92811

Electroplating, Plating, Polishing, Anodizing, and Coloring

National Security National Security

Original schedule date: Not reported Schedule end date: Not reported

RCRA-TSDF:

Contact:

Date form received by agency: 09/01/1996

Facility name: **USAF NORTON AFB** Facility address: 305 S TIPPECANOE AVE

SAN BERNARDINO, CA 92408

EPA ID: CA4570024345

Mailing address: 63RD CIV ENG SQU/DEEV

> NORTON AFB, CA 92409 Not reported

Contact address: Not reported Not reported Contact country: Not reported Contact telephone: Not reported

Contact email: Not reported EPA Region: 09 Land type: Federal Classification: **TSDF**

Description: Handler is engaged in the treatment, storage or disposal of hazardous

waste

Owner/Operator Summary:

Owner/operator name: MULTIPLE OPS - USAF & DPDO

USAF NORTON AFB (Continued)

1000417274

Owner/operator address: US DEPT OF AIR FORCE NORTON

CITY NOT REPORTED, CA 99999

Owner/operator country:

Owner/operator telephone:

Legal status:

Owner/Operator Type:

Owner/Op start date:

Owner/Op end date:

Not reported

Not reported

Not reported

Owner/operator name: US AIR FORCE Owner/operator address: NORTON AFB

SAN BERNARDINO, CA 92409

Owner/operator country:
Owner/operator telephone:
Legal status:
Owner/Operator Type:
Owner/Op start date:
Owner/Op end date:
Not reported
Not reported

Handler Activities Summary:

U.S. importer of hazardous waste: No Mixed waste (haz. and radioactive): No Recycler of hazardous waste: No Transporter of hazardous waste: Yes Treater, storer or disposer of HW: Nο Underground injection activity: No On-site burner exemption: No Furnace exemption: No Used oil fuel burner: No Used oil processor: No User oil refiner: No Used oil fuel marketer to burner: No Used oil Specification marketer: No Used oil transfer facility: Nο Used oil transporter: No

Historical Generators:

Date form received by agency: 09/01/1996

Facility name: USAF NORTON AFB
Classification: Small Quantity Generator

Date form received by agency: 03/11/1996

Facility name: USAF NORTON AFB
Site name: NORTON AIR FORCE BASE
Classification: Large Quantity Generator

Date form received by agency: 03/28/1994

Facility name: USAF NORTON AFB Classification: Large Quantity Generator

Date form received by agency: 02/28/1992

Facility name: USAF NORTON AFB
Site name: NORTON AIR FORCE BASE
Classification: Large Quantity Generator

Date form received by agency: 04/17/1990

USAF NORTON AFB (Continued)

1000417274

Facility name: USAF NORTON AFB
Site name: NORTON AIR FORCE BASE
Classification: Large Quantity Generator

Date form received by agency: 08/18/1980

Facility name: USAF NORTON AFB
Classification: Large Quantity Generator

Corrective Action Summary:

Event date: 04/01/1984 Event: CA049SI

Event date: 06/01/1984 Event: RFA Completed

Event date: 06/01/1984 Event: CA049PA

Event date: 06/01/1984 Event: CA029SF

Event date: 07/13/1989
Event: RFI Imposition

Event date: 07/13/1989
Event: CMS Imposition

Event date: 07/13/1989

Event: Stabilization Measures Implemented, Groundwater extraction and

treatment (e.g., to achieve groundwater containment, to achieve MCL).

Event date: 05/01/1992

Event: Stabilization Construction Completed

Event date: 02/05/1993 Event: RFI Approved

Event date: 02/05/1993

Event: CMS Workplan Approved

Event date: 02/05/1993

Event: RFI Workplan Approved

Event date: 02/05/1993 Event: CMS Approved

Event date: 11/24/1993

Event: Date For Remedy Selection (CM Imposed)

Event date: 10/07/1994

Event: Corrective Measures Design Approved

Event date: 10/07/1994

Event: CMI Workplan Approved

Event date: 06/01/1995

Event: Certification Of Remedy Completion Or Construction Completion

USAF NORTON AFB (Continued)

1000417274

Event date: 01/01/1996

Event: CA Responsibility Referred To A Non-RCRA Federal Authority, Corrective

Action at the facility or area referred to CERCLA.

Event date: 06/18/1998

Event: Stabilization Measures Evaluation, This facility is not amenable to

stabilization activity at the present time for reasons other than 1it appears to be technically infeasible or inappropriate (NF) or 2there is a lack of technical information (IN). Reasons for this conclusion may be the status of closure at the facility, the degree of risk, timing considerations, the status of corrective action work at

the facility, or other administrative considerations.

Event date: 06/18/1998

Event: CA Responsibility Referred To A Non-RCRA Federal Authority

Event date: 06/18/1998

Event: Igration of Contaminated Groundwater under Control, Yes, Migration of

Contaminated Groundwater Under Control has been verified. Based on a review of information contained in the EI determination, it has been determined that migration of contaminated groundwater is under control at the facility. Specifically, this determination indicates that the migration of contaminated groundwater is under control, and that monitoring will be conducted to confirm that contaminated groundwater remains within the existing area of contaminated groundwater. This determination will be re-evaluated when the Agency becomes aware of

significant changes at the facility.

Event date: 06/18/1998

Event: CA Prioritization, Facility or area was assigned a medium corrective

action priority.

Event date: 06/18/1998

Event: Current Human Exposures under Control, Yes, Current Human Exposures

Under Control has been verified. Based on a review of information contained in the EI determination, current human exposures are expected to be under control at the facility under current and reasonably expected conditions. This determination will be re-evaluated when the Agency/State becomes aware of significant

changes at the facility.

Event date: 05/22/2000

Event: Igration of Contaminated Groundwater under Control, Unacceptable

migration of contaminated groundwater is observed or expected.

Event date: 05/22/2000

Event: Current Human Exposures under Control, Yes, Current Human Exposures

Under Control has been verified. Based on a review of information contained in the EI determination, current human exposures are expected to be under control at the facility under current and reasonably expected conditions. This determination will be re-evaluated when the Agency/State becomes aware of significant

changes at the facility.

Facility Has Received Notices of Violations:

Regulation violated:

Not reported

Area of violation: TSD IS-Ground-Water Monitoring

USAF NORTON AFB (Continued)

1000417274

Date violation determined: 04/22/2003
Date achieved compliance: 07/27/2005
Violation lead agency: State

Enforcement action: WRITTEN INFORMAL

Enforcement action date: 03/16/2005
Enf. disposition status: Not reported
Enf. disp. status date: Not reported
Enforcement lead agency: State
Proposed penalty amount: 0
Final penalty amount: 0
Paid penalty amount: 0

Regulation violated: F - 264.170-177.I
Area of violation: TSD - General
Date violation determined: 04/22/1993
Date achieved compliance: 01/28/1994
Violation lead agency: State

Enforcement action: WRITTEN INFORMAL

Enforcement action date: 04/22/1993
Enf. disposition status: Not reported
Enf. disp. status date: Not reported
Enforcement lead agency: State
Proposed penalty amount: 0
Final penalty amount: 0

Paid penalty amount: 0
Paid penalty amount: 0

Regulation violated: F - 262.30-34.C
Area of violation: Generators - General

Date violation determined: 04/22/1993
Date achieved compliance: 01/28/1994
Violation lead agency: State

Enforcement action: WRITTEN INFORMAL

Enforcement action date: 04/22/1993
Enf. disposition status: Not reported
Enf. disp. status date: Not reported
Enforcement lead agency: State
Proposed penalty amount: 0
Paid penalty amount: 0

Regulation violated: F - 262.40-43.D
Area of violation: Generators - General

Date violation determined: 04/22/1993
Date achieved compliance: 01/28/1994
Violation lead agency: State

Enforcement action: WRITTEN INFORMAL

Enforcement action date: 04/22/1993
Enf. disposition status: Not reported
Enf. disp. status date: Not reported
Enforcement lead agency: State
Proposed penalty amount: 0
Final penalty amount: 0
Paid penalty amount: 0

Regulation violated: F - 264.190-201.J
Area of violation: TSD - General
Date violation determined: 04/22/1993

USAF NORTON AFB (Continued)

1000417274

Date achieved compliance: 01/28/1994 Violation lead agency: State

Enforcement action: WRITTEN INFORMAL

Enforcement action date: 04/22/1993
Enf. disposition status: Not reported
Enf. disp. status date: Not reported
Enforcement lead agency: State
Proposed penalty amount: 0
Final penalty amount: 0
Paid penalty amount: 0

Regulation violated: F - 264.70-77.E Area of violation: TSD - General Date violation determined: 05/15/1992 06/19/1992 Date achieved compliance: Violation lead agency: State Enforcement action: Not reported Enforcement action date: Not reported Enf. disposition status: Not reported Not reported Enf. disp. status date: Enforcement lead agency: Not reported

Proposed penalty amount: 0 Final penalty amount: 0 Paid penalty amount: 0

Regulation violated:

Area of violation: TSD - General Date violation determined: 05/15/1992 06/19/1992 Date achieved compliance: Violation lead agency: State Enforcement action: Not reported Enforcement action date: Not reported Enf. disposition status: Not reported Enf. disp. status date: Not reported Enforcement lead agency: Not reported

F - 270

05/15/1992

Proposed penalty amount: 0 Final penalty amount: 0 Paid penalty amount: 0

Date violation determined:

Regulation violated: F - 262.10-12.A Area of violation: Generators - General

Date achieved compliance: 06/19/1992
Violation lead agency: State
Enforcement action: Not reported
Enf. disposition status: Not reported
Enf. disp. status date: Not reported
Enforcement lead agency: Not reported

Proposed penalty amount: 0 Final penalty amount: 0 Paid penalty amount: 0

Regulation violated: F - 264.30-37.C
Area of violation: TSD - General
Date violation determined: 05/15/1992
Date achieved compliance: 06/19/1992

USAF NORTON AFB (Continued)

1000417274

Violation lead agency: State
Enforcement action: Not reported
Enforcement action date: Not reported
Enf. disposition status: Not reported
Enf. disp. status date: Not reported
Enforcement lead agency: Not reported

Proposed penalty amount: 0 Final penalty amount: 0 Paid penalty amount: 0

Regulation violated: F - 270
Area of violation: TSD - General
Date violation determined: 02/27/1991
Date achieved compliance: 05/16/1991

Violation lead agency: State

Enforcement action: WRITTEN INFORMAL

Enforcement action date: 04/12/1991
Enf. disposition status: Not reported
Enf. disp. status date: Not reported
Enforcement lead agency: State

Proposed penalty amount: 0
Final penalty amount: 0
Paid penalty amount: 0

Regulation violated: FR - 270
Area of violation: TSD - General
Date violation determined: 10/30/1989
Date achieved compliance: 03/14/1990
Violation lead agency: State

Enforcement action: WRITTEN INFORMAL

Enforcement action date: 12/11/1989
Enf. disposition status: Not reported
Enf. disp. status date: Not reported
Enforcement lead agency: State
Proposed penalty amount: 0
Final penalty amount: 0
Paid penalty amount: 0

Regulation violated: FR - 270 Area of violation: TSD - General Date violation determined: 07/26/1988 Date achieved compliance: 10/30/1989 Violation lead agency: **EPA** Enforcement action: Not reported Enforcement action date: Not reported Enf. disposition status: Not reported Enf. disp. status date: Not reported

Proposed penalty amount: 0 Final penalty amount: 0 Paid penalty amount: 0

Enforcement lead agency:

Regulation violated: FR - 264.110-120.G
Area of violation: TSD - Closure/Post-Closure

Not reported

Date violation determined: 08/20/1987
Date achieved compliance: 07/26/1988
Violation lead agency: EPA

USAF NORTON AFB (Continued)

1000417274

Enforcement action:
Enforcement action date:
Enf. disposition status:
Enf. disp. status date:
Enforcement lead agency:
Not reported
Not reported
Not reported

Proposed penalty amount: 0 Final penalty amount: 0 Paid penalty amount: 0

Regulation violated: FR - 264.90-94.F

Area of violation: TSD IS-Ground-Water Monitoring

Date violation determined: 08/20/1987
Date achieved compliance: 07/26/1988

Violation lead agency: EPA

Enforcement action:

Enforcement action date:

Enf. disposition status:

Enf. disp. status date:

Enforcement lead agency:

Not reported

Not reported

Not reported

Not reported

Proposed penalty amount: 0 Final penalty amount: 0 Paid penalty amount: 0

Regulation violated: FR - 270
Area of violation: TSD - General
Date violation determined: 08/20/1987
Date achieved compliance: 07/26/1988
Violation lead agency: EPA

Enforcement action:

Enforcement action:

Enforcement action date:

Enf. disposition status:

Enf. disp. status date:

Enforcement lead agency:

Not reported

Not reported

Not reported

Not reported

Not reported

Proposed penalty amount: 0 Final penalty amount: 0 Paid penalty amount: 0

Regulation violated: F - 270
Area of violation: TSD - General
Date violation determined: 06/23/1987
Date achieved compliance: 08/06/1987
Violation lead agency: State

Enforcement action:
Enforcement action date:
Enf. disposition status:
Enf. disp. status date:
Enforcement lead agency:
Not reported
Not reported
Not reported
Not reported

Proposed penalty amount: 0 Final penalty amount: 0 Paid penalty amount: 0

Regulation violated: F - 270
Area of violation: TSD - General
Date violation determined: 06/23/1987
Date achieved compliance: 08/06/1987
Violation lead agency: State

Enforcement action: WRITTEN INFORMAL

USAF NORTON AFB (Continued)

1000417274

Enforcement action date: 08/06/1987
Enf. disposition status: Not reported
Enf. disp. status date: Not reported
Enforcement lead agency: State
Proposed penalty amount: 0
Final penalty amount: 0
Paid penalty amount: 0

Evaluation Action Summary:

Evaluation date: 06/19/2008

Evaluation: COMPLIANCE EVALUATION INSPECTION ON-SITE

Area of violation:

Date achieved compliance:

Evaluation lead agency:

Not reported

State

Evaluation date: 04/11/2007

Evaluation: COMPLIANCE EVALUATION INSPECTION ON-SITE

Area of violation:

Date achieved compliance:

Evaluation lead agency:

Not reported

Not reported

State

Evaluation date: 04/25/2006

Evaluation: COMPLIANCE EVALUATION INSPECTION ON-SITE

Area of violation:

Date achieved compliance:

Evaluation lead agency:

Not reported

Not reported

State

Evaluation date: 06/22/2005

Evaluation: COMPLIANCE EVALUATION INSPECTION ON-SITE

Area of violation:

Date achieved compliance:

Evaluation lead agency:

Not reported

Not reported

State

Evaluation date: 04/22/2003

Evaluation: GROUNDWATER MONITORING EVALUATION

Area of violation: TSD IS-Ground-Water Monitoring

Date achieved compliance: 07/27/2005 Evaluation lead agency: State

Evaluation date: 01/26/1994

Evaluation: COMPLIANCE EVALUATION INSPECTION ON-SITE

Area of violation: Not reported Date achieved compliance: Not reported Evaluation lead agency: State

Evaluation date: 03/08/1993

Evaluation: COMPLIANCE EVALUATION INSPECTION ON-SITE

Area of violation: TSD - General Date achieved compliance: 01/28/1994 Evaluation lead agency: State

Evaluation date: 03/08/1993

Evaluation: COMPLIANCE EVALUATION INSPECTION ON-SITE

Area of violation: Generators - General

Date achieved compliance: 01/28/1994 Evaluation lead agency: State

USAF NORTON AFB (Continued)

1000417274

Evaluation date: 03/30/1992

Evaluation: COMPLIANCE EVALUATION INSPECTION ON-SITE

Area of violation: Generators - General

Date achieved compliance: 06/19/1992 Evaluation lead agency: State

Evaluation date: 03/30/1992

Evaluation: COMPLIANCE EVALUATION INSPECTION ON-SITE

Area of violation: TSD - General Date achieved compliance: 06/19/1992 Evaluation lead agency: State

Evaluation date: 02/27/1991

Evaluation: COMPLIANCE EVALUATION INSPECTION ON-SITE

Area of violation: TSD - General Date achieved compliance: 05/16/1991 State

Evaluation date: 10/30/1989

Evaluation: COMPLIANCE EVALUATION INSPECTION ON-SITE

Area of violation: TSD - General Date achieved compliance: 03/14/1990 Evaluation lead agency: State

Evaluation date: 07/26/1988

Evaluation: COMPLIANCE EVALUATION INSPECTION ON-SITE

Area of violation: TSD - General Date achieved compliance: 10/30/1989 Evaluation lead agency: EPA

Evaluation date: 08/20/1987

Evaluation: COMPLIANCE EVALUATION INSPECTION ON-SITE

Area of violation: TSD - Closure/Post-Closure

Date achieved compliance: 07/26/1988 Evaluation lead agency: EPA

Evaluation date: 08/20/1987

Evaluation: COMPLIANCE EVALUATION INSPECTION ON-SITE

Area of violation: TSD - General Date achieved compliance: 07/26/1988 Evaluation lead agency: EPA

Evaluation date: 08/20/1987

Evaluation: COMPLIANCE EVALUATION INSPECTION ON-SITE

Area of violation: TSD IS-Ground-Water Monitoring

Date achieved compliance: 07/26/1988 Evaluation lead agency: EPA

Evaluation date: 07/30/1987

Evaluation: FINANCIAL RECORD REVIEW

Area of violation: Not reported
Date achieved compliance: Not reported
Evaluation lead agency: State

Evaluation date: 07/30/1987

Evaluation: FINANCIAL RECORD REVIEW

Area of violation: Not reported

USAF NORTON AFB (Continued)

1000417274

Date achieved compliance: Not reported

Evaluation lead agency: EPA

Evaluation date: 06/23/1987

Evaluation: COMPLIANCE EVALUATION INSPECTION ON-SITE

Area of violation:

Date achieved compliance:

Evaluation lead agency:

Not reported

State

Evaluation date: 06/23/1987

Evaluation: NON-FINANCIAL RECORD REVIEW

Area of violation: TSD - General Date achieved compliance: 08/06/1987 Evaluation lead agency: State

US ENG CONTROLS:

EPA ID: CA4570024345 Site ID: 0902760

Name: NORTON AIR FORCE BASE (LNDFLL #2)
Address: I-10/US 395 FORMER NORTON AFB

SAN BERNARDINO, CA 92408

EPA Region: 09

County: SAN BERNARDINO
Event Code: Not reported
Actual Date: Not reported

Action ID: 001

Action Name: RECORD OF DECISION

Action Completion date: 19931124
Operable Unit: 01
Contaminated Media: Groundwater
Engineering Control: Air Stripping

Action ID: 001

Action Name: RECORD OF DECISION

Action Completion date: 19931124 Operable Unit: 01

Contaminated Media: Groundwater

Engineering Control: Alternate Drinking Water, (N.O.S.)

Action ID: 001

Action Name: RECORD OF DECISION

Action Completion date: 19931124 Operable Unit: 01

Contaminated Media : Groundwater Engineering Control: Carbon Adsorption

Action ID: 001

Action Name: RECORD OF DECISION

Action Completion date: 19931124 Operable Unit: 01

Contaminated Media : Groundwater Engineering Control: Discharge

Action ID: 001

Action Name: RECORD OF DECISION

Action Completion date: 19931124 Operable Unit: 01

USAF NORTON AFB (Continued)

1000417274

Contaminated Media : Groundwater Engineering Control: Extraction

Action ID: 001

Action Name: RECORD OF DECISION

Action Completion date: 19931124 Operable Unit: 01

Contaminated Media : Groundwater Engineering Control: Monitoring

Action ID: 001

Action Name: RECORD OF DECISION

Action Completion date: 19931124

Operable Unit: 01

Contaminated Media : Groundwater Engineering Control: Pump And Treat

Action ID: 001

Action Name: RECORD OF DECISION

Action Completion date: 19931124 Operable Unit: 01

Contaminated Media : Groundwater Engineering Control: Reinjection

Action ID: 001

Action Name: RECORD OF DECISION

Action Completion date: 19931124 Operable Unit: 01 Contaminated Media : Soil

Engineering Control: Carbon Adsorption

Action ID: 00°

Action Name: RECORD OF DECISION

Action Completion date: 19931124 Operable Unit: 01 Contaminated Media : Soil Engineering Control: Disposal

Action ID: 001

Action Name: RECORD OF DECISION

Action Completion date: 19931124
Operable Unit: 01
Contaminated Media : Soil
Engineering Control: Excavation

Action ID: 001

Action Name: RECORD OF DECISION

Action Completion date: 19931124 Operable Unit: 01 Contaminated Media : Soil Engineering Control: Monitoring

Action ID: 001

Action Name: RECORD OF DECISION

Action Completion date: 19931124 Operable Unit: 01 Contaminated Media : Soil

USAF NORTON AFB (Continued)

1000417274

Engineering Control: Soil Vapor Extraction (ex-situ)

Action ID: 001

Action Name: RECORD OF DECISION

Action Completion date: 19931124 Operable Unit: 01 Contaminated Media : Soil

Engineering Control: Soil Vapor Extraction (in-situ)

Action ID: 002

Action Name: RECORD OF DECISION

Action Completion date: 20050929
Operable Unit: 02
Contaminated Media: Soil
Engineering Control: Disposal

Action ID: 002

Action Name: RECORD OF DECISION

Action Completion date: 20050929
Operable Unit: 02
Contaminated Media: Soil
Engineering Control: Excavation

Action ID: 002

Action Name: RECORD OF DECISION

Action Completion date: 20050929 Operable Unit: 02 Contaminated Media: Soil

Engineering Control: No Further Action

Action ID: 003

Action Name: RECORD OF DECISION

Action Completion date: 19970625 Operable Unit: 02

Contaminated Media : Groundwater Engineering Control: No Further Action

Action ID: 003

Action Name: RECORD OF DECISION

Action Completion date: 19970625 Operable Unit: 02 Contaminated Media : Soil

Engineering Control: No Further Action

US INST CONTROL:

EPA ID: CA4570024345 Site ID: 0902760

Name: NORTON AIR FORCE BASE (LNDFLL #2)

Action Name: RECORD OF DECISION

Address: I-10/US 395 FORMER NORTON AFB

SAN BERNARDINO, CA 92408

EPA Region: 09

County: SAN BERNARDINO
Event Code: Not reported
Inst. Control: Deed Restriction
Actual Date: Not reported

USAF NORTON AFB (Continued)

1000417274

Complet. Date: 11/24/1993

Operable Unit: 01

Contaminated Media: Groundwater

EPA ID: CA4570024345 Site ID: 0902760

Name: NORTON AIR FORCE BASE (LNDFLL #2)

Action Name: RECORD OF DECISION

Address: I-10/US 395 FORMER NORTON AFB

SAN BERNARDINO, CA 92408

EPA Region: 09

County: SAN BERNARDINO
Event Code: Not reported
Inst. Control: Deed Restriction
Actual Date: Not reported
Complet. Date: 11/24/1993
Operable Unit: 01

Contaminated Media : Soil

EPA ID: CA4570024345 Site ID: 0902760

Name: NORTON AIR FORCE BASE (LNDFLL #2)

Action Name: RECORD OF DECISION

Address: I-10/US 395 FORMER NORTON AFB

SAN BERNARDINO, CA 92408

EPA Region: 09

County: SAN BERNARDINO
Event Code: Not reported
Inst. Control: Covenant
Actual Date: Not reported
Complet. Date: 09/29/2005

Operable Unit: 02 Contaminated Media : Soil

EPA ID: CA4570024345 Site ID: 0902760

Name: NORTON AIR FORCE BASE (LNDFLL #2)

Action Name: RECORD OF DECISION

Address: I-10/US 395 FORMER NORTON AFB

SAN BERNARDINO, CA 92408

EPA Region: 09

County: SAN BERNARDINO
Event Code: Not reported
Inst. Control: Deed Restriction
Actual Date: Not reported
Complet. Date: 06/25/1997

Operable Unit: 02 Contaminated Media: Soil

ROD:

Full-text of USEPA Record of Decision(s) is available from EDR.

PADS:

EPAID: CA4570024345
Facility name: USAF NORTON AFB

Facility Address: 63 CES DEV

USAF NORTON AFB (Continued)

1000417274

NORTON AFB, CA 92409

Facility country: US Generator: Yes Storer: No Transporter: No Disposer: No Research facility: No Smelter: No Facility owner name: US DOD

Contact title: Not reported
Contact name: DIENZO EDMUND M
Contact tel: (714)382-2444
Contact extension: Not reported
Mailing address: 63 CES DEV

NORTON AFB, CA 92409

Mailing country: US

Cert. title: Not reported
Cert. name: Not reported
Cert. date: 6/22/1990
Date received: 7/11/1990

FINDS:

Registry ID: 110000830815

Environmental Interest/Information System

NCDB (National Compliance Data Base) supports implementation of the Federal Insecticide, Fungicide, and Rodenticide Act (FIFRA) and the Toxic Substances Control Act (TSCA). The system tracks inspections in regions and states with cooperative agreements, enforcement actions, and settlements.

The NEI (National Emissions Inventory) database contains information on stationary and mobile sources that emit criteria air pollutants and their precursors, as well as hazardous air pollutants (HAPs).

California Hazardous Waste Tracking System - Datamart (HWTS-DATAMART) provides California with information on hazardous waste shipments for generators, transporters, and treatment, storage, and disposal facilities.

RCRAInfo is a national information system that supports the Resource Conservation and Recovery Act (RCRA) program through the tracking of events and activities related to facilities that generate, transport, and treat, store, or dispose of hazardous waste. RCRAInfo allows RCRA program staff to track the notification, permit, compliance, and corrective action activities required under RCRA.

CERCLIS (Comprehensive Environmental Response, Compensation, and Liability Information System) is the Superfund database that is used to support management in all phases of the Superfund program. The system contains information on all aspects of hazardous waste sites, including an inventory of sites, planned and actual site activities, and financial information.

USAF NORTON AFB (Continued)

1000417274

NY MANIFEST:

EPA ID: CA4570024345

Country: USA

Mailing Name: UNITED STATES MILITARY - D.P.D.O.
Mailing Contact: UNITED STATES MILITARY - D.P.D.O.

Mailing Address: BUILDING 948
Mailing Address 2: Not reported

Mailing City: NORTON AIR FORCE BASE

Mailing State: CA
Mailing Zip: 92405
Mailing Zip4: Not reported
Mailing Country: USA

Mailing Phone: 714-382-6501

Document ID: NYA2651931

Manifest Status: Completed after the designated time period for a TSDF to get a copy to the DEC

Trans1 State ID: 54068 Trans2 State ID: AMOX23602 Generator Ship Date: 850425 850425 Trans1 Recv Date: Trans2 Recv Date: Not reported TSD Site Recv Date: 850606 Part A Recv Date: 850515 Part B Recv Date: 850703

 Generator EPA ID:
 CA4570024345

 Trans1 EPA ID:
 CAD006913206

 Trans2 EPA ID:
 CAD006913206

 TSDF ID:
 NY7890008975

Waste Code: D001 - NON-LISTED IGNITABLE WASTES

Quantity: 06880

Units: G - Gallons (liquids only)* (8.3 pounds)

Number of Containers: 001

Container Type: TT - Cargo tank, tank trucks

Handling Method: B Incineration, heat recovery, burning.

Specific Gravity: 085 Year: 85

Document ID: NYA2704788

Manifest Status: Completed after the designated time period for a TSDF to get a copy to the DEC

54068 Trans1 State ID: ACFX88990 Trans2 State ID: Generator Ship Date: 850306 Trans1 Recv Date: 850306 Trans2 Recv Date: Not reported TSD Site Recv Date: 850425 Part A Recv Date: 850515 Part B Recv Date: 850524

 Generator EPA ID:
 CA4570024345

 Trans1 EPA ID:
 CAD006913206

 Trans2 EPA ID:
 CAD006913206

 TSDF ID:
 NY7890008975

Waste Code: D001 - NON-LISTED IGNITABLE WASTES

Quantity: 46300 Units: P - Pounds Number of Containers: 001

USAF NORTON AFB (Continued) 1000417274

Container Type: TT - Cargo tank, tank trucks

Handling Method: B Incineration, heat recovery, burning.

Specific Gravity: 089 Year: 85

DOD NORTON AIR FORCE BASE (CLOSED)

NORTON AIR FORCE RACE (OL (Occurre), OA

NORTON AIR FORCE BASE (CL (County), CA

DOD:

Region

Feature 1: Air Force DOD
Feature 2: Not reported
Feature 3: Not reported
URL: Not reported

Name 1: Norton Air Force Base (Closed)

Name 2: Not reported Name 3: Not reported

State: CA DOD Site: Yes

Tile name: CASAN_BERNARDINO

DOD

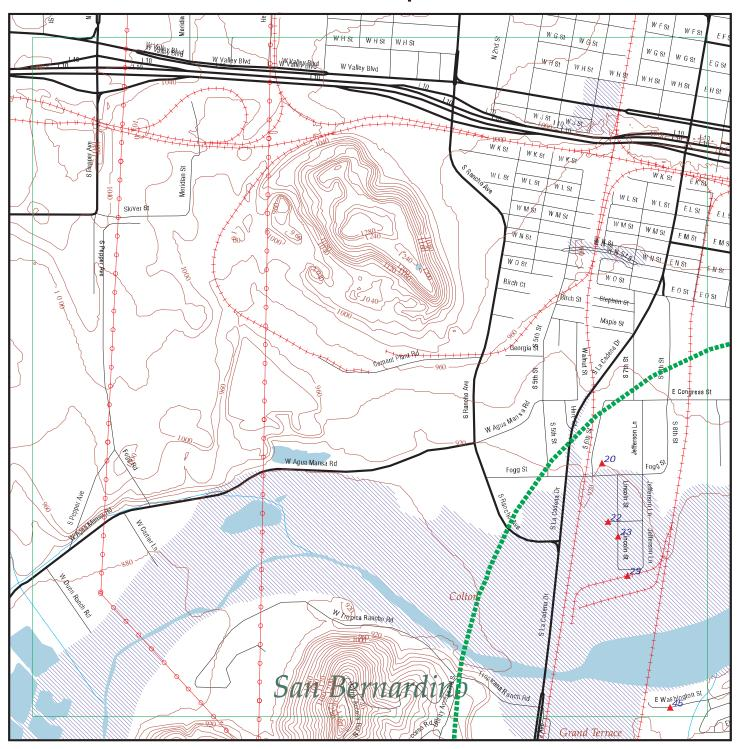
CUSA143166

N/A

FOCUS MAP 2 ORPHAN SUMMARY


City	EDR ID	Site Name	Site Address	Zip	Database(s)
REDLANDS	S110071676	PROLOGIS PARK RIVERBLUFF	27352ND RIVER BLF & ALABAMA	92374	CA San Bern. Co. Permit
REDLANDS	S108985868	VICTAULIC COMPANY - REDLANDS DIST.	26682 ALMOND AVEBUILDING 1	92374	CA San Bern. Co. Permit
REDLANDS	1014465337	TARGET STORE NO 1869	26998 W LUGONIA AVE	92374	RCRA-SQG
REDLANDS	1014386866	TARGET #1869	26998 W LUGONIA AVE	92374	RCRA-LQG
REDLANDS	S108724370	CHICK-FIL-A @ CITRUS PLAZA	27520 LUGONIA AVE	92374	CA San Bern. Co. Permit
REDLANDS	S108087326	RED ROBIN GOURMET BURGERS & SPIRITS	27476 LUGONIA AVE	92374	CA San Bern. Co. Permit
REDLANDS	S106911379	NIKO NIKO SUSHI	27510 LUGONIA AVE	92374	CA San Bern. Co. Permit
REDLANDS	S106803305	PARTY CITY	27588 LUGONIA AVE	92374	CA San Bern. Co. Permit
REDLANDS	S106911477	MI TORTILLA	27510 W LUGONIA AVE	92374	CA San Bern. Co. Permit
REDLANDS	S109254332	REDLANDS UNOCAL	27300 LUGONIA AVE	92374	CA San Bern. Co. Permit
REDLANDS	S109849351	BEST GROVE	NEC ALABAMA & PALMETO	92374	CA San Bern. Co. Permit
REDLANDS	S111160507	ESRI	380 NEW YORK ST	92374	CA San Bern. Co. Permit
REDLANDS	S110496932	BAYER CROPSCIENCE	27223 PIONEER AVE	92374	CA San Bern. Co. Permit
REDLANDS	S111311492	ASHLEY FURNITURE INDUSTRIES	2501 W SAN BERNARDINO AVE	92374	CA San Bern. Co. Permit
REDLANDS	S109254420	ABANDONED UST	27495 SAN BERNARDINO AVE	92374	CA San Bern. Co. Permit
REDLANDS & VICINITY	S105960464	CRAFTON-REDLANDS AREA	BUNKER HILL GROUND WATER SUB-BASIN	92374	CA BOND EXP. PLAN
SAN BERNARDINO	S104549232	SALTER COMPANY (NORTON AFB)	N & A MILL ST		CA SLIC
SAN BERNARDINO	S100925144	SCE, ETIWANDA GENERATING STAT.	8996 ETIWANDA AVE		CA Toxic Pits
SAN BERNARDINO	2002630163	7008 WEST MILL STREET	7008 WEST MILL STREET	0	ERNS
SAN BERNARDINO	S104549233	SOUTHERN PACIFIC RAIL YARD	NA MILL ST		CA SLIC
SAN BERNARDINO	S108543100	SOUTHERN PACIFIC RAIL YARD	NA MILL STREET		CA SLIC
SAN BERNARDINO	S108985941	U.S. AIR FORCE - NORTON AFB (FORMER)	MILL STREET		CA SLIC
SAN BERNARDINO	S104747455	CHARTER LEASING	265 MILL ST	92408	CA HIST CORTESE, CA LUST
SAN BERNARDINO	S109821508	BLACKLAND PROPERTIES SITE	NE OF WATERMAN AVE AND VANDERBILT WAY		CA SWF/LF
SAN BERNARDINO	S109821506	CEDAR SPRINGS DISPOSAL SITE	UNDER SILVERWOOD LAKE IN A PARK		CA SWF/LF
SAN BERNARDINO	94392508	1409 WEST WRIGHTWOOD DR AND TAMERON DRIVE	1409 WEST WRIGHTWOOD DR AND TAMERON DRIVE		ERNS
SAN BERNARDINO COUNT	2011973161	1535 WEST 4TH ST	1535 WEST 4TH ST		ERNS
SAN BERNARDINO COUNT	M300002118	APACHE CANYON MINING CO	APACHE CANYON AND NEW HIMALAYA MINES		MINES
SAN BERNARDINO COUNT	S103442535	FORT IRWIN LUCKY FUSE DISPOSAL	FORT IRWIN		CA WMUDS/SWAT, CA HIST CORTE:
					CA CHMIRS
SAN BERNARDINO COUN	M300006414	HANSON AGGREGATES WEST, INC.	NEWBERRY QUARRY		MINES
SAN BERNARDINO COUN	M300006407	OMYA CALIFORNIA, INC.	OMYA CALIFORNIA QUARRY		MINES
SAN BERNARDINO COUN	M300003168	VULCAN MATERIALS CO.	SAN BERNARDINO (#010)		MINES
SAN BERNARDINO COUN	M300003174	HOLLIDAY TRUCKING, INC.	SAN BERARDINO PIT		MINES

Focus Map 3





EDR DataMap® - Environmental Atlas



FOCUS MAP 3 SUMMARY

	Database	Total Plotted
FEDERAL RECORDS		
	NPL Proposed NPL Delisted NPL NPL LIENS CERCLIS CERC-NFRAP LIENS 2 CORRACTS RCRA-TSDF RCRA-LQG RCRA-SQG RCRA-OESQG RCRA-NonGen US ENG CONTROLS US INST CONTROL ERNS HMIRS DOT OPS US CDL US BROWNFIELDS DOD FUDS LUCIS CONSENT ROD UMTRA DEBRIS REGION 9 ODI MINES TRIS TSCA FTTS HIST FTTS SSTS ICIS PADS MLTS RADINFO FINDS RAATS SCRD DRYCLEANERS US HIST CDL PCB TRANSFORMER FEDERAL FACILITY COAL ASH DOE FEMA UST COAL ASH DOE	0 0 0 0 0 0 2 1 0 2 0 1 0 0 0 0 0 0 0 0
STATE AND LOCAL REC	CORDS	
	HIST Cal-Sites	0

FOCUS MAP 3 SUMMARY

	Database	Total Plotted
	CA BOND EXP. PLAN SCH Toxic Pits SWF/LF WDS WMUDS/SWAT NPDES Cortese HIST CORTESE SWRCY LUST CA FID UST SLIC UST HIST UST LIENS SWEEPS UST CHMIRS LDS AST MCS Notify 65 DEED VCP DRYCLEANERS WIP CDL ENF RESPONSE HAZNET EMI ENVIROSTOR HAULERS	0 0 0 1 1 0 0 0 1 0 1 0 0 0 1 0 0 0 0 0
	HWP FINANCIAL ASSURANCE MWMP PROC HWT	1 0 0 0
TRIBAL RECORDS		
	INDIAN RESERV INDIAN ODI INDIAN LUST INDIAN UST INDIAN VCP	0 0 0 0
EDR PROPRIETARY RECOR	<u>DS</u>	
	Manufactured Gas Plants	1

NOTES:

Sites may be listed in more than one database

20 SO CAL GAS/COLTON **NEC OF 6TH STREET AND FOGG STREET** **Manufactured Gas Plants** 1008407665

N/A

COLTON, CA 92324

Manufactured Gas Plants:

Alternate Name: COLTON 1 (FOGG ST) MGP. No additional information available

22 **ASHLAND CHEMICAL CO** 291 W ADAMS ST

COLTON, CA 92324

CERC-NFRAP CORRACTS RCRA-TSDF

1000388278 CAD091933895

RCRA-NonGen **FINDS RAATS HIST CORTESE** LUST

SLIC **SWEEPS UST** San Bern. Co. Permit **HAZNET EMI**

> **ENVIROSTOR HWP**

CERC-NFRAP:

Site ID: 0901659

Federal Facility: Not a Federal Facility NPL Status: Not on the NPL

Non NPL Status: NFRAP-Site does not qualify for the NPL based on existing information

CERCLIS-NFRAP Site Contact Details:

Contact Sequence ID: 13052695.00000 Person ID: 9271184.00000

Contact Sequence ID: 13058769.00000 Person ID: 9270048.00000

Contact Sequence ID: 13089491.00000 Person ID: 13002167.00000

Contact Sequence ID: 13174587.00000 Person ID: 9270438.00000

CERCLIS-NFRAP Site Alias Name(s):

Alias Name: **USS CHEMICALS** Not reported Alias Address:

CA

CERCLIS-NFRAP Assessment History:

DISCOVERY Action: Date Started: Not reported Date Completed: 11/01/1979 Priority Level: Not reported

PRELIMINARY ASSESSMENT Action:

Date Started: 01/01/1984 09/01/1984 Date Completed:

ASHLAND CHEMICAL CO (Continued)

1000388278

Priority Level: Low priority for further assessment

Action: SITE INSPECTION
Date Started: Not reported
Date Completed: 01/01/1985

Priority Level: NFRAP-Site does not qualify for the NPL based on existing information

Action: ARCHIVE SITE
Date Started: Not reported
Date Completed: 01/01/1985
Priority Level: Not reported

CORRACTS:

EPA ID: CAD091933895

EPA Region: 09

Area Name: ENTIRE FACILITY
Actual Date: 01/01/1985
Action: CA049SI
NAICS Code(s): Not reported
Original schedule date: Not reported
Schedule end date: Not reported

EPA ID: CAD091933895

EPA Region: 09

Area Name: ENTIRE FACILITY
Actual Date: 01/26/2005

Action: CA100 - RFI Imposition

NAICS Code(s): Not reported Original schedule date: Not reported Schedule end date: Not reported

EPA ID: CAD091933895

EPA Region: 09

Area Name: UNLINED DITCH

Actual Date: 03/23/1992

Action: CA075LO - CA Prioritization, Facility or area was assigned a low

corrective action priority

NAICS Code(s): Not reported Original schedule date: Not reported Schedule end date: Not reported

EPA ID: CAD091933895

EPA Region: 09

Area Name: UNLINED DITCH Actual Date: 03/23/1992

Action: CA225NR - Stabilization Measures Evaluation, This facility is, not

amenable to stabilization activity at the, present time for reasons

other than (1) it appears to be technically, infeasible or

inappropriate (NF) or (2) there is a lack of technical, information (IN). Reasons for this conclusion may be the status of, closure at the facility, the degree of risk, timing considerations, the status of corrective action work at the facility, or other, administrative

considerations

NAICS Code(s): Not reported Original schedule date: Not reported

ASHLAND CHEMICAL CO (Continued)

1000388278

Schedule end date: Not reported

EPA ID: CAD091933895

EPA Region: 09

Area Name: UNLINED DITCH Actual Date: 03/23/1992

Action: CA225NR - Stabilization Measures Evaluation, This facility is, not

amenable to stabilization activity at the, present time for reasons

other than (1) it appears to be technically, infeasible or

inappropriate (NF) or (2) there is a lack of technical, information (IN). Reasons for this conclusion may be the status of, closure at the facility, the degree of risk, timing considerations, the status of corrective action work at the facility, or other, administrative

corrective action work at the facility, or other, administrative considerations

NAICS Code(s): Not reported
Original schedule date: 03/23/1992
Schedule end date: Not reported

EPA ID: CAD091933895

EPA Region: 09

Area Name: ENTIRE FACILITY
Actual Date: 07/14/1999

Action: CA750IN - Migration of Contaminated Groundwater under Control, More

information is needed to make a determination

NAICS Code(s): Not reported Original schedule date: Not reported Schedule end date: Not reported

EPA ID: CAD091933895

EPA Region: 09

Area Name: ENTIRE FACILITY
Actual Date: 07/14/1999

Action: CA725IN - Current Human Exposures Under Control, More information is

needed to make a determination

NAICS Code(s): Not reported
Original schedule date: Not reported
Schedule end date: Not reported

EPA ID: CAD091933895

EPA Region: 09

Area Name: ENTIRE FACILITY

Actual Date: 09/01/1984

Action: CA075LO - CA Prioritization, Facility or area was assigned a low

corrective action priority

NAICS Code(s): Not reported
Original schedule date: Not reported
Schedule end date: Not reported

EPA ID: CAD091933895

EPA Region: 09

Area Name: ENTIRE FACILITY
Actual Date: 09/01/1984
Action: CA049PA
NAICS Code(s): Not reported
Original schedule date: 12/19/1988
Schedule end date: Not reported

ASHLAND CHEMICAL CO (Continued)

1000388278

EPA ID: CAD091933895

EPA Region: 09

Area Name: ENTIRE FACILITY
Actual Date: 09/01/1984
Action: CA029ST
NAICS Code(s): Not reported
Original schedule date: Not reported
Schedule end date: Not reported

EPA ID: CAD091933895

EPA Region: 09

Area Name: UNLINED DITCH Actual Date: 09/26/1989

Action: CA100 - RFI Imposition

NAICS Code(s): Not reported Original schedule date: Not reported Schedule end date: Not reported

EPA ID: CAD091933895

EPA Region: 09

Area Name: ENTIRE FACILITY
Actual Date: 09/26/1989
Action: CA021OP
NAICS Code(s): Not reported
Original schedule date: Not reported
Schedule end date: Not reported

EPA ID: CAD091933895

EPA Region: 09

Area Name: ENTIRE FACILITY
Actual Date: 09/27/2004

Action: CA725YE - Current Human Exposures Under Control, Yes, Current Human

Exposures Under Control has been verified

NAICS Code(s): Not reported Original schedule date: Not reported Schedule end date: Not reported

EPA ID: CAD091933895

EPA Region: 09

Area Name: ENTIRE FACILITY

Actual Date: 09/29/2005

Action: CA750YE - Migration of Contaminated Groundwater under Control, Yes,
Migration of Contaminated Groundwater Under Control has been verified

NAICS Code(s): Not reported Original schedule date: Not reported Schedule end date: Not reported

EPA ID: CAD091933895

EPA Region: 09

Area Name: UNLINED DITCH Actual Date: 11/16/1988

Action: CA050 - RFA Completed

NAICS Code(s): Not reported Original schedule date: Not reported Schedule end date: Not reported

EPA ID: CAD091933895

ASHLAND CHEMICAL CO (Continued)

1000388278

EPA Region: 09

Area Name: UNLINED DITCH Actual Date: 11/16/1988

Action: CA050 - RFA Completed

NAICS Code(s): Not reported Original schedule date: 11/16/1988 Schedule end date: Not reported

RCRA-TSDF:

Date form received by agency: 10/12/2000

Facility name: ASHLAND CHEMICAL CO

Site name: ASHLAND SPECIALTY CHEMICAL CO.

Facility address: 291 WEST ADAMS STREET

COLTON, CA 92324

EPA ID: CAD091933895
Mailing address: P.O. BOX 22118

LOS ANGELES, CA 900220118

Contact: H. REID MORK
Contact address: Not reported

Not reported Not reported

Contact country: Not reported Contact telephone: (323) 724-2440

Telephone ext.: 214

Contact email: Not reported

EPA Region: 09
Land type: Private
Classification: TSDF

Description: Handler is engaged in the treatment, storage or disposal of hazardous

waste

Classification: Non-Generator

Description: Handler: Non-Generators do not presently generate hazardous waste

Handler Activities Summary:

U.S. importer of hazardous waste: Nο Mixed waste (haz. and radioactive): No Recycler of hazardous waste: No Transporter of hazardous waste: No Treater, storer or disposer of HW: Yes Underground injection activity: No On-site burner exemption: No Furnace exemption: No Used oil fuel burner: No Used oil processor: Nο User oil refiner: No Used oil fuel marketer to burner: No Used oil Specification marketer: No Used oil transfer facility: No Used oil transporter: No

Historical Generators:

Date form received by agency: 07/07/1999

Facility name: ASHLAND CHEMICAL CO Classification: Not a generator, verified

Date form received by agency: 03/04/1999

Facility name: ASHLAND CHEMICAL CO

ASHLAND CHEMICAL CO (Continued)

1000388278

Site name: ASHLAND CHEMICAL CO. Classification: Large Quantity Generator

Date form received by agency: 09/01/1996

Facility name: ASHLAND CHEMICAL CO
Classification: Large Quantity Generator

Date form received by agency: 04/16/1996

Facility name: ASHLAND CHEMICAL CO
Site name: ARISTECH CHEMICAL CORP
Classification: Large Quantity Generator

Date form received by agency: 03/23/1994

Facility name: ASHLAND CHEMICAL CO
Site name: ARISTECH CHEMICAL CORP.
Classification: Large Quantity Generator

Date form received by agency: 02/28/1992

Facility name: ASHLAND CHEMICAL CO

Site name: ARISTECH CHEMICAL CORPORATION

Classification: Large Quantity Generator

Date form received by agency: 04/10/1990

Facility name: ASHLAND CHEMICAL CO
Site name: ARISTECH CHEMICAL CORP
Classification: Large Quantity Generator

Corrective Action Summary:

Event date: 09/01/1984 Event: CA049PA

Event date: 09/01/1984

Event: CA Prioritization, Facility or area was assigned a low corrective

action priority.

Event date: 09/01/1984 Event: CA029ST

Event date: 01/01/1985 Event: CA049SI

Event date: 11/16/1988
Event: RFA Completed

Event date: 11/16/1988
Event: RFA Completed

Event date: 09/26/1989
Event: RFI Imposition

Event date: 09/26/1989
Event: CA021OP

Event date: 03/23/1992

Event: CA Prioritization, Facility or area was assigned a low corrective

action priority.

ASHLAND CHEMICAL CO (Continued)

1000388278

Event date: 03/23/1992

Event: Stabilization Measures Evaluation, This facility is not amenable to

stabilization activity at the present time for reasons other than 1it appears to be technically infeasible or inappropriate (NF) or 2there is a lack of technical information (IN). Reasons for this conclusion may be the status of closure at the facility, the degree of risk, timing considerations, the status of corrective action work at

the facility, or other administrative considerations.

Event date: 03/23/1992

Event: Stabilization Measures Evaluation, This facility is not amenable to

stabilization activity at the present time for reasons other than 1-it appears to be technically infeasible or inappropriate (NF) or 2-there is a lack of technical information (IN). Reasons for this conclusion may be the status of closure at the facility, the degree of risk, timing considerations, the status of corrective action work at

the facility, or other administrative considerations.

Event date: 07/14/1999

Event: Current Human Exposures under Control, More information is needed to

make a determination.

Event date: 07/14/1999

Event: Igration of Contaminated Groundwater under Control, More information

is needed to make a determination.

Event date: 09/27/2004

Event: Current Human Exposures under Control, Yes, Current Human Exposures

Under Control has been verified. Based on a review of information contained in the EI determination, current human exposures are expected to be under control at the facility under current and reasonably expected conditions. This determination will be re-evaluated when the Agency/State becomes aware of significant

changes at the facility.

Event date: 01/26/2005 Event: RFI Imposition

Event date: 09/29/2005

Event: Igration of Contaminated Groundwater under Control, Yes, Migration of

Contaminated Groundwater Under Control has been verified. Based on a review of information contained in the EI determination, it has been determined that migration of contaminated groundwater is under control at the facility. Specifically, this determination indicates that the migration of contaminated groundwater is under control, and that monitoring will be conducted to confirm that contaminated groundwater remains within the existing area of contaminated groundwater. This determination will be re-evaluated when the Agency becomes aware of

significant changes at the facility.

Facility Has Received Notices of Violations:

Regulation violated: FR - 264.70-77.E
Area of violation: TSD - General
Date violation determined: 11/22/1995
Date achieved compliance: 11/22/1995

Violation lead agency: State

Enforcement action: WRITTEN INFORMAL

ASHLAND CHEMICAL CO (Continued)

1000388278

Enforcement action date: 11/22/1995
Enf. disposition status: Not reported
Enf. disp. status date: Not reported
Enforcement lead agency: State
Proposed penalty amount: 0
Paid penalty amount: 0

Regulation violated: FR - 264.10-18.B Area of violation: TSD - General Date violation determined: 11/22/1995 Date achieved compliance: 12/01/1995

Violation lead agency: State

Enforcement action date:

Enforcement action: WRITTEN INFORMAL

11/22/1995

Enf. disposition status: Not reported Enf. disp. status date: Not reported Enforcement lead agency: State
Proposed penalty amount: 0
Paid penalty amount: 0

Regulation violated: FR - 264.10-18.B
Area of violation: TSD - General
Date violation determined: 10/05/1995
Date achieved compliance: Violation lead agency: State

Enforcement action: WRITTEN INFORMAL

Enforcement action date: 10/05/1995
Enf. disposition status: Not reported
Enf. disp. status date: Not reported
Enforcement lead agency: State
Proposed penalty amount: 0
Final penalty amount: 0
Paid penalty amount: 0

Regulation violated: F - 262.40-43.D Area of violation: Generators - General

Date violation determined: 07/08/1993
Date achieved compliance: 07/12/1993

Violation lead agency: State

Enforcement action: WRITTEN INFORMAL

Enforcement action date: 07/08/1993
Enf. disposition status: Not reported
Enf. disp. status date: Not reported
Enforcement lead agency: State
Proposed penalty amount: 0

Proposed penalty amount: 0 Final penalty amount: 0 Paid penalty amount: 0

Regulation violated: F - 262.30-34.C Area of violation: Generators - General

Date violation determined: 07/08/1993
Date achieved compliance: 07/12/1993
Violation lead agency: State

Enforcement action: WRITTEN INFORMAL

Enforcement action date: 07/08/1993

ASHLAND CHEMICAL CO (Continued)

1000388278

Enf. disposition status:

Enf. disp. status date:

Enforcement lead agency:

Proposed penalty amount:

Final penalty amount:

Paid penalty amount:

O

Not reported

Not r

Regulation violated: F - 262.20-23.B Area of violation: Generators - General

Date violation determined: 07/08/1993
Date achieved compliance: 07/12/1993

Violation lead agency: State

Enforcement action: WRITTEN INFORMAL

Enforcement action date: 07/08/1993
Enf. disposition status: Not reported
Enf. disp. status date: Not reported
Enforcement lead agency: State
Proposed penalty amount: 0
Final penalty amount: 0
Paid penalty amount: 0

Regulation violated: F - 262.10-12.A Area of violation: Generators - General

Date violation determined: 07/08/1993
Date achieved compliance: 07/12/1993
Violation lead agency: State

Enforcement action: WRITTEN INFORMAL

Enforcement action date: 07/08/1993
Enf. disposition status: Not reported
Enf. disp. status date: Not reported
Enforcement lead agency: State
Proposed penalty amount: 0
Final penalty amount: 0
Paid penalty amount: 0

Regulation violated: F - 262.50-60
Area of violation: Generators - General

Date violation determined: 07/08/1993
Date achieved compliance: 07/12/1993

Violation lead agency: State

Enforcement action: WRITTEN INFORMAL

Enforcement action date: 07/08/1993
Enf. disposition status: Not reported
Enf. disp. status date: Not reported
Enforcement lead agency: State

Enforcement lead agency: S
Proposed penalty amount: 0
Final penalty amount: 0
Paid penalty amount: 0

Regulation violated: F - 261.5

Area of violation: Generators - General

Date violation determined: 07/08/1993
Date achieved compliance: 07/12/1993
Violation lead agency: State

Enforcement action: WRITTEN INFORMAL

Enforcement action date: 07/08/1993
Enf. disposition status: Not reported

ASHLAND CHEMICAL CO (Continued)

1000388278

Enf. disp. status date: Not reported Enforcement lead agency: State
Proposed penalty amount: 0
Final penalty amount: 0
Paid penalty amount: 0

Regulation violated: F - 264.30-37.C
Area of violation: TSD - General
Date violation determined: 03/20/1992
Date achieved compliance: Violation lead agency: State

Enforcement action: INITIAL 3008(A) COMPLIANCE

Enforcement action date: 04/21/1992
Enf. disposition status: Not reported
Enf. disp. status date: Not reported
Enforcement lead agency: State
Proposed penalty amount: 0
Paid penalty amount: 0

Regulation violated: F - 264.10-18.B
Area of violation: TSD - General
Date violation determined: 03/20/1992
Date achieved compliance: Violation lead agency: State

Enforcement action: INITIAL 3008(A) COMPLIANCE

Enforcement action date: 04/21/1992
Enf. disposition status: Not reported
Enf. disp. status date: Not reported
Enforcement lead agency: State
Proposed penalty amount: 0
Paid penalty amount: 0

Regulation violated: F - 262.30-34.C Area of violation: Generators - General

Date violation determined: 03/20/1992
Date achieved compliance: 05/21/1992

Violation lead agency: State

Enforcement action: INITIAL 3008(A) COMPLIANCE

Enforcement action date: 04/21/1992
Enf. disposition status: Not reported
Enf. disp. status date: Not reported
Enforcement lead agency: State
Proposed penalty amount: 600
Final penalty amount: 0
Paid penalty amount: 0

Regulation violated: F - 262.50-60
Area of violation: Generators - General

Date violation determined: 05/14/1991
Date achieved compliance: 03/02/1992
Violation lead agency: State

Enforcement action: WRITTEN INFORMAL

Enforcement action date: 06/27/1991
Enf. disposition status: Not reported
Enf. disp. status date: Not reported

ASHLAND CHEMICAL CO (Continued)

1000388278

Enforcement lead agency: State
Proposed penalty amount: 0
Final penalty amount: 0
Paid penalty amount: 0

Regulation violated: F - 268.7
Area of violation: LDR - General
Date violation determined: 05/14/1991
Date achieved compliance: 03/02/1992
Violation lead agency: State

Enforcement action: WRITTEN INFORMAL

Enforcement action date: 06/27/1991
Enf. disposition status: Not reported
Enf. disp. status date: Not reported
Enforcement lead agency: State
Proposed penalty amount: 0
Final penalty amount: 0
Paid penalty amount: 0

Regulation violated: F - 262.20-23.B
Area of violation: Generators - General

Date violation determined: 05/14/1991 Date achieved compliance: 03/02/1992 Violation lead agency: State

Enforcement action: WRITTEN INFORMAL

Enforcement action date: 06/27/1991
Enf. disposition status: Not reported
Enf. disp. status date: Not reported
Enforcement lead agency: State
Proposed penalty amount: 0
Final penalty amount: 0
Paid penalty amount: 0

Regulation violated: F - 268 ALL
Area of violation: LDR - General
Date violation determined: 05/14/1991
Date achieved compliance: 03/02/1992

Violation lead agency: State

Enforcement action: WRITTEN INFORMAL Enforcement action date: 06/27/1991

Enf. disposition status: Not reported Enf. disp. status date: Not reported Enforcement lead agency: State Proposed penalty amount: 0
Final penalty amount: 0

Paid penalty amount: 0

Regulation violated: FR - 262.50-60

Area of violation: Generators - General Date violation determined: 06/28/1990

Date achieved compliance: 10/05/1990
Violation lead agency: EPA
Enforcement action: Not reported

Enforcement action date:
Enf. disposition status:
Enf. disp. status date:
Enforcement lead agency:
Not reported
Not reported
Not reported
Not reported
Not reported
Not reported

ASHLAND CHEMICAL CO (Continued)

1000388278

Proposed penalty amount: 0 Final penalty amount: 0 Paid penalty amount: 0

Regulation violated: FR - 262.50-60
Area of violation: Generators - General

Date violation determined: 06/28/1990
Date achieved compliance: 10/05/1990
Violation lead agency: EPA

Enforcement action: WRITTEN INFORMAL

Enforcement action date: 08/15/1990
Enf. disposition status: Not reported
Enf. disp. status date: Not reported
Enforcement lead agency: EPA

Proposed penalty amount: 0 Final penalty amount: 0 Paid penalty amount: 0

Regulation violated: FR - 262.50-60
Area of violation: Generators - General

Date violation determined: 11/20/1989
Date achieved compliance: 01/22/1991
Violation lead agency: State

Enforcement action: FINAL 3008(A) COMPLIANCE ORDER

Enforcement action date: 05/02/1990
Enf. disposition status: Not reported
Enf. disp. status date: Not reported
Enforcement lead agency: State
Proposed penalty amount: 0
Final penalty amount: 4600
Paid penalty amount: 3600

Regulation violated: FR - 262.50-60
Area of violation: Generators - General

Date violation determined: 11/20/1989
Date achieved compliance: 01/22/1991
Violation lead agency: State

violation lead agency. State

Enforcement action: WRITTEN INFORMAL

Enforcement action date: 12/27/1989
Enf. disposition status: Not reported
Enf. disp. status date: Not reported
Enforcement lead agency: State
Proposed penalty amount: 0

Final penalty amount: 0

Proposed penalty amount: 0 Final penalty amount: 0 Paid penalty amount: 0

Regulation violated: FR - 262.50-60
Area of violation: Generators - General

Date violation determined: 02/10/1989
Date achieved compliance: 04/20/1989
Violation lead agency: State

Enforcement action: WRITTEN INFORMAL

Enforcement action date: 04/04/1989
Enf. disposition status: Not reported
Enf. disp. status date: Not reported
Enforcement lead agency: State
Proposed penalty amount: 0

ASHLAND CHEMICAL CO (Continued)

1000388278

Final penalty amount: 0
Paid penalty amount: 0

Evaluation Action Summary:

Evaluation date: 06/25/2002

Evaluation: FOCUSED COMPLIANCE INSPECTION

Area of violation:

Date achieved compliance:

Evaluation lead agency:

Not reported

Not reported

State

Evaluation date: 03/07/1996

Evaluation: COMPLIANCE EVALUATION INSPECTION ON-SITE

Area of violation:

Date achieved compliance:

Evaluation lead agency:

Not reported

Not reported

State

Evaluation date: 11/22/1995

Evaluation: COMPLIANCE EVALUATION INSPECTION ON-SITE

Area of violation: TSD - General Date achieved compliance: 11/22/1995 Evaluation lead agency: State

Evaluation date: 11/22/1995

Evaluation: COMPLIANCE EVALUATION INSPECTION ON-SITE

Area of violation: TSD - General Date achieved compliance: 12/01/1995 Evaluation lead agency: State

Evaluation date: 06/14/1995

Evaluation: COMPLIANCE EVALUATION INSPECTION ON-SITE

Area of violation: TSD - General Date achieved compliance: 10/05/1995 Evaluation lead agency: State

Evaluation date: 06/15/1993

Evaluation: FINANCIAL RECORD REVIEW

Area of violation:

Date achieved compliance:

Evaluation lead agency:

Not reported

Not reported

State

Evaluation date: 05/27/1993

Evaluation: COMPLIANCE EVALUATION INSPECTION ON-SITE

Area of violation:

Date achieved compliance:

Evaluation lead agency:

Not reported

Not reported

State

Evaluation date: 05/25/1993

Evaluation: COMPLIANCE EVALUATION INSPECTION ON-SITE

Area of violation: Generators - General

Date achieved compliance: 07/12/1993 Evaluation lead agency: State

Evaluation date: 03/16/1992

Evaluation: FINANCIAL RECORD REVIEW

Area of violation:

Date achieved compliance:

Evaluation lead agency:

Not reported

Not reported

State

ASHLAND CHEMICAL CO (Continued)

1000388278

Evaluation date: 02/04/1992

Evaluation: COMPLIANCE EVALUATION INSPECTION ON-SITE

Area of violation: Generators - General

Date achieved compliance: 05/21/1992 Evaluation lead agency: State

Evaluation date: 02/04/1992

Evaluation: COMPLIANCE EVALUATION INSPECTION ON-SITE

Area of violation: TSD - General Date achieved compliance: 05/21/1992 Evaluation lead agency: State

Evaluation date: 05/15/1991

Evaluation: FINANCIAL RECORD REVIEW

Area of violation:

Date achieved compliance:

Evaluation lead agency:

Not reported

Not reported

State

Evaluation date: 05/14/1991

Evaluation: COMPLIANCE EVALUATION INSPECTION ON-SITE

Area of violation: LDR - General Date achieved compliance: 03/02/1992 Evaluation lead agency: State

Evaluation date: 05/14/1991

Evaluation: COMPLIANCE EVALUATION INSPECTION ON-SITE

Area of violation: Generators - General

Date achieved compliance: 03/02/1992 Evaluation lead agency: State

Evaluation date: 06/28/1990

Evaluation: COMPLIANCE EVALUATION INSPECTION ON-SITE

Area of violation: Generators - General

Date achieved compliance: 10/05/1990 Evaluation lead agency: EPA

Evaluation date: 11/29/1989

Evaluation: FINANCIAL RECORD REVIEW

Area of violation:

Date achieved compliance:

Evaluation lead agency:

Not reported

State

Evaluation date: 11/20/1989

Evaluation: COMPLIANCE EVALUATION INSPECTION ON-SITE

Area of violation: Generators - General

Date achieved compliance: 01/22/1991 Evaluation lead agency: State

Evaluation date: 05/15/1989

Evaluation: FINANCIAL RECORD REVIEW

Area of violation: Not reported
Date achieved compliance: Not reported
Evaluation lead agency: State

Evaluation date: 02/10/1989

Evaluation: COMPLIANCE EVALUATION INSPECTION ON-SITE

Area of violation: Generators - General

ASHLAND CHEMICAL CO (Continued)

1000388278

Date achieved compliance: 04/20/1989 Evaluation lead agency: State

Evaluation date: 02/07/1989

Evaluation: FINANCIAL RECORD REVIEW

Area of violation: Not reported
Date achieved compliance: Not reported
Evaluation lead agency: State

FINDS:

Registry ID: 110000479214

Environmental Interest/Information System

The NEI (National Emissions Inventory) database contains information on stationary and mobile sources that emit criteria air pollutants and their precursors, as well as hazardous air pollutants (HAPs).

US EPA TRIS (Toxics Release Inventory System) contains information from facilities on the amounts of over 300 listed toxic chemicals that these facilities release directly to air, water, land, or that are transported off-site.

RCRAInfo is a national information system that supports the Resource Conservation and Recovery Act (RCRA) program through the tracking of events and activities related to facilities that generate, transport, and treat, store, or dispose of hazardous waste. RCRAInfo allows RCRA program staff to track the notification, permit, compliance, and corrective action activities required under RCRA.

CRITERIA AND HAZARDOUS AIR POLLUTANT INVENTORY

CORTESE:

Region: CORTESE
Facility County Code: 36
Reg By: LTNKA
Reg Id: 083600796T

LUST:

 Region:
 STATE

 Global Id:
 T1000000833

 Latitude:
 34.0509477

 Longitude:
 -117.3285658

 Case Type:
 LUST Cleanup Site

 Status:
 Completed - Case Closed

Status Date: 03/31/1988

Lead Agency: SAN BERNARDINO COUNTY LOP

Case Worker: Not reported
Local Agency: Not reported
RB Case Number: 083600796T
LOC Case Number: Not reported
File Location: Regional Board
Potential Media Affect: Not reported

Potential Contaminants of Concern: Other Solvent or Non-Petroleum Hydrocarbon, Other Petroleum, Stoddard

solvent / Mineral Spriits / Distillates

Site History: Not reported

ASHLAND CHEMICAL CO (Continued)

1000388278

Click here to access the California GeoTracker records for this facility:

LUST:

Global Id: T10000000833

Contact Type: Regional Board Caseworker Contact Name: CARL BERNHARDT

Organization Name: SANTA ANA RWQCB (REGION 8)
Address: 3737 MAIN STREET, SUITE 500

City: RIVERSIDE

Email: cbernhardt@waterboards.ca.gov

Phone Number: 9517824495

LUST:

 Global Id:
 T1000000833

 Action Type:
 Other

 Date:
 01/01/1950

 Action:
 Leak Reported

Global Id: T1000000833
Action Type: ENFORCEMENT
Date: 03/31/1988

Action: Closure/No Further Action Letter

 Global Id:
 T10000000833

 Action Type:
 Other

 Date:
 01/01/1950

 Action:
 Leak Discovery

LUST REG 8:

Region: 8

County: San Bernardino
Regional Board: Santa Ana Region
Facility Status: Pollution Characterization

Case Number: 083600796T Local Case Num: Not reported

Case Type: Other ground water affected

Substance: Solvents
Qty Leaked: Not reported

Abate Method: Excavate and Dispose - remove contaminated soil and dispose in

approved site

Cross Street: LA CADENA

Enf Type: SEL

Funding: Not reported
How Discovered: Tank Closure
How Stopped: Not reported
Leak Cause: UNK
Leak Source: UNK

Global ID: T0607100083 How Stopped Date: Not reported 3/25/1988 Enter Date: Review Date: 2/29/1988 Prelim Assess: Not reported Discover Date: 2/29/1988 Enforcement Date: Not reported Close Date: Not reported

ASHLAND CHEMICAL CO (Continued)

1000388278

Workplan: Not reported Pollution Char: 3/25/1988
Remed Plan: Not reported Remed Action: Not reported Monitoring: Not reported Enter Date: 3/25/1988

GW Qualifies: <

Soil Qualifies: Not reported Operator: Not reported Facility Contact: Not reported Interim: Yes

Oversite Program: LUST

Latitude: 34.05102034 Longitude: -117.3290388 MTBE Date: 3/12/1999 Max MTBE GW: 10

Max MTBE GW: 10 MTBE Concentration: 1

Max MTBE Soil: Not reported

MTBE Fuel:

MTBE Tested: MTBE Detected. Site tested for MTBE & MTBE detected

MTBE Class: C
Staff: CAB
Staff Initials: RR1

Lead Agency: Regional Board

Local Agency: 36000L

Hydr Basin #: UPPER SANTA ANA VALL

Beneficial: Not reported Priority: Not reported Cleanup Fund Id: Not reported Work Suspended: Not reported

Summary: 14 TOTAL TANKS REMOVED ON 02/29/88, CONTAINING VARIOUS SOLVENTS, AROMATIC

HYDROCARBONS, AND STYRENE. SOIL CONTAMINATION AT SW CORNER OF PROPERTY

SLIC:

Region: STATE

Facility Status: Open - Verification Monitoring

 Status Date:
 06/30/2006

 Global Id:
 T0607100083

Lead Agency: SANTA ANA RWQCB (REGION 8)

Lead Agency Case Number:Not reportedLatitude:34.051020337Longitude:-117.3290388Case Type:Cleanup Program Site

Case Worker: CAB
Local Agency: Not reported
RB Case Number: 083600796T
File Location: Not reported

Potential Media Affected: Other Groundwater (uses other than drinking water)

Potential Contaminants of Concern: * Solvents Site History: Not reported

Click here to access the California GeoTracker records for this facility:

SWEEPS UST:

Status: A Comp Number: 42161

ASHLAND CHEMICAL CO (Continued)

1000388278

Number: 9

 Board Of Equalization:
 44-021010

 Ref Date:
 08-28-91

 Act Date:
 08-28-91

 Created Date:
 02-29-88

 Tank Status:
 A

 Owner Tank Id:
 U-101

Swrcb Tank Id: 36-000-042161-000001

 Actv Date:
 08-23-88

 Capacity:
 25000

 Tank Use:
 UNKNOWN

Stg: P
Content: Y
Number Of Tanks: 4

Status: A
Comp Number: 42161
Number: 9

 Board Of Equalization:
 44-021010

 Ref Date:
 08-28-91

 Act Date:
 08-28-91

 Created Date:
 02-29-88

 Tank Status:
 A

 Owner Tank Id:
 U-102

Swrcb Tank Id: 36-000-042161-000002

 Actv Date:
 08-23-88

 Capacity:
 25000

 Tank Use:
 UNKNOWN

Stg: P Content: Y

Number Of Tanks: Not reported

Status: A
Comp Number: 42161
Number: 9

 Board Of Equalization:
 44-021010

 Ref Date:
 08-28-91

 Act Date:
 08-28-91

 Created Date:
 02-29-88

 Tank Status:
 A

 Owner Tank Id:
 U-103

Swrcb Tank Id: 36-000-042161-000003

Actv Date: 08-23-88
Capacity: 8000
Tank Use: UNKNOWN

Stg: P Content: Y

Number Of Tanks: Not reported

Status: A
Comp Number: 42161
Number: 9

 Board Of Equalization:
 44-021010

 Ref Date:
 08-28-91

 Act Date:
 08-28-91

 Created Date:
 02-29-88

 Tank Status:
 A

ASHLAND CHEMICAL CO (Continued)

1000388278

Owner Tank Id: U-104

Swrcb Tank Id: 36-000-042161-000004

 Actv Date:
 08-24-88

 Capacity:
 8000

 Tank Use:
 M.V. FUEL

 Sta:
 P

Stg: P
Content: Y

Number Of Tanks: Not reported

San Bern. Co. Permit:

Region: SAN BERNARDINO
Facility ID: FA0001146
Owner: ASHLAND INC.
Permit Number: PT0019159

Permit Category: GENERATOR - 0-10 EMPLOYEES

Facility Status: INACTIVE

Expiration Date: 2008-08-31 00:00:00

Region: SAN BERNARDINO
Facility ID: FA0001146
Owner: ASHLAND INC.
Permit Number: PT0019158
Permit Category: EPCRA FACILITY

Facility Status: ACTIVE

Expiration Date: 2012-08-31 00:00:00

Region: SAN BERNARDINO

Facility ID: FA0001146
Owner: ASHLAND INC.
Permit Number: PT0019160

Permit Category: HAZMAT HANDLER 0-10 EMPLOYEES

Facility Status: ACTIVE

Expiration Date: 2012-08-31 00:00:00

HAZNET:

Year: 1999

Gepaid: CAD091933895

Contact: ASHLAND INCORPORATED

Telephone: 6147906241 Mailing Name: Not reported

Mailing Address: 5200 BLAZER PARKWAY Mailing City,St,Zip: DUBLIN, CA 430175309

Gen County: San Bernardino
TSD EPA ID: CAD008302903
TSD County: Los Angeles

Waste Category: Aqueous solution with total organic residues less than 10 percent

Disposal Method: R01
Tons: 12.4891
Facility County: San Bernardino

Year: 1999

Gepaid: CAD091933895

Contact: ASHLAND INCORPORATED

Telephone: 6147906241 Mailing Name: Not reported

Mailing Address: 5200 BLAZER PARKWAY

ASHLAND CHEMICAL CO (Continued)

1000388278

Mailing City, St, Zip: DUBLIN, CA 430175309

Gen County: San Bernardino TSD EPA ID: CAT000646117

TSD County: Kings

Waste Category: Polymeric resin waste

Disposal Method: D80 Tons: 1.15

Facility County: San Bernardino

Year: 1999

Gepaid: CAD091933895

Contact: ASHLAND INCORPORATED

Telephone: 6147906241 Mailing Name: Not reported

Mailing Address: 5200 BLAZER PARKWAY Mailing City,St,Zip: DUBLIN, CA 430175309

Gen County: San Bernardino TSD EPA ID: CAT000646117

TSD County: Kings

Waste Category: Other organic solids

Disposal Method: D80 Tons: 45.875

Facility County: San Bernardino

Year: 1999

Gepaid: CAD091933895

Contact: ASHLAND INCORPORATED

Telephone: 6147906241 Mailing Name: Not reported

Mailing Address: 5200 BLAZER PARKWAY Mailing City,St,Zip: DUBLIN, CA 430175309

Gen County: San Bernardino TSD EPA ID: UTD048406144

TSD County: 99

Waste Category: Off-specification, aged or surplus organics

Disposal Method: ***

Tons: 2.5228

Facility County: San Bernardino

Year: 1998

Gepaid: CAD091933895

Contact: ASHLAND INCORPORATED

Telephone: 6147906241 Mailing Name: Not reported

Mailing Address: 5200 BLAZER PARKWAY Mailing City, St, Zip: DUBLIN, CA 430175309

Gen County: San Bernardino
TSD EPA ID: CAD008302903
TSD County: Los Angeles

Waste Category: Off-specification, aged or surplus inorganics

Disposal Method: H01 Tons: .2293

Facility County: San Bernardino

Click this hyperlink while viewing on your computer to access 20 additional CA_HAZNET: record(s) in the EDR Site Report.

ASHLAND CHEMICAL CO (Continued)

1000388278

EMI:

 Year:
 1987

 County Code:
 36

 Air Basin:
 SC

 Facility ID:
 55344

 Air District Name:
 SC

 SIC Code:
 2821

Air District Name: SOUTH COAST AQMD

Community Health Air Pollution Info System: Not reported Consolidated Emission Reporting Rule: Not reported

Total Organic Hydrocarbon Gases Tons/Yr: 8
Reactive Organic Gases Tons/Yr: 6
Carbon Monoxide Emissions Tons/Yr: 0
NOX - Oxides of Nitrogen Tons/Yr: 5
SOX - Oxides of Sulphur Tons/Yr: 0
Particulate Matter Tons/Yr: 1
Part. Matter 10 Micrometers & Smllr Tons/Yr: 0

 Year:
 1990

 County Code:
 36

 Air Basin:
 SC

 Facility ID:
 55344

 Air District Name:
 SC

 SIC Code:
 2821

Air District Name: SOUTH COAST AQMD

Community Health Air Pollution Info System: Not reported Consolidated Emission Reporting Rule: Not reported

Total Organic Hydrocarbon Gases Tons/Yr:

Reactive Organic Gases Tons/Yr:

Carbon Monoxide Emissions Tons/Yr:

1 NOX - Oxides of Nitrogen Tons/Yr:

2 SOX - Oxides of Sulphur Tons/Yr:

Particulate Matter Tons/Yr:

0 Part. Matter 10 Micrometers & Smllr Tons/Yr:

ENVIROSTOR:

Site Type: Corrective Action
Site Type Detailed: Corrective Action

Acres: 4
NPL: NO
Regulatory Agencies: SMBRP
Lead Agency: WM

Program Manager: Stephanie Lewis Supervisor: Juli Propes

Division Branch: Cleanup Chatsworth Facility ID: 80001709

 Facility ID:
 8000170

 Site Code:
 400207

 Assembly:
 62

 Senate:
 32

Special Program: Not reported Status: Active Status Date: 06/15/2009 Restricted Use: NO

Site Mgmt. Req.: NONE SPECIFIED Funding: Not reported Latitude: 34.05089

ASHLAND CHEMICAL CO (Continued)

1000388278

Longitude: -117.3283 APN: 016331127

Past Use: HAZARDOUS WASTE STORAGE - TANKS/CONTAINERS, MANUFACTURING -

CHEMICALS, VEHICLE MAINTENANCE

Potential COC: 30272, 30484, 30550, 30593 Confirmed COC: 30484, 30272, 30550, 30593 Potential Description: OTH, SED, SOIL, SV

Alias Name: ARISTECH CHEMICAL CORPORATION

Alias Type: Alternate Name
Alias Name: 016331127
Alias Type: APN

Alias Name: CAD091933895

Alias Type: EPA Identification Number

Alias Name: 400207

Alias Type: Project Code (Site Code)

Alias Name: 36280004
Alias Type: Envirostor ID Number

Alias Name: 80001709
Alias Type: Envirostor ID Number

Completed Info:

Completed Area Name: PROJECT WIDE
Completed Sub Area Name: Not reported
Completed Document Type: Community Profile
O1/20/2009
Comments: Not reported

Completed Area Name: PROJECT WIDE
Completed Sub Area Name: Not reported
Completed Document Type: Fact Sheets
Completed Date: 01/20/2009
Comments: Not reported

Completed Area Name: PROJECT WIDE
Completed Sub Area Name: Not reported
Completed Document Type: RFI Workplan
Completed Date: 11/28/2008
Comments: Not reported

Completed Area Name: PROJECT WIDE
Completed Sub Area Name: Not reported
Completed Document Type: Other Report
Completed Date: 03/31/2005
Comments: Not reported

Completed Area Name: Test OU

Completed Sub Area Name: ENTIRE FACILITY

Completed Document Type: Preliminary Assessment Report

Completed Date: 01/01/1985 Comments: Not reported

Completed Area Name: Test OU

Completed Sub Area Name: ENTIRE FACILITY

Completed Document Type: Preliminary Assessment Report

Completed Date: 09/01/1984 Comments: Not reported

Completed Area Name: Test OU

ASHLAND CHEMICAL CO (Continued)

1000388278

Completed Sub Area Name: ENTIRE FACILITY
Completed Document Type: Consent Order
Completed Date: 01/26/2005
Comments: Not reported

Completed Area Name: Sites With No Operable Unit

Completed Sub Area Name: UNLINED DITCH

Completed Document Type: Interim Measures Questionnaire

Completed Date: 03/23/1992 Comments: Not reported

Completed Area Name: Sites With No Operable Unit

Completed Sub Area Name: UNLINED DITCH

Completed Document Type: RCRA Facility Assessment Report

Completed Date: 11/16/1988 Comments: Not reported

Completed Area Name: PROJECT WIDE Completed Sub Area Name: Not reported

Completed Document Type: Annual Oversight Cost Estimate

Completed Date: 10/27/2009
Comments: Letter sent to RP.

Completed Area Name: Sites With No Operable Unit

Completed Sub Area Name: UNLINED DITCH

Completed Document Type: * Historical Operating Permit Authority

Completed Date: 11/15/1989
Comments: Not reported

Not reported Future Area Name: Future Sub Area Name: Not reported Future Document Type: Not reported Future Due Date: Not reported Schedule Area Name: **PROJECT WIDE** Schedule Sub Area Name: Not reported **RFI** Report Schedule Document Type: Schedule Due Date: 11/11/2010 Not reported Schedule Revised Date:

HWP:

EPA Id: CAD091933895 Latitude: 34.050893 Longitude: -117.328362

Facility Type: HAZ WASTE - NON-OPERATING

Cleanup Status: Not reported

Region: CYPRESS, GEOLOGY CAL SUPPORT

Permit Maintenance Lead: Not reported
Permit Renewal Lead: Not reported
Corrective Action Lead: RODNEY COLLINS
Supervisor: Not reported
Site Code: 400207
Assembly District: 62
Senate District: 32

Public Information Officer: Not reported

Facility Status: Inactive facility - Undergoing Corrective Action: The facility is

located in a light industrial zone, in Colton, California. It operated as a polyester resins plant. The primary operations

ASHLAND CHEMICAL CO (Continued)

1000388278

generated waste streams, which consisted of styrene, polymer, silica, organic acids, and ethylene. Some of these waste streams were sent to the on-site incinerator for thermal destruction and some were stored at the hazardous waste storage area. The United States Environmental Protection Agency (U.S.EPA) and the Department of Health Services (DHS) issued permits to the facility for the incinerator and the hazardous waste storage area, respectively. The permit issued by DHS became effective on November 6, 1989 and expired on November 6, 1994. The permit issued by U.S. EPA became effective on November 15, 1989 and expired on November 15, 1994. Aristech s closure certification for the two hazardous waste management units (HWMUs) was acknowledged by DTSC on May 21, 1998. On November 1988, U.S. EPA completed a RCRA Facility Assessment and identified a total of 17 solid waste management units and three areas of concern that either have released or may release hazardous waste or hazardous waste constituents into the environment. Evidence of groundwater and soil contamination are supported by data from the soil and groundwater samples taking during closure activities and later additional assessment reports. As a result, corrective action was initiated to further investigate and remediate the contamination. A Consent Agreement was signed on January 26, 2005. Currently, DTSC is reviewing the RCRA Facility Investigation (RFI) Workplan. The RFI Workplan will be used to determine the nature and extend of the contamination at the Aristech site. Once the RFI Workplan is approved, it will be implemented to address the contamination at the Aristech site.

Site History: Not reported

HWP:

EPA Id: CAD091933895 Unit Names: TANKSTR1

Event Description: INTENDS/CLOSED ALL WASTE HANDLING FACILITY

Actual Date: 1994-11-01 00:00:00

Doc Comments: Not reported

EPA Id: CAD091933895
Unit Names: INCIN1, TANKSTR1
Event Description: Trial Burn Results Received
Actual Date: 1989-01-30 00:00:00

Doc Comments: Not reported

EPA Id: CAD091933895 Unit Names: INCIN1, TANKSTR1

Event Description: RCRA PERMIT ISSUED WITH HAZARDOUS AND SOLID WASTE AMENDMENTS REQUIREMENTS, INC.

Actual Date: 1989-09-26 00:00:00

Doc Comments: Not reported

 EPA Id:
 CAD091933895

 Unit Names:
 TANKSTR1

 Event Description:
 Part B Call-In

 Actual Date:
 1993-09-21 00:00:00

Doc Comments: Not reported

EPA Id: CAD091933895
Unit Names: INCIN1, TANKSTR1
Event Description: Draft Permit Issued
Actual Date: 1989-06-15 00:00:00

Doc Comments: Not reported

ASHLAND CHEMICAL CO (Continued)

1000388278

EPA Id: CAD091933895 INCIN1, TANKSTR1 **Unit Names: Event Description:** Notice of Deficiency Actual Date: 1988-03-18 00:00:00

Doc Comments: Not reported

EPA Id: CAD091933895 Unit Names: INCIN1, TANKSTR1 **Event Description:** Notice of Deficiency 1987-09-18 00:00:00 Actual Date:

Not reported Doc Comments:

EPA Id: CAD091933895 Unit Names: TANKSTR1

Trial Burn Results Received **Event Description:** 1993-09-17 00:00:00 Actual Date: Doc Comments: Not reported

HWP:

EPA Id: CAD091933895 INCIN1, TANKSTR1 Unit Names: **Event Description:** Closure Notice Received Actual Date: 1995-03-22 00:00:00

Doc Comments: Not reported

EPA Id: CAD091933895 Unit Names: INCIN1, TANKSTR1

Event Description: Clean Closure Unacceptable

Actual Date: 1998-05-21 00:00:00

Doc Comments: Not reported

EPA Id: CAD091933895 Unit Names: INCIN1, TANKSTR1 **Event Description:** Public Notice - Closure Actual Date: 1995-05-12 00:00:00

Doc Comments: Not reported

EPA Id: CAD091933895 Unit Names: INCIN1, TANKSTR1 Closure Plan Requested **Event Description:** Actual Date: 1995-06-23 00:00:00

Doc Comments: Not reported

ARISTECH CHEMICAL CORPORATION 22 291 WEST ADAMS STREET **COLTON, CA 92324**

HAZNET S103951107 **ENVIROSTOR** N/A

HAZNET:

1998 Year:

CAL000124342 Gepaid:

Contact: ASHLAND CHEMICAL COMPANY

Telephone: 6147904277 Mailing Name: Not reported

Mailing Address: 5200 BLAZER PKWY Mailing City, St, Zip: DUBLIN, CA 430175309

Gen County: San Bernardino

ARISTECH CHEMICAL CORPORATION (Continued)

S103951107

TSD EPA ID: CAD008302903
TSD County: Los Angeles
Waste Category: Liquids with pH <= 2

Disposal Method: H01
Tons: 2.5020
Facility County: San Bernardino

Year: 1997

Gepaid: CAL000124342

Contact: ASHLAND CHEMICAL COMPANY

Telephone: 6147904277
Mailing Name: Not reported
Mailing Address: 5200 BLAZER PKWY
Mailing City,St,Zip: DUBLIN, CA 430175309
Gen County: San Bernardino

Gen County: San Bernardino
TSD EPA ID: CAD008302903
TSD County: Los Angeles

Waste Category: Off-specification, aged or surplus organics

Disposal Method: H01
Tons: 19.7241
Facility County: San Bernardino

Year: 1995

Gepaid: CAL000124342

Contact: ASHLAND CHEMICAL COMPANY

Telephone: 6147904277 Mailing Name: Not reported

Mailing Address: 5200 BLAZER PKWY
Mailing City,St,Zip: DUBLIN, CA 430175309

Gen County: San Bernardino
TSD EPA ID: CAD008302903
TSD County: Los Angeles
Waste Category: Liquids with pH <= 2

Disposal Method: R01
Tons: 123.8490
Facility County: San Bernardino

ENVIROSTOR:

Site Type: Historical
Site Type Detailed: * Historical

Acres: 0 NPL: NO

Regulatory Agencies: NONE SPECIFIED Lead Agency: NONE SPECIFIED NONE SPECIFIED Not reported

Supervisor: Referred - Not Assigned Division Branch: Cleanup Cypress

Facility ID: 36280004
Site Code: Not reported
Assembly: Not reported
Senate: Not reported
Special Program: Not reported
Status: Refer: RCRA
Status Date: 08/22/1995

Restricted Use: NO

Site Mgmt. Req.: NONE SPECIFIED Funding: Not reported

ARISTECH CHEMICAL CORPORATION (Continued)

S103951107

Latitude: 34.05108 Longitude: -117.3288

APN: NONE SPECIFIED Past Use: NONE SPECIFIED Potential COC: NONE SPECIFIED NONE SPECIFIED Confirmed COC: Potential Description: NONE SPECIFIED Alias Name: **ASHLAND INC** Alias Type: Alternate Name

Alias Name: GRACE W R & CO - POLYESTER DIVISION

Alias Type: Alternate Name

Alias Name: UNITED STATES STEEL POLYESTER DIVISION

Alias Type: Alternate Name Alias Name: USS CHEMICALS DIV Alias Type: Alternate Name Alias Name: CAD091933895

Alias Type: **EPA Identification Number**

Alias Name: 36280004 Alias Type: **Envirostor ID Number**

Completed Info:

PROJECT WIDE Completed Area Name: Completed Sub Area Name: Not reported Completed Document Type: * Discovery Completed Date: 04/01/1979

FACILITY IDENTIFIED ECKHARDT LIST Comments:

Future Area Name: Not reported Not reported Future Sub Area Name: Future Document Type: Not reported Future Due Date: Not reported Schedule Area Name: Not reported Schedule Sub Area Name: Not reported Schedule Document Type: Not reported Schedule Due Date: Not reported Schedule Revised Date: Not reported

23 WHITTAKER CORP COATINGS & CHEM 1231 S LINCOLN ST **COLTON, CA 92324**

CERC-NFRAP 1000421645 CORRACTS CAD044331999 **RCRA-SQG**

FINDS

CERC-NFRAP:

Site ID: 0901360

Federal Facility: Not a Federal Facility NPL Status: Not on the NPL

Non NPL Status: NFRAP-Site does not qualify for the NPL based on existing information

CERCLIS-NFRAP Site Contact Details:

Contact Sequence ID: 13054328.00000 Person ID: 9271184.00000

Contact Sequence ID: 13060398.00000 Person ID: 9270048.00000

Contact Sequence ID: 13091137.00000 Person ID: 13002167.00000

WHITTAKER CORP COATINGS & CHEM (Continued)

1000421645

Contact Sequence ID: 13175952.00000 Person ID: 9270438.00000

CERCLIS-NFRAP Assessment History:

Action: DISCOVERY
Date Started: Not reported
Date Completed: 01/01/1985
Priority Level: Not reported

Action: PRELIMINARY ASSESSMENT

Date Started: 02/01/1986
Date Completed: 04/01/1986

Priority Level: Higher priority for further assessment

Action: SITE INSPECTION

Date Started: 04/01/1986
Date Completed: 02/01/1988

Priority Level: NFRAP-Site does not qualify for the NPL based on existing information

Action: ARCHIVE SITE
Date Started: Not reported
Date Completed: 02/01/1988
Priority Level: Not reported

CORRACTS:

EPA ID: CAD044331999

EPA Region: 09

Area Name: ENTIRE FACILITY
Actual Date: 04/01/1986

Action: CA075LO - CA Prioritization, Facility or area was assigned a low

corrective action priority

NAICS Code(s): 32551

Paint and Coating Manufacturing

Original schedule date: Not reported Schedule end date: Not reported

RCRA-SQG:

Date form received by agency: 06/20/2006

Facility name:

BASF CORPORATION
Facility address:

1231 S LINCOLN ST
COLTON, CA 92234
EPA ID:
CAD044331999
Mailing address:
PO BOX 825

COLTON, CA 92324

Contact: JOHN PERRIN
Contact address: PO BOX 825

COLTON, CA 92324

Contact country: US

Contact telephone: 573-769-8682

Contact email: PERRINJ@BASF.COM

EPA Region: 09 Land type: Private

Classification: Small Small Quantity Generator

Description: Handler: generates more than 100 and less than 1000 kg of hazardous

WHITTAKER CORP COATINGS & CHEM (Continued)

1000421645

waste during any calendar month and accumulates less than 6000 kg of hazardous waste at any time; or generates 100 kg or less of hazardous waste during any calendar month, and accumulates more than 1000 kg of hazardous waste at any time

Owner/Operator Summary:

Owner/operator name: BASF CORPORATION

Owner/operator address: Not reported

Not reported

Owner/operator country: US

Owner/operator telephone: Not reported Legal status: Private
Owner/Operator Type: Operator
Owner/Op start date: 03/01/2000
Owner/Op end date: Not reported

Owner/operator name: BASF CORPORATION Owner/operator address: 100 CAMPUS DR

FLORHAM PARK, NJ 07932

Owner/operator country: US

Owner/operator telephone: Not reported Legal status: Private Owner/Operator Type: Owner Owner/Op start date: 03/01/2000 Owner/Op end date: Not reported

Handler Activities Summary:

U.S. importer of hazardous waste: No Mixed waste (haz. and radioactive): No Recycler of hazardous waste: No Transporter of hazardous waste: No Treater, storer or disposer of HW: No Underground injection activity: No On-site burner exemption: Nο Furnace exemption: No Used oil fuel burner: No Used oil processor: No User oil refiner: No Used oil fuel marketer to burner: No Used oil Specification marketer: No Used oil transfer facility: No Used oil transporter: No

Historical Generators:

Date form received by agency: 02/25/2004

Facility name: BASF CORPORATION
Classification: Large Quantity Generator

Date form received by agency: 02/26/2002

Facility name: BASF CORPORATION

Site name: BASF CORP

Classification: Large Quantity Generator

Date form received by agency: 10/12/2000

Facility name: BASF CORPORATION

Site name: MORTON INT'L INDUSTRIAL COATINGS GROUP

WHITTAKER CORP COATINGS & CHEM (Continued)

1000421645

Classification: Large Quantity Generator

Date form received by agency: 03/07/2000

Facility name: BASF CORPORATION Site name: BASF CORP

Classification: Large Quantity Generator

Date form received by agency: 03/04/1999

Facility name: BASF CORPORATION

Site name: MORTON INTERNATIONAL INDUSTRIAL COATINGS

Classification: Large Quantity Generator

Date form received by agency: 09/01/1996

Facility name: BASF CORPORATION Site name: BASF CORP

Classification: Large Quantity Generator

Date form received by agency: 03/02/1992

Facility name: BASF CORPORATION
Site name: MORTON INTERNATIONAL
Classification: Large Quantity Generator

Date form received by agency: 04/14/1990

Facility name: BASF CORPORATION

Site name: WHITTAKER CORP COLTON COATINGS DIV.

Classification: Large Quantity Generator

Hazardous Waste Summary:

Waste code: D001

Waste name: IGNITABLE HAZARDOUS WASTES ARE THOSE WASTES WHICH HAVE A FLASHPOINT OF

LESS THAN 140 DEGREES FAHRENHEIT AS DETERMINED BY A PENSKY-MARTENS CLOSED CUP FLASH POINT TESTER. ANOTHER METHOD OF DETERMINING THE FLASH POINT OF A WASTE IS TO REVIEW THE MATERIAL SAFETY DATA SHEET, WHICH CAN BE OBTAINED FROM THE MANUFACTURER OR DISTRIBUTOR OF THE MATERIAL. LACQUER THINNER IS AN EXAMPLE OF A COMMONLY USED SOLVENT

WHICH WOULD BE CONSIDERED AS IGNITABLE HAZARDOUS WASTE.

Waste code: D002

Waste name: A WASTE WHICH HAS A PH OF LESS THAN 2 OR GREATER THAN 12.5 IS

CONSIDERED TO BE A CORROSIVE HAZARDOUS WASTE. SODIUM HYDROXIDE, A CAUSTIC SOLUTION WITH A HIGH PH, IS OFTEN USED BY INDUSTRIES TO CLEAN OR DEGREASE PARTS. HYDROCHLORIC ACID, A SOLUTION WITH A LOW PH, IS USED BY MANY INDUSTRIES TO CLEAN METAL PARTS PRIOR TO PAINTING. WHEN THESE CAUSTIC OR ACID SOLUTIONS BECOME CONTAMINATED AND MUST BE

DISPOSED, THE WASTE WOULD BE A CORROSIVE HAZARDOUS WASTE.

Waste code: D007
Waste name: CHROMIUM

Waste code: D008 Waste name: LEAD

Waste code: D035

Waste name: METHYL ETHYL KETONE

Waste code: F003

Waste name: THE FOLLOWING SPENT NON-HALOGENATED SOLVENTS: XYLENE, ACETONE, ETHYL

WHITTAKER CORP COATINGS & CHEM (Continued)

1000421645

ACETATE, ETHYL BENZENE, ETHYL ETHER, METHYL ISOBUTYL KETONE, N-BUTYL ALCOHOL, CYCLOHEXANONE, AND METHANOL; ALL SPENT SOLVENT MIXTURES/BLENDS CONTAINING, BEFORE USE, ONLY THE ABOVE SPENT NON-HALOGENATED SOLVENTS; AND ALL SPENT SOLVENT MIXTURES/BLENDS CONTAINING, BEFORE USE, ONE OR MORE OF THE ABOVE NON-HALOGENATED SOLVENTS, AND, A TOTAL OF TEN PERCENT OR MORE (BY VOLUME) OF ONE OR MORE OF THOSE SOLVENTS LISTED IN F001, F002, F004, AND F005, AND STILL BOTTOMS FROM THE RECOVERY OF THESE SPENT SOLVENTS AND SPENT SOLVENT MIXTURES.

Waste code: F005

Waste name: THE FOLLOWING SPENT NON-HALOGENATED SOLVENTS: TOLUENE, METHYL ETHYL

KETONE, CARBON DISULFIDE, ISOBUTANOL, PYRIDINE, BENZENE,

2-ETHOXYETHANOL, AND 2-NITROPROPANE; ALL SPENT SOLVENT MIXTURES/BLENDS CONTAINING, BEFORE USE, A TOTAL OF TEN PERCENT OR MORE (BY VOLUME) OF ONE OR MORE OF THE ABOVE NON-HALOGENATED SOLVENTS OR THOSE SOLVENTS LISTED IN F001, F002, OR F004; AND STILL BOTTOMS FROM THE RECOVERY OF

THESE SPENT SOLVENTS AND SPENT SOLVENT MIXTURES.

Corrective Action Summary:

Event date: 04/01/1986 Event: CA074LO

Event date: 04/01/1986

Event: CA Prioritization, Facility or area was assigned a low corrective

action priority.

Event date: 04/01/1986 Event: CA049PA

Event date: 02/01/1988 Event: CA049SI

Event date: 01/01/1990 Event: CA029ST

Facility Has Received Notices of Violations:

Regulation violated: F - 264.140-150.H

Area of violation: TSD - Financial Requirements
Date violation determined: 09/20/1988

Date achieved compliance: 11/18/1988
Violation lead agency: State
Enforcement action: Not reported
Enf. disposition status: Not reported
Enf. disp. status date: Not reported

Enforcement lead agency: Not reported Proposed penalty amount: 0 Final penalty amount: 0 Paid penalty amount: 0

Regulation violated: FR - 270
Area of violation: TSD - General
Date violation determined: 09/07/1988
Date achieved compliance: 11/18/1988
Violation lead agency: State

WHITTAKER CORP COATINGS & CHEM (Continued)

1000421645

Enforcement action: WRITTEN INFORMAL

Enforcement action date: 10/26/1988
Enf. disposition status: Not reported
Enf. disp. status date: Not reported
Enforcement lead agency: State
Proposed penalty amount: 0
Paid penalty amount: 0

Regulation violated: F - 264.140-150.H

Area of violation: TSD - Financial Requirements

Date violation determined: 06/23/1987
Date achieved compliance: 11/18/1988
Violation lead agency: State

Enforcement action:
Enforcement action date:
Enf. disposition status:
Enf. disp. status date:
Enforcement lead agency:
Not reported
Not reported
Not reported
Not reported

Proposed penalty amount: 0 Final penalty amount: 0 Paid penalty amount: 0

Evaluation Action Summary:

Evaluation date: 01/31/2006

Evaluation: COMPLIANCE EVALUATION INSPECTION ON-SITE

Area of violation: Not reported Date achieved compliance: Not reported

Evaluation lead agency: State Contractor/Grantee

Evaluation date: 11/22/2004

Evaluation: COMPLIANCE EVALUATION INSPECTION ON-SITE

Area of violation: Not reported Date achieved compliance: Not reported

Evaluation lead agency: State Contractor/Grantee

Evaluation date: 09/20/1988

Evaluation: FINANCIAL RECORD REVIEW Area of violation: TSD - Financial Requirements

Date achieved compliance: 11/18/1988 Evaluation lead agency: State

Evaluation date: 09/07/1988

Evaluation: COMPLIANCE EVALUATION INSPECTION ON-SITE

Area of violation: TSD - General Date achieved compliance: 11/18/1988 Evaluation lead agency: State

Evaluation date: 06/23/1987

Evaluation: FINANCIAL RECORD REVIEW Area of violation: TSD - Financial Requirements

Date achieved compliance: 11/18/1988 Evaluation lead agency: State

FINDS:

Registry ID: 110000479223

WHITTAKER CORP COATINGS & CHEM (Continued)

1000421645

Environmental Interest/Information System

The NEI (National Emissions Inventory) database contains information on stationary and mobile sources that emit criteria air pollutants and their precursors, as well as hazardous air pollutants (HAPs).

US EPA TRIS (Toxics Release Inventory System) contains information from facilities on the amounts of over 300 listed toxic chemicals that these facilities release directly to air, water, land, or that are transported off-site.

California Hazardous Waste Tracking System - Datamart (HWTS-DATAMART) provides California with information on hazardous waste shipments for generators, transporters, and treatment, storage, and disposal facilities.

RCRAInfo is a national information system that supports the Resource Conservation and Recovery Act (RCRA) program through the tracking of events and activities related to facilities that generate, transport, and treat, store, or dispose of hazardous waste. RCRAInfo allows RCRA program staff to track the notification, permit, compliance, and corrective action activities required under RCRA.

HAZARDOUS WASTE BIENNIAL REPORTER

CRITERIA AND HAZARDOUS AIR POLLUTANT INVENTORY

23 BASF CORPORATION 1231 S LINCOLN ST COLTON, CA 92324 San Bern. Co. Permit S104764202
HAZNET N/A
EMI
ENVIROSTOR

San Bern. Co. Permit:

Region: SAN BERNARDINO

Facility ID: FA0001361

Owner: BASF CORPORATION

Permit Number: PT0000162
Permit Category: EPCRA FACILITY
Facility Status: INACTIVE

Expiration Date: 2005-04-30 00:00:00

Region: SAN BERNARDINO

Facility ID: FA0001361

Owner: BASF CORPORATION

Permit Number: PT0012771

Permit Category: HAZMAT HANDLER 0-10 EMPLOYEES (W/GEN PRMT)

Facility Status: INACTIVE

Expiration Date: 2006-04-30 00:00:00

Region: SAN BERNARDINO

Facility ID: FA0001361

Owner: BASF CORPORATION

Permit Number: PT0000163

Permit Category: GENERATOR - 0-10 EMPLOYEES

Facility Status: INACTIVE

Expiration Date: 2006-04-30 00:00:00

Region: SAN BERNARDINO

BASF CORPORATION (Continued)

S104764202

Facility ID: FA0001361

Owner: BASF CORPORATION

Permit Number: PT0016144

Permit Category: HAZARDOUS WASTE GENERATOR RCRA LQG

Facility Status: INACTIVE

Expiration Date: 2005-04-30 00:00:00

HAZNET:

Year: 2006

Gepaid: CAD044331999
Contact: GEORGE CURRY
Telephone: 5737698681
Mailing Name: Not reported

Mailing Address: 1231 SOUTH LINCOLN ST Mailing City, St, Zip: COLTON, CA 923240825

Gen County: San Bernardino TSD EPA ID: CAT000646117

TSD County: Kings

Waste Category: Contaminated soil from site clean-up

Disposal Method: D80 Tons: 0.8

Facility County: San Bernardino

Year: 2005

Gepaid: CAD044331999
Contact: GEORGE CURRY
Telephone: 5737698681
Mailing Name: Not reported

Mailing Address: 1231 SOUTH LINCOLN ST Mailing City,St,Zip: COLTON, CA 923240825

Gen County: San Bernardino
TSD EPA ID: CAD044429835
TSD County: Los Angeles

Waste Category: Metal dust (Alkaline solution (pH >= 12.5) with metals) and machining

waste

Disposal Method: D99 Tons: 1

Facility County: Not reported

Year: 2004

Gepaid: CAD044331999
Contact: GEORGE CURRY
Telephone: 5737698681
Mailing Name: Not reported

Mailing Address: 1231 SOUTH LINCOLN ST Mailing City, St, Zip: COLTON, CA 923240825

Gen County: San Bernardino
TSD EPA ID: CAD044429835
TSD County: Los Angeles

Waste Category: Metal dust (Alkaline solution (pH >= 12.5) with metals) and machining

waste

Disposal Method: D99

Tons: 1

Facility County: Not reported

EMI:

BASF CORPORATION (Continued)

S104764202

 Year:
 2001

 County Code:
 36

 Air Basin:
 SC

 Facility ID:
 122300

 Air District Name:
 SC

 SIC Code:
 2851

Air District Name: SOUTH COAST AQMD

Community Health Air Pollution Info System: Y

Consolidated Emission Reporting Rule: Not reported

Total Organic Hydrocarbon Gases Tons/Yr: 41
Reactive Organic Gases Tons/Yr: 27
Carbon Monoxide Emissions Tons/Yr: 0
NOX - Oxides of Nitrogen Tons/Yr: 0
SOX - Oxides of Sulphur Tons/Yr: 0
Particulate Matter Tons/Yr: 3
Part. Matter 10 Micrometers & Smllr Tons/Yr: 2

 Year:
 2002

 County Code:
 36

 Air Basin:
 SC

 Facility ID:
 122300

 Air District Name:
 SC

 SIC Code:
 2851

Air District Name: SOUTH COAST AQMD

Community Health Air Pollution Info System: Not reported Consolidated Emission Reporting Rule: Not reported

Total Organic Hydrocarbon Gases Tons/Yr: 4
Reactive Organic Gases Tons/Yr: 3
Carbon Monoxide Emissions Tons/Yr: 0
NOX - Oxides of Nitrogen Tons/Yr: 0
SOX - Oxides of Sulphur Tons/Yr: 0
Particulate Matter Tons/Yr: 1
Part. Matter 10 Micrometers & Smllr Tons/Yr: 1

 Year:
 2003

 County Code:
 36

 Air Basin:
 SC

 Facility ID:
 122300

 Air District Name:
 SC

 SIC Code:
 2851

Air District Name: SOUTH COAST AQMD

Community Health Air Pollution Info System: Not reported Consolidated Emission Reporting Rule: Not reported

Total Organic Hydrocarbon Gases Tons/Yr: 4
Reactive Organic Gases Tons/Yr: 3
Carbon Monoxide Emissions Tons/Yr: 0
NOX - Oxides of Nitrogen Tons/Yr: 0
SOX - Oxides of Sulphur Tons/Yr: 0
Particulate Matter Tons/Yr: 1
Part. Matter 10 Micrometers & Smllr Tons/Yr: 1

 Year:
 2004

 County Code:
 36

 Air Basin:
 SC

 Facility ID:
 122300

 Air District Name:
 SC

 SIC Code:
 2851

BASF CORPORATION (Continued)

S104764202

Air District Name: SOUTH COAST AQMD

Community Health Air Pollution Info System: Y

Consolidated Emission Reporting Rule:

Total Organic Hydrocarbon Gases Tons/Yr:

Reactive Organic Gases Tons/Yr:

Carbon Monoxide Emissions Tons/Yr:

NOX - Oxides of Nitrogen Tons/Yr:

SOX - Oxides of Sulphur Tons/Yr:

Particulate Matter Tons/Yr:

Part. Matter 10 Micrometers & Smllr Tons/Yr:

Not reported

3.73988

3.44

0.0049

0.0182

0.00116

0.81205

ENVIROSTOR:

Site Type: Corrective Action
Site Type Detailed: Corrective Action

Acres: 0 NPL: NO

Regulatory Agencies:
Lead Agency:
Program Manager:
Supervisor:
Division Branch:
Facility ID:
Site Code:

NONE SPECIFIED
NONE SPECIFIED
Not reported
* Unknown
Cleanup Cypress
80001385
Not reported

Assembly: 62 Senate: 62

Special Program: Not reported Status: * Inactive Status Date: 01/01/2008

Restricted Use: NO

Site Mgmt. Req.: NONE SPECIFIED Funding: Not reported Latitude: 34.0503 Longitude: -117.3278

APN: NONE SPECIFIED
Past Use: NONE SPECIFIED
Potential COC: NONE SPECIFIED
Confirmed COC: NONE SPECIFIED
Potential Description: NONE SPECIFIED
Alias Name: CAD044331999

Alias Type: EPA Identification Number

Alias Name: 80001385

Alias Type: Envirostor ID Number

Completed Info:

Completed Area Name: PROJECT WIDE Completed Sub Area Name: Not reported

Completed Document Type: Preliminary Assessment Report

Completed Date: 04/01/1986 Comments: Not reported

Completed Area Name: PROJECT WIDE Completed Sub Area Name: Not reported

Completed Document Type: Preliminary Assessment Report

Completed Date: 02/01/1988 Comments: Not reported

Future Area Name: Not reported

BASF CORPORATION (Continued)

S104764202

1001967568

CAR000070623

Future Sub Area Name: Not reported Future Document Type: Not reported Future Due Date: Not reported Schedule Area Name: Not reported Schedule Sub Area Name: Not reported Not reported Schedule Document Type: Schedule Due Date: Not reported Schedule Revised Date: Not reported

29 PERFORMANCE PIPE 1280 JEFFERSON LN COLTON, CA 92324

FINDS WDS LDS San Bern. Co. Permit HAZNET ENVIROSTOR

RCRA-SQG

RCRA-SQG:

Date form received by agency: 07/27/2000

Facility name: PERFORMANCE PIPE
Facility address: 1280 JEFFERSON LN
COLTON, CA 923243530

CAR000070623

EPA ID: CAR0000706 Contact: TOM REED

Contact address: 1280 JEFFERSON LN

COLTON, CA 923243530

Contact country: US

Contact telephone: (909) 420-5515 Contact email: Not reported

EPA Region: 09

Classification: Small Small Quantity Generator

Description: Handler: generates more than 100 and less than 1000 kg of hazardous

waste during any calendar month and accumulates less than 6000 kg of hazardous waste at any time; or generates 100 kg or less of hazardous waste during any calendar month, and accumulates more than 1000 kg of

hazardous waste at any time

Owner/Operator Summary:

Owner/operator name: CHEVRON PHILLIPS CHEMICAL CO

Owner/operator address: 1280 JEFFERSON LN COLTON, CA 92324

Owner/operator country: Not reported
Owner/operator telephone: (909) 420-5515
Legal status: Private

Owner/Operator Type: Owner
Owner/Op start date: Not reported
Owner/Op end date: Not reported

Handler Activities Summary:

U.S. importer of hazardous waste: No Mixed waste (haz. and radioactive): No Recycler of hazardous waste: No Transporter of hazardous waste: No Treater, storer or disposer of HW: No Underground injection activity: No On-site burner exemption: No Furnace exemption: No

PERFORMANCE PIPE (Continued)

1001967568

Used oil fuel burner:

Used oil processor:

User oil refiner:

Used oil fuel marketer to burner:

Used oil Specification marketer:

Used oil transfer facility:

Used oil transporter:

No

Used oil transporter:

No

Hazardous Waste Summary:

Waste code: D000
Waste name: Not Defined

Waste code: D001

Waste name: IGNITABLE HAZARDOUS WASTES ARE THOSE WASTES WHICH HAVE A FLASHPOINT OF

LESS THAN 140 DEGREES FAHRENHEIT AS DETERMINED BY A PENSKY-MARTENS CLOSED CUP FLASH POINT TESTER. ANOTHER METHOD OF DETERMINING THE FLASH POINT OF A WASTE IS TO REVIEW THE MATERIAL SAFETY DATA SHEET, WHICH CAN BE OBTAINED FROM THE MANUFACTURER OR DISTRIBUTOR OF THE MATERIAL. LACQUER THINNER IS AN EXAMPLE OF A COMMONLY USED SOLVENT

WHICH WOULD BE CONSIDERED AS IGNITABLE HAZARDOUS WASTE.

Waste code: D039

Waste name: TETRACHLOROETHYLENE

Violation Status: No violations found

FINDS:

Registry ID: 110002935398

Environmental Interest/Information System

US EPA TRIS (Toxics Release Inventory System) contains information from facilities on the amounts of over 300 listed toxic chemicals that these facilities release directly to air, water, land, or that are

transported off-site.

RCRAInfo is a national information system that supports the Resource Conservation and Recovery Act (RCRA) program through the tracking of events and activities related to facilities that generate, transport, and treat, store, or dispose of hazardous waste. RCRAInfo allows RCRA program staff to track the notification, permit, compliance, and

corrective action activities required under RCRA.

CA WDS:

Facility ID: Santa Ana River 36I000386

Facility Type: Industrial - Facility that treats and/or disposes of liquid or

semisolid wastes from any servicing, producing, manufacturing or processing operation of whatever nature, including mining, gravel washing, geothermal operations, air conditioning, ship building and repairing, oil production, storage and disposal operations, water

pumping.

Facility Status: Active - Any facility with a continuous or seasonal discharge that is

under Waste Discharge Requirements.

NPDES Number: CAS000001 The 1st 2 characters designate the state. The remaining 7

are assigned by the Regional Board

Subregion: 8

PERFORMANCE PIPE (Continued)

1001967568

Facility Telephone: 9094205523
Facility Contact: JOHN BENNER
Agency Name: CHEVRON CHEMICAL
Agency Address: 1050 BUSSE HWY STE 200
Agency City, St, Zip: BENSENVILLE 60106
Agency Contact: TERRI SHERWOOD

Agency Telephone: 7083503700 Agency Type: Private SIC Code: 0

SIC Code 2: Not reported Primary Waste: Not reported Primary Waste Type: Not reported Secondary Waste Type: Not reported Secondary Waste Type: Not reported

Design Flow: 0
Baseline Flow: 0

Reclamation: Not reported POTW: Not reported

Treat To Water: Minor Threat to Water Quality. A violation of a regional board order

should cause a relatively minor impairment of beneficial uses compared to a major or minor threat. Not: All nurds without a TTWQ will be considered a minor threat to water quality unless coded at a higher Level. A Zero (0) may be used to code those NURDS that are found to

represent no threat to water quality.

Complexity: Category C - Facilities having no waste treatment systems, such as

cooling water dischargers or thosewho must comply through best management practices, facilities with passive waste treatment and disposal systems, such as septic systems with subsurface disposal, or dischargers having waste storage systems with land disposal such as

dairy waste ponds.

LDS:

 Global Id:
 SLT8R2123990

 Latitude:
 34.05089

 Longitude:
 -117.325757

 Case Type:
 Land Disposal Site

 Status:
 Completed - Case Closed

Status Date: 07/22/1994

Lead Agency: SANTA ANA RWQCB (REGION 8)

Caseworker: DBL
Local Agency: Not reported
RB Case Number: SLT8R212
LOC Case Number: Not reported
File Location: Not reported
Potential Media Affect: Not reported
Potential Contaminants of Concern: Not reported
Site History: Closed

Click here to access the California GeoTracker records for this facility:

Global Id: L10001410356 Latitude: 34.0453 Longitude: -117.346

Case Type: Land Disposal Site

PERFORMANCE PIPE (Continued)

1001967568

Status: Completed - Case Closed

Status Date: 07/01/2010

Lead Agency: SANTA ANA RWQCB (REGION 8)

Caseworker: RA

Local Agency: Not reported RB Case Number: 8 362366N01 LOC Case Number: Not reported File Location: Not reported Potential Media Affect: Not reported Potential Contaminants of Concern: Not reported Site History: Not reported

Click here to access the California GeoTracker records for this facility:

San Bern. Co. Permit:

Region: SAN BERNARDINO

Facility ID: FA0005349

Owner: PERFORMANCE PIPE

Permit Number: PT0001334

Permit Category: HAZMAT HANDLER 0-10 EMPLOYEES (W/GEN PRMT)

Facility Status: INACTIVE

Expiration Date: 2003-08-31 00:00:00

Region: SAN BERNARDINO

Facility ID: FA0005349
Owner: PERFORMANCE PIPE

Permit Number: PT0001335

Permit Category: GENERATOR - 0-10 EMPLOYEES

Facility Status: INACTIVE

Expiration Date: 2003-08-31 00:00:00

HAZNET:

Year: 2002

Gepaid: CAR000070623

Contact: JOSE ARMAS MAINTENANCE SUPERV

Telephone: 9094205523

Mailing Name: Not reported

Mailing Address: 1280 JEFFERSON

Mailing City,St,Zip: COLTON, CA 923243530

Gen County: San Bernardino
TSD EPA ID: Not reported
TSD County: San Bernardino

Waste Category: Aqueous solution with total organic residues less than 10 percent

Disposal Method: H01
Tons: 0.14
Facility County: Not reported

Year: 2002

Gepaid: CAR000070623

Contact: JOSE ARMAS MAINTENANCE SUPERV

Telephone: 9094205523

Mailing Name: Not reported

Mailing Address: 1280 JEFFERSON

Mailing City,St,Zip: COLTON, CA 923243530

Gen County: San Bernardino

PERFORMANCE PIPE (Continued)

1001967568

TSD EPA ID: Not reported TSD County: Orange

Waste Category: Hydrocarbon solvents (benzene, hexane, Stoddard, Etc.)

Disposal Method: H01
Tons: 0.07
Facility County: Not reported

Year: 2002

Gepaid: CAR000070623

Contact: JOSE ARMAS MAINTENANCE SUPERV

Telephone: 9094205523

Mailing Name: Not reported

Mailing Address: 1280 JEFFERSON

Mailing City,St,Zip: COLTON, CA 923243530

Gen County: San Bernardino
TSD EPA ID: Not reported
TSD County: Los Angeles

Waste Category: Oil/water separation sludge

Disposal Method: R01
Tons: 1.14
Facility County: Not reported

Year: 2001

Gepaid: CAR000070623

Contact: JOSE ARMAS MAINTENANCE SUPERV

Telephone: 9094205523

Mailing Name: Not reported

Mailing Address: 1280 JEFFERSON

Mailing City,St,Zip: COLTON, CA 923243530

Gen County: San Bernardino
TSD EPA ID: Not reported
TSD County: Los Angeles

Waste Category: Aqueous solution with total organic residues less than 10 percent

Disposal Method: H01 Tons: 0.11

Facility County: Not reported

Year: 2001

Gepaid: CAR000070623

Contact: JOSE ARMAS MAINTENANCE SUPERV

Telephone: 9094205523

Mailing Name: Not reported

Mailing Address: 1280 JEFFERSON

Mailing City,St,Zip: COLTON, CA 923243530

Gen County: San Bernardino TSD EPA ID: Not reported TSD County: San Bernardino

Waste Category: Aqueous solution with total organic residues less than 10 percent

Disposal Method: H01
Tons: 0.78
Facility County: Not reported

Click this hyperlink while viewing on your computer to access 5 additional CA_HAZNET: record(s) in the EDR Site Report.

ENVIROSTOR:

Site Type: Evaluation

PERFORMANCE PIPE (Continued)

1001967568

Site Type Detailed: Evaluation
Acres: 20.09
NPL: NO
Regulatory Agencies: SMBRP

NONE SPECIFIED Lead Agency: Program Manager: Majed Al Shami Supervisor: **Greg Holmes** Division Branch: Cleanup Cypress Facility ID: 60001456 401573 Site Code: Assembly: 62 Senate: 32

Special Program: EPA - PASI

Status: Inactive - Needs Evaluation

Status Date: 09/14/2011

Restricted Use: NO

Site Mgmt. Req.: NONE SPECIFIED

Funding: EPA Grant Latitude: 34.04877 Longitude: -117.3269

APN: NONE SPECIFIED

Past Use: MANUFACTURING - METAL, METAL FINISHING, METAL PLATING - OTHER

Potential COC: 30001, 30013, 30022, 30027, 30108 Confirmed COC: 30001,30013,30022,30108,30027

Potential Description: SOIL

Alias Name: 401573

Alias Type: Project Code (Site Code)

Alias Name: 60001456

Alias Type: Envirostor ID Number

Completed Info:

Completed Area Name: PROJECT WIDE
Completed Sub Area Name: Not reported
Completed Document Type: PA/SI Reassessment

Completed Date: 08/01/2011
Comments: Not reported

Future Area Name: Not reported Not reported Future Sub Area Name: Future Document Type: Not reported Not reported Future Due Date: Schedule Area Name: Not reported Not reported Schedule Sub Area Name: Schedule Document Type: Not reported Schedule Due Date: Not reported Schedule Revised Date: Not reported

45 COOLEY RANCH DISPOSAL SITE SW OF MT. VERNON AVE., SB COUNTY. SAN BERNARDINO, CA SWF/LF S102362023 N/A

SWF/LF (SWIS):

Region: STATE Facility ID: 36-CR-0014

Lat/Long: 34.0433999 / -117.32536

Owner Name: County of San BernardinoWaste System Div

Owner Telephone: 9093868735 Owner Address: Not reported

COOLEY RANCH DISPOSAL SITE (Continued)

S102362023

Owner Address2: 222 E. Hospitality Lane Owner City,St,Zip: San Bernardino, CA 92415

Operator: Not reported Operator Phone: Not reported Operator Address: Not reported Operator Address2: Not reported Operator City,St,Zip: Not reported Operator's Status: Closed Permit Date: Not reported Permit Status: Not reported Not reported Permitted Acreage:

Activity: Solid Waste Disposal Site

Regulation Status: Pre-regulations

Landuse Name: Rural, Residential, Commercial

GIS Source: GPS
Category: Disposal
Unit Number: 01
Inspection Frequency: Annual

Accepted Waste: Construction/demolition,Inert,Mixed municipal

Closure Date: Not reported Closure Type: Not reported Disposal Acreage: Not reported SWIS Num: 36-CR-0014 Waste Discharge Requirement Num: Not reported Program Type: Not reported Permitted Throughput with Units: Not reported Actual Throughput with Units: Not reported Permitted Capacity with Units: Not reported Remaining Capacity: Not reported Remaining Capacity with Units: Not reported

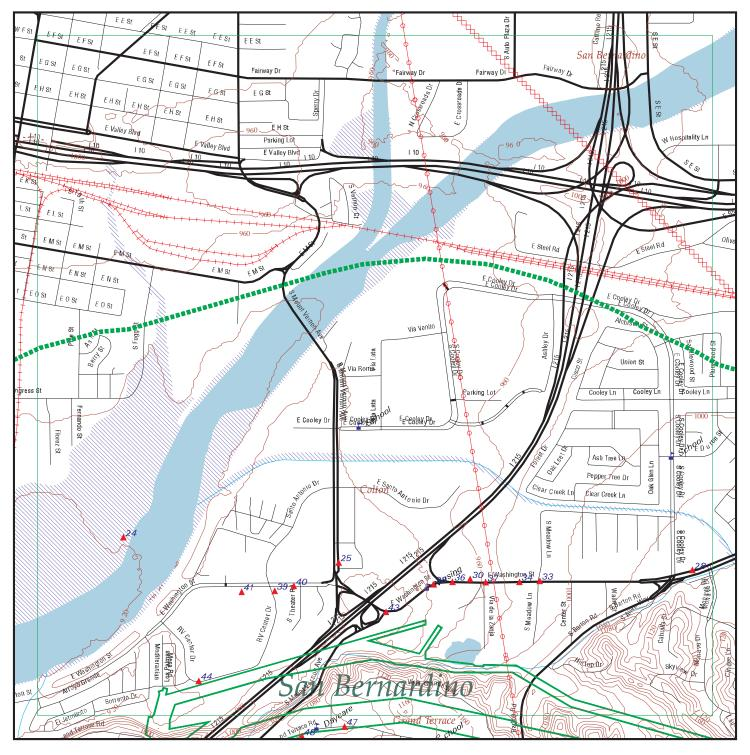
FOCUS MAP 3 ORPHAN SUMMARY

City	EDR ID	Site Name	Site Address	Zip	Database(s)
BLOOMINGTON	S106923053	BAKER, GENE	138 N BRYANT	92316	SWEEPS UST
BLOOMINGTON	93333194	WEST COLTON YARD 19100 FLOVER AVE TRACK 207	WEST COLTON YARD 19100 FLOVER AVE TRACK 207	92316	ERNS
BLOOMINGTON	94359313	WEST COLTON YARD, 19100 SLOVER	WEST COLTON YARD, 19100 SLOVER	92316	ERNS
BLOOMINGTON	94359298	WEST COLTON RD	WEST COLTON RD	92316	ERNS
BLOOMINGTON	93332902	WEST COLTON YARD ON TRACK NO. 210	WEST COLTON YARD ON TRACK NO. 210	92316	ERNS
BLOOMINGTON	93468242	WEST COLTON YARD	WEST COLTON YARD	92316	ERNS
BLOOMINGTON	92297991	WEST COLTON YARD	WEST COLTON YARD	92316	ERNS
BLOOMINGTON	2009052561	330 WEST RESOURCE DR	330 RESOURCE DR	92316	HMIRS
BLOOMINGTON	A100345809	HOLLIDAY TRUCKING INC	265 E SANTA ANA AVE	92316	AST
BLOOMINGTON	93333171	WEST COLTON YARD 19100 SLOVER AVE	19100 SLOVER AVE	92316	ERNS
BLOOMINGTON	S108937524	PERFORMANCE SMOG & REPAIR	17763 VALLEY BLVD	92316	San Bern. Co. Permit
BLOOMINGTON	S106911222	NEVAREZ AUTO REPAIR	17763 VALLEY BLVD	92316	San Bern. Co. Permit
BLOOMINGTON	S105790319	S.R. MOTORS	17781 VALLEY BLVD	92316	San Bern. Co. Permit
BLOOMINGTON	S109254312	IMPORT & DOMESTIC CONVERT	17781 VALLEY BLVD	92316	San Bern. Co. Permit
BLOOMINGTON	S108419379	MARCO AUTO REPAIR	17770 VALLEY BLVD	92316	San Bern. Co. Permit
COLTON	S106927971	JON-LIN INC.	1641 N 008TH ST	92324	SWEEPS UST
COLTON	S106923784	CAL WAL GYSPSIM SUPPLY	125 N 009TH ST	92324	SWEEPS UST
COLTON	S106932463	SPENCER & JONES (COLTON YARD)	398 N 010TH ST	92324	SWEEPS UST
COLTON	1000401931	DIETERICH INTL SALES	HWY 10 AT 15 INTERST	92313	RCRA-SQG, FINDS
COLTON	S109598641	TEST AMERICA	1014TH E COOLEY DR STE A & F	92324	San Bern. Co. Permit
COLTON	S105697379	F P AUTO REPAIR	498TH LA CADENA DR UNIT A & B	92324	San Bern. Co. Permit
COLTON	S106112115	ATC- BLUE MOUNTAIN #2	5TH MILES E & O BLUE MOUNTAIN	92324	San Bern. Co. Permit
COLTON	S106112116	ATC- BLUE MOUNTAIN #1	75TH MILES S & O HONEYHILL	92324	San Bern. Co. Permit
COLTON	S106911212	AUTO REPAIR-REBUILD ENGINES & TRANS	498 LA CADENA DR	92324	San Bern. Co. Permit
COLTON	S106925222	DAWCO CONSTRUCTION	12345 LA CADERA	92324	SWEEPS UST
COLTON	91228839	WEST COLTON - TRAIN YARD	WEST COLTON - TRAIN YARD	92324	ERNS
COLTON	91220118	WEST COLTON YARD	WEST COLTON YARD	92324	ERNS
COLTON	92278134	WEST COLTON YARD	WEST COLTON YARD	92324	ERNS
COLTON	92273709	WEST COLTON YARD	WEST COLTON YARD	92324	ERNS
COLTON	1008194373	CITY OF RIVERSIDE	SW CORNER TROPICA RANCHO RD	92324	RCRA-CESQG
COLTON	S105023357	SO CAL GAS/COLTON 1 (FOGG	N.E. CORNER OF 6TH / FOG	92324	HIST CORTESE
COLTON	S106568283	SO CAL GAS/COLTON 1 (FOGG ST) MGP	N EAST CORNER OF 6TH & FOGG STS	92324	VCP, ENVIROSTOR
COLTON	S105697378	H & S AUTO ELECTRIC REPAIR	464 FOGG ST	92324	San Bern. Co. Permit
COLTON	S106176399	S & K EQUIP. RENTAL INC	450 FOGG ST	92324	SWEEPS UST, San Bern. Co. Permit
COLTON	1012175576	SA RECYCLING LLC, DBA COLTON IRON & META	790 E. MST	92324	RCRA-LQG
COLTON	S106922584	ALTA-DENA DRIVE IN #564	1140 N NT VERNON AVE	92324	SWEEPS UST
COLTON	S110326673	COLTON RESTORATION	1130 RANCHO AVE	92324	San Bern. Co. Permit
COLTON	1004675514	C R PIER MFG	275 RANCHO AVE		RCRA-SQG, FINDS, HAZNET
COLTON	A100345576	CAL NEV PIPELINE	2051 W SLOVER AVE	92324	AST
COLTON	S110493745	COLTON IRON & METAL	790 E ST	92324	ENVIROSTOR
COLTON	S109849237	MCMAHON'S RV	345 H ST	92324	San Bern. Co. Permit
COLTON	S106387342	FORMER E-Z SERVE FACILIT Y #100779	847 VALLEY BLVD	92324	LUST

FOCUS MAP 3 ORPHAN SUMMARY


City	EDR ID	Site Name	Site Address	Zip	Database(s)
COLTON	S106931949	SCE COLTON SUBSTATION	MT VERNON ST	92324	SWEEPS UST
COLTON	S101301137	ARCO #6144	22895 WASHINGTON ST	92324	HIST CORTESE, LUST, SWEEPS US
COLTON	S109285034	ARCO #6144	22895 W WASHINGTON ST	92324	LUST
GRAND TERRACE	A100345666	COR JOHN W. NORTH WATER FACILITY	GRAND TERRACE & NEWPORT	92324	AST
RIALTO	S108543031	MARQUARDT CORP (FERRANTI INTL)	N ALDER		SLIC
RIALTO	S109438400	CACTUS AVE WEST OF TRACT 18549	CACTUS AVENUE FROM BASELINE RD		NPDES
RIALTO	2005623052	WEST COLTON RAILYARD	WEST COLTON RAILYARD		ERNS
RIALTO	S108985935	GOODRICH CORP./KWIKSET CORP. (WCLC)	N/A N LOCUST AVE		SLIC
RIALTO	S106487016	UNOCAL TANK FARM - CONOCO WEST YARD COLTC	2301 RIVERSIDE AVE S		SLIC
		TERMINAL			
RIALTO	S106717826	CALNEV	SLOVER AVE		SLIC
RIALTO	S108985937	EXPLOSIVES TECHNOLOGIES INTERNATIONAL	2900 N TAMARIND		SLIC
		(GOLDEN STAT			
SAN BERNARDINO	U004154073	ARCO	542 N MOUNT VERNON AVE	92313	UST
SAN BERNARDINO	S110168926	ARCO	542 N MOUNT VERNON	92313	San Bern. Co. Permit
SAN BERNARDINO	S111083147	WEST COAST PETROLEUM INC	3610 S RIVERSIDE DR	92316	HAZNET
SAN BERNARDINO COUNT	2011973161	1535 WEST 4TH ST	1535 WEST 4TH ST		ERNS
SAN BERNARDINO COUNT	S103442535	FORT IRWIN LUCKY FUSE DISPOSAL	FORT IRWIN		WMUDS/SWAT, HIST CORTESE, CHI
SAN BERNARDINO COUN	M300003171	HI-GRADE MATERIALS CO.	LUCERNE VALLEY PIT & PLANT		MINES
SAN BERNARDINO COUNT	M300000964	MITSUBISHI CEMENT CO	LUCERNE VALLEY (CUSHENBURY PLANT)		MINES
SAN BERNARDINO COUNT	M300006414	HANSON AGGREGATES WEST, INC.	NEWBERRY QUARRY		MINES
SAN BERNARDINO COUNT	M300006191	CALTALC INC	K-1 PIT		MINES
WEST COLTEN	92296276	WEST COLTEN RR YARD TRACK 241	WEST COLTEN RR YARD TRACK 241	92324	ERNS
WEST COLTON	94415803	WEST COLTON YARD, 19100 SLOOVER AVE.	WEST COLTON YARD, 19100 SLOOVER AVE.	92316	ERNS
WEST COLTON	92467897	WEST COLTON YARD	WEST COLTON YARD	92324	ERNS
WEST COLTON	92296193	WEST COLTON YARD	WEST COLTON YARD	92324	ERNS
WEST COLTON	92278350	WEST COLTON YARD	WEST COLTON YARD	92324	ERNS

Focus Map 4





EDR DataMap® - Environmental Atlas



FOCUS MAP 4 SUMMARY

	Database	Total Plotted
FEDERAL RECORDS		
	NPL Proposed NPL Delisted NPL NPL LIENS CERCLIS CERCLIS CERC-NFRAP LIENS 2 CORRACTS RCRA-TSDF RCRA-LQG RCRA-SQG RCRA-SQG RCRA-WONGEN US ENG CONTROLS US INST CONTROL ERNS HMIRS DOT OPS US CDL US BROWNFIELDS DOD FUDS LUCIS CONSENT ROD UMTRA DEBRIS REGION 9 ODI MINES TRIS TSCA FTTS HIST FTTS SSTS ICIS PADS MLTS RADINFO FINDS RAATS SCRD DRYCLEANERS US HIST CDL PCB TRANSFORMER FEDERAL FACILITY COAL ASH EPA	000000000000000000000000000000000000000
STATE AND LOCAL RECORI	<u>08</u>	

HIST Cal-Sites

0

FOCUS MAP 4 SUMMARY

	Database	Total Plotted
	CA BOND EXP. PLAN SCH Toxic Pits SWF/LF WDS WMUDS/SWAT NPDES Cortese HIST CORTESE SWRCY LUST CA FID UST SLIC UST HIST UST LIENS SWEEPS UST CHMIRS LDS AST MCS Notify 65 DEED VCP DRYCLEANERS WIP CDL ENF RESPONSE HAZNET EMI ENVIROSTOR HAULERS HWP FINANCIAL ASSURANCE MWMP	Plotted 0 0 0 0 0 0 1 0 2 1 6 0 0 1 0 0 1 0 0 1 0 0 1 0 0 0 1 0 0 0 0 1 1 0
TDID 11 DECCDDO	PROC HWT	0 0
TRIBAL RECORDS	INDIAN RESERV	0
	INDIAN NESERV INDIAN ODI INDIAN LUST INDIAN UST INDIAN VCP	0 0 0 0
EDR PROPRIETARY RE	CORDS	
	Manufactured Gas Plants	0

NOTES:

Sites may be listed in more than one database

24 **COOLEY RANCH LANDFILL 0163-381-06-0000** 600 BLOCK OF CONGRESS ST COLTON, CA 92324

US BROWNFIELDS 1010082353 N/A

US BROWNFIELDS:

Recipient name: San Bernardino County Regional Parks Division

Grant type: Assessment

Cooley Ranch Landfill 0276-501-04-0000 Property name:

Property #: 0276-501-04-0000

Parcel size: 3.46 Latitude: 34.0502 -117.3194 Longitude: HCM label: Census-Other Map scale: Not reported Point of reference: Other Point

World Geodetic System of 1984 Datum:

ACRES property ID: 40225 Start date: Not reported Completed date: Not reported Acres cleaned up: Not reported Cleanup funding: Not reported Cleanup funding source: Not reported Assessment funding: 5381.22

Assessment funding source: US EPA - Brownfields Assessment Cooperative Agreement

Redevelopment funding: Not reported Not reported Redev. funding source: Redev. funding entity name: Not reported Redevelopment start date: Not reported Assessment funding entity: **EPA**

Cleanup funding entity: Not reported

Grant type: N/A

Accomplishment type: Phase I Environmental Assessment

Ownership entity: Government

Current owner: County of San Bernardino Solid Waste

Did owner change: Ν Cleanup required: Unknown Video available: No Photo available: No Institutional controls required: Not reported

IC Category proprietary controls: Not reported IC cat. info. devices: Not reported IC cat. gov. controls: Not reported IC cat. enforcement permit tools: Not reported IC in place date: Not reported IC in place: Unknown State/tribal program date: Not reported State/tribal program ID: Not reported State/tribal NFA date: Not reported Air contaminated: Not reported Not reported Air cleaned: Asbestos found: Not reported Asbestos cleaned: Not reported Controled substance found: Not reported Controled substance cleaned: Not reported Not reported Drinking water affected: Drinking water cleaned: Not reported Groundwater affected: Not reported Groundwater cleaned: Not reported Lead contaminant found: Not reported

COOLEY RANCH LANDFILL 0163-381-06-0000 (Continued)

1010082353

Lead cleaned up: Not reported No media affected: Not reported Unknown media affected: Not reported Other cleaned up: Not reported Other metals found: Not reported Other metals cleaned: Not reported Other contaminants found: Not reported Other contams found description: Not reported PAHs found: Not reported PAHs cleaned up: Not reported PCBs found: Not reported PCBs cleaned up: Not reported Petro products found: Not reported Petro products cleaned: Not reported Sediments found: Not reported Sediments cleaned: Not reported Soil affected: Not reported Soil cleaned up: Not reported Surface water cleaned: Not reported Unknown found: Not reported VOCs found: Not reported VOCs cleaned: Not reported Cleanup other description: Not reported Num. of cleanup and re-dev. jobs: Not reported Past use greenspace acreage: Not reported Past use residential acreage: Not reported Past use commercial acreage: Not reported Past use industrial acreage: Not reported Future use greenspace acreage: Not reported Future use residential acreage: Not reported Future use commercial acreage: Not reported Future use industrial acreage: Not reported Greenspace acreage and type: Not reported Superfund Fed. landowner flag: Not reported

Recipient name: San Bernardino County Regional Parks Division

Grant type: Assessment

Property name: Cooley Ranch Landfill 0275-191-41-0000

Property #: 0275-191-41-0000

Parcel size: 3.17
Latitude: 34.0502
Longitude: -117.3194
HCM label: Census-Other
Map scale: Not reported
Point of reference: Other Point

Datum: World Geodetic System of 1984

ACRES property ID: 40224
Start date: Not reported
Completed date: Not reported
Acres cleaned up: Not reported
Cleanup funding: Not reported
Cleanup funding source: Not reported
Assessment funding: 5381.22

Assessment funding source: US EPA - Brownfields Assessment Cooperative Agreement

Redevelopment funding: Not reported Redev. funding source: Not reported Redev. funding entity name: Not reported

COOLEY RANCH LANDFILL 0163-381-06-0000 (Continued)

1010082353

Redevelopment start date:
Assessment funding entity:
Cleanup funding entity:
Grant type:

Not reported
Not reported
N/A

Accomplishment type: Phase I Environmental Assessment

Ownership entity: Government

Current owner: County of San Bernardino

Did owner change: N
Cleanup required: Unknown
Video available: No
Photo available: No

Institutional controls required: Not reported Not reported IC Category proprietary controls: IC cat. info. devices: Not reported Not reported IC cat. gov. controls: IC cat. enforcement permit tools: Not reported IC in place date: Not reported IC in place: Unknown State/tribal program date: Not reported State/tribal program ID: Not reported State/tribal NFA date: Not reported Air contaminated: Not reported Air cleaned: Not reported Not reported Asbestos found: Not reported Asbestos cleaned: Controled substance found: Not reported Controled substance cleaned: Not reported Drinking water affected: Not reported Drinking water cleaned: Not reported Groundwater affected: Not reported Groundwater cleaned: Not reported Lead contaminant found: Not reported Lead cleaned up: Not reported Not reported No media affected: Not reported Unknown media affected: Other cleaned up: Not reported Other metals found: Not reported Not reported Other metals cleaned: Not reported Other contaminants found: Other contams found description: Not reported PAHs found: Not reported PAHs cleaned up: Not reported PCBs found: Not reported PCBs cleaned up: Not reported Petro products found: Not reported Petro products cleaned: Not reported Sediments found: Not reported Sediments cleaned: Not reported Soil affected: Not reported Soil cleaned up: Not reported Surface water cleaned: Not reported Unknown found: Not reported VOCs found: Not reported VOCs cleaned: Not reported Cleanup other description: Not reported Num. of cleanup and re-dev. jobs: Not reported Past use greenspace acreage: Not reported

COOLEY RANCH LANDFILL 0163-381-06-0000 (Continued)

1010082353

Past use residential acreage: Not reported Past use commercial acreage: Not reported Past use industrial acreage: Not reported Future use greenspace acreage: Not reported Future use residential acreage: Not reported Future use commercial acreage: Not reported Future use industrial acreage: Not reported Greenspace acreage and type: Not reported Superfund Fed. landowner flag: Not reported

Recipient name: San Bernardino County Regional Parks Division

Grant type: Assessment

Property name: Cooley Ranch Landfill 0275-191-39-0000

Property #: 0275-191-39-0000

Parcel size: 2.96
Latitude: 34.0502
Longitude: -117.3194
HCM label: Census-Other
Map scale: Not reported
Point of reference: Other Point

Datum: World Geodetic System of 1984

ACRES property ID: 40222
Start date: Not reported
Completed date: Not reported
Acres cleaned up: Not reported
Cleanup funding: Not reported
Cleanup funding source: Not reported
Assessment funding: 5381.22

Assessment funding source: US EPA - Brownfields Assessment Cooperative Agreement

Redevelopment funding:
Redev. funding source:
Redev. funding entity name:
Redevelopment start date:
Assessment funding entity:
Cleanup funding entity:

Not reported
Not reported
EPA
Not reported
Not reported
Not reported

Grant type: N/A

Accomplishment type: Phase I Environmental Assessment

Ownership entity: Government

Current owner: County of San Bernardino

Did owner change: N
Cleanup required: Unknown
Video available: No
Photo available: No

Institutional controls required: Not reported IC Category proprietary controls: Not reported IC cat. info. devices: Not reported IC cat. gov. controls: Not reported IC cat. enforcement permit tools: Not reported IC in place date: Not reported IC in place: Unknown State/tribal program date: Not reported State/tribal program ID: Not reported State/tribal NFA date: Not reported Air contaminated: Not reported Air cleaned: Not reported Asbestos found: Not reported Asbestos cleaned: Not reported

COOLEY RANCH LANDFILL 0163-381-06-0000 (Continued)

1010082353

Controled substance found: Not reported Controled substance cleaned: Not reported Drinking water affected: Not reported Drinking water cleaned: Not reported Groundwater affected: Not reported Not reported Groundwater cleaned: Lead contaminant found: Not reported Lead cleaned up: Not reported No media affected: Not reported Unknown media affected: Not reported Not reported Other cleaned up: Other metals found: Not reported Not reported Other metals cleaned: Other contaminants found: Not reported Other contams found description: Not reported Not reported PAHs found: PAHs cleaned up: Not reported PCBs found: Not reported PCBs cleaned up: Not reported Not reported Petro products found: Not reported Petro products cleaned: Sediments found: Not reported Sediments cleaned: Not reported Soil affected: Not reported Soil cleaned up: Not reported Surface water cleaned: Not reported Not reported Unknown found: VOCs found: Not reported VOCs cleaned: Not reported Cleanup other description: Not reported Num. of cleanup and re-dev. jobs: Not reported Past use greenspace acreage: Not reported Past use residential acreage: Not reported Not reported Past use commercial acreage: Past use industrial acreage: Not reported Future use greenspace acreage: Not reported Future use residential acreage: Not reported Future use commercial acreage: Not reported Future use industrial acreage: Not reported Greenspace acreage and type: Not reported Not reported Superfund Fed. landowner flag:

Recipient name: San Bernardino County Regional Parks Division

Grant type: Assessment

Property name: Cooley Ranch Landfill 0275-191-34-0000

Property #: 0275-191-34-0000

Parcel size: .53
Latitude: 34.0502
Longitude: -117.3194
HCM label: Census-Other
Map scale: Not reported
Point of reference: Other Point

Datum: World Geodetic System of 1984

ACRES property ID: 40221
Start date: Not reported
Completed date: Not reported
Acres cleaned up: Not reported

COOLEY RANCH LANDFILL 0163-381-06-0000 (Continued)

1010082353

Cleanup funding: Not reported
Cleanup funding source: Not reported
Assessment funding: 5381.22

Assessment funding source: US EPA - Brownfields Assessment Cooperative Agreement

Redevelopment funding:
Redev. funding source:
Redev. funding entity name:
Redevelopment start date:
Assessment funding entity:
Cleanup funding entity:

Not reported
Not reported
EPA
Not reported
Not reported

Grant type: N/A

Accomplishment type: Phase I Environmental Assessment

Ownership entity: Government Current owner: City of Riverside

Did owner change:

Cleanup required:

Video available:

Photo available:

No

Institutional controls required:

No

No report

Not reported IC Category proprietary controls: Not reported Not reported IC cat. info. devices: IC cat. gov. controls: Not reported IC cat. enforcement permit tools: Not reported IC in place date: Not reported IC in place: Unknown State/tribal program date: Not reported State/tribal program ID: Not reported State/tribal NFA date: Not reported Air contaminated: Not reported Air cleaned: Not reported Asbestos found: Not reported Asbestos cleaned: Not reported Controled substance found: Not reported Not reported Controled substance cleaned: Not reported Drinking water affected: Drinking water cleaned: Not reported Groundwater affected: Not reported Not reported Groundwater cleaned: Not reported Lead contaminant found: Lead cleaned up: Not reported No media affected: Not reported Unknown media affected: Not reported Other cleaned up: Not reported Other metals found: Not reported Other metals cleaned: Not reported Not reported Other contaminants found: Other contams found description: Not reported PAHs found: Not reported PAHs cleaned up: Not reported PCBs found: Not reported PCBs cleaned up: Not reported Petro products found: Not reported Petro products cleaned: Not reported Sediments found: Not reported Sediments cleaned: Not reported Soil affected: Not reported

Not reported

Soil cleaned up:

COOLEY RANCH LANDFILL 0163-381-06-0000 (Continued)

1010082353

Surface water cleaned: Not reported Unknown found: Not reported VOCs found: Not reported VOCs cleaned: Not reported Cleanup other description: Not reported Num. of cleanup and re-dev. jobs: Not reported Past use greenspace acreage: Not reported Past use residential acreage: Not reported Past use commercial acreage: Not reported Past use industrial acreage: Not reported Future use greenspace acreage: Not reported Future use residential acreage: Not reported Future use commercial acreage: Not reported Future use industrial acreage: Not reported Greenspace acreage and type: Not reported Superfund Fed. landowner flag: Not reported

Recipient name: San Bernardino County Regional Parks Division

Grant type: Assessment

Cooley Ranch Landfill 0275-181-38-0000 Property name:

Property #: 0275-181-38-0000

Parcel size: 6.86 Latitude: 34.0502 Longitude: -117.3194 HCM label: Census-Other Map scale: Not reported Point of reference: Other Point

Datum: World Geodetic System of 1984

ACRES property ID: 40212 Start date: Not reported Completed date: Not reported Acres cleaned up: Not reported Cleanup funding: Not reported Cleanup funding source: Not reported Assessment funding: 5381.22

Assessment funding source: US EPA - Brownfields Assessment Cooperative Agreement

Redevelopment funding: Not reported Redev. funding source: Not reported Redev. funding entity name: Not reported Redevelopment start date: Not reported Assessment funding entity: **EPA** Cleanup funding entity: Not reported Grant type: N/A

Accomplishment type: Phase I Environmental Assessment

Ownership entity: Government

Current owner: County of San Bernardino

Did owner change: Cleanup required: Unknown Video available: No Photo available: No

Institutional controls required: Not reported IC Category proprietary controls: Not reported Not reported IC cat. info. devices: Not reported IC cat. gov. controls: IC cat. enforcement permit tools: Not reported IC in place date: Not reported IC in place: Unknown

COOLEY RANCH LANDFILL 0163-381-06-0000 (Continued)

1010082353

State/tribal program date: Not reported State/tribal program ID: Not reported State/tribal NFA date: Not reported Air contaminated: Not reported Air cleaned: Not reported Asbestos found: Not reported Asbestos cleaned: Not reported Controled substance found: Not reported Controled substance cleaned: Not reported Drinking water affected: Not reported Drinking water cleaned: Not reported Groundwater affected: Not reported Groundwater cleaned: Not reported Lead contaminant found: Not reported Not reported Lead cleaned up: No media affected: Not reported Unknown media affected: Not reported Other cleaned up: Not reported Other metals found: Not reported Other metals cleaned: Not reported Other contaminants found: Not reported Other contams found description: Not reported PAHs found: Not reported PAHs cleaned up: Not reported PCBs found: Not reported PCBs cleaned up: Not reported Petro products found: Not reported Petro products cleaned: Not reported Sediments found: Not reported Sediments cleaned: Not reported Soil affected: Not reported Soil cleaned up: Not reported Surface water cleaned: Not reported Not reported Unknown found: VOCs found: Not reported VOCs cleaned: Not reported Cleanup other description: Not reported Num. of cleanup and re-dev. jobs: Not reported Past use greenspace acreage: Not reported Past use residential acreage: Not reported Past use commercial acreage: Not reported Past use industrial acreage: Not reported Future use greenspace acreage: Not reported Future use residential acreage: Not reported Future use commercial acreage: Not reported Not reported Future use industrial acreage: Greenspace acreage and type: Not reported Superfund Fed. landowner flag: Not reported

Recipient name: San Bernardino County Regional Parks Division

Grant type: Assessment

Property name: Cooley Ranch Landfill 0275-181-29-0000

Property #: 0275-181-29-0000

Parcel size: .49
Latitude: 34.0502
Longitude: -117.3194
HCM label: Census-Other

COOLEY RANCH LANDFILL 0163-381-06-0000 (Continued)

1010082353

Map scale: Not reported Point of reference: Other Point

Datum: World Geodetic System of 1984

ACRES property ID: 40211
Start date: Not reported
Completed date: Not reported
Acres cleaned up: Not reported
Cleanup funding: Not reported
Cleanup funding source: Not reported
Assessment funding: 5381.22

Assessment funding source: US EPA - Brownfields Assessment Cooperative Agreement

Redevelopment funding:
Redev. funding source:
Redev. funding entity name:
Redevelopment start date:
Assessment funding entity:
Cleanup funding entity:
Grant type:

Not reported
Not reported
EPA
Not reported

Accomplishment type: Phase I Environmental Assessment

Ownership entity: Government

Current owner: San Bernardino County Flood Control

Not reported

Did owner change: N

Cleanup required: Unknown
Video available: No
Photo available: No
Institutional controls required: Not reported

Not reported IC Category proprietary controls: IC cat. info. devices: Not reported IC cat. gov. controls: Not reported IC cat. enforcement permit tools: Not reported IC in place date: Not reported IC in place: Unknown State/tribal program date: Not reported State/tribal program ID: Not reported State/tribal NFA date: Not reported Air contaminated: Not reported Air cleaned: Not reported Not reported Asbestos found: Not reported Asbestos cleaned: Controled substance found: Not reported Not reported Controled substance cleaned: Drinking water affected: Not reported Drinking water cleaned: Not reported Not reported Groundwater affected: Groundwater cleaned: Not reported Not reported Lead contaminant found: Lead cleaned up: Not reported No media affected: Not reported Unknown media affected: Not reported Other cleaned up: Not reported Other metals found: Not reported Other metals cleaned: Not reported Other contaminants found: Not reported Other contams found description: Not reported PAHs found: Not reported PAHs cleaned up: Not reported

PCBs found:

COOLEY RANCH LANDFILL 0163-381-06-0000 (Continued)

1010082353

PCBs cleaned up: Not reported Petro products found: Not reported Petro products cleaned: Not reported Sediments found: Not reported Sediments cleaned: Not reported Soil affected: Not reported Soil cleaned up: Not reported Surface water cleaned: Not reported Unknown found: Not reported VOCs found: Not reported VOCs cleaned: Not reported Cleanup other description: Not reported Num. of cleanup and re-dev. jobs: Not reported Past use greenspace acreage: Not reported Past use residential acreage: Not reported Past use commercial acreage: Not reported Past use industrial acreage: Not reported Future use greenspace acreage: Not reported Future use residential acreage: Not reported Not reported Future use commercial acreage: Not reported Future use industrial acreage: Greenspace acreage and type: Not reported Superfund Fed. landowner flag: Not reported

Recipient name: San Bernardino County Regional Parks Division

Grant type: Assessment

Property name: Cooley Ranch Landfill 0163-362-09-0000

Property #: 0163-362-09-0000

Parcel size: 1.38
Latitude: 34.0502
Longitude: -117.3194
HCM label: Census-Other
Map scale: Not reported
Point of reference: Other Point

Datum: World Geodetic System of 1984

ACRES property ID: 40210
Start date: Not reported
Completed date: Not reported
Acres cleaned up: Not reported
Cleanup funding: Not reported
Cleanup funding source: Not reported
Assessment funding: 5381.22

Assessment funding source: US EPA - Brownfields Assessment Cooperative Agreement

Redevelopment funding:
Redev. funding source:
Redev. funding entity name:
Redevelopment start date:
Assessment funding entity:

Not reported
Not reported
EPA

Cleanup funding entity: Not reported

Grant type: N/A

Accomplishment type: Phase I Environmental Assessment

Ownership entity: Government Current owner: City of Riverside

Did owner change: N
Cleanup required: Unknown
Video available: No
Photo available: No

COOLEY RANCH LANDFILL 0163-381-06-0000 (Continued)

1010082353

Institutional controls required: Not reported IC Category proprietary controls: Not reported IC cat. info. devices: Not reported Not reported IC cat. gov. controls: IC cat. enforcement permit tools: Not reported IC in place date: Not reported IC in place: Unknown State/tribal program date: Not reported State/tribal program ID: Not reported State/tribal NFA date: Not reported Air contaminated: Not reported Air cleaned: Not reported Asbestos found: Not reported Asbestos cleaned: Not reported Controled substance found: Not reported Not reported Controled substance cleaned: Drinking water affected: Not reported Drinking water cleaned: Not reported Groundwater affected: Not reported Not reported Groundwater cleaned: Lead contaminant found: Not reported Lead cleaned up: Not reported No media affected: Not reported Unknown media affected: Not reported Other cleaned up: Not reported Other metals found: Not reported Other metals cleaned: Not reported Other contaminants found: Not reported Other contams found description: Not reported PAHs found: Not reported PAHs cleaned up: Not reported PCBs found: Not reported PCBs cleaned up: Not reported Petro products found: Not reported Petro products cleaned: Not reported Sediments found: Not reported Sediments cleaned: Not reported Soil affected: Not reported Soil cleaned up: Not reported Surface water cleaned: Not reported Unknown found: Not reported VOCs found: Not reported VOCs cleaned: Not reported Cleanup other description: Not reported Num. of cleanup and re-dev. jobs: Not reported Past use greenspace acreage: Not reported Past use residential acreage: Not reported Not reported Past use commercial acreage: Past use industrial acreage: Not reported Future use greenspace acreage: Not reported Future use residential acreage: Not reported Future use commercial acreage: Not reported Future use industrial acreage: Not reported Greenspace acreage and type: Not reported Superfund Fed. landowner flag: Not reported

Recipient name: San Bernardino County Regional Parks Division

COOLEY RANCH LANDFILL 0163-381-06-0000 (Continued)

1010082353

Grant type: Assessment

Property name: Cooley Ranch Landfill 0163-362-08-0000

Property #: 0163-362-08-0000

Parcel size: .75
Latitude: 34.0502
Longitude: -117.3194
HCM label: Census-Other
Map scale: Not reported
Point of reference: Other Point

Datum: World Geodetic System of 1984

ACRES property ID: 40208
Start date: Not reported
Completed date: Not reported
Acres cleaned up: Not reported
Cleanup funding: Not reported
Cleanup funding source: Not reported
Assessment funding: 5381.22

Assessment funding source: US EPA - Brownfields Assessment Cooperative Agreement

Redevelopment funding:
Redev. funding source:
Redev. funding entity name:
Redevelopment start date:
Assessment funding entity:

Not reported
Not reported
Not reported
EPA

Cleanup funding entity: Not reported

Grant type: N/A

Accomplishment type: Phase I Environmental Assessment

Ownership entity: Government Current owner: City of Riverside

Did owner change:

Cleanup required:

Video available:

Photo available:

No

Institutional controls required:

No

Not reported

IC Category proprietary controls: Not reported IC cat. info. devices: Not reported IC cat. gov. controls: Not reported IC cat. enforcement permit tools: Not reported IC in place date: Not reported IC in place: Unknown State/tribal program date: Not reported State/tribal program ID: Not reported State/tribal NFA date: Not reported Air contaminated: Not reported Air cleaned: Not reported Asbestos found: Not reported Asbestos cleaned: Not reported Controled substance found: Not reported Not reported Controled substance cleaned: Drinking water affected: Not reported Drinking water cleaned: Not reported Groundwater affected: Not reported Groundwater cleaned: Not reported Not reported Lead contaminant found: Not reported Lead cleaned up: No media affected: Not reported Unknown media affected: Not reported Other cleaned up: Not reported

COOLEY RANCH LANDFILL 0163-381-06-0000 (Continued)

1010082353

Other metals found: Not reported Other metals cleaned: Not reported Other contaminants found: Not reported Other contams found description: Not reported PAHs found: Not reported PAHs cleaned up: Not reported PCBs found: Not reported PCBs cleaned up: Not reported Petro products found: Not reported Petro products cleaned: Not reported Sediments found: Not reported Sediments cleaned: Not reported Not reported Soil affected: Soil cleaned up: Not reported Surface water cleaned: Not reported Unknown found: Not reported VOCs found: Not reported VOCs cleaned: Not reported Cleanup other description: Not reported Num. of cleanup and re-dev. jobs: Not reported Not reported Past use greenspace acreage: Past use residential acreage: Not reported Past use commercial acreage: Not reported Past use industrial acreage: Not reported Future use greenspace acreage: Not reported Future use residential acreage: Not reported Future use commercial acreage: Not reported Future use industrial acreage: Not reported Greenspace acreage and type: Not reported Not reported Superfund Fed. landowner flag:

Recipient name: San Bernardino County Regional Parks Division

Grant type: Assessment

Property name: Cooley Ranch Landfill 0163-362-07-0000

Property #: 0163-362-07-0000

Parcel size: 1.83
Latitude: 34.0502
Longitude: -117.3194
HCM label: Census-Other
Map scale: Not reported
Point of reference: Other Point

Datum: World Geodetic System of 1984

ACRES property ID: 40207
Start date: Not reported
Completed date: Not reported
Acres cleaned up: Not reported
Cleanup funding: Not reported
Cleanup funding source: Not reported
Assessment funding: 5381.22

Assessment funding source: US EPA - Brownfields Assessment Cooperative Agreement

Redevelopment funding:
Redev. funding source:
Redev. funding entity name:
Redevelopment start date:
Assessment funding entity:
Cleanup funding entity:

Not reported
Not reported
EPA
Not reported

Grant type: N/A

COOLEY RANCH LANDFILL 0163-381-06-0000 (Continued)

1010082353

Accomplishment type: Phase I Environmental Assessment

Ownership entity: Government

Current owner: San Bernardino County Flood Control

Did owner change: N
Cleanup required: Unknown
Video available: No
Photo available: No
Institutional controls required: Not reported

IC Category proprietary controls: Not reported IC cat. info. devices: Not reported Not reported IC cat. gov. controls: IC cat. enforcement permit tools: Not reported IC in place date: Not reported IC in place: Unknown State/tribal program date: Not reported State/tribal program ID: Not reported State/tribal NFA date: Not reported Air contaminated: Not reported Air cleaned: Not reported Asbestos found: Not reported Asbestos cleaned: Not reported Controled substance found: Not reported Controled substance cleaned: Not reported Drinking water affected: Not reported Not reported Drinking water cleaned: Groundwater affected: Not reported Groundwater cleaned: Not reported Lead contaminant found: Not reported Not reported Lead cleaned up: No media affected: Not reported Unknown media affected: Not reported Other cleaned up: Not reported Other metals found: Not reported Other metals cleaned: Not reported Not reported Other contaminants found: Other contams found description: Not reported PAHs found: Not reported Not reported PAHs cleaned up: PCBs found: Not reported PCBs cleaned up: Not reported Not reported Petro products found: Petro products cleaned: Not reported Sediments found: Not reported Sediments cleaned: Not reported Soil affected: Not reported Soil cleaned up: Not reported Surface water cleaned: Not reported Unknown found: Not reported VOCs found: Not reported VOCs cleaned: Not reported Cleanup other description: Not reported Num. of cleanup and re-dev. jobs: Not reported Past use greenspace acreage: Not reported Past use residential acreage: Not reported Past use commercial acreage: Not reported Past use industrial acreage: Not reported Future use greenspace acreage: Not reported

COOLEY RANCH LANDFILL 0163-381-06-0000 (Continued)

1010082353

Future use residential acreage: Not reported Future use commercial acreage: Not reported Future use industrial acreage: Not reported Greenspace acreage and type: Not reported Superfund Fed. landowner flag: Not reported

Recipient name: San Bernardino County Regional Parks Division

Grant type: Assessment

Property name: Cooley Ranch Landfill 0163-362-06-0000

Property #: 0163-362-06-0000

Parcel size: 5.09
Latitude: 34.0502
Longitude: -117.3194
HCM label: Census-Other
Map scale: Not reported
Point of reference: Other Point

Datum: World Geodetic System of 1984

ACRES property ID: 40205
Start date: Not reported
Completed date: Not reported
Acres cleaned up: Not reported
Cleanup funding: Not reported
Cleanup funding source: Not reported
Assessment funding: 5381.22

Assessment funding source: US EPA - Brownfields Assessment Cooperative Agreement

Redevelopment funding:
Redev. funding source:
Redev. funding entity name:
Redevelopment start date:
Assessment funding entity:
Cleanup funding entity:

Not reported
Not reported
Not reported
Not reported
Not reported

Grant type: N/A

Accomplishment type: Phase I Environmental Assessment

Ownership entity: Government

Current owner: San Bernardino County Flood Control

Not reported

Not reported

Not reported

Not reported

Did owner change: N
Cleanup required: Unknown
Video available: No

Video available: No Photo available: No

Controled substance found:

Drinking water affected:

Drinking water cleaned:

Controled substance cleaned:

Institutional controls required: Not reported IC Category proprietary controls: Not reported IC cat. info. devices: Not reported IC cat. gov. controls: Not reported IC cat. enforcement permit tools: Not reported IC in place date: Not reported IC in place: Unknown State/tribal program date: Not reported State/tribal program ID: Not reported State/tribal NFA date: Not reported Air contaminated: Not reported Air cleaned: Not reported Asbestos found: Not reported Asbestos cleaned: Not reported

TC3266144.1s.4 Page 4-17 of 69

COOLEY RANCH LANDFILL 0163-381-06-0000 (Continued)

1010082353

Groundwater affected: Not reported Groundwater cleaned: Not reported Lead contaminant found: Not reported Lead cleaned up: Not reported No media affected: Not reported Unknown media affected: Not reported Other cleaned up: Not reported Other metals found: Not reported Other metals cleaned: Not reported Other contaminants found: Not reported Other contams found description: Not reported PAHs found: Not reported PAHs cleaned up: Not reported PCBs found: Not reported PCBs cleaned up: Not reported Petro products found: Not reported Petro products cleaned: Not reported Sediments found: Not reported Sediments cleaned: Not reported Not reported Soil affected: Not reported Soil cleaned up: Surface water cleaned: Not reported Unknown found: Not reported VOCs found: Not reported VOCs cleaned: Not reported Cleanup other description: Not reported Num. of cleanup and re-dev. jobs: Not reported Past use greenspace acreage: Not reported Past use residential acreage: Not reported Past use commercial acreage: Not reported Past use industrial acreage: Not reported Future use greenspace acreage: Not reported Future use residential acreage: Not reported Future use commercial acreage: Not reported Future use industrial acreage: Not reported Greenspace acreage and type: Not reported Superfund Fed. landowner flag: Not reported

Recipient name: San Bernardino County Regional Parks Division

Grant type: Assessment

Property name: Cooley Ranch Landfill 0163-381-13-0000

Property #: 0163-381-13-0000

Parcel size: 5.15
Latitude: 34.0502
Longitude: -117.3194
HCM label: Census-Other
Map scale: Not reported
Point of reference: Other Point

Datum: World Geodetic System of 1984

ACRES property ID: 40204
Start date: Not reported
Completed date: Not reported
Acres cleaned up: Not reported
Cleanup funding: Not reported
Cleanup funding source: Not reported
Assessment funding: 5381.22

Assessment funding source: US EPA - Brownfields Assessment Cooperative Agreement

COOLEY RANCH LANDFILL 0163-381-06-0000 (Continued)

1010082353

Redevelopment funding:
Redev. funding source:
Redev. funding entity name:
Redevelopment start date:
Assessment funding entity:
Not reported

Grant type: N/A

Accomplishment type: Phase I Environmental Assessment

Ownership entity: Government

Current owner: County of San Bernardino

Did owner change: N

Cleanup required: Unknown Video available: No Photo available: No

Institutional controls required: Not reported IC Category proprietary controls: Not reported IC cat. info. devices: Not reported IC cat. gov. controls: Not reported IC cat. enforcement permit tools: Not reported IC in place date: Not reported IC in place: Unknown State/tribal program date: Not reported State/tribal program ID: Not reported State/tribal NFA date: Not reported Air contaminated: Not reported Air cleaned: Not reported Asbestos found: Not reported Asbestos cleaned: Not reported Controled substance found: Not reported Controled substance cleaned: Not reported Drinking water affected: Not reported Drinking water cleaned: Not reported Groundwater affected: Not reported Not reported Groundwater cleaned: Not reported Lead contaminant found: Lead cleaned up: Not reported No media affected: Not reported Not reported Unknown media affected: Not reported Other cleaned up: Other metals found: Not reported Not reported Other metals cleaned: Other contaminants found: Not reported Other contams found description: Not reported PAHs found: Not reported PAHs cleaned up: Not reported PCBs found: Not reported PCBs cleaned up: Not reported Petro products found: Not reported Petro products cleaned: Not reported Sediments found: Not reported Sediments cleaned: Not reported Soil affected: Not reported Soil cleaned up: Not reported Surface water cleaned: Not reported Unknown found: Not reported

Not reported

Not reported

VOCs found:

VOCs cleaned:

COOLEY RANCH LANDFILL 0163-381-06-0000 (Continued)

1010082353

Cleanup other description: Not reported Num. of cleanup and re-dev. jobs: Not reported Past use greenspace acreage: Not reported Past use residential acreage: Not reported Past use commercial acreage: Not reported Not reported Past use industrial acreage: Future use greenspace acreage: Not reported Future use residential acreage: Not reported Future use commercial acreage: Not reported Future use industrial acreage: Not reported Greenspace acreage and type: Not reported Superfund Fed. landowner flag: Not reported

Recipient name: San Bernardino County Regional Parks Division

Grant type: Assessment

Property name: Cooley Ranch Landfill 0163-381-12-0000

Property #: 0163-381-12-0000

Parcel size: 1.64
Latitude: 29.722400
Longitude: -95.282400
HCM label: Census-Other
Map scale: Not reported
Point of reference: Other Point

Datum: World Geodetic System of 1984

ACRES property ID: 40202
Start date: Not reported
Completed date: Not reported
Acres cleaned up: Not reported
Cleanup funding: Not reported
Cleanup funding source: Not reported
Assessment funding: 5381.22

Assessment funding source: US EPA - Brownfields Assessment Cooperative Agreement

Redevelopment funding:
Redev. funding source:
Redev. funding source:
Redev. funding entity name:
Redevelopment start date:
Assessment funding entity:
Cleanup funding entity:
Not reported

Accomplishment type: Phase I Environmental Assessment

Ownership entity: Government

Current owner: San Bernardino County Flood Control

Did owner change: N

Cleanup required: Unknown
Video available: No
Photo available: No

Institutional controls required: Not reported IC Category proprietary controls: Not reported IC cat. info. devices: Not reported IC cat. gov. controls: Not reported IC cat. enforcement permit tools: Not reported IC in place date: Not reported IC in place: Unknown State/tribal program date: Not reported State/tribal program ID: Not reported State/tribal NFA date: Not reported Air contaminated: Not reported

COOLEY RANCH LANDFILL 0163-381-06-0000 (Continued)

1010082353

Air cleaned: Not reported Asbestos found: Not reported Asbestos cleaned: Not reported Controled substance found: Not reported Controled substance cleaned: Not reported Not reported Drinking water affected: Drinking water cleaned: Not reported Groundwater affected: Not reported Groundwater cleaned: Not reported Lead contaminant found: Not reported Not reported Lead cleaned up: No media affected: Not reported Unknown media affected: Not reported Other cleaned up: Not reported Not reported Other metals found: Not reported Other metals cleaned: Other contaminants found: Not reported Other contams found description: Not reported PAHs found: Not reported PAHs cleaned up: Not reported PCBs found: Not reported PCBs cleaned up: Not reported Petro products found: Not reported Petro products cleaned: Not reported Sediments found: Not reported Sediments cleaned: Not reported Soil affected: Not reported Soil cleaned up: Not reported Not reported Surface water cleaned: Unknown found: Not reported VOCs found: Not reported VOCs cleaned: Not reported Cleanup other description: Not reported Num. of cleanup and re-dev. jobs: Not reported Past use greenspace acreage: Not reported Past use residential acreage: Not reported Past use commercial acreage: Not reported Past use industrial acreage: Not reported Future use greenspace acreage: Not reported Future use residential acreage: Not reported Future use commercial acreage: Not reported Future use industrial acreage: Not reported Greenspace acreage and type: Not reported Superfund Fed. landowner flag: Not reported

Recipient name: San Bernardino County Regional Parks Division

Grant type: Assessment

Property name: Cooley Ranch Landfill 0163-381-07-0000

Property #: 0163-381-07-0000

Parcel size: 26.78
Latitude: 34.0502
Longitude: -117.3194
HCM label: Census-Other
Map scale: Not reported
Point of reference: Other Point

Datum: World Geodetic System of 1984

ACRES property ID: 40201

COOLEY RANCH LANDFILL 0163-381-06-0000 (Continued)

1010082353

Start date: Not reported
Completed date: Not reported
Acres cleaned up: Not reported
Cleanup funding: Not reported
Cleanup funding source: Not reported
Assessment funding: 5381.22

Assessment funding source: US EPA - Brownfields Assessment Cooperative Agreement

Redevelopment funding:
Redev. funding source:
Redev. funding entity name:
Redevelopment start date:
Assessment funding entity:
Not reported

Grant type: N/A

Accomplishment type: Phase I Environmental Assessment

Ownership entity: Government Current owner: City of Riverside

Did owner change: N

Cleanup required: Unknown Video available: No Photo available: No

Institutional controls required: Not reported IC Category proprietary controls: Not reported IC cat. info. devices: Not reported IC cat. gov. controls: Not reported IC cat. enforcement permit tools: Not reported IC in place date: Not reported IC in place: Unknown State/tribal program date: Not reported State/tribal program ID: Not reported State/tribal NFA date: Not reported Air contaminated: Not reported Air cleaned: Not reported Not reported Asbestos found: Not reported Asbestos cleaned: Controled substance found: Not reported Controled substance cleaned: Not reported Not reported Drinking water affected: Drinking water cleaned: Not reported Groundwater affected: Not reported Groundwater cleaned: Not reported Lead contaminant found: Not reported Lead cleaned up: Not reported No media affected: Not reported Unknown media affected: Not reported Other cleaned up: Not reported Other metals found: Not reported Other metals cleaned: Not reported Other contaminants found: Not reported Other contams found description: Not reported PAHs found: Not reported PAHs cleaned up: Not reported PCBs found: Not reported PCBs cleaned up: Not reported Petro products found: Not reported Petro products cleaned: Not reported

Not reported

Sediments found:

COOLEY RANCH LANDFILL 0163-381-06-0000 (Continued)

1010082353

Sediments cleaned: Not reported Soil affected: Not reported Soil cleaned up: Not reported Surface water cleaned: Not reported Unknown found: Not reported VOCs found: Not reported VOCs cleaned: Not reported Cleanup other description: Not reported Num. of cleanup and re-dev. jobs: Not reported Past use greenspace acreage: Not reported Past use residential acreage: Not reported Past use commercial acreage: Not reported Past use industrial acreage: Not reported Future use greenspace acreage: Not reported Not reported Future use residential acreage: Future use commercial acreage: Not reported Future use industrial acreage: Not reported Greenspace acreage and type: Not reported Superfund Fed. landowner flag: Not reported

Recipient name: San Bernardino County Regional Parks Division

Grant type: Assessment

Property name: Cooley Ranch Landfill 0163-381-06-0000

Property #: 0163-381-06-0000

Parcel size: 16.85
Latitude: 34.0502
Longitude: -117.3194
HCM label: Census-Other
Map scale: Not reported
Point of reference: Other Point

Datum: World Geodetic System of 1984

ACRES property ID:

Start date:

Completed date:

Acres cleaned up:

Cleanup funding:

Cleanup funding source:

Assessment funding:

40185

Not reported

Not reported

Not reported

Not reported

S381.22

Assessment funding source: US EPA - Brownfields Assessment Cooperative Agreement

Redevelopment funding:
Redev. funding source:
Redev. funding entity name:
Redevelopment start date:
Redevelopment start date:
Assessment funding entity:
Cleanup funding entity:

Creanup funding entity:

Not reported

Accomplishment type: Phase I Environmental Assessment

Ownership entity: Government Current owner: City of Riverside

Did owner change:

Cleanup required:

Video available:

Photo available:

Institutional controls required:

No

No

No

No

No

Not reporte

Institutional controls required:
IC Category proprietary controls:
IC cat. info. devices:
IC cat. gov. controls:

Not reported
Not reported
Not reported

COOLEY RANCH LANDFILL 0163-381-06-0000 (Continued)

1010082353

IC cat. enforcement permit tools: Not reported IC in place date: Not reported IC in place: Unknown State/tribal program date: Not reported State/tribal program ID: Not reported State/tribal NFA date: Not reported Air contaminated: Not reported Air cleaned: Not reported Asbestos found: Not reported Asbestos cleaned: Not reported Controled substance found: Not reported Controled substance cleaned: Not reported Not reported Drinking water affected: Drinking water cleaned: Not reported Not reported Groundwater affected: Groundwater cleaned: Not reported Lead contaminant found: Not reported Lead cleaned up: Not reported No media affected: Not reported Not reported Unknown media affected: Not reported Other cleaned up: Other metals found: Not reported Other metals cleaned: Not reported Other contaminants found: Not reported Other contams found description: Not reported PAHs found: Not reported PAHs cleaned up: Not reported PCBs found: Not reported PCBs cleaned up: Not reported Petro products found: Not reported Petro products cleaned: Not reported Sediments found: Not reported Sediments cleaned: Not reported Not reported Soil affected: Not reported Soil cleaned up: Surface water cleaned: Not reported Unknown found: Not reported Not reported VOCs found: VOCs cleaned: Not reported Cleanup other description: Not reported Num. of cleanup and re-dev. jobs: Not reported Past use greenspace acreage: Not reported Past use residential acreage: Not reported Past use commercial acreage: Not reported Past use industrial acreage: Not reported Future use greenspace acreage: Not reported Future use residential acreage: Not reported Not reported Future use commercial acreage: Not reported Future use industrial acreage: Greenspace acreage and type: Not reported Superfund Fed. landowner flag: Not reported

Recipient name: San Bernardino County Regional Parks Division

Grant type: Assessment

Property name: Cooley Ranch Landfill 0276-551-01-0000

Property #: 0276-551-01-0000

Parcel size: 2.18

COOLEY RANCH LANDFILL 0163-381-06-0000 (Continued)

1010082353

Latitude: 34.0502
Longitude: -117.3194
HCM label: Census-Other
Map scale: Not reported
Point of reference: Other Point

Datum: World Geodetic System of 1984

ACRES property ID: 40226
Start date: Not reported
Completed date: Not reported
Acres cleaned up: Not reported
Cleanup funding: Not reported
Cleanup funding source: Not reported
Assessment funding: 5381.22

Assessment funding source: US EPA - Brownfields Assessment Cooperative Agreement

Redevelopment funding:
Redev. funding source:
Redev. funding entity name:
Redevelopment start date:
Assessment funding entity:
Cleanup funding entity:

Not reported
Not reported
EPA
Not reported

Grant type: N/A

Accomplishment type: Phase I Environmental Assessment

Ownership entity: Private

Current owner: AT-MT Vernon LLC

Did owner change:

Cleanup required:

Video available:

Photo available:

Institutional controls required:

No

No

No

No

No reported

IC Category proprietary controls: Not reported IC cat. info. devices: Not reported IC cat. gov. controls: Not reported IC cat. enforcement permit tools: Not reported IC in place date: Not reported IC in place: Unknown State/tribal program date: Not reported State/tribal program ID: Not reported State/tribal NFA date: Not reported Air contaminated: Not reported Air cleaned: Not reported Not reported Asbestos found: Asbestos cleaned: Not reported Controled substance found: Not reported Controled substance cleaned: Not reported Drinking water affected: Not reported Drinking water cleaned: Not reported Groundwater affected: Not reported Groundwater cleaned: Not reported Lead contaminant found: Not reported Lead cleaned up: Not reported No media affected: Not reported Unknown media affected: Not reported Other cleaned up: Not reported Other metals found: Not reported Other metals cleaned: Not reported Other contaminants found: Not reported Other contams found description: Not reported

COOLEY RANCH LANDFILL 0163-381-06-0000 (Continued)

1010082353

PAHs found: Not reported PAHs cleaned up: Not reported PCBs found: Not reported PCBs cleaned up: Not reported Petro products found: Not reported Petro products cleaned: Not reported Sediments found: Not reported Sediments cleaned: Not reported Soil affected: Not reported Soil cleaned up: Not reported Surface water cleaned: Not reported Unknown found: Not reported VOCs found: Not reported VOCs cleaned: Not reported Cleanup other description: Not reported Num. of cleanup and re-dev. jobs: Not reported Not reported Past use greenspace acreage: Past use residential acreage: Not reported Past use commercial acreage: Not reported Past use industrial acreage: Not reported Future use greenspace acreage: Not reported Future use residential acreage: Not reported Future use commercial acreage: Not reported Future use industrial acreage: Not reported Greenspace acreage and type: Not reported Superfund Fed. landowner flag: Not reported

Property Description:

Property Description: Previous owners include Riverside Water Company (1944-1957) and City

of Riverside (1958-1960).

Property Description: Past owners include Riverside Water Company (1944-1957) and City of

Riverside (1958-1960).

Property Description: Previous owners include Riverside Water Company (1944-1957).

Property Description: Previous owners include California Western States Insurance

(1944-1955) and Indian Knoll Farm & Dairy (1956-1961).

Property Description: Past owners include California Western States Insurance (1944-1955)

and Indian Knoll Farm & Dairy (1956-1961).

Property Description: Former owners included California Western States Life Insurance

Company (1944-1955) and Indian Knoll Farm & Dairy (1956-1958). Previous owners include Southern Pacific Railroad (1944-1958). Previous owners include Riverside Water Company (1944-1958).

Property Description:
Property Description:
Property Description:
Property Description:
Property Description:
Property Description:
Previous owners included Riverside Water Company (1944-1958).
Previous owners include California Western States Insurance (1944-1955) and Indian Knoll Farm & Dairy (1956-1961).

Property Description: Previous owners include Riverside Water Company (1944-1957).

Property Description: Past ownership includes Clyde W Cooley & N Stafford (1944-1950), Indian Knoll Farm & Dairy (1951-1976), Gerald & Kathleen Barnes

(1977), Berg & O'Connor (1978-1996) and Independent Order of

Foresters (1997).

MAP FINDINGS **FOCUS MAP 4**

Map ID Site Database(s) **EPA ID Number**

25 **CENTREPOINTE CAR WASH** UST U004061642 1140 S MOUNT VERNON AVE N/A

COLTON, CA 92324

UST:

Facility ID: 15425 34.05166 Latitude: -117.30927 Longitude:

25 **CARL'S JR #369** San Bern. Co. Permit \$109598474 1180 S MT VERNON AVE

N/A

COLTON, CA 92324

San Bern. Co. Permit:

SAN BERNARDINO Region:

Facility ID: FA0012478

TELESIS RESTAURANT GROUP INC Owner:

Permit Number: PT0021766

Permit Category: BULK CO2 AT RETAIL FOOD FACILITIES

Facility Status: FEE EXEMPT Expiration Date: 2010-05-31 00:00:00

San Bern. Co. Permit \$109598562 25 **DENNY'S RESTAURANT #7992** 1190 S MT VERNON N/A

COLTON, CA 92324

San Bern. Co. Permit:

Region: SAN BERNARDINO

Facility ID: FA0012334 Owner: ANAB, INC Permit Number: PT0021631

Permit Category: BULK CO2 AT RETAIL FOOD FACILITIES

Facility Status: **ACTIVE**

Expiration Date: 2010-05-31 00:00:00

STATER BROS MARKETS #117 SWRCY S109117906 28 San Bern. Co. Permit

2053 E WASHINGTON BLVD **COLTON, CA 92324**

SWRCY:

Facility Phone Number: Not reported

Whether The Facility Is Grandfathered: N

Effective Date: 07/24/2003

Rural:

12/12/2011 As Of: Party Number: 25814

San Bern. Co. Permit:

SAN BERNARDINO Region:

Facility ID: FA0011465

Owner: STATER BROS. MARKETS

Permit Number: PT0019870

Permit Category: HAZMAT HANDLER 11-25 EMPLOYEES

Facility Status: **ACTIVE**

Expiration Date: 2012-03-31 00:00:00

N/A

STATER BROS MARKETS #117 (Continued)

S109117906

Region: SAN BERNARDINO

Facility ID: FA0011465

Owner: STATER BROS. MARKETS

Permit Number: PT0024133

Permit Category: LIMITED QUANTITY GENERATOR

Facility Status: ACTIVE

Expiration Date: 2012-03-31 00:00:00

-

30 FIESTA VILLAGE 22920 WASHINGTON ST COLTON, CA 92324

HIST UST U001574669 SWEEPS UST N/A

HIST UST:

Region: STATE
Facility ID: 0000006011
Facility Type: Other

Other Type: AMUSEMENT PARK

Total Tanks: 0001

Contact Name: B.A. DRANEY Telephone: 7148241111

Owner Name: AMERICAN SPORTS WORLD, INC.

Owner Address: 22920 WASHINGTON ST. Owner City, St, Zip: COLTON, CA 92324

Tank Num: 001 Container Num: 1

Year Installed: Not reported
Tank Capacity: 00001000
Tank Used for: PRODUCT
Type of Fuel: REGULAR
Tank Construction: Not reported
Leak Detection: Visual

SWEEPS UST:

Status: A
Comp Number: 6011
Number: 9

 Board Of Equalization:
 44-019917

 Ref Date:
 03-24-92

 Act Date:
 03-24-92

 Created Date:
 02-29-88

 Tank Status:
 A

 Owner Tank Id:
 1

Swrcb Tank Id: 36-000-006011-000001

 Actv Date:
 07-07-88

 Capacity:
 1000

 Tank Use:
 M.V. FUEL

Stg: P
Content: LEADED
Number Of Tanks: 1

33 JIFFY LUBE #3185 1701 E WASHINGTON ST 100 COLTON, CA 92324 San Bern. Co. Permit S107863365 N/A

San Bern, Co. Permit S107863304

N/A

San Bern. Co. Permit:

Region: SAN BERNARDINO

Facility ID: FA0010374

Owner: NAJJAR LUBE CENTERS INC.

Permit Number: PT0017647

Permit Category: SPECIAL GENERATOR

Facility Status: ACTIVE

Expiration Date: 2012-05-31 00:00:00

Region: SAN BERNARDINO

Facility ID: FA0010374

Owner: NAJJAR LUBE CENTERS INC.

Permit Number: PT0020882

Permit Category: ABOVEGROUND PETROLEUM STORAGE (AST) (SPCC)

Facility Status: ACTIVE

Expiration Date: 2012-05-31 00:00:00

Region: SAN BERNARDINO

Facility ID: FA0010374

Owner: NAJJAR LUBE CENTERS INC.

Permit Number: PT0017646

Permit Category: SPECIAL HANDLER

Facility Status: ACTIVE

Expiration Date: 2012-05-31 00:00:00

33 ALL TUNE AND LUBE 1701 E WASHINGTON ST STE 300 COLTON, CA 92324

San Bern. Co. Permit:

Region: SAN BERNARDINO

Facility ID: FA0010375

Owner: ROBERT F. CHUQUIMIA

Permit Number: PT0017649

Permit Category: SPECIAL GENERATOR

Facility Status: ACTIVE

Expiration Date: 2012-05-31 00:00:00

Region: SAN BERNARDINO

Facility ID: FA0010375

Owner: ROBERT F. CHUQUIMIA

Permit Number: PT0017648

Permit Category: SPECIAL HANDLER

Facility Status: ACTIVE

Expiration Date: 2012-05-31 00:00:00

33 THE TIRE ZONE, INC 1701 E WASHINGTON BLVD STE 301 COLTON, CA 92324 San Bern. Co. Permit S107448075 N/A

San Bern. Co. Permit:

Region: SAN BERNARDINO

Facility ID: FA0010071

Owner: ARELLANO, NELSON

Permit Number: PT0017215

Permit Category: SPECIAL GENERATOR

Facility Status: INACTIVE

Expiration Date: 2009-11-30 00:00:00

Region: SAN BERNARDINO

Facility ID: FA0010071

Owner: ARELLANO, NELSON

Permit Number: PT0017216

Permit Category: SPECIAL HANDLER

Facility Status: INACTIVE

Expiration Date: 2009-11-30 00:00:00

33 JIFFY LUBE AST A100345827 1701 E WASHINGTON N/A

COLTON, CA 92324

AST:

Owner: NAJJAR LUBE CENTERS INC.

Total Gallons: 4,400

Certified Unified Program Agencies: San Bernardino

33 ONE STOP AUTO CARE San Bern. Co. Permit S110497005

33 ONE STOP AUTO CARE 1703 E WASHINGTON COLTON, CA 92324

San Bern. Co. Permit:

Region: SAN BERNARDINO

Facility ID: FA0013447 Owner: NOORI, JAY Permit Number: PT0023713

Permit Category: SPECIAL GENERATOR

Facility Status: ACTIVE

Expiration Date: 2011-09-30 00:00:00

Region: SAN BERNARDINO
Facility ID: FA0013447
Owner: NOORI, JAY
Permit Number: PT0023712

Permit Category: SPECIAL HANDLER

Facility Status: ACTIVE

Expiration Date: 2011-09-30 00:00:00

N/A

33 **CIRCLE K & 76 GAS STATION** 1703 E WASHINGTON ST COLTON, CA 92324

San Bern. Co. Permit **HAZNET**

S105697427 N/A

San Bern, Co. Permit:

Region: SAN BERNARDINO

Facility ID: FA0007540

ARRES ENTERPRISES INC Owner:

Permit Number: PT0012931

Permit Category: UST OWNERSHIP/OPERATING PERMIT (PER UST)

Facility Status: ACTIVE

Expiration Date: 2012-05-31 00:00:00

Region: SAN BERNARDINO

Facility ID: FA0007540

ARRES ENTERPRISES INC Owner:

Permit Number: PT0012932

Permit Category: UST OWNERSHIP/OPERATING PERMIT (PER UST)

Facility Status: ACTIVE Expiration Date: 2012-05-31 00:00:00

Region: SAN BERNARDINO

Facility ID: FA0007540

Owner: ARRES ENTERPRISES INC

Permit Number: PT0012933

Permit Category: UST OWNERSHIP/OPERATING PERMIT (PER UST)

Facility Status: ACTIVE

Expiration Date: 2012-05-31 00:00:00

Region: SAN BERNARDINO

FA0007540 Facility ID:

ARRES ENTERPRISES INC Owner:

Permit Number: PT0021547

Permit Category: WASTE INCIDENTAL UST OPERATION ONLY

Facility Status: ACTIVE

Expiration Date: 2012-05-31 00:00:00

SAN BERNARDINO Region:

Facility ID: FA0007540

Owner: ARRES ENTERPRISES INC

Permit Number: PT0012934

Permit Category: HAZMAT HANDLER - UST ONLY

Facility Status: ACTIVE

Expiration Date: 2012-05-31 00:00:00

HAZNET:

Year: 2003

Gepaid: CAL000266019 Contact: JOEL ACOSTA Telephone: 9098251725 Mailing Name: Not reported

Mailing Address: 1703 E WASHINGTON Mailing City, St, Zip: COLTON, CA 92324 Gen County: San Bernardino TSD EPA ID: CAT080013352 TSD County: San Bernardino Waste Category: Waste oil and mixed oil

Disposal Method: R01 Tons: 0.06

CIRCLE K & 76 GAS STATION (Continued)

S105697427

Facility County: San Bernardino

Year: 2003

Gepaid: CAL000266019
Contact: JOEL ACOSTA
Telephone: 9098251725
Mailing Name: Not reported

Mailing Address: 1703 E WASHINGTON
Mailing City,St,Zip: COLTON, CA 92324
Gen County: San Bernardino
TSD EPA ID: CAT080013352
TSD County: San Bernardino

Waste Category: Oil/water separation sludge

Disposal Method: R01 Tons: 0.83

Facility County: San Bernardino

34 ROYAL CLEANERS 1616 E WASHINGTON ST COLTON, CA 92324

RCRA-SQG 1000147652 FINDS CAD982464364 HAZNET

RCRA-SQG:

EPA ID:

Date form received by agency: 03/23/1989

Facility name: ROYAL CLEANERS
Facility address: 1616 E WASHINGTON ST

COLTON, CA 92324 CAD982464364

Mailing address: E WASHINGTON ST COLTON, CA 92324

Contact: ENVIRONMENTAL MANAGER
Contact address: 1616 E WASHINGTON ST

COLTON, CA 92324

Contact country: US

Contact telephone: (714) 824-6707 Contact email: Not reported

EPA Region: 09

Classification: Small Small Quantity Generator

Description: Handler: generates more than 100 and less than 1000 kg of hazardous

waste during any calendar month and accumulates less than 6000 kg of hazardous waste at any time; or generates 100 kg or less of hazardous waste during any calendar month, and accumulates more than 1000 kg of

hazardous waste at any time

Owner/Operator Summary:

Owner/operator name: KYUNG HEE CHUN Owner/operator address: NOT REQUIRED

NOT REQUIRED, ME 99999

Owner/operator country: Not reported
Owner/operator telephone: (415) 555-1212
Legal status: Private
Owner/Operator Type: Owner
Owner/Op start date: Not reported
Owner/Op end date: Not reported

Owner/operator name: NOT REQUIRED Owner/operator address: NOT REQUIRED

NOT REQUIRED, ME 99999

ROYAL CLEANERS (Continued)

1000147652

Owner/operator country:

Owner/operator telephone:

Legal status:

Owner/Operator Type:

Owner/Op start date:

Owner/Op end date:

Not reported

Not reported

Not reported

Handler Activities Summary:

U.S. importer of hazardous waste: No Mixed waste (haz. and radioactive): No Recycler of hazardous waste: No Transporter of hazardous waste: No Treater, storer or disposer of HW: No Underground injection activity: No On-site burner exemption: No Furnace exemption: Nο Used oil fuel burner: No Used oil processor: No User oil refiner: No Used oil fuel marketer to burner: No Used oil Specification marketer: No Used oil transfer facility: No Used oil transporter: No

Violation Status: No violations found

FINDS:

Registry ID: 110002817284

Environmental Interest/Information System

RCRAInfo is a national information system that supports the Resource Conservation and Recovery Act (RCRA) program through the tracking of events and activities related to facilities that generate, transport, and treat, store, or dispose of hazardous waste. RCRAInfo allows RCRA program staff to track the notification, permit, compliance, and corrective action activities required under RCRA.

HAZNET:

Year: 1995

Gepaid: CAD982464364
Contact: WAN SOO CHUN
Telephone: 9097960815
Mailing Name: Not reported

Mailing Address: 1616 E WASHINGTON ST Mailing City,St,Zip: COLTON, CA 923244607

Gen County: San Bernardino
TSD EPA ID: CAD981397417
TSD County: Los Angeles

Waste Category: Halogenated solvents (chloroforms, methyl chloride, perchloroethylene,

etc)

Disposal Method: R01 Tons: .3983

Facility County: San Bernardino

36 GOODYEAR TIRE CENTER 1350 E WASHINGTON COLTON, CA 92324 San Bern. Co. Permit S100936224 HAZNET N/A

San Bern. Co. Permit:

Region: SAN BERNARDINO

Facility ID: FA0003529

Owner: CAMINO WST COAST SVCS INC

Permit Number: PT0005044

Permit Category: SPECIAL GENERATOR

Facility Status: ACTIVE

Expiration Date: 2012-08-31 00:00:00

Region: SAN BERNARDINO

Facility ID: FA0003529

Owner: CAMINO WST COAST SVCS INC

Permit Number: PT0005043

Permit Category: SPECIAL HANDLER

Facility Status: ACTIVE

Expiration Date: 2012-08-31 00:00:00

HAZNET:

Year: 2003

Gepaid: CAL000058170

Contact: SUSAN M FERGUSON/VP

Telephone: 9097939459 Mailing Name: Not reported

Mailing Address: 1631 W RDLANDS BLVD
Mailing City,St,Zip: REDLANDS, CA 923730000

Gen County: San Bernardino TSD EPA ID: CAT000613927 TSD County: San Bernardino

Waste Category: Aqueous solution with total organic residues less than 10 percent

Disposal Method: H01 Tons: 0.4

Facility County: San Bernardino

Year: 2002

Gepaid: CAL000058170

Contact: SUSAN M FERGUSON/VP

Telephone: 9097939459 Mailing Name: Not reported

Mailing Address: 1631 W RDLANDS BLVD
Mailing City, St, Zip: REDLANDS, CA 923730000

Gen County: San Bernardino
TSD EPA ID: Not reported
TSD County: San Bernardino

Waste Category: Aqueous solution with total organic residues less than 10 percent

Disposal Method: H01 Tons: 0.25

Facility County: Not reported

Year: 2001

Gepaid: CAL000058170

Contact: SUSAN M FERGUSON/VP

Telephone: 9097939459 Mailing Name: Not reported

Mailing Address: 1631 W RDLANDS BLVD
Mailing City, St, Zip: REDLANDS, CA 923730000

GOODYEAR TIRE CENTER (Continued)

S100936224

Gen County: San Bernardino
TSD EPA ID: Not reported
TSD County: Los Angeles

Waste Category: Oil/water separation sludge

Disposal Method: R01
Tons: 0.08
Facility County: Not reported

Year: 2000

Gepaid: CAL000058170
Contact: JAMES A FERGUSON

Telephone: 9094221888 Mailing Name: Not reported

Mailing Address: 1350 E WASHINGTON ST Mailing City,St,Zip: COLTON, CA 923244601

Gen County: San Bernardino TSD EPA ID: CAT000613927 TSD County: San Bernardino

Waste Category: Aqueous solution with total organic residues less than 10 percent

Disposal Method: H01 Tons: .0875

Facility County: San Bernardino

Year: 1994

Gepaid: CAL000058170 Contact: JAMES A FERGUSON

Telephone: 9094221888 Mailing Name: Not reported

Mailing Address: 1350 E WASHINGTON ST Mailing City, St, Zip: COLTON, CA 923244601

Gen County: San Bernardino TSD EPA ID: CAT080025711 TSD County: San Bernardino

Waste Category: Unspecified aqueous solution

Disposal Method: R01 Tons: .6880

Facility County: San Bernardino

Click this hyperlink while viewing on your computer to access 1 additional CA_HAZNET: record(s) in the EDR Site Report.

37 RIVERSIDE HIGHLAND WATER CO. 1450 E WASHINGTON ST COLTON, CA 92324

LUST S109285136 N/A

LUST:

Region: STATE
Global Id: T0607100115
Latitude: 34.047874
Longitude: -117.302631
Case Type: LUST Cleanup Site
Status: Completed - Case Closed

Status Date: 08/06/1990

Lead Agency: SAN BERNARDINO COUNTY LOP

Case Worker: CR2

Local Agency: SAN BERNARDINO COUNTY LOP

RB Case Number: 083601051T LOC Case Number: 87011

RIVERSIDE HIGHLAND WATER CO. (Continued)

S109285136

File Location: Local Agency
Potential Media Affect: Soil
Potential Contaminants of Concern: Gasoline
Site History: Not reported

Click here to access the California GeoTracker records for this facility:

LUST:

Global Id: T0607100115

Contact Type: Local Agency Caseworker Contact Name: CATHERINE RICHARDS

Organization Name: SAN BERNARDINO COUNTY LOP

Address: 620 SOUTH E STREET
City: SAN BERNARDINO
Email: crichards@sbcfire.org

Phone Number: 9093868419

Global Id: T0607100115

Contact Type: Regional Board Caseworker

Contact Name: ROSE SCOTT

Organization Name: SANTA ANA RWQCB (REGION 8)
Address: 3737 MAIN STREET, SUITE 500

City: RIVERSIDE

Email: rscott@waterboards.ca.gov

Phone Number: 9513206375

LUST:

 Global Id:
 T0607100115

 Action Type:
 Other

 Date:
 01/01/1950

 Action:
 Leak Reported

 Global Id:
 T0607100115

 Action Type:
 Other

 Date:
 01/01/1950

 Action:
 Leak Discovery

 Global Id:
 T0607100115

 Action Type:
 REMEDIATION

 Date:
 01/01/1950

Action: Excavate and Dispose

37 RIVERSIDE HIGHLAND WATER 1450 WASHINGTON COLTON, CA 92324 HIST CORTESE \$102435902 LUST N/A San Bern. Co. Permit

CORTESE:

Region: CORTESE
Facility County Code: 36
Reg By: LTNKA
Reg Id: 083601051T

LUST REG 8:

Region: 8

County: San Bernardino Regional Board: Santa Ana Region

RIVERSIDE HIGHLAND WATER (Continued)

S102435902

Facility Status: Case Closed
Case Number: 083601051T
Local Case Num: 87011
Case Type: Soil only
Substance: Gasoline
Qty Leaked: Not reported

Abate Method: Excavate and Dispose - remove contaminated soil and dispose in

approved site Cross Street: SANTA ANTONIO Not reported Enf Type: Funding: Not reported How Discovered: Not reported How Stopped: Not reported Leak Cause: Not reported Leak Source: Not reported Global ID: T0607100115 How Stopped Date: Not reported Enter Date: 10/27/1988 Review Date: Not reported Prelim Assess: Not reported Discover Date: 10/6/1988 **Enforcement Date:** Not reported Close Date: 8/6/1990 Workplan: Not reported Pollution Char: 10/18/1988 Remed Plan: Not reported Remed Action: Not reported Monitoring: Not reported Enter Date: 10/27/1988 GW Qualifies: Not reported Soil Qualifies: Not reported Operator: Not reported **Facility Contact:** Not reported Interim: Not reported

Oversite Program: LUST
Latitude: 34.0485227
Longitude: -117.3028573
MTBE Date: Not reported
Max MTBE GW: Not reported
MTBE Concentration: 0
Max MTBE Soil: Not reported

MAX MITBE Soil. Not reported

MTBE Fuel:

MTBE Tested: Site NOT Tested for MTBE.Includes Unknown and Not Analyzed.

MTBE Class: *

Staff: RS Staff Initials: CR2

Lead Agency: Local Agency
Local Agency: 36000L

Hydr Basin #: UPPER SANTA ANA VALL

Beneficial: Not reported
Priority: Not reported
Cleanup Fund Id: Not reported
Work Suspended: Not reported
Summary: Not reported

San Bern. Co. Permit:

Region: SAN BERNARDINO

RIVERSIDE HIGHLAND WATER (Continued)

S102435902

Facility ID: FA0005745

Owner: RIVERSIDE HIGHLAND WATER CO

Permit Number: PT0004542

Permit Category: HAZMAT HANDLER 0-10 EMPLOYEES

Facility Status: INACTIVE

Expiration Date: 2010-09-30 00:00:00

Region: SAN BERNARDINO

Facility ID: FA0005745

Owner: RIVERSIDE HIGHLAND WATER CO

Permit Number: PT0004543

Permit Category: LIMITED QUANTITY GENERATOR

Facility Status: INACTIVE

Expiration Date: 2010-09-30 00:00:00

Region: SAN BERNARDINO

Facility ID: FA0005745

Owner: RIVERSIDE HIGHLAND WATER CO

Permit Number: PT0004541

Permit Category: CALARP FACILITY PERMIT

Facility Status: INACTIVE

Expiration Date: 2009-09-30 00:00:00

Region: SAN BERNARDINO

Facility ID: FA0005745

Owner: RIVERSIDE HIGHLAND WATER CO

Permit Number: PT0013434
Permit Category: EPCRA FACILITY
Facility Status: INACTIVE

Expiration Date: 2009-09-30 00:00:00

Region: SAN BERNARDINO

Facility ID: FA0005745

Owner: RIVERSIDE HIGHLAND WATER CO

Permit Number: PT0015428

Permit Category: RISK MANAGEMENT PLAN - LEVEL II

Facility Status: INACTIVE

Expiration Date: 2009-09-30 00:00:00

Region: SAN BERNARDINO

Facility ID: FA0005745

Owner: RIVERSIDE HIGHLAND WATER CO

Permit Number: PT0018961

Permit Category: CALARP STATE FEE

Facility Status: INACTIVE

Expiration Date: 2008-09-30 00:00:00

Region: SAN BERNARDINO

Facility ID: FA0005745

Owner: RIVERSIDE HIGHLAND WATER CO

Permit Number: PT0018963

Permit Category: RISK MANAGEMENT PLAN - LEVEL II

Facility Status: INACTIVE

Expiration Date: 2008-09-30 00:00:00

Region: SAN BERNARDINO

Facility ID: FA0005745

RIVERSIDE HIGHLAND WATER (Continued)

S102435902

San Bern. Co. Permit S109598411

N/A

Owner: RIVERSIDE HIGHLAND WATER CO

Permit Number: PT0018962

Permit Category: UW HANDLER (WITH ANOTHER CUPA PERMIT)

Facility Status: INACTIVE

Expiration Date: 2007-09-30 00:00:00

38 ARBY'S San Bern. Co. Permit S109598393

1320 E WASHINGTON N/A

COLTON, CA 92324

San Bern. Co. Permit:

Region: SAN BERNARDINO

Facility ID: FA0012522

Owner: ARBY'S RESTAURANT GROUP, INC

Permit Number: PT0021917

Permit Category: BULK CO2 AT RETAIL FOOD FACILITIES

Facility Status: ACTIVE

Expiration Date: 2010-05-31 00:00:00

38 BAKER'S DRIVE THRU #105

1310 E WASHINGTON COLTON, CA 92324

San Bern. Co. Permit:

Region: SAN BERNARDINO

Facility ID: FA0012321

Owner: BAKER'S BURGERS INC

Permit Number: PT0021848

Permit Category: BULK CO2 AT RETAIL FOOD FACILITIES

Facility Status: ACTIVE

Expiration Date: 2010-05-31 00:00:00

39 MCCLEANERS RCRA-SQG 1000279683 1000 E WASHINGTON ST FINDS CAD982471237

COLTON, CA 92324 DRYCLEANERS
San Bern. Co. Permit
HAZNET
EMI

RCRA-SQG:

Date form received by agency: 11/17/1988
Facility name: MCCLEANERS

Facility address: 1000 E WASHINGTON ST

COLTON, CA 92324

EPA ID: CAD982471237
Mailing address: E WASHINGTON ST
COLTON, CA 92324

Contact: ENVIRONMENTAL MANAGER
Contact address: 1000 E WASHINGTON ST
COLTON, CA 92324

Contact country: US

Contact telephone: (714) 825-3322 Contact email: Not reported

EPA Region: 09

Classification: Small Small Quantity Generator

MCCLEANERS (Continued)

1000279683

Description: Handler: generates more than 100 and less than 1000 kg of hazardous

waste during any calendar month and accumulates less than 6000 kg of hazardous waste at any time; or generates 100 kg or less of hazardous waste during any calendar month, and accumulates more than 1000 kg of

hazardous waste at any time

Owner/Operator Summary:

Owner/operator name: MCFAM CORPORATION

Owner/operator address: NOT REQUIRED

NOT REQUIRED, ME 99999

Owner/operator country:
Owner/operator telephone:
Legal status:
Owner/Operator Type:
Owner/Op start date:
Owner/Op end date:
Not reported
Not reported
Not reported

Owner/operator name: NOT REQUIRED Owner/operator address: NOT REQUIRED

NOT REQUIRED, ME 99999

Owner/operator country:

Owner/operator telephone:

Legal status:

Owner/Operator Type:

Owner/Op start date:

Owner/Op end date:

Not reported

Not reported

Handler Activities Summary:

U.S. importer of hazardous waste: Nο Mixed waste (haz. and radioactive): No Recycler of hazardous waste: No Transporter of hazardous waste: No Treater, storer or disposer of HW: No Underground injection activity: Nο On-site burner exemption: No Furnace exemption: No Used oil fuel burner: No Used oil processor: No User oil refiner: Nο Used oil fuel marketer to burner: No Used oil Specification marketer: No Used oil transfer facility: No Used oil transporter: No

Violation Status: No violations found

FINDS:

Registry ID: 110002819898

Environmental Interest/Information System

RCRAInfo is a national information system that supports the Resource Conservation and Recovery Act (RCRA) program through the tracking of events and activities related to facilities that generate, transport, and treat, store, or dispose of hazardous waste. RCRAInfo allows RCRA program staff to track the notification, permit, compliance, and corrective action activities required under RCRA.

MCCLEANERS (Continued)

1000279683

DRYCLEANERS:

EPA Id: CAL000258120

NAICS Code: 81232

NAICS Description: Drycleaning and Laundry Services (except Coin-Operated)

SIC Code: 7211

SIC Description: Power Laundries, Family and Commercial

Create Date: 08/22/2002
Facility Active: Yes
Inactive Date: Not reported

Inactive Date: Not reported Facility Addr2: Not reported Mailing Name: Not reported

Mailing Address: 1000 E WASHINGTON ST STE D

Mailing Address 2: Not reported

Mailing State: CA

Mailing Zip: 923240000

Owner Name: DUNG NGUYEN MCCLEANERS
Owner Address: DUNG NGUYEN MCCLEANERS
1000 E WASHINGTON ST ste D

Owner Address 2: Not reported
Owner Telephone: 9098253322
Contact Name: DUNG NGUYEN

Contact Address: 1000 E WASHINGTON ST STE D

Contact Address 2: Not reported Contact Telephone: 9098253322

EPA Id: CAD982471237

NAICS Code: 81232

NAICS Description: Drycleaning and Laundry Services (except Coin-Operated)

SIC Code: 7211

SIC Description: Power Laundries, Family and Commercial

Create Date: 06/15/1989
Facility Active: No

Inactive Date: 08/22/2002
Facility Addr2: Not reported
Mailing Name: Not reported

Mailing Address: 1000 E WASHINGTON ST #D

Mailing Address 2: Not reported

Mailing State: CA

Mailing Zip: 923240000 Owner Name: CHONG HO CHUN

Owner Address: 1000 E WASHINGTON ST #D

Owner Address 2: Not reported Owner Telephone: 9098253322

Contact Name: CHONG HO CHUN/OWNER
Contact Address: 1000 E WASHINGTON ST #D

Contact Address 2: Not reported Contact Telephone: 9098253322

San Bern. Co. Permit:

Region: SAN BERNARDINO
Facility ID: FA0004631
Owner: NGUYEN, DUNG
Permit Number: PT0003812

Permit Category: SPECIAL GENERATOR

Facility Status: ACTIVE

Expiration Date: 2012-10-31 00:00:00

MCCLEANERS (Continued)

1000279683

Region: SAN BERNARDINO
Facility ID: FA0004631
Owner: NGUYEN, DUNG
Permit Number: PT0003811
Permit Category: SPECIAL HANDLER

Facility Status: ACTIVE

Expiration Date: 2012-10-31 00:00:00

HAZNET:

Year: 2007

Gepaid: CAL000258120
Contact: DUNG NGUYEN
Telephone: 9098253322
Mailing Name: Not reported

Mailing Address: 1000 E WASHINGTON ST STE D

Mailing City,St,Zip: COLTON, CA 92324
Gen County: San Bernardino
TSD EPA ID: NVR000076158

TSD County: 99

Waste Category: Halogenated solvents (chloroforms, methyl chloride, perchloroethylene,

etc)

Disposal Method: SOLVENTS RECOVERY

Tons: 0.45

Facility County: San Bernardino

Year: 2007

Gepaid: CAL000258120
Contact: DUNG NGUYEN
Telephone: 9098253322
Mailing Name: Not reported

Mailing Address: 1000 E WASHINGTON ST STE D

Mailing City,St,Zip: COLTON, CA 92324
Gen County: San Bernardino
TSD EPA ID: NVR000076158

TSD County: 99

Waste Category: Aqueous solution with total organic residues less than 10 percent

Disposal Method: SOLVENTS RECOVERY

Tons: Not reported Facility County: San Bernardino

Year: 2007

Gepaid: CAL000258120
Contact: DUNG NGUYEN
Telephone: 9098253322
Mailing Name: Not reported

Mailing Address: 1000 E WASHINGTON ST STE D

Mailing City,St,Zip: COLTON, CA 92324
Gen County: San Bernardino
TSD EPA ID: NVR000076158

TSD County: 99

Waste Category: Hydrocarbon solvents (benzene, hexane, Stoddard, Etc.)

Disposal Method: SOLVENTS RECOVERY

Tons: Not reported

Facility County: San Bernardino

Year: 2006

Gepaid: CAL000258120

MCCLEANERS (Continued)

1000279683

Contact: DUNG NGUYEN
Telephone: 9098253322
Mailing Name: Not reported

Mailing Address: 1000 E WASHINGTON ST STE D

Mailing City,St,Zip: COLTON, CA 92324
Gen County: San Bernardino
TSD EPA ID: NVR000076158

TSD County: 99

Waste Category: Aqueous solution with total organic residues less than 10 percent

Disposal Method: H02

Tons: Not reported Facility County: San Bernardino

Year: 2005

Gepaid: CAL000258120
Contact: DUNG NGUYEN
Telephone: 9098253322
Mailing Name: Not reported

Mailing Address: 1000 E WASHINGTON ST
Mailing City,St,Zip: COLTON, CA 92324
Gen County: San Bernardino
TSD EPA ID: NVR000076158

TSD County: 99

Waste Category: Not reported

Disposal Method: R01

Tons: Not reported Facility County: Not reported

Click this hyperlink while viewing on your computer to access 8 additional CA_HAZNET: record(s) in the EDR Site Report.

EMI:

 Year:
 1987

 County Code:
 36

 Air Basin:
 SC

 Facility ID:
 53433

 Air District Name:
 SC

 SIC Code:
 7216

Air District Name: SOUTH COAST AQMD

Community Health Air Pollution Info System: Not reported Consolidated Emission Reporting Rule: Not reported

Total Organic Hydrocarbon Gases Tons/Yr: 2
Reactive Organic Gases Tons/Yr: 0
Carbon Monoxide Emissions Tons/Yr: 0
NOX - Oxides of Nitrogen Tons/Yr: 0
SOX - Oxides of Sulphur Tons/Yr: 0
Particulate Matter Tons/Yr: 0
Part. Matter 10 Micrometers & Smllr Tons/Yr: 0

 Year:
 1990

 County Code:
 36

 Air Basin:
 SC

 Facility ID:
 53433

 Air District Name:
 SC

 SIC Code:
 7216

Air District Name: SOUTH COAST AQMD

Community Health Air Pollution Info System: Not reported

MCCLEANERS (Continued) 1000279683

Consolidated Emission Reporting Rule: Not reported

Total Organic Hydrocarbon Gases Tons/Yr: 2
Reactive Organic Gases Tons/Yr: 0
Carbon Monoxide Emissions Tons/Yr: 0
NOX - Oxides of Nitrogen Tons/Yr: 0
SOX - Oxides of Sulphur Tons/Yr: 0
Particulate Matter Tons/Yr: 0
Part. Matter 10 Micrometers & Smllr Tons/Yr: 0

39 DEL TACO #761 San Bern. Co. Permit

1010 E WASHINGTON COLTON, CA 92324

San Bern. Co. Permit:

Region: SAN BERNARDINO
Facility ID: FA0012555
Owner: DEL TACO INC
Permit Number: PT0021956

Permit Category: BULK CO2 AT RETAIL FOOD FACILITIES

Facility Status: ACTIVE

Expiration Date: 2010-05-31 00:00:00

39 ALTMANS WINNEBAGO 1313 RV CENTER DR COLTON, CA 92324

San Bern. Co. Permit:

Region: SAN BERNARDINO

Facility ID: FA0000872

Owner: ALTMANSHOFER, MARLA

Permit Number: PT0008459

Permit Category: SPECIAL HANDLER

Facility Status: INACTIVE

Expiration Date: 2005-09-30 00:00:00

Region: SAN BERNARDINO

Facility ID: FA0000872

Owner: ALTMANSHOFER, MARLA

Permit Number: PT0008460

Permit Category: SPECIAL GENERATOR

Facility Status: INACTIVE

Expiration Date: 2005-09-30 00:00:00

HAZNET:

Year: 2004

Gepaid: CAL000125862 Contact: RICHARD JACOBSON

Telephone: 9094220311 Mailing Name: Not reported

Mailing Address: 1201 BALDWIN PARK BLVD
Mailing City,St,Zip: BALDWIN PARK, CA 917065877

Gen County: San Bernardino
TSD EPA ID: CAT000613893
TSD County: Los Angeles

Waste Category: Oxygenated solvents (acetone, butanol, ethyl acetate, etc.)

Disposal Method: H01

S109849278

S102681276

N/A

N/A

San Bern. Co. Permit

HAZNET

ALTMANS WINNEBAGO (Continued)

S102681276

Tons: 0.13

Facility County: Not reported

Year: 1997

Gepaid: CAL000125862
Contact: DAVE ALTMAN
Telephone: 8189676783
Mailing Name: Not reported

Mailing Address: 1201 BALDWIN PARK BLVD
Mailing City,St,Zip: BALDWIN PARK, CA 917065877

Gen County: San Bernardino
TSD EPA ID: CAD089446710
TSD County: Los Angeles

Waste Category: Aqueous solution with total organic residues 10 percent or more

Disposal Method: H01 Tons: .2293

Facility County: San Bernardino

40 DAVE ALTMANS RV CENTER INC 1030 E WASHINGTON ST COLTON, CA 92324

San Bern. Co. Permit S107448006 HAZNET N/A

San Bern. Co. Permit:

Region: SAN BERNARDINO

Facility ID: FA0010076

Owner: ALTMANSHOFER, MARLA

Permit Number: PT0017226

Permit Category: SPECIAL GENERATOR

Facility Status: INACTIVE

Expiration Date: 2010-09-30 00:00:00

Region: SAN BERNARDINO

Facility ID: FA0010076

Owner: ALTMANSHOFER, MARLA

Permit Number: PT0017225

Permit Category: SPECIAL HANDLER

Facility Status: INACTIVE

Expiration Date: 2010-09-30 00:00:00

HAZNET:

Year: 2010

Gepaid: CAL000298870
Contact: MICHAEL BURKE
Telephone: 9094220311
Mailing Name: Not reported

Mailing Address: 1312 RV CENTER DR
Mailing City,St,Zip: COLTON, CA 923244314

Gen County: Not reported
TSD EPA ID: CAT000613893
TSD County: Not reported

Waste Category: Oxygenated solvents (acetone, butanol, ethyl acetate, etc.)

Disposal Method: STORAGE, BULKING, AND/OR TRANSFER OFF SITE--NO TREATMENT/REOVERY

(H010-H129) OR (H131-H135)

Tons: 0.05

Facility County: San Bernardino

Year: 2010

DAVE ALTMANS RV CENTER INC (Continued)

S107448006

Gepaid: CAL000298870
Contact: MICHAEL BURKE
Telephone: 9094220311
Mailing Name: Not reported

Mailing Address: 1312 RV CENTER DR
Mailing City, St, Zip: COLTON, CA 923244314

Gen County: Not reported
TSD EPA ID: NVT330010000
TSD County: Not reported
Waste Category: Other organic solids

Disposal Method: LANDFILL OR SURFACE IMPOUNDMENT THAT WILL BE CLOSED AS LANDFILL(TO

INCLUDE ON-SITE TREATMENT AND/OR STABILIZATION)

Tons: 0.075

Facility County: San Bernardino

Year: 2010

Gepaid: CAL000298870
Contact: MICHAEL BURKE
Telephone: 9094220311
Mailing Name: Not reported

Mailing Address: 1312 RV CENTER DR
Mailing City,St,Zip: COLTON, CA 923244314

Gen County: Not reported
TSD EPA ID: NVT330010000
TSD County: Not reported
Waste Category: Latex waste

Disposal Method: OTHER RECOVERY OF RECLAMATION FOR REUSE INCLUDING ACID REGENERATION,

ORGANICS RECOVERY ECT

Tons: 0.025

Facility County: San Bernardino

Year: 2010

Gepaid: CAL000298870
Contact: MICHAEL BURKE
Telephone: 9094220311
Mailing Name: Not reported

Mailing Address: 1312 RV CENTER DR
Mailing City,St,Zip: COLTON, CA 923244314

Gen County: Not reported
TSD EPA ID: TXD077603371
TSD County: Not reported

Waste Category: Other organic solids

Disposal Method: FUEL BLENDING PRIOR TO ENERGY RECOVERY AT ANOTHER SITE

Tons: 0.0375 Facility County: San Bernardino

Year: 2010

Gepaid: CAL000298870
Contact: MICHAEL BURKE
Telephone: 9094220311
Mailing Name: Not reported

Mailing Address: 1312 RV CENTER DR
Mailing City, St, Zip: COLTON, CA 923244314

Gen County: Not reported
TSD EPA ID: TXD077603371
TSD County: Not reported
Waste Category: Adhesives

DAVE ALTMANS RV CENTER INC (Continued)

S107448006

Disposal Method: FUEL BLENDING PRIOR TO ENERGY RECOVERY AT ANOTHER SITE

Tons: 0.125

Facility County: San Bernardino

> Click this hyperlink while viewing on your computer to access 8 additional CA_HAZNET: record(s) in the EDR Site Report.

ARROWBACK MEDICAL GROUP, INC. 41 900 E WASHINGTON ST STE 100 COLTON, CA 92324

San Bern. Co. Permit S110496925

N/A

San Bern. Co. Permit:

SAN BERNARDINO Region: Facility ID: FA0000316 WOOD, DAVID L. Owner: Permit Number: PT0009768

Permit Category: LIMITED QUANTITY GENERATOR

Facility Status: ACTIVE

Expiration Date: 2010-11-30 00:00:00

U.S. HEALTHWORKS MED. GRP 41 **850 E WASHINGTON ST COLTON, CA 92324**

San Bern. Co. Permit \$104771495

N/A

S104765524

N/A

San Bern. Co. Permit:

Region: SAN BERNARDINO

Facility ID: FA0006851

Owner: U.S. HEALTHWORKS MED. GRP

Permit Number: PT0007425

Permit Category: LIMITED QUANTITY GENERATOR

Facility Status: ACTIVE

Expiration Date: 2011-11-30 00:00:00

San Bern. Co. Permit

COOLEY PLAZA FAM DENTAL C 43 2049 E WASHINGTON ST 2-F **COLTON, CA 92324**

San Bern. Co. Permit:

SAN BERNARDINO Region:

Facility ID: FA0002495

Owner: COOLEY PLAZA FAM DENTAL C

Permit Number: PT0007024

Permit Category: LIMITED QUANTITY GENERATOR

Facility Status: ACTIVE

Expiration Date: 2012-04-30 00:00:00

43 **DUNN-EDWARDS CORPORATION #18 1211 E WASHINGTON ST** COLTON, CA 92324

San Bern. Co. Permit S102038793 N/A

San Bern, Co. Permit:

Region: SAN BERNARDINO

Facility ID: FA0002805

DUNN EDWARDS CORP #59 Owner:

Permit Number: PT0004877

Permit Category: GENERATOR - 11-25 EMPLOYEES

Facility Status: ACTIVE

Expiration Date: 2012-05-31 00:00:00

Region: SAN BERNARDINO

Facility ID: FA0002805

DUNN EDWARDS CORP #59 Owner:

Permit Number: PT0004876

Permit Category: HAZMAT HANDLER 11-25 EMPLOYEES (W/GEN PRMT)

Facility Status: **ACTIVE**

Expiration Date: 2012-05-31 00:00:00

43 **5 POINT AUTO SERVICE**

LUST S104772631 **1221 WASHINGTON ST** San Bern. Co. Permit N/A COLTON, CA 92324

LUST:

Region: STATE Global Id: T0607100541 Latitude: 34.04775 Longitude: -117.3061

Case Type: **LUST Cleanup Site** Status: Completed - Case Closed

Status Date: 10/10/2002

SAN BERNARDINO COUNTY LOP Lead Agency:

Case Worker: BM7 Local Agency: Not reported RB Case Number: 083603373T LOC Case Number: 99017 File Location: Local Agency

Aquifer used for drinking water supply, Soil Potential Media Affect:

Potential Contaminants of Concern: Gasoline Not reported Site History:

Click here to access the California GeoTracker records for this facility:

LUST:

Global Id: T0607100541

Contact Type: Regional Board Caseworker Contact Name: TOM E. MBEKE-EKANEM Organization Name: SANTA ANA RWQCB (REGION 8) Address: 3737 MAIN STREET, SUITE 500

City: **RIVERSIDE**

tmbeke-ekanem@waterboards.ca.gov Email:

Phone Number: 9513202007

LUST:

Global Id: T0607100541 Action Type: **ENFORCEMENT** Date: 02/02/1999

Action: Notice of Responsibility

5 POINT AUTO SERVICE (Continued)

S104772631

 Global Id:
 T0607100541

 Action Type:
 Other

 Date:
 01/01/1950

 Action:
 Leak Stopped

 Global Id:
 T0607100541

 Action Type:
 Other

 Date:
 01/01/1950

 Action:
 Leak Reported

 Global Id:
 T0607100541

 Action Type:
 REMEDIATION

 Date:
 01/01/1950

Action: Excavate and Dispose

 Global Id:
 T0607100541

 Action Type:
 Other

 Date:
 01/01/1950

 Action:
 Leak Discovery

 Global Id:
 T0607100541

 Action Type:
 ENFORCEMENT

 Date:
 10/10/2002

Action: Closure/No Further Action Letter

San Bern. Co. Permit:

Region: SAN BERNARDINO

Facility ID: FA0007426

Owner: KYABABCHIAN, PETROS

Permit Number: PT0002231

Permit Category: HAZMAT HANDLER 0-10 EMPLOYEES

Facility Status: ACTIVE

Expiration Date: 2012-10-31 00:00:00

Region: SAN BERNARDINO

Facility ID: FA0007426

Owner: KYABABCHIAN, PETROS

Permit Number: PT0002232

Permit Category: SPECIAL GENERATOR

Facility Status: ACTIVE

Expiration Date: 2012-10-31 00:00:00

Region: SAN BERNARDINO

Facility ID: FA0007426

Owner: KYABABCHIAN, PETROS

Permit Number: PT0012137

Permit Category: UST OWNERSHIP/OPERATING PERMIT (PER UST)

Facility Status: ACTIVE

Expiration Date: 2012-10-31 00:00:00

Region: SAN BERNARDINO

Facility ID: FA0007426

Owner: KYABABCHIAN, PETROS

Permit Number: PT0012138

Permit Category: UST OWNERSHIP/OPERATING PERMIT (PER UST)

Facility Status: ACTIVE

5 POINT AUTO SERVICE (Continued)

S104772631

U003784725

N/A

UST

Expiration Date: 2012-10-31 00:00:00

Region: SAN BERNARDINO

Facility ID: FA0007426

Owner: KYABABCHIAN, PETROS

Permit Number: PT0012139

Permit Category: UST OWNERSHIP/OPERATING PERMIT (PER UST)

Facility Status: ACTIVE

Expiration Date: 2012-10-31 00:00:00

43 5 POINT AUTO SERVICE 1221 E WASHINGTON ST COLTON, CA 92324

UST:

Facility ID: 14632 Latitude: 34.04725 Longitude: -117.30663

43 CARS 101 HIST CORTESE \$104890632 1221 LUST N/A

ANAHEIM, CA 92801

CORTESE:

Region: CORTESE
Facility County Code: 30
Reg By: LTNKA
Reg Id: 083003257T

LUST REG 8:

Region: 8
County: San Bernardino

Regional Board: Santa Ana Region Facility Status: Case Closed Case Number: 083603373T Local Case Num: 99017 Case Type: A. S Substance: Gasoline Qty Leaked: Not reported Abate Method: Not reported Cross Street: Not reported Enf Type: **CLOS** Funding: Not reported How Discovered: Tank Closure How Stopped: Not reported Leak Cause: UNK Leak Source: UNK

Global ID: T0607100541 How Stopped Date: 12/4/1998 Enter Date: 3/19/1999 Review Date: 12/4/1998 Prelim Assess: Not reported Discover Date: 12/4/1998 Not reported **Enforcement Date:** Close Date: 10/10/2002 Workplan: 2/2/1999

CARS 101 (Continued) \$104890632

Pollution Char: 2/15/1999
Remed Plan: Not reported
Remed Action: Not reported
Monitoring: Not reported
Enter Date: 3/19/1999
GW Qualifies: ND

Soil Qualifies: Not reported Operator: Not reported Facility Contact: Not reported Not reported Interim: Oversite Program: LUST Latitude: 34.0475527 Longitude: -117.3068085 MTBE Date: 1/8/2002 Max MTBE GW: 0

MTBE Concentration: 0
Max MTBE Soil: Not reported

MTBE Fuel:

MTBE Tested: MTBE Detected. Site tested for MTBE & MTBE detected

MTBE Class: *
Staff: TME
Staff Initials: BM7

Lead Agency: Local Agency
Local Agency: 36000L

Hydr Basin #: UPPER SANTA ANA VALL

Beneficial: MUN
Priority: Not reported
Cleanup Fund Id: Not reported
Work Suspended: Not reported
Summary: Not reported

43 TOM PREWITT CHEVRON #3537 1241 E WASHINGTON ST COLTON, CA 92324

UST:

Facility ID: 14834 Latitude: 34.04726 Longitude: -117.30634

43 TOM PREWITT CHEVRON #3537 1241 E WASHINGTON COLTON, CA 92324

San Bern. Co. Permit:

Region: SAN BERNARDINO

Facility ID: FA0006705

Owner: CHEVRON PRODUCTS CO

Permit Number: PT0002923

Permit Category: SPECIAL GENERATOR

Facility Status: INACTIVE

Expiration Date: 2006-07-31 00:00:00

Region: SAN BERNARDINO

Facility ID: FA0006705

Owner: CHEVRON PRODUCTS CO

San Bern. Co. Permit S104771147

UST

U003942037

N/A

N/A

TOM PREWITT CHEVRON #3537 (Continued)

S104771147

Permit Number: PT0002922

Permit Category: SPECIAL HANDLER

Facility Status: INACTIVE

Expiration Date: 2006-07-31 00:00:00

Region: SAN BERNARDINO

Facility ID: FA0006705

Owner: CHEVRON PRODUCTS CO

Permit Number: PT0011454

Permit Category: UST OWNERSHIP/OPERATING PERMIT (PER UST)

Facility Status: INACTIVE

Expiration Date: 2004-07-31 00:00:00

Region: SAN BERNARDINO

Facility ID: FA0006705

Owner: CHEVRON PRODUCTS CO

Permit Number: PT0011455

Permit Category: UST OWNERSHIP/OPERATING PERMIT (PER UST)

Facility Status: INACTIVE

Expiration Date: 2004-07-31 00:00:00

Region: SAN BERNARDINO

Facility ID: FA0006705

Owner: CHEVRON PRODUCTS CO

Permit Number: PT0011456

Permit Category: UST OWNERSHIP/OPERATING PERMIT (PER UST)

Facility Status: INACTIVE

Expiration Date: 2004-07-31 00:00:00

Region: SAN BERNARDINO

Facility ID: FA0006705

Owner: CHEVRON PRODUCTS CO

Permit Number: PT0011457

Permit Category: UST OWNERSHIP/OPERATING PERMIT (PER UST)

Facility Status: INACTIVE

Expiration Date: 2004-07-31 00:00:00

43 CHEVRON 93537 1241 E WASHINGTON AVE.

RCRA-SQG 1005904423 FINDS CAR000122507

COLTON, CA 92324 RCRA-SQG:

> Date form received by agency: 02/24/2004 Facility name: CHEVRON 93537

Facility address: 1241 E WASHINGTON AVE.

COLTON, CA 92324

EPA ID: CAR000122507 Mailing address: PO BOX 6004

SAN RAMON, CA 94583

Contact: KATHY L NORRIS
Contact address: Not reported
Not reported

Contact country: Not reported
Contact telephone: (925) 842-5931

Contact email: KNORRIS@CHEVRONTEXACO.COM

EPA Region: 09

Classification: Small Small Quantity Generator

Description: Handler: generates more than 100 and less than 1000 kg of hazardous

CHEVRON 93537 (Continued)

1005904423

waste during any calendar month and accumulates less than 6000 kg of hazardous waste at any time; or generates 100 kg or less of hazardous waste during any calendar month, and accumulates more than 1000 kg of hazardous waste at any time

Owner/Operator Summary:

Owner/operator name: CHEVRON PRODUCTS CO

Owner/operator address: P O BOX 6004

SAN RAMON, CA 94583

Owner/operator country: Not reported
Owner/operator telephone: (925) 842-5931

Legal status: Private
Owner/Operator Type: Owner
Owner/Op start date: Not reported
Owner/Op end date: Not reported

Owner/operator name: CHEVRON PRODUCTS CO.

Owner/operator address: PO BOX 6004

SAN RAMON, CA 94583

Owner/operator country: US

Owner/operator telephone: Not reported Legal status: Private Owner/Operator Type: Owner Owner/Op start date: 12/01/1977 Owner/Op end date: Not reported

Owner/operator name: CHEVRON PRODUCTS CO.

Owner/operator address: Not reported Not reported Owner/operator country: US

Owner/operator telephone: Not reported Legal status: Private Owner/Operator Type: Operator Owner/Op start date: 12/01/1977 Owner/Op end date: Not reported

Handler Activities Summary:

U.S. importer of hazardous waste: No Mixed waste (haz. and radioactive): No Recycler of hazardous waste: No Transporter of hazardous waste: No Treater, storer or disposer of HW: No Underground injection activity: No On-site burner exemption: Nο Furnace exemption: No Used oil fuel burner: No Used oil processor: No User oil refiner: No Used oil fuel marketer to burner: No Used oil Specification marketer: No Used oil transfer facility: No Used oil transporter: No

Historical Generators:

Date form received by agency: 02/24/2004 Facility name: CHEVRON 93537

CHEVRON 93537 (Continued)

1005904423

Classification: Large Quantity Generator

Date form received by agency: 05/16/2002 Facility name: CHEVRON 93537

Site name: CHEVRON STATION NO 93537 Classification: Small Quantity Generator

Hazardous Waste Summary:

Waste code: D001

Waste name: IGNITABLE HAZARDOUS WASTES ARE THOSE WASTES WHICH HAVE A FLASHPOINT OF

LESS THAN 140 DEGREES FAHRENHEIT AS DETERMINED BY A PENSKY-MARTENS CLOSED CUP FLASH POINT TESTER. ANOTHER METHOD OF DETERMINING THE FLASH POINT OF A WASTE IS TO REVIEW THE MATERIAL SAFETY DATA SHEET, WHICH CAN BE OBTAINED FROM THE MANUFACTURER OR DISTRIBUTOR OF THE MATERIAL. LACQUER THINNER IS AN EXAMPLE OF A COMMONLY USED SOLVENT

WHICH WOULD BE CONSIDERED AS IGNITABLE HAZARDOUS WASTE.

Waste code: D018
Waste name: BENZENE

Waste code: D001

Waste name: IGNITABLE HAZARDOUS WASTES ARE THOSE WASTES WHICH HAVE A FLASHPOINT OF

LESS THAN 140 DEGREES FAHRENHEIT AS DETERMINED BY A PENSKY-MARTENS CLOSED CUP FLASH POINT TESTER. ANOTHER METHOD OF DETERMINING THE FLASH POINT OF A WASTE IS TO REVIEW THE MATERIAL SAFETY DATA SHEET, WHICH CAN BE OBTAINED FROM THE MANUFACTURER OR DISTRIBUTOR OF THE MATERIAL. LACQUER THINNER IS AN EXAMPLE OF A COMMONLY USED SOLVENT

WHICH WOULD BE CONSIDERED AS IGNITABLE HAZARDOUS WASTE.

Waste code: D018
Waste name: BENZENE

Violation Status: No violations found

FINDS:

Registry ID: 110012539100

Environmental Interest/Information System

California Hazardous Waste Tracking System - Datamart (HWTS-DATAMART) provides California with information on hazardous waste shipments for generators, transporters, and treatment, storage, and disposal facilities.

RCRAInfo is a national information system that supports the Resource Conservation and Recovery Act (RCRA) program through the tracking of events and activities related to facilities that generate, transport, and treat, store, or dispose of hazardous waste. RCRAInfo allows RCRA program staff to track the notification, permit, compliance, and corrective action activities required under RCRA.

HAZARDOUS WASTE BIENNIAL REPORTER

43 AM PM MINI MARKET #6144 1240 E WASHINGTON ST COLTON, CA 92324 UST U003937513 San Bern. Co. Permit N/A

UST:

Facility ID: 14633 Latitude: 34.04723 Longitude: -117.30633

San Bern. Co. Permit:

Region: SAN BERNARDINO

Facility ID: FA0000884

Owner: BP WEST COAST PRODUCTS LLC

Permit Number: PT0013498

Permit Category: SPECIAL GENERATOR

Facility Status: ACTIVE

Expiration Date: 2012-10-31 00:00:00

Region: SAN BERNARDINO

Facility ID: FA0000884

Owner: BP WEST COAST PRODUCTS LLC

Permit Number: PT0002233

Permit Category: HAZMAT HANDLER 0-10 EMPLOYEES (W/GEN PRMT)

Facility Status: ACTIVE

Expiration Date: 2012-10-31 00:00:00

Region: SAN BERNARDINO

Facility ID: FA0000884

Owner: BP WEST COAST PRODUCTS LLC

Permit Number: PT0012140

Permit Category: UST OWNERSHIP/OPERATING PERMIT (PER UST)

Facility Status: ACTIVE

Expiration Date: 2012-10-31 00:00:00

Region: SAN BERNARDINO

Facility ID: FA0000884

Owner: BP WEST COAST PRODUCTS LLC

Permit Number: PT0012141

Permit Category: UST OWNERSHIP/OPERATING PERMIT (PER UST)

Facility Status: ACTIVE

Expiration Date: 2012-10-31 00:00:00

Region: SAN BERNARDINO

Facility ID: FA0000884

Owner: BP WEST COAST PRODUCTS LLC

Permit Number: PT0012142

Permit Category: UST OWNERSHIP/OPERATING PERMIT (PER UST)

Facility Status: ACTIVE

Expiration Date: 2012-10-31 00:00:00

43 ARCO #6144 LUST S103626471 1240 WASHINGTON STREET HAZNET N/A

LUST:

COLTON, CA 92324

 Region:
 STATE

 Global Id:
 T0607116745

 Latitude:
 34.047445

 Longitude:
 -117.305835

 Case Type:
 LUST Cleanup Site

 Status:
 Completed - Case Closed

Status Date: 03/25/2005

Lead Agency: SAN BERNARDINO COUNTY LOP

Case Worker: LH6

Local Agency: Not reported
RB Case Number: 083603943T
LOC Case Number: 2002014
File Location: Local Agency
Potential Media Affect: Under Investigation
Potential Contaminants of Concern: Gasoline

Click here to access the California GeoTracker records for this facility:

Not reported

LUST:

Site History:

Global Id: T0607116745

Contact Type: Regional Board Caseworker

Contact Name: VALERIE JAHN-BULL

Organization Name: SANTA ANA RWQCB (REGION 8)
Address: 3737 MAIN STREET, SUITE 500

City: RIVERSIDE

Email: vjahn-bull@waterboards.ca.gov

Phone Number: 9517824903

LUST:

 Global Id:
 T0607116745

 Action Type:
 Other

 Date:
 01/01/1950

 Action:
 Leak Stopped

 Global Id:
 T0607116745

 Action Type:
 Other

 Date:
 01/01/1950

 Action:
 Leak Reported

 Global Id:
 T0607116745

 Action Type:
 Other

 Date:
 01/01/1950

 Action:
 Leak Discovery

 Global Id:
 T0607116745

 Action Type:
 REMEDIATION

 Date:
 01/01/1950

Action: Excavate and Dispose

HAZNET:

Year: 2001

Gepaid: CAL000025122

ARCO #6144 (Continued) \$103626471

Contact: CARLOS RODRIGUEZ/ENV COMPL ADM

Telephone: 7146705402 Mailing Name: Not reported Mailing Address: PO BOX 6038

Mailing City, St, Zip: ARTESIA, CA 907026038

Gen County: San Bernardino
TSD EPA ID: Not reported
TSD County: Los Angeles

Waste Category: Aqueous solution with total organic residues less than 10 percent

Disposal Method: R01 Tons: 1.83

Facility County: Not reported

Year: 1998

Gepaid: CAL000025122

Contact: ATLANTIC RICHFIELD COMPANY

Telephone: 2134860494
Mailing Name: Not reported
Mailing Address: PO BOX 6038

Mailing City, St, Zip: ARTESIA, CA 907026038

Gen County: San Bernardino
TSD EPA ID: CAT080013352
TSD County: Los Angeles

Waste Category: Aqueous solution with total organic residues less than 10 percent

Disposal Method: R01 Tons: .4170

Facility County: San Bernardino

Year: 1994

Gepaid: CAL000025122

Contact: ATLANTIC RICHFIELD COMPANY

Telephone: 2134860494
Mailing Name: Not reported
Mailing Address: PO BOX 6038

Mailing City, St, Zip: ARTESIA, CA 907026038

Gen County: San Bernardino
TSD EPA ID: CAD028409019
TSD County: Los Angeles

Waste Category: Unspecified oil-containing waste

Disposal Method: T01 Tons: .0834

Facility County: San Bernardino

43 ARCO #6144 LUST S105693149 1240 WASHINGTON STREET N/A

COLTON, CA 92324

LUST REG 8:

Region: 8

County: San Bernardino
Regional Board: Santa Ana Region
Facility Status: Pollution Characterization

Case Number: 083603943T
Local Case Num: 2002014
Case Type: Undefined
Substance: Gasoline
Qty Leaked: Not reported
Abate Method: Not reported

ARCO #6144 (Continued) S105693149

Cross Street: Not reported Enf Type: Not reported Funding: How Discovered: OM NPP How Stopped: Leak Cause: Not reported Piping Leak Source: Global ID: T0607116745 How Stopped Date: 8/10/2000 Enter Date: Not reported Review Date: Not reported Prelim Assess: Not reported Discover Date: 8/10/2000 **Enforcement Date:** Not reported Not reported Close Date: Workplan: Not reported Pollution Char: 12/1/2002 Remed Plan: Not reported Remed Action: Not reported Monitoring: Not reported Enter Date: Not reported

BLUFF ROAD

GW Qualifies: ND

Soil Qualifies: Not reported Operator: Not reported Facility Contact: Not reported Interim: Not reported Oversite Program: LUST Latitude: Longitude: 0 MTBE Date: 7/29/2004 Max MTBE GW: MTBE Concentration:

Max MTBE Soil: Not reported

MTBE Fuel:

MTBE Tested: MTBE Detected. Site tested for MTBE & MTBE detected MTBE Class:

Staff: VJJStaff Initials: LH6

Lead Agency: Local Agency Local Agency: 36000L Hydr Basin #: Not reported Beneficial: Not reported Priority: Not reported Cleanup Fund Id: Not reported Work Suspended: Not reported

Not reported

43 **COURTYARD CLNRS BARON** 1220 E WASHINGTON NO 2 **COLTON, CA 92324**

Summary:

RCRA-SQG 1000370362 **FINDS** CAD982500332 San Bern. Co. Permit **HAZNET**

RCRA-SQG:

Date form received by agency: 03/06/1990

Facility name: COURTYARD CLNRS BARON 1220 E WASHINGTON NO 2 Facility address:

COLTON, CA 92324

EPA ID: CAD982500332

COURTYARD CLNRS BARON (Continued)

1000370362

Mailing address: E WASHINGTON NO 2

COLTON, CA 92324

Contact: ENVIRONMENTAL MANAGER
Contact address: 1220 E WASHINGTON NO 2

COLTON, CA 92324

Contact country: US

Contact telephone: (714) 824-6103 Contact email: Not reported

EPA Region: 09

Classification: Small Small Quantity Generator

Description: Handler: generates more than 100 and less than 1000 kg of hazardous

waste during any calendar month and accumulates less than 6000 kg of hazardous waste at any time; or generates 100 kg or less of hazardous waste during any calendar month, and accumulates more than 1000 kg of

hazardous waste at any time

Owner/Operator Summary:

Owner/operator name: ABEYTA TOM
Owner/operator address: NOT REQUIRED

NOT REQUIRED, ME 99999

Owner/operator country: Not reported
Owner/operator telephone: (415) 555-1212

Legal status: Private
Owner/Operator Type: Owner
Owner/Op start date: Not reported
Owner/Op end date: Not reported

Owner/operator name: NOT REQUIRED Owner/operator address: NOT REQUIRED

NOT REQUIRED, ME 99999

Not reported

Owner/operator country: Not reported
Owner/operator telephone: (415) 555-1212
Legal status: Private
Owner/Operator Type: Operator
Owner/Op start date: Not reported

Handler Activities Summary:

Owner/Op end date:

U.S. importer of hazardous waste: No Mixed waste (haz. and radioactive): No Recycler of hazardous waste: No Transporter of hazardous waste: No Treater, storer or disposer of HW: No Underground injection activity: Nο On-site burner exemption: No Furnace exemption: No Used oil fuel burner: No Used oil processor: No User oil refiner: No Used oil fuel marketer to burner: No Used oil Specification marketer: No Used oil transfer facility: No Used oil transporter: Nο

Violation Status: No violations found

COURTYARD CLNRS BARON (Continued)

1000370362

FINDS:

Registry ID: 110002833569

Environmental Interest/Information System

California Hazardous Waste Tracking System - Datamart (HWTS-DATAMART) provides California with information on hazardous waste shipments for generators, transporters, and treatment, storage, and disposal facilities.

RCRAInfo is a national information system that supports the Resource Conservation and Recovery Act (RCRA) program through the tracking of events and activities related to facilities that generate, transport, and treat, store, or dispose of hazardous waste. RCRAInfo allows RCRA program staff to track the notification, permit, compliance, and corrective action activities required under RCRA.

San Bern. Co. Permit:

Region: SAN BERNARDINO

Facility ID: FA0002523

Owner: PATEL, DHANSUKH

Permit Number: PT0007351

Permit Category: SPECIAL GENERATOR

Facility Status: INACTIVE

Expiration Date: 2005-09-30 00:00:00

Region: SAN BERNARDINO

Facility ID: FA0002523

Owner: PATEL, DHANSUKH

Permit Number: PT0007352

Permit Category: SPECIAL HANDLER

Facility Status: INACTIVE

Expiration Date: 2005-09-30 00:00:00

HAZNET:

Year: 2005

Gepaid: CAD982500332

Contact: DENNIS PATEL OWNER

Telephone: 9098246103 Mailing Name: Not reported

Mailing Address: 1220 E WASHINGTON ST STE 2A

Mailing City,St,Zip: COLTON, CA 923240000

Gen County: San Bernardino TSD EPA ID: NVR000076158

TSD County: 99

Waste Category: Halogenated solvents (chloroforms, methyl chloride, perchloroethylene,

etc)

Disposal Method: Not reported

Tons: 0.32

Facility County: Not reported

Year: 2004

Gepaid: CAD982500332

Contact: DENNIS PATEL OWNER

Telephone: 9098246103

COURTYARD CLNRS BARON (Continued)

1000370362

Mailing Name: Not reported

Mailing Address: 1220 E WASHINGTON ST STE 2A

Mailing City, St, Zip: COLTON, CA 923240000

Gen County: San Bernardino TSD EPA ID: NVR000076158

TSD County: 99

Waste Category: Halogenated solvents (chloroforms, methyl chloride, perchloroethylene,

etc)

Disposal Method: Not reported

Tons: 0.32

Facility County: Not reported

Year: 2003

Gepaid: CAD982500332

Contact: DENNIS PATEL OWNER

Telephone: 9098246103 Mailing Name: Not reported

Mailing Address: 1220 E WASHINGTON ST STE 2A

Mailing City, St, Zip: COLTON, CA 923240000

Gen County: San Bernardino
TSD EPA ID: CAD008302903
TSD County: San Bernardino

Waste Category: Halogenated solvents (chloroforms, methyl chloride, perchloroethylene,

etc)

Disposal Method: R01 Tons: 0.22

Facility County: San Bernardino

Year: 2003

Gepaid: CAD982500332

Contact: DENNIS PATEL OWNER

Telephone: 9098246103 Mailing Name: Not reported

Mailing Address: 1220 E WASHINGTON ST STE 2A

Mailing City, St, Zip: COLTON, CA 923240000

Gen County: San Bernardino
TSD EPA ID: CAD008302903
TSD County: San Bernardino

Waste Category: Halogenated solvents (chloroforms, methyl chloride, perchloroethylene,

etc) H01

Tons: 0.1 Facility County: San Bernardino

Year: 2002

Disposal Method:

Gepaid: CAD982500332

Contact: DENNIS PATEL OWNER

Telephone: 9098246103 Mailing Name: Not reported

Mailing Address: 1220 E WASHINGTON ST STE 2A

Mailing City,St,Zip: COLTON, CA 923240000

Gen County: San Bernardino
TSD EPA ID: Not reported
TSD County: Los Angeles

Waste Category: Unspecified organic liquid mixture

Disposal Method: Not reported Not reported

COURTYARD CLNRS BARON (Continued)

1000370362

Facility County: Not reported

Click this hyperlink while viewing on your computer to access 13 additional CA_HAZNET: record(s) in the EDR Site Report.

44 MIKE THOMPSON RV CENTER 902 RV CENTER DR LOTS 6789 COLTON, CA 92324 San Bern. Co. Permit S106910990 N/A

San Bern. Co. Permit:

Region: SAN BERNARDINO
Facility ID: FA0004716
Owner: DeGELAS, FRANK
Permit Number: PT0005839

Permit Category: SPECIAL HANDLER

Facility Status: INACTIVE

Expiration Date: 2003-09-30 00:00:00

Region: SAN BERNARDINO
Facility ID: FA0004716
Owner: DeGELAS, FRANK
Permit Number: PT0005840

Permit Category: SPECIAL GENERATOR

Facility Status: INACTIVE

Expiration Date: 2003-09-30 00:00:00

44 MIKE THOMPSON RV CENTER 920 RV CENTER DR STE 4 COLTON, CA 92324 San Bern. Co. Permit S106112119 N/A

San Bern. Co. Permit:

Region: SAN BERNARDINO Facility ID: FA0008001

Owner: DeGELAS, FRANK Permit Number: PT0014069

Permit Category: GENERATOR - 51-100 EMPLOYEES

Facility Status: ACTIVE

Expiration Date: 2012-02-28 00:00:00

Region: SAN BERNARDINO
Facility ID: FA0008001
Owner: DeGELAS, FRANK
Permit Number: PT0014070

Permit Category: HAZMAT HANDLER 51-100 EMPLOYEES (W/GEN PRMT)

Facility Status: ACTIVE

Expiration Date: 2012-02-28 00:00:00

44 MIKE THOMPSON'S RV SUPERSTORE 910 RV CENTER DR 4 COLTON, CA 92324 San Bern. Co. Permit

S106911223 N/A

San Bern. Co. Permit:

Region: SAN BERNARDINO
Facility ID: FA0007655
Owner: DeGELAS, FRANK
Permit Number: PT0013166
Permit Category: SPECIAL HANDLER

Facility Status: INACTIVE

Expiration Date: 2004-02-28 00:00:00

Region: SAN BERNARDINO

Facility ID: FA0007655

Owner: DeGELAS, FRANK

Permit Number: PT0013165

Permit Category: SPECIAL GENERATOR

Facility Status: INACTIVE

Expiration Date: 2004-02-28 00:00:00

44 MIKE THOMPSON REC VEH 910 SANTO ANTONIO DR 5 COLTON, CA 92324 RCRA-SQG 1000597637 FINDS CAD983616566 HAZNET

RCRA-SQG:

EPA ID:

Mailing address:

Date form received by agency: 01/23/1992

Facility name: MIKE THOMPSON REC VEH
Facility address: 910 SANTO ANTONIO DR 5
COLTON, CA 92324

CAD983616566 FIRESTONE BLVD

SANTA FE SPRINGS, CA 92632

Contact: BRUCE HUNTER
Contact address: 13940 FIRESTONE BLVD

SANTA FE SPRINGS, CA 92632

Contact country: US

Contact telephone: (714) 871-9580 Contact email: Not reported

EPA Region: 09

Classification: Small Small Quantity Generator

Description: Handler: generates more than 100 and less than 1000 kg of hazardous

waste during any calendar month and accumulates less than 6000 kg of hazardous waste at any time; or generates 100 kg or less of hazardous waste during any calendar month, and accumulates more than 1000 kg of

hazardous waste at any time

Owner/Operator Summary:

Owner/operator name: FRANK DE GELAS
Owner/operator address: 3622 VENTURE

HUNTINGTON BEACH, CA 92649

Owner/operator country: Not reported Owner/operator telephone: (714) 871-9580

Legal status: Private
Owner/Operator Type: Owner
Owner/Op start date: Not reported
Owner/Op end date: Not reported

MIKE THOMPSON REC VEH (Continued)

1000597637

Handler Activities Summary:

U.S. importer of hazardous waste: Mixed waste (haz. and radioactive): No Recycler of hazardous waste: No Transporter of hazardous waste: No Treater, storer or disposer of HW: No Underground injection activity: No On-site burner exemption: No Furnace exemption: No Used oil fuel burner: No Used oil processor: No User oil refiner: No Used oil fuel marketer to burner: No Used oil Specification marketer: No Used oil transfer facility: No Used oil transporter: No

Violation Status: No violations found

FINDS:

Registry ID: 110002867158

Environmental Interest/Information System

RCRAInfo is a national information system that supports the Resource Conservation and Recovery Act (RCRA) program through the tracking of events and activities related to facilities that generate, transport, and treat, store, or dispose of hazardous waste. RCRAInfo allows RCRA program staff to track the notification, permit, compliance, and

corrective action activities required under RCRA.

HAZNET:

2002 Year:

Gepaid: CAD983616566

Contact: SHEILA PAGE-BUSINESS MGR

Telephone: 9098243509 Mailing Name: Not reported

Mailing Address: 13940 FIRESTONE BLVD

Mailing City, St, Zip: SANTA FE SPRINGS, CA 906705808

Gen County: San Bernardino TSD EPA ID: Not reported TSD County: Los Angeles

Waste Category: Unspecified oil-containing waste

Disposal Method: R01 Tons: 0.45

Facility County: Not reported

Year: 2001

Gepaid: CAD983616566

Contact: SHEILA PAGE-BUSINESS MGR

Telephone: 9098243509 Mailing Name: Not reported

Mailing Address: 13940 FIRESTONE BLVD

Mailing City, St, Zip: SANTA FE SPRINGS, CA 906705808

Gen County: San Bernardino TSD EPA ID: Not reported

MIKE THOMPSON REC VEH (Continued)

1000597637

TSD County: San Bernardino

Waste Category: Aqueous solution with total organic residues less than 10 percent

Disposal Method: H01
Tons: 0.13
Facility County: Not reported

Year: 2000

Gepaid: CAD983616566
Contact: FRANK DEGELAS
Telephone: 7145220250
Mailing Name: Not reported

Mailing Address: 13940 FIRESTONE BLVD

Mailing City, St, Zip: SANTA FE SPRINGS, CA 906705808

Gen County: San Bernardino
TSD EPA ID: CAT000613927
TSD County: San Bernardino

Waste Category: Aqueous solution with total organic residues less than 10 percent

Disposal Method: Not reported
Tons: .1459
Facility County: San Bernardino

Year: 2000

Gepaid: CAD983616566
Contact: FRANK DEGELAS
Telephone: 7145220250
Mailing Name: Not reported

Mailing Address: 13940 FIRESTONE BLVD

Mailing City, St, Zip: SANTA FE SPRINGS, CA 906705808

Gen County: San Bernardino
TSD EPA ID: CAT000613927
TSD County: San Bernardino

Waste Category: Aqueous solution with total organic residues less than 10 percent

Disposal Method: H01 Tons: .3127

Facility County: San Bernardino

Year: 1999

Gepaid: CAD983616566
Contact: FRANK DEGELAS
Telephone: 7145220250
Mailing Name: Not reported

Mailing Address: 13940 FIRESTONE BLVD

Mailing City, St, Zip: SANTA FE SPRINGS, CA 906705808

Gen County: San Bernardino
TSD EPA ID: CAT080025711
TSD County: San Bernardino

Waste Category: Aqueous solution with total organic residues less than 10 percent

Disposal Method: H01
Tons: 0.2084
Facility County: San Bernardino

Click this hyperlink while viewing on your computer to access 8 additional CA_HAZNET: record(s) in the EDR Site Report.

47 TERRACE VIEW ELEMENTARY SCHOOL 22731 GRAND TERRACE ROAD GRAND TERRACE, CA 92313

HAZNET \$108222236 N/A

HAZNET:

Year: 2004

Gepaid: CAL000016212

Contact: E LERMA, DIR OF MAINT & OPER.

Telephone: 9098764160 Mailing Name: Not reported

Mailing Address: 1313 W VALLEY BLVD
Mailing City,St,Zip: COLTON, CA 923240000

Gen County: San Bernardino
TSD EPA ID: CAD028409019
TSD County: Los Angeles

Waste Category: Other inorganic solid waste

Disposal Method: H01 Tons: 0

Facility County: Not reported

47 TERRACE VIEW ELEMENTARY 22731 GRAND TERRACE ROAD GRAND TERRACE, CA 92313

FINDS 1008277982 N/A

FINDS:

Registry ID: 110021732650

Environmental Interest/Information System

US Geographic Names Information System (GNIS) is the official vehicle for geographic names used by the federal government and the source for applying geographic names to federal maps and other printed and electronic documents.

NCES (National Center for Education Statistics) is the primary federal entity for collecting and analyzing data related to education in the United States and other nations and the institute of education sciences.

48 CITY OF GRAND TERRACE SENIOR HOUSING 22627 GRAND TERRACE RD GRAND TERRACE, CA 92313

NPDES S109254341 San Bern. Co. Permit N/A HAZNET

NPDES:

Npdes Number: CAS000002
Facility Status: Terminated
Agency Id: Not reported
Region: 8

Regulatory Measure Id: 284301
Order No: 2009-0009-DWQ

Regulatory Measure Type:
Place Id:
Not reported
WDID:
8 36C334534
Program Type:
Construction
Adoption Date Of Regulatory Measure:
Effective Date Of Regulatory Measure:
Expiration Date Of Regulatory Measure:
Not reported
Not reported
Not reported

CITY OF GRAND TERRACE SENIOR HOUSING (Continued)

S109254341

Termination Date Of Regulatory Measure: 08/23/2010
Discharge Name: Grand Terrace City
Discharge Address: 22795 Barton Road Suite B

Discharge City: Grand Terrace
Discharge State: California
Discharge Zip: 92313

San Bern. Co. Permit:

Region: SAN BERNARDINO

Facility ID: FA0011265

Owner: B.L.H. CONSTRUCTION

Permit Number: PT0020487

Permit Category: UST OWNERSHIP/OPERATING PERMIT (PER UST)

Facility Status: INACTIVE

Expiration Date: 2008-10-31 00:00:00

HAZNET:

Year: 2007

Gepaid: CAC002622577
Contact: JAIME GARCIA
Telephone: 8186741415
Mailing Name: Not reported

Mailing Address: 15303 VENTURA BLVD STE 1100
Mailing City,St,Zip: SHERMAN OAKS, CA 91403

Gen County: San Bernardino
TSD EPA ID: CAT080013352
TSD County: Los Angeles

Waste Category: Unspecified organic liquid mixture

Disposal Method: OTHER RECOVERY OF RECLAMATION FOR REUSE INCLUDING ACID REGENERATION,

ORGANICS RECOVERY ECT

Tons: 4.08

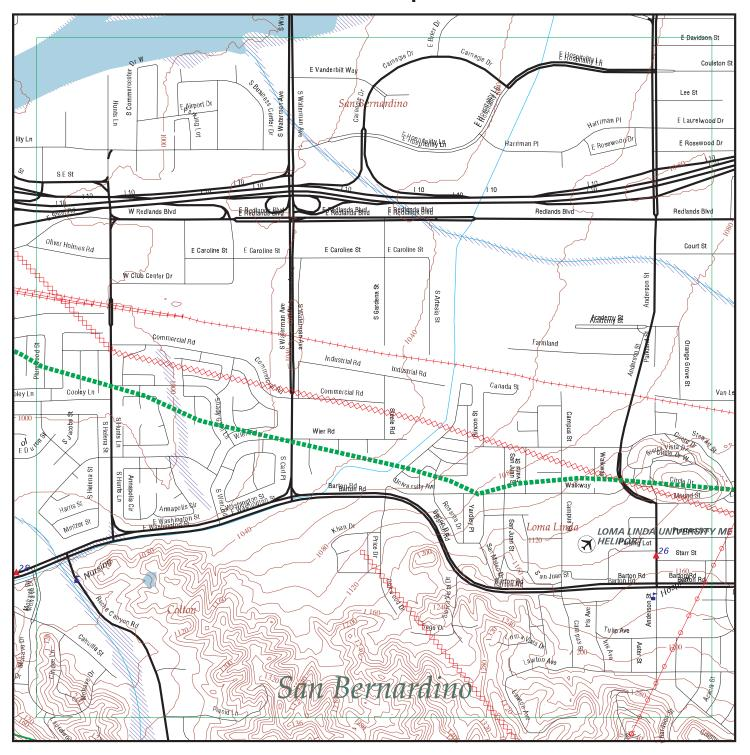
Facility County: San Bernardino

City	EDR ID	Site Name	Site Address	Zip	Database(s)
COLTON	S106927971	JON-LIN INC.	1641 N 008TH ST	92324	SWEEPS UST
COLTON	S106923784	CAL WAL GYSPSIM SUPPLY	125 N 009TH ST	92324	SWEEPS UST
COLTON	S106932463	SPENCER & JONES (COLTON YARD)	398 N 010TH ST	92324	SWEEPS UST
COLTON	1000401931	DIETERICH INTL SALES	HWY 10 AT 15 INTERST	92313	RCRA-SQG, FINDS
COLTON	S109598641	TEST AMERICA	1014TH E COOLEY DR STE A & F	92324	San Bern. Co. Permit
COLTON	S106911419	J&S FORKLIFT SERVICES, INC	300TH W OLIVE SAINT UNIT C & D	92324	San Bern. Co. Permit
COLTON	S105697379	F P AUTO REPAIR	498TH LA CADENA DR UNIT A & B	92324	San Bern. Co. Permit
COLTON	S106112115	ATC- BLUE MOUNTAIN #2	5TH MILES E & O BLUE MOUNTAIN	92324	San Bern. Co. Permit
COLTON	S106112116	ATC- BLUE MOUNTAIN #1	75TH MILES S & O HONEYHILL	92324	San Bern. Co. Permit
COLTON	S106929587	MONTECITO MEMORIAL PARK	BARTON / WATERMAN RD	92324	SWEEPS UST
COLTON	S106911212	AUTO REPAIR-REBUILD ENGINES & TRANS	498 LA CADENA DR	92324	San Bern. Co. Permit
COLTON	S106925222	DAWCO CONSTRUCTION	12345 LA CADERA	92324	SWEEPS UST
COLTON	91228839	WEST COLTON - TRAIN YARD	WEST COLTON - TRAIN YARD	92324	ERNS
COLTON	91220118	WEST COLTON YARD	WEST COLTON YARD	92324	ERNS
COLTON	92278134	WEST COLTON YARD	WEST COLTON YARD	92324	ERNS
COLTON	92273709	WEST COLTON YARD	WEST COLTON YARD	92324	ERNS
COLTON	S105023357	SO CAL GAS/COLTON 1 (FOGG	N.E. CORNER OF 6TH / FOG	92324	HIST CORTESE
COLTON	S106568283	SO CAL GAS/COLTON 1 (FOGG ST) MGP	N EAST CORNER OF 6TH & FOGG STS	92324	VCP, ENVIROSTOR
COLTON	S105697378	H & S AUTO ELECTRIC REPAIR	464 FOGG ST	92324	San Bern. Co. Permit
COLTON	S106176399	S & K EQUIP. RENTAL INC	450 FOGG ST	92324	SWEEPS UST, San Bern. Co. Permit
COLTON	S104905502	SCE-COLTON SUBSTATION	MOUNT VERNON & M ST	92324	AST, San Bern. Co. Permit
COLTON	S106930230	P & M SERVICE STATIONS #959	1150 MOUNT VERNON	92324	SWEEPS UST
COLTON	S106933400	UNION OIL SERVICE STATION #656	1496 MOUNT VERNON AVE	92324	SWEEPS UST
COLTON	S103771189	S P EAST COLTON YARD	MOUNT VERNON	92324	LUST
COLTON	S110655016	S P EAST COLTON YARD	MOUNT VERNON & M ST	92324	LUST
COLTON	1012175576	SA RECYCLING LLC, DBA COLTON IRON & META	790 E. MST	92324	RCRA-LQG
COLTON	S106922584	ALTA-DENA DRIVE IN #564	1140 N NT VERNON AVE	92324	SWEEPS UST
COLTON	S110493745	COLTON IRON & METAL	790 E ST	92324	ENVIROSTOR
COLTON	S109849237	MCMAHON'S RV	345 H ST	92324	San Bern. Co. Permit
COLTON	S104163982	TERMINAL STATIONS, INC.	23659 STEEL RD	92324	HIST CORTESE, SWEEPS UST
COLTON	S106925385	DIETRICH INT'L TRUCK SALES	23607 STEEL RD	92324	SWEEPS UST
COLTON	S106387342	FORMER E-Z SERVE FACILIT Y #100779	847 VALLEY BLVD	92324	LUST
COLTON	S106931949	SCE COLTON SUBSTATION	MT VERNON ST	92324	SWEEPS UST
COLTON	A100346288	WAL-MART STORE #1692	1120 MT VERNON AVE	92324	AST
COLTON	S107863308	AQUA BACKFLOW AND CHLORINATION INC	898 VIA LATA	92324	San Bern. Co. Permit
COLTON	S110168918	ULTRA PRINTING LLC.	898 S VIA LATA	92324	San Bern. Co. Permit
COLTON	S101301137	ARCO #6144	22895 WASHINGTON ST	92324	HIST CORTESE, LUST, SWEEPS US
COLTON	S109285034	ARCO #6144	22895 W WASHINGTON ST	92324	LUST
GRAND TERRACE	A100345666	COR JOHN W. NORTH WATER FACILITY	GRAND TERRACE & NEWPORT	92324	AST
LUDLOW	S106931900	SANTA FE RAILWAY COMPANY	SANTA FE REPAIR SHOP	92408	SWEEPS UST
SAN BERNARDINO	S104549232	SALTER COMPANY (NORTON AFB)	N & A MILL ST		SLIC
SAN BERNARDINO	S101301317	INTERSTATE BRANDS	1111 9TH ST		HIST CORTESE, LUST
SAN BERNARDINO	S108985939	CAMP ONO PLUME	N/A BUNKER HILL I BASIN		SLIC

FOCUS MAP 4 ORPHAN SUMMARY


City	EDR ID	Site Name	Site Address	Zip	Database(s)
SAN BERNARDINO	S108985940	NORTH SAN BERNARDINO PLUME	N/A BUNKER HILL II BASIN		SLIC
SAN BERNARDINO	S110745307	BJK AUTOMOTIVE	1364 CAMINO REAL RD	92408	San Bern. Co. Permit
SAN BERNARDINO	S110071644	BECK'S AUTO CENTER	1364 CAMINO REAL	92408	San Bern. Co. Permit
SAN BERNARDINO	S109849374	AMERICA'S BODY SHOP & COLLISION RPR	1364 S CAMINO REAL RD	92408	San Bern. Co. Permit
SAN BERNARDINO	S104770525	CAL TRANS/SB MAINT	175 N CLUSTER ST	92408	AST
SAN BERNARDINO	S104767790	LINCARE INC	1802 COMMERCENTER WEST G	92408	San Bern. Co. Permit
SAN BERNARDINO	S100925144	SCE, ETIWANDA GENERATING STAT.	8996 ETIWANDA AVE		Toxic Pits
SAN BERNARDINO	S107592119	OLIVE GARDEN #1278	460 HOSPITALITY LN	92408	San Bern. Co. Permit
SAN BERNARDINO	S103658672	CRYSTAL CLEANERS	420 HOSPITALITY LN	92408	DRYCLEANERS, HAZNET
SAN BERNARDINO	1004676712	SCHER TIRE	201 INDLAND CENTER DR	92408	RCRA-SQG, FINDS, HAZNET
SAN BERNARDINO	S104763092	A M S (ACOUSTICAL MATERIAL SRVCS	456 E INDUSTRIAL RD	92408	San Bern. Co. Permit
SAN BERNARDINO	2002630163	7008 WEST MILL STREET	7008 WEST MILL STREET	0	ERNS
SAN BERNARDINO	U004154073	ARCO	542 N MOUNT VERNON AVE	92313	UST
SAN BERNARDINO	S110168926	ARCO	542 N MOUNT VERNON	92313	San Bern. Co. Permit
SAN BERNARDINO	S101591670	CITY OF SB/CITY HALL	300 N O ST	92408	CA FID UST, SWEEPS UST
SAN BERNARDINO	S109821508	BLACKLAND PROPERTIES SITE	NE OF WATERMAN AVE AND VANDERBILT WAY		SWF/LF
SAN BERNARDINO	S109821506	CEDAR SPRINGS DISPOSAL SITE	UNDER SILVERWOOD LAKE IN A PARK		SWF/LF
SAN BERNARDINO	94392508	1409 WEST WRIGHTWOOD DR AND TAMERON DRIVE	1409 WEST WRIGHTWOOD DR AND TAMERON DRIVE		ERNS
SAN BERNARDINO COUN	2011973161	1535 WEST 4TH ST	1535 WEST 4TH ST		ERNS
SAN BERNARDINO COUN	M300002118	APACHE CANYON MINING CO	APACHE CANYON AND NEW HIMALAYA MINES		MINES
SAN BERNARDINO COUN	M200000047	VICEROY RESOURCES CORP	CASTLE MOUNTAIN MINE		MINES
SAN BERNARDINO COUN	M200000117	VICEROY RESOURCES CORP	CASTLE MOUNTAIN MINE		MINES
SAN BERNARDINO COUN	M300006013	VICEROY RESOURCES CORP	CASTLE MOUNTAIN MINE		MINES
SAN BERNARDINO COUN	M300002206	VICEROY RESOURCES CORP	CASTLE MOUNTAIN MINE		MINES
SAN BERNARDINO COUN	M300003173	HOLLIDAY TRUCKING, INC.	COLTON PLANT		MINES
SAN BERNARDINO COUN	M300000953	CALIFORNIA PORTLAND CEMENT CO	COLTON PLANT		MINES
SAN BERNARDINO COUN	M300006404	CALIFORNIA PORTLAND CEMENT CO.	COLTON QUARRY		MINES
SAN BERNARDINO COUN	S103442535	FORT IRWIN LUCKY FUSE DISPOSAL	FORT IRWIN		WMUDS/SWAT, HIST CORTESE, CHI
SAN BERNARDINO COUN	M300003171	HI-GRADE MATERIALS CO.	LUCERNE VALLEY PIT & PLANT		MINES
SAN BERNARDINO COUN	M300000964	MITSUBISHI CEMENT CO	LUCERNE VALLEY (CUSHENBURY PLANT)		MINES
SAN BERNARDINO COUN	M300006408	SPECIALTY MINERALS, INC.	MARBLE CANYON		MINES
SAN BERNARDINO COUN	M300006414	HANSON AGGREGATES WEST, INC.	NEWBERRY QUARRY		MINES
SAN BERNARDINO COUN	M300006191	CALTALC INC	K-1 PIT		MINES
SAN BERNARDINO COUN	M300003168	VULCAN MATERIALS CO.	SAN BERNARDINO (#010)		MINES
SAN BERNARDINO COUN	M300003174	HOLLIDAY TRUCKING, INC.	SAN BERARDINO PIT		MINES
SAN BERNARDINO COUN	M300006411	CEMEX CALIFORNIA CEMENT LLC.	WHITE MOUNTAIN QUARRY		MINES
WEST COLTEN	92296276	WEST COLTEN RR YARD TRACK 241	WEST COLTEN RR YARD TRACK 241	92324	ERNS
WEST COLTON	92467897	WEST COLTON YARD	WEST COLTON YARD	92324	ERNS
WEST COLTON	92296193	WEST COLTON YARD	WEST COLTON YARD	92324	ERNS
WEST COLTON	92278350	WEST COLTON YARD	WEST COLTON YARD	92324	ERNS

Focus Map 5





EDR DataMap® - Environmental Atlas



FOCUS MAP 5 SUMMARY

	Database	Total Plotted
FEDERAL RECORDS		
FEDERAL RECORDS	NPL Proposed NPL Delisted NPL NPL LIENS CERCLIS CERC-NFRAP LIENS 2 CORRACTS RCRA-TSDF RCRA-LQG RCRA-SQG RCRA-CESQG RCRA-NonGen US ENG CONTROLS US INST CONTROL ERNS HMIRS DOT OPS US CDL US BROWNFIELDS DOD FUDS LUCIS CONSENT ROD UMTRA DEBRIS REGION 9 ODI MINES TRIS TSCA FTTS HIST FTTS SSTS ICIS PADS MLTS RADINFO FINDS RAATS SCRD DRYCLEANERS US HIST CDL PCB TRANSFORMER FEDERAL FACILITY COAL ASH DOE FEMA UST	
STATE AND LOCAL RECO	COAL ASH EPA RDS	0

HIST Cal-Sites

0

FOCUS MAP 5 SUMMARY

	Database	Total Plotted
	CA BOND EXP. PLAN SCH Toxic Pits SWF/LF WDS WMUDS/SWAT NPDES Cortese HIST CORTESE SWRCY LUST CA FID UST SLIC UST HIST UST LIENS SWEEPS UST CHMIRS LDS AST MCS Notify 65 DEED VCP DRYCLEANERS WIP CDL ENF RESPONSE HAZNET EMI ENVIROSTOR HAULERS HWP FINANCIAL ASSURANCE MWMP PROC HWT	0 0 0 0 0 0 0 0 1 1 0 0 0 0 0 0 0 0 0 0
TRIBAL RECORDS	INDIAN RESERV INDIAN ODI INDIAN LUST INDIAN UST INDIAN VCP	0 0 0 0
EDR PROPRIETARY RE	CORDS	
	Manufactured Gas Plants	0

NOTES:

Sites may be listed in more than one database

26 **LOMA LINDA UNIVERSITY** 11100 ANDERSON ST LOMA LINDA, CA 92350

RCRA-LQG FINDS LUST **HIST UST SWEEPS UST HAZNET ENVIROSTOR**

1000142820

CAT080030877

RCRA-LQG:

Date form received by agency: 09/09/2010

LOMA LINDA UNIVERSITY Facility name:

11021 CAMPUS ST Facility address:

LOMA LINDA, CA 92354

EPA ID: CAT080030877 Mailing address: MOUND STREET

LOMA LINDA, CA 92354 MIHRAY ABDUKEREM Contact:

Contact address: MOUND STREET

LOMA LINDA, CA 92354

Contact country: Not reported Contact telephone: (909) 558-4999

Telephone ext.: 8303

MABDUKEREM@LLU.EDU Contact email:

EPA Region: 09 Land type: Private

Classification: Large Quantity Generator

Description: Handler: generates 1,000 kg or more of hazardous waste during any

> calendar month; or generates more than 1 kg of acutely hazardous waste during any calendar month; or generates more than 100 kg of any residue or contaminated soil, waste or other debris resulting from the cleanup of a spill, into or on any land or water, of acutely hazardous waste during any calendar month; or generates 1 kg or less of acutely hazardous waste during any calendar month, and accumulates more than 1 kg of acutely hazardous waste at any time; or generates 100 kg or less of any residue or contaminated soil, waste or other debris resulting from the cleanup of a spill, into or on any land or water, of acutely hazardous waste during any calendar month, and accumulates more than

100 kg of that material at any time

Owner/Operator Summary:

Owner/operator name: LOMA LINDA UNIVERSITY

Owner/operator address: Not reported

Not reported

Owner/operator country: Not reported Owner/operator telephone: Not reported Legal status: Private Owner/Operator Type: Operator Owner/Op start date: 01/01/1905

Owner/Op end date: Not reported Owner/operator name: LOMA LINDA UNIVERSITY

Owner/operator address: 25027 MOUND STREET LOMA LINDA, CA 92354

Owner/operator country: Not reported Owner/operator telephone: Not reported Legal status: Private Owner/Operator Type: Owner Owner/Op start date: 01/01/1905 Owner/Op end date: Not reported

LOMA LINDA UNIVERSITY (Continued)

1000142820

Owner/operator name: NOT REQUIRED Owner/operator address: NOT REQUIRED

NOT REQUIRED, ME 99999

Owner/operator country:

Owner/operator telephone:

Legal status:

Owner/Operator Type:

Owner/Op start date:

Owner/Op end date:

Not reported

Not reported

Not reported

Handler Activities Summary:

U.S. importer of hazardous waste: No Mixed waste (haz. and radioactive): Yes Recycler of hazardous waste: No Transporter of hazardous waste: No Treater, storer or disposer of HW: Nο Underground injection activity: No On-site burner exemption: No Furnace exemption: No Used oil fuel burner: No Used oil processor: No User oil refiner: No Used oil fuel marketer to burner: No Used oil Specification marketer: No Used oil transfer facility: Nο Used oil transporter: No

Historical Generators:

Date form received by agency: 02/28/2008

Facility name: LOMA LINDA UNIVERSITY Classification: Large Quantity Generator

Date form received by agency: 02/27/2006

Facility name: LOMA LINDA UNIVERSITY Classification: Large Quantity Generator

Date form received by agency: 02/26/2004

Facility name: LOMA LINDA UNIVERSITY Classification: Large Quantity Generator

Date form received by agency: 02/25/2002

Facility name: LOMA LINDA UNIVERSITY Classification: Large Quantity Generator

Date form received by agency: 10/12/2000

Facility name: LOMA LINDA UNIVERSITY
Classification: Large Quantity Generator

Date form received by agency: 03/04/1999

Facility name: LOMA LINDA UNIVERSITY Classification: Large Quantity Generator

Date form received by agency: 03/31/1998

Facility name: LOMA LINDA UNIVERSITY Classification: Small Quantity Generator

LOMA LINDA UNIVERSITY (Continued)

1000142820

Date form received by agency: 09/01/1996

Facility name: LOMA LINDA UNIVERSITY
Classification: Large Quantity Generator

Date form received by agency: 03/29/1996

Facility name: LOMA LINDA UNIVERSITY Classification: Large Quantity Generator

Date form received by agency: 03/28/1994

Facility name: LOMA LINDA UNIVERSITY Classification: Large Quantity Generator

Date form received by agency: 04/15/1992

Facility name: LOMA LINDA UNIVERSITY Classification: Large Quantity Generator

Date form received by agency: 02/27/1981

Facility name: LOMA LINDA UNIVERSITY Classification: Large Quantity Generator

Hazardous Waste Summary:

Waste code: D001

Waste name: IGNITABLE HAZARDOUS WASTES ARE THOSE WASTES WHICH HAVE A FLASHPOINT OF

LESS THAN 140 DEGREES FAHRENHEIT AS DETERMINED BY A PENSKY-MARTENS CLOSED CUP FLASH POINT TESTER. ANOTHER METHOD OF DETERMINING THE FLASH POINT OF A WASTE IS TO REVIEW THE MATERIAL SAFETY DATA SHEET, WHICH CAN BE OBTAINED FROM THE MANUFACTURER OR DISTRIBUTOR OF THE MATERIAL. LACQUER THINNER IS AN EXAMPLE OF A COMMONLY USED SOLVENT

WHICH WOULD BE CONSIDERED AS IGNITABLE HAZARDOUS WASTE.

Waste code: D002

Waste name: A WASTE WHICH HAS A PH OF LESS THAN 2 OR GREATER THAN 12.5 IS

CONSIDERED TO BE A CORROSIVE HAZARDOUS WASTE. SODIUM HYDROXIDE, A CAUSTIC SOLUTION WITH A HIGH PH, IS OFTEN USED BY INDUSTRIES TO CLEAN OR DEGREASE PARTS. HYDROCHLORIC ACID, A SOLUTION WITH A LOW PH, IS USED BY MANY INDUSTRIES TO CLEAN METAL PARTS PRIOR TO PAINTING. WHEN THESE CAUSTIC OR ACID SOLUTIONS BECOME CONTAMINATED AND MUST BE

DISPOSED, THE WASTE WOULD BE A CORROSIVE HAZARDOUS WASTE.

Waste code: D003

Waste name: A MATERIAL IS CONSIDERED TO BE A REACTIVE HAZARDOUS WASTE IF IT IS

NORMALLY UNSTABLE, REACTS VIOLENTLY WITH WATER, GENERATES TOXIC GASES WHEN EXPOSED TO WATER OR CORROSIVE MATERIALS, OR IF IT IS CAPABLE OF DETONATION OR EXPLOSION WHEN EXPOSED TO HEAT OR A FLAME. ONE EXAMPLE

OF SUCH WASTE WOULD BY WASTE GUNPOWDER.

Waste code: D004
Waste name: ARSENIC

Waste code: D005 Waste name: BARIUM

Waste code: D006
Waste name: CADMIUM

Waste code: D007
Waste name: CHROMIUM

LOMA LINDA UNIVERSITY (Continued)

1000142820

Waste code: D008
Waste name: LEAD

Waste code: D009
Waste name: MERCURY

Waste code: D011 Waste name: SILVER

Waste code: D022

Waste name: CHLOROFORM

Waste code: D024
Waste name: M-CRESOL

Waste code: D027

Waste name: 1,4-DICHLOROBENZENE

Waste code: D028

Waste name: 1,2-DICHLOROETHANE

Waste code: D035

Waste name: METHYL ETHYL KETONE

Waste code: D039

Waste name: TETRACHLOROETHYLENE

Waste code: F002

Waste name: THE FOLLOWING SPENT HALOGENATED SOLVENTS: TETRACHLOROETHYLENE,

METHYLENE CHLORIDE, TRICHLOROETHYLENE, 1,1,1-TRICHLOROETHANE,

CHLOROBENZENE, 1,1,2-TRICHLORO-1,2,2-TRIFLUOROETHANE, ORTHO-DICHLOROBENZENE, TRICHLOROFLUOROMETHANE, AND

1,1,2-TRICHLOROETHANE; ALL SPENT SOLVENT MIXTURES/BLENDS CONTAINING, BEFORE USE, A TOTAL OF TEN PERCENT OR MORE (BY VOLUME) OF ONE OR MORE OF THE ABOVE HALOGENATED SOLVENTS OR THOSE LISTED IN F001, F004, OR F005, AND STILL BOTTOMS FROM THE RECOVERY OF THESE SPENT SOLVENTS AND

SPENT SOLVENT MIXTURES.

Waste code: F003

Waste name: THE FOLLOWING SPENT NON-HALOGENATED SOLVENTS: XYLENE, ACETONE, ETHYL

ACETATE, ETHYL BENZENE, ETHYL ETHER, METHYL ISOBUTYL KETONE, N-BUTYL

ALCOHOL, CYCLOHEXANONE, AND METHANOL; ALL SPENT SOLVENT
MIXTURES/BLENDS CONTAINING, BEFORE USE, ONLY THE ABOVE SPENT
NON-HALOGENATED SOLVENTS; AND ALL SPENT SOLVENT MIXTURES/BLENDS
CONTAINING, BEFORE USE, ONE OR MORE OF THE ABOVE NON-HALOGENATED
SOLVENTS, AND, A TOTAL OF TEN PERCENT OR MORE (BY VOLUME) OF ONE OR
MORE OF THOSE SOLVENTS LISTED IN F001, F002, F004, AND F005, AND STILL
BOTTOMS FROM THE RECOVERY OF THESE SPENT SOLVENTS AND SPENT SOLVENT

MIXTURES.

Waste code: F005

Waste name: THE FOLLOWING SPENT NON-HALOGENATED SOLVENTS: TOLUENE, METHYL ETHYL

KETONE, CARBON DISULFIDE, ISOBUTANOL, PYRIDINE, BENZENE,

2-ETHOXYETHANOL, AND 2-NITROPROPANE; ALL SPENT SOLVENT MIXTURES/BLENDS CONTAINING, BEFORE USE, A TOTAL OF TEN PERCENT OR MORE (BY VOLUME) OF ONE OR MORE OF THE ABOVE NON-HALOGENATED SOLVENTS OR THOSE SOLVENTS LISTED IN F001, F002, OR F004; AND STILL BOTTOMS FROM THE RECOVERY OF

LOMA LINDA UNIVERSITY (Continued)

1000142820

THESE SPENT SOLVENTS AND SPENT SOLVENT MIXTURES.

Waste code: P022

Waste name: CARBON DISULFIDE

Waste code: P042

Waste name: 1,2-BENZENEDIOL, 4-[1-HYDROXY-2-(METHYLAMINO)ETHYL]-, (R)-

Waste code: P098

Waste name: POTASSIUM CYANIDE

Waste code: P105

Waste name: SODIUM AZIDE

Waste code: P106

Waste name: SODIUM CYANIDE

Waste code: P108

Waste name: STRYCHNIDIN-10-ONE, & SALTS

Waste code: U007

Waste name: ACRYLAMIDE

Waste code: U027

Waste name: DICHLOROISOPROPYL ETHER

Waste code: U044

Waste name: CHLOROFORM

Waste code: U051
Waste name: CREOSOTE

Waste code: U052

Waste name: CRESOL (CRESYLIC ACID)

Waste code: U069

Waste name: 1,2-BENZENEDICARBOXYLIC ACID, DIBUTYL ESTER

Waste code: U072

Waste name: BENZENE, 1,4-DICHLORO-

Waste code: U077

Waste name: ETHANE, 1,2-DICHLORO-

Waste code: U123

Waste name: FORMIC ACID (C,T)

Waste code: U138

Waste name: METHANE, IODO-

Waste code: U147

Waste name: 2,5-FURANDIONE

Waste code: U162

Waste name: METHYL METHACRYLATE (I,T)

Waste code: U165

LOMA LINDA UNIVERSITY (Continued)

1000142820

Waste name: NAPHTHALENE

Waste code: U188 Waste name: PHENOL

Waste code: U196 Waste name: PYRIDINE

Waste code: U238

Waste name: CARBAMIC ACID, ETHYL ESTER

Waste code: U404

Waste name: ETHANAMINE, N,N-DIETHYL- (OR) TRIETHYLAMINE

Biennial Reports:

Last Biennial Reporting Year: 2011

Annual Waste Handled:

Waste code: D001

Waste name: IGNITABLE HAZARDOUS WASTES ARE THOSE WASTES WHICH HAVE A FLASHPOINT OF

LESS THAN 140 DEGREES FAHRENHEIT AS DETERMINED BY A PENSKY-MARTENS CLOSED CUP FLASH POINT TESTER. ANOTHER METHOD OF DETERMINING THE FLASH POINT OF A WASTE IS TO REVIEW THE MATERIAL SAFETY DATA SHEET, WHICH CAN BE OBTAINED FROM THE MANUFACTURER OR DISTRIBUTOR OF THE MATERIAL. LACQUER THINNER IS AN EXAMPLE OF A COMMONLY USED SOLVENT

WHICH WOULD BE CONSIDERED AS IGNITABLE HAZARDOUS WASTE.

Amount (Lbs): 32397

Waste code: D002

Waste name: A WASTE WHICH HAS A PH OF LESS THAN 2 OR GREATER THAN 12.5 IS

CONSIDERED TO BE A CORROSIVE HAZARDOUS WASTE. SODIUM HYDROXIDE, A CAUSTIC SOLUTION WITH A HIGH PH, IS OFTEN USED BY INDUSTRIES TO CLEAN OR DEGREASE PARTS. HYDROCHLORIC ACID, A SOLUTION WITH A LOW PH, IS USED BY MANY INDUSTRIES TO CLEAN METAL PARTS PRIOR TO PAINTING. WHEN THESE CAUSTIC OR ACID SOLUTIONS BECOME CONTAMINATED AND MUST BE

DISPOSED, THE WASTE WOULD BE A CORROSIVE HAZARDOUS WASTE.

Amount (Lbs): 30261

Waste code: D003

Waste name: A MATERIAL IS CONSIDERED TO BE A REACTIVE HAZARDOUS WASTE IF IT IS

NORMALLY UNSTABLE, REACTS VIOLENTLY WITH WATER, GENERATES TOXIC GASES WHEN EXPOSED TO WATER OR CORROSIVE MATERIALS, OR IF IT IS CAPABLE OF DETONATION OR EXPLOSION WHEN EXPOSED TO HEAT OR A FLAME. ONE EXAMPLE

OF SUCH WASTE WOULD BY WASTE GUNPOWDER.

Amount (Lbs): 2491

Waste code: D004
Waste name: ARSENIC
Amount (Lbs): 2491

Waste code: D005
Waste name: BARIUM
Amount (Lbs): 2491

Waste code: D006
Waste name: CADMIUM
Amount (Lbs): 785

LOMA LINDA UNIVERSITY (Continued)

1000142820

Waste code: D007

Waste name: CHROMIUM

Amount (Lbs): 2491

Waste code: D008
Waste name: LEAD
Amount (Lbs): 5326

Waste code: D009
Waste name: MERCURY
Amount (Lbs): 2530

Waste code: D011
Waste name: SILVER
Amount (Lbs): 7161

Waste code: D020

Waste name: CHLORDANE

Amount (Lbs): 2491

Waste code: D022

Waste name: CHLOROFORM

Amount (Lbs): 30261

Waste code: D027

Waste name: 1,4-DICHLOROBENZENE

Amount (Lbs): 27770

Waste code: D035

Waste name: METHYL ETHYL KETONE

Amount (Lbs): 2491

Waste code: D038
Waste name: PYRIDINE
Amount (Lbs): 2491

Waste code: F002

Waste name: THE FOLLOWING SPENT HALOGENATED SOLVENTS: TETRACHLOROETHYLENE,

METHYLENE CHLORIDE, TRICHLOROETHYLENE, 1,1,1-TRICHLOROETHANE,

CHLOROBENZENE, 1,1,2-TRICHLORO-1,2,2-TRIFLUOROETHANE, ORTHO-DICHLOROBENZENE, TRICHLOROFLUOROMETHANE, AND

1,1,2-TRICHLOROETHANE; ALL SPENT SOLVENT MIXTURES/BLENDS CONTAINING, BEFORE USE, A TOTAL OF TEN PERCENT OR MORE (BY VOLUME) OF ONE OR MORE OF THE ABOVE HALOGENATED SOLVENTS OR THOSE LISTED IN F001, F004, OR F005, AND STILL BOTTOMS FROM THE RECOVERY OF THESE SPENT SOLVENTS AND

SPENT SOLVENT MIXTURES.

Amount (Lbs): 30261

Waste code: F003

Waste name: THE FOLLOWING SPENT NON-HALOGENATED SOLVENTS: XYLENE, ACETONE, ETHYL

ACETATE, ETHYL BENZENE, ETHYL ETHER, METHYL ISOBUTYL KETONE, N-BUTYL

ALCOHOL, CYCLOHEXANONE, AND METHANOL; ALL SPENT SOLVENT MIXTURES/BLENDS CONTAINING, BEFORE USE, ONLY THE ABOVE SPENT NON-HALOGENATED SOLVENTS; AND ALL SPENT SOLVENT MIXTURES/BLENDS CONTAINING, BEFORE USE, ONE OR MORE OF THE ABOVE NON-HALOGENATED SOLVENTS, AND, A TOTAL OF TEN PERCENT OR MORE (BY VOLUME) OF ONE OR MORE OF THOSE SOLVENTS LISTED IN F001, F002, F004, AND F005, AND STILL

LOMA LINDA UNIVERSITY (Continued)

1000142820

BOTTOMS FROM THE RECOVERY OF THESE SPENT SOLVENTS AND SPENT SOLVENT

MIXTURES.

Amount (Lbs): 30261

Waste code: F005

Waste name: THE FOLLOWING SPENT NON-HALOGENATED SOLVENTS: TOLUENE, METHYL ETHYL

KETONE, CARBON DISULFIDE, ISOBUTANOL, PYRIDINE, BENZENE,

2-ETHOXYETHANOL, AND 2-NITROPROPANE; ALL SPENT SOLVENT MIXTURES/BLENDS CONTAINING, BEFORE USE, A TOTAL OF TEN PERCENT OR MORE (BY VOLUME) OF ONE OR MORE OF THE ABOVE NON-HALOGENATED SOLVENTS OR THOSE SOLVENTS LISTED IN F001, F002, OR F004; AND STILL BOTTOMS FROM THE RECOVERY OF

THESE SPENT SOLVENTS AND SPENT SOLVENT MIXTURES.

Amount (Lbs): 27770

Waste code: P105

Waste name: SODIUM AZIDE

Amount (Lbs): 20

Waste code: P106

Waste name: SODIUM CYANIDE

Amount (Lbs): 20

Waste code: U001

Waste name: ACETALDEHYDE (I)

Amount (Lbs): 2491

Waste code: U007

Waste name: ACRYLAMIDE

Amount (Lbs): 2491

Waste code: U044

Waste name: CHLOROFORM

Amount (Lbs): 2491

Waste code: U117

Waste name: ETHANE, 1,1'-OXYBIS-(I)

Amount (Lbs): 2491

Waste code: U162

Waste name: METHYL METHACRYLATE (I,T)

Amount (Lbs): 2491

Waste code: U196
Waste name: PYRIDINE
Amount (Lbs): 2491

Facility Has Received Notices of Violations:

Regulation violated: Not reported

Area of violation: Generators - General

Date violation determined: 06/10/2008
Date achieved compliance: Not reported

Violation lead agency: State

Enforcement action: Not reported Enforcement action date: Not reported Enf. disposition status: Not reported Enf. disp. status date: Not reported

LOMA LINDA UNIVERSITY (Continued)

1000142820

Enforcement lead agency: Not reported

Proposed penalty amount: 0 Final penalty amount: 0 Paid penalty amount: 0

Evaluation Action Summary:

Evaluation date: 06/10/2008

Evaluation: COMPLIANCE EVALUATION INSPECTION ON-SITE

Area of violation: Generators - General

Date achieved compliance: Not reported Evaluation lead agency: State

FINDS:

Registry ID: 110000786230

Environmental Interest/Information System

The NEI (National Emissions Inventory) database contains information on stationary and mobile sources that emit criteria air pollutants and their precursors, as well as hazardous air pollutants (HAPs).

California Hazardous Waste Tracking System - Datamart (HWTS-DATAMART) provides California with information on hazardous waste shipments for generators, transporters, and treatment, storage, and disposal facilities.

RCRAInfo is a national information system that supports the Resource Conservation and Recovery Act (RCRA) program through the tracking of events and activities related to facilities that generate, transport, and treat, store, or dispose of hazardous waste. RCRAInfo allows RCRA program staff to track the notification, permit, compliance, and corrective action activities required under RCRA.

HAZARDOUS WASTE BIENNIAL REPORTER

LUST:

Region: STATE
Global Id: T0607199221
Latitude: 34.049616
Longitude: -117.263394
Case Type: LUST Cleanup Site
Status: Completed - Case Closed

Status Date: 07/01/1996

Lead Agency: SAN BERNARDINO COUNTY LOP

Case Worker: CB5

Local Agency: SAN BERNARDINO COUNTY LOP

RB Case Number: Not reported LOC Case Number: 93065
File Location: Local Agency Potential Media Affect: Soil
Potential Contaminants of Concern: Diesel

Click here to access the California GeoTracker records for this facility:

Not reported

LUST:

Site History:

LOMA LINDA UNIVERSITY (Continued)

1000142820

Global Id: T0607199221

Contact Type: Local Agency Caseworker
Contact Name: CURTIS BRUNDAGE

Organization Name: SAN BERNARDINO COUNTY LOP

Address: 620 SOUTH E STREET
City: SAN BERNARDINO
Email: cbrundage@sbcfire.org

Phone Number: 9093868419

Global Id: T0607199221

Contact Type: Regional Board Caseworker

Contact Name: Ken Williams

Organization Name: SANTA ANA RWQCB (REGION 8)
Address: 3737 MAIN STREET, SUITE 500

City: RIVERSIDE

Email: kwilliams@waterboards.ca.gov

Phone Number: Not reported

LUST:

 Global Id:
 T0607199221

 Action Type:
 REMEDIATION

 Date:
 01/01/1950

Action: Excavate and Dispose

 Global Id:
 T0607199221

 Action Type:
 Other

 Date:
 01/01/1950

 Action:
 Leak Stopped

 Global Id:
 T0607199221

 Action Type:
 Other

 Date:
 01/01/1950

 Action:
 Leak Reported

 Global Id:
 T0607199221

 Action Type:
 REMEDIATION

 Date:
 01/01/1950

Action: Soil Vapor Extraction w/Other

 Global Id:
 T0607199221

 Action Type:
 ENFORCEMENT

 Date:
 07/01/1996

Action: Closure/No Further Action Letter

 Global Id:
 T0607199221

 Action Type:
 Other

 Date:
 01/01/1950

 Action:
 Leak Discovery

HIST UST:

Region: STATE
Facility ID: 00000054232
Facility Type: Other
Other Type: HOSPITAL
Total Tanks: 0004

LOMA LINDA UNIVERSITY (Continued)

1000142820

Contact Name: MEL BERGVALL Telephone: 7148240800

Owner Name: LOMA LINDA UNIVERSITY MEDICAL

Owner Address: 11234 ANDERSON STREET Owner City,St,Zip: LOMA LINDA, CA 92354

Tank Num: 001
Container Num: 1
Year Installed: 1981
Tank Capacity: 00004000
Tank Used for: PRODUCT
Type of Fuel: DIESEL
Tank Construction: Not reported
Leak Detection: None

Tank Num: 002 Container Num: 2 Year Installed: 1966 00000000 Tank Capacity: WASTE Tank Used for: Not reported Type of Fuel: Tank Construction: 4 inches Leak Detection: None

Tank Num: 003 Container Num: 3 Year Installed: 1966 Tank Capacity: 00000000 Tank Used for: WASTE Not reported Type of Fuel: Tank Construction: 4 inches Leak Detection: None

Tank Num: 004 Container Num: 4 Year Installed: 1966 Tank Capacity: 00000000 Tank Used for: WASTE Type of Fuel: Not reported Tank Construction: 4 inches Leak Detection: None

SWEEPS UST:

Status: A
Comp Number: 30171
Number: 1

Board Of Equalization: Not reported 06-22-94 Ref Date: Act Date: 06-22-94 Created Date: 06-22-94 Tank Status: Not reported Owner Tank Id: Not reported Swrcb Tank Id: Not reported Actv Date: Not reported Capacity: Not reported Tank Use: Not reported Not reported Stg:

LOMA LINDA UNIVERSITY (Continued)

1000142820

Content: Not reported Number Of Tanks: Not reported

Status: Not reported Comp Number: 30171 Number: Not reported Board Of Equalization: Not reported Ref Date: Not reported Act Date: Not reported Not reported Created Date: Tank Status: Not reported Owner Tank Id: Not reported

Swrcb Tank Id: 36-000-030171-000001

Actv Date: Not reported
Capacity: 4000
Tank Use: M.V. FUEL
Stg: PRODUCT
Content: DIESEL
Number Of Tanks: 1

HAZNET:

Year: 2009

Gepaid: CAC002642238
Contact: ROB BOBSIE
Telephone: 9095584318
Mailing Name: Not reported

Mailing Address: 11234 ANDERSON ST Mailing City, St, Zip: LOMA LINDA, CA 923542804

Gen County: San Bernardino
TSD EPA ID: CAT080013352
TSD County: Los Angeles

Waste Category: Aqueous solution with total organic residues less than 10 percent

Disposal Method: OTHER RECOVERY OF RECLAMATION FOR REUSE INCLUDING ACID REGENERATION,

ORGANICS RECOVERY ECT

Tons: 0.0672

Facility County: San Bernardino

Year: 2008

Gepaid: CAC002627021 Contact: DOMINGO TAMANO

Telephone: 9095584318 Mailing Name: Not reported

Mailing Address: 11234 ANDERSON ST Mailing City,St,Zip: LOMA LINDA, CA 923542804

Gen County: San Bernardino
TSD EPA ID: CAT080013352
TSD County: Los Angeles

Waste Category: Aqueous solution with total organic residues less than 10 percent

Disposal Method: OTHER RECOVERY OF RECLAMATION FOR REUSE INCLUDING ACID REGENERATION,

ORGANICS RECOVERY ECT

Tons: 0.042

Facility County: San Bernardino

Year: 2007

Gepaid: CAC002612444
Contact: DOMINGO TAMANO

Telephone: 9095584318

LOMA LINDA UNIVERSITY (Continued)

1000142820

Mailing Name: Not reported

Mailing Address: 11234 ANDERSON ST Mailing City, St, Zip: LOMA LINDA, CA 92354

Gen County: San Bernardino TSD EPA ID: CAT080013352 TSD County: Los Angeles

Waste Category: Aqueous solution with total organic residues less than 10 percent

Disposal Method: DISCHARGE TO SEWER/POTW OR NPDES(WITH PRIOR STORAGE--WITH OR WITHOUT

TREATMENT)

Tons: 0.19

Facility County: San Bernardino

ENVIROSTOR:

Tiered Permit Site Type: **Tiered Permit** Site Type Detailed: Acres: Not reported

NPL:

NONE SPECIFIED Regulatory Agencies: NONE SPECIFIED Lead Agency: Program Manager: Not reported Supervisor: Not reported Division Branch: Cleanup Cypress Facility ID: 71003540 Site Code: Not reported

Assembly: 63 Senate: 31 Special Program:

Not reported

Inactive - Needs Evaluation Status:

Status Date: Not reported

Restricted Use: NO Site Mgmt. Req.: NONE SPECIFIED Funding: Not reported Latitude: 34.05075 Longitude: -117.2639

APN: NONE SPECIFIED Past Use: NONE SPECIFIED Potential COC: NONE SPECIFIED Confirmed COC: NONE SPECIFIED Potential Description: NONE SPECIFIED Alias Name: CAT080030877

Alias Type: **EPA Identification Number**

Alias Name: 71003540

Envirostor ID Number Alias Type:

Completed Info:

Completed Area Name: Not reported Completed Sub Area Name: Not reported Completed Document Type: Not reported Completed Date: Not reported Comments: Not reported

Future Area Name: Not reported Not reported Future Sub Area Name: Future Document Type: Not reported Future Due Date: Not reported Schedule Area Name: Not reported Schedule Sub Area Name: Not reported

LOMA LINDA UNIVERSITY (Continued)

1000142820

Schedule Document Type: Not reported Schedule Due Date: Not reported Schedule Revised Date: Not reported

28 STATER BROS MARKETS #117 2053 E WASHINGTON BLVD COLTON, CA 92324 SWRCY S109117906 San Bern. Co. Permit N/A

SWRCY:

Facility Phone Number: Not reported

Whether The Facility Is Grandfathered:

Effective Date: 07/24/2003

Rural: N

As Of: 12/12/2011 Party Number: 25814

San Bern. Co. Permit:

Region: SAN BERNARDINO

Facility ID: FA0011465

Owner: STATER BROS. MARKETS

Permit Number: PT0019870

Permit Category: HAZMAT HANDLER 11-25 EMPLOYEES

Facility Status: ACTIVE

Expiration Date: 2012-03-31 00:00:00

Region: SAN BERNARDINO

Facility ID: FA0011465

Owner: STATER BROS. MARKETS

Permit Number: PT0024133

Permit Category: LIMITED QUANTITY GENERATOR

Facility Status: ACTIVE

Expiration Date: 2012-03-31 00:00:00

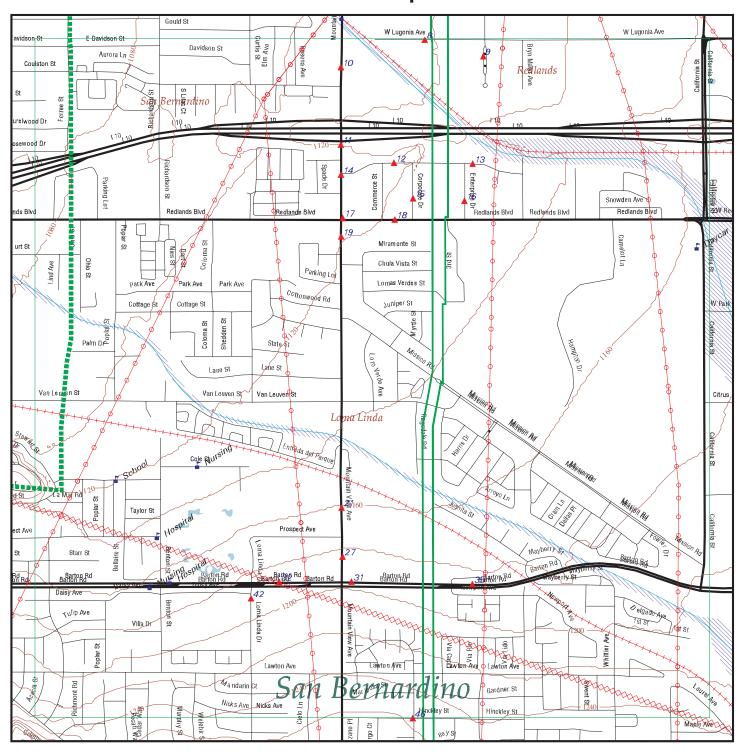
FOCUS MAP 5 ORPHAN SUMMARY

City	EDR ID	Site Name	Site Address	Zip	Database(s)
COLTON	S109598641	TEST AMERICA	1014TH E COOLEY DR STE A & F	92324	San Bern. Co. Permit
COLTON	S106911419	J&S FORKLIFT SERVICES, INC	300TH W OLIVE SAINT UNIT C & D	92324	San Bern. Co. Permit
COLTON	S106112115	ATC- BLUE MOUNTAIN #2	5TH MILES E & O BLUE MOUNTAIN	92324	San Bern. Co. Permit
COLTON	S106929587	MONTECITO MEMORIAL PARK	BARTON / WATERMAN RD	92324	SWEEPS UST
COLTON	91228839	WEST COLTON - TRAIN YARD	WEST COLTON - TRAIN YARD	92324	ERNS
COLTON	91220118	WEST COLTON YARD	WEST COLTON YARD	92324	ERNS
COLTON	92278134	WEST COLTON YARD	WEST COLTON YARD	92324	ERNS
COLTON	92273709	WEST COLTON YARD	WEST COLTON YARD	92324	ERNS
COLTON	S105023357	SO CAL GAS/COLTON 1 (FOGG	N.E. CORNER OF 6TH / FOG	92324	HIST CORTESE
COLTON	S106924853	CONDOSTA TRACTORS CO INC	10617 HUNTS LN	92324	SWEEPS UST
COLTON	1012175576	SA RECYCLING LLC, DBA COLTON IRON & META	790 E. MST	92324	RCRA-LQG
COLTON	S110493745	COLTON IRON & METAL	790 E ST	92324	ENVIROSTOR
COLTON	S104163982	TERMINAL STATIONS, INC.	23659 STEEL RD	92324	HIST CORTESE, SWEEPS UST
COLTON	S106925385	DIETRICH INT'L TRUCK SALES	23607 STEEL RD	92324	SWEEPS UST
COLTON	S106387342	FORMER E-Z SERVE FACILIT Y #100779	847 VALLEY BLVD	92324	LUST
COLTON	S106931949	SCE COLTON SUBSTATION	MT VERNON ST	92324	SWEEPS UST
COLTON	S101301137	ARCO #6144	22895 WASHINGTON ST	92324	HIST CORTESE, LUST, SWEEPS US
COLTON	S109285034	ARCO #6144	22895 W WASHINGTON ST	92324	LUST
LOMA LINDA	S109349346	OFF OF RADIATN SAFTY WSTE FACILITY	24881 FARMLAND RD	92354	San Bern. Co. Permit
LOMA LINDA	S110071669	LLU FARM	24881 FARMLAND RD	92354	San Bern. Co. Permit
LOMA LINDA	S106094294	SCE SAN BERNARDINO VISTA AND ETIWANDA	SW MOUNTAIN VIEW AVE	92354	HAZNET
LOMA LINDA	S110745315	SERVITIRES	E REDLANDS UNIT 11 &	92354	San Bern. Co. Permit
LOMA LINDA	U001575135	POWER PLANT	TAYLOR / LOMA LINDA DRIVE	92350	HIST UST
SAN BERNARDINO	S108985939	CAMP ONO PLUME	N/A BUNKER HILL I BASIN		SLIC
SAN BERNARDINO	S108985940	NORTH SAN BERNARDINO PLUME	N/A BUNKER HILL II BASIN		SLIC
SAN BERNARDINO	S104767790	LINCARE INC	1802 COMMERCENTER WEST G	92408	San Bern. Co. Permit
SAN BERNARDINO	S100925144	SCE, ETIWANDA GENERATING STAT.	8996 ETIWANDA AVE		Toxic Pits
SAN BERNARDINO	S107592119	OLIVE GARDEN #1278	460 HOSPITALITY LN	92408	San Bern. Co. Permit
SAN BERNARDINO	S103658672	CRYSTAL CLEANERS	420 HOSPITALITY LN	92408	DRYCLEANERS, HAZNET
SAN BERNARDINO	S104763092	A M S (ACOUSTICAL MATERIAL SRVCS	456 E INDUSTRIAL RD	92408	San Bern. Co. Permit
SAN BERNARDINO	2002630163	7008 WEST MILL STREET	7008 WEST MILL STREET	0	ERNS
SAN BERNARDINO	S109821508	BLACKLAND PROPERTIES SITE	NE OF WATERMAN AVE AND VANDERBILT WAY		SWF/LF
SAN BERNARDINO	S101591442	AMINA OIL CO	10359 TIPPECANOE	92408	CA FID UST, SWEEPS UST
SAN BERNARDINO	S110497002	NORTHGATE #11	7776 TIPPECANOE ST	92408	San Bern. Co. Permit
SAN BERNARDINO	S109821506	CEDAR SPRINGS DISPOSAL SITE	UNDER SILVERWOOD LAKE IN A PARK		SWF/LF
SAN BERNARDINO	S104754602	TOSCO/ 76 STATION #4975 (#30776)	1950 S WATERMAN AVE	92408	HIST CORTESE, LUST
SAN BERNARDINO	S109349303	COUNTY FIRE-VEHICLE SERVICES	2824 EAST WEST ST	92408	AST, San Bern. Co. Permit
SAN BERNARDINO	94392508	1409 WEST WRIGHTWOOD DR AND TAMERON DRIVE	1409 WEST WRIGHTWOOD DR AND TAMERON DRIVE		ERNS
SAN BERNARDINO COUN	2011973161		1535 WEST 4TH ST		ERNS
SAN BERNARDINO COUN	M300003169	HOLLIDAY ROCK CO., INC.	CAMPUS PLANT		MINES
SAN BERNARDINO COUNT	M200000047	VICEROY RESOURCES CORP	CASTLE MOUNTAIN MINE		MINES
SAN BERNARDINO COUN	M200000117	VICEROY RESOURCES CORP	CASTLE MOUNTAIN MINE		MINES
		VICEROY RESOURCES CORP	CASTLE MOUNTAIN MINE		MINES

FOCUS MAP 5 ORPHAN SUMMARY


City	EDR ID	Site Name	Site Address	Zip	Database(s)
SAN BERNARDINO COUN	M300002206	VICEROY RESOURCES CORP	CASTLE MOUNTAIN MINE		MINES
SAN BERNARDINO COUN	S103442535	FORT IRWIN LUCKY FUSE DISPOSAL	FORT IRWIN		WMUDS/SWAT, HIST CORTESE, CHI
SAN BERNARDINO COUN	M300003171	HI-GRADE MATERIALS CO.	LUCERNE VALLEY PIT & PLANT		MINES
SAN BERNARDINO COUN	M300000964	MITSUBISHI CEMENT CO	LUCERNE VALLEY (CUSHENBURY PLANT)		MINES
SAN BERNARDINO COUN	M300006414	HANSON AGGREGATES WEST, INC.	NEWBERRY QUARRY		MINES
SAN BERNARDINO COUN	M300003163	CEMEX, INC.	REDLANDS PLANT		MINES
SAN BERNARDINO COUN	M300003175	ROBERTSONS READY MIX, INC.	REDLANDS EXCAVATION		MINES
SAN BERNARDINO COUN	M300003168	VULCAN MATERIALS CO.	SAN BERNARDINO (#010)		MINES
SAN BERNARDINO COUN	M300003174	HOLLIDAY TRUCKING, INC.	SAN BERARDINO PIT		MINES
SAN BERNARDINO COUN	M300006411	CEMEX CALIFORNIA CEMENT LLC.	WHITE MOUNTAIN QUARRY		MINES
WEST COLTEN	92296276	WEST COLTEN RR YARD TRACK 241	WEST COLTEN RR YARD TRACK 241	92324	ERNS
WEST COLTON	92467897	WEST COLTON YARD	WEST COLTON YARD	92324	ERNS
WEST COLTON	92296193	WEST COLTON YARD	WEST COLTON YARD	92324	ERNS
WEST COLTON	92278350	WEST COLTON YARD	WEST COLTON YARD	92324	ERNS

Focus Map 6





EDR DataMap® - Environmental Atlas



FOCUS MAP 6 SUMMARY

	Database	Total Plotted
FEDERAL RECORDS		
	NPL	0
	Proposed NPL	0
	Delisted NPL	0
	NPL LIENS	0
	CERCLIS	0
	CERC-NFRAP	0
	LIENS 2 CORRACTS	0
	RCRA-TSDF	0
	RCRA-LQG	0
	RCRA-SQG	0
	RCRA-CESQG	1
	RCRA-NonGen	0
	US ENG CONTROLS US INST CONTROL	0
	ERNS	0
	HMIRS	0
	DOT OPS	0
	US CDL	0
	US BROWNFIELDS	0
	DOD FUDS	0
	LUCIS	0
	CONSENT	0
	ROD	0
	UMTRA	0
	DEBRIS REGION 9	0
	ODI MINES	0
	TRIS	0
	TSCA	0
	FTTS	0
	HIST FTTS	0
	SSTS	0
	ICIS PADS	0
	MLTS	0
	RADINFO	Ö
	FINDS	0
	RAATS	0
	SCRD DRYCLEANERS	0
	US HIST CDL PCB TRANSFORMER	0
	FEDERAL FACILITY	0
	COAL ASH DOE	0
	FEMA UST	0
	COAL ASH EPA	0
STATE AND LOCAL RECOR	DS	

HIST Cal-Sites

0

FOCUS MAP 6 SUMMARY

	Database	Total Plotted
	CA BOND EXP. PLAN SCH Toxic Pits SWF/LF WDS WMUDS/SWAT NPDES Cortese HIST CORTESE SWRCY LUST CA FID UST SLIC UST HIST UST LIENS SWEEPS UST CHMIRS LDS AST MCS Notify 65 DEED VCP DRYCLEANERS WIP CDL ENF RESPONSE HAZNET EMI ENVIROSTOR HAULERS HWP FINANCIAL ASSURANCE MWMP PROC HWT	0 0 0 0 0 0 1 0 2 1 8 4 0 1 4 0 5 0 0 2 0 0 0 0 1 0 0 0 0 1 1 0 0
TRIBAL RECORDS		
	INDIAN RESERV INDIAN ODI INDIAN LUST INDIAN UST INDIAN VCP	0 0 0 0
EDR PROPRIETARY RECORI	<u>os</u>	

NOTES:

Sites may be listed in more than one database

Manufactured Gas Plants

0

8 LAWSON'S TRUCK REPAIR 2411 W LUGONIA AVE REDLANDS, CA 92374

San Bern. Co. Permit S103820325 N/A

San Bern. Co. Permit:

Region: SAN BERNARDINO

Facility ID: FA0004392

LAWSON, MICHAEL K. Owner:

Permit Number: PT0009586

Permit Category: LIMITED QUANTITY GENERATOR

Facility Status: INACTIVE

Expiration Date: 2006-09-30 00:00:00

Region: SAN BERNARDINO

Facility ID: FA0004392

LAWSON, MICHAEL K. Owner:

Permit Number: PT0009587

Permit Category: HAZMAT HANDLER 0-10 EMPLOYEES

INACTIVE Facility Status:

Expiration Date: 2006-09-30 00:00:00

9 **CAPTIVE PLASTICS INC** 1255 RESEARCH DR REDLANDS, CA 92374

NPDES S104764643 San Bern. Co. Permit N/A **HAZNET EMI**

NPDES:

Npdes Number: CAS000001 Facility Status: Terminated Agency Id: Not reported

Region: Regulatory Measure Id: 349762 Order No: 97-03-DWQ Regulatory Measure Type: Enrollee Place Id: Not reported WDID: 8 361021711 Program Type: Industrial Adoption Date Of Regulatory Measure: Not reported Effective Date Of Regulatory Measure: 07/30/2008 **Expiration Date Of Regulatory Measure:** Not reported Termination Date Of Regulatory Measure: 04/07/2009

Berry Plastics

Discharge Address: 1255 Research Dr Discharge City: Redlands Discharge State: California Discharge Zip: 92379

San Bern. Co. Permit:

Discharge Name:

Region: SAN BERNARDINO

Facility ID: FA0001767

Owner: CAPTIVE PLASTICS INC

Permit Number: PT0005744

Permit Category: SPECIAL GENERATOR

Facility Status: INACTIVE

Expiration Date: 2009-08-31 00:00:00

Region: SAN BERNARDINO

Facility ID: FA0001767

CAPTIVE PLASTICS INC Owner:

CAPTIVE PLASTICS INC (Continued)

S104764643

Permit Number: PT0005745

Permit Category: HAZMAT HANDLER 0-10 EMPLOYEES

Facility Status: INACTIVE

Expiration Date: 2009-08-31 00:00:00

HAZNET:

Year: 2009

Gepaid: CAL000274690
Contact: JOHN ISAAC
Telephone: 9097962528
Mailing Name: Not reported

Mailing Address: 4875 E HUNTER AVE
Mailing City, St, Zip: ANAHEIM, CA 928070000

Gen County: San Bernardino
TSD EPA ID: CAT080013352
TSD County: Los Angeles

Waste Category: Oil/water separation sludge

Disposal Method: OTHER RECOVERY OF RECLAMATION FOR REUSE INCLUDING ACID REGENERATION,

ORGANICS RECOVERY ECT

Tons: 0.6672 Facility County: San Bernardino

Year: 2009

Gepaid: CAL000274690
Contact: JOHN ISAAC
Telephone: 9097962528
Mailing Name: Not reported

Mailing Address: 4875 E HUNTER AVE
Mailing City,St,Zip: ANAHEIM, CA 928070000

Gen County: San Bernardino
TSD EPA ID: CAD028409019
TSD County: Los Angeles

Waste Category: Off-specification, aged or surplus inorganics

Disposal Method: STORAGE, BULKING, AND/OR TRANSFER OFF SITE--NO TREATMENT/REOVERY

(H010-H129) OR (H131-H135)

Tons: 0.1251 Facility County: San Bernardino

Year: 2009

Gepaid: CAL000274690
Contact: JOHN ISAAC
Telephone: 9097962528
Mailing Name: Not reported

Mailing Address: 4875 E HUNTER AVE Mailing City,St,Zip: ANAHEIM, CA 928070000

Gen County: San Bernardino
TSD EPA ID: CAD097030993
TSD County: Los Angeles

Waste Category: Off-specification, aged or surplus inorganics

Disposal Method: Not reported
Tons: Not reported
Facility County: San Bernardino

Year: 2009

 Gepaid:
 CAL000274690

 Contact:
 JOHN ISAAC

 Telephone:
 9097962528

CAPTIVE PLASTICS INC (Continued)

S104764643

Mailing Name: Not reported

Mailing Address: 4875 E HUNTER AVE
Mailing City,St,Zip: ANAHEIM, CA 928070000

Gen County: San Bernardino
TSD EPA ID: CAD097030993
TSD County: Los Angeles
Waste Category: Other organic solids

Disposal Method: STORAGE, BULKING, AND/OR TRANSFER OFF SITE--NO TREATMENT/REOVERY

(H010-H129) OR (H131-H135)

Tons: 0.5

Facility County: San Bernardino

Year: 2009

Gepaid: CAL000274690
Contact: JOHN ISAAC
Telephone: 9097962528
Mailing Name: Not reported

Mailing Address: 4875 E HUNTER AVE
Mailing City, St, Zip: ANAHEIM, CA 928070000

Gen County: San Bernardino
TSD EPA ID: CAT080013352
TSD County: Los Angeles

Waste Category: Waste oil and mixed oil

Disposal Method: OTHER RECOVERY OF RECLAMATION FOR REUSE INCLUDING ACID REGENERATION,

ORGANICS RECOVERY ECT

Tons: 1.9

Facility County: San Bernardino

Click this hyperlink while viewing on your computer to access 13 additional CA_HAZNET: record(s) in the EDR Site Report.

EMI:

 Year:
 1990

 County Code:
 36

 Air Basin:
 SC

 Facility ID:
 80349

 Air District Name:
 SC

 SIC Code:
 3089

Air District Name: SOUTH COAST AQMD

Community Health Air Pollution Info System: Not reported Consolidated Emission Reporting Rule: Not reported

Total Organic Hydrocarbon Gases Tons/Yr: 1
Reactive Organic Gases Tons/Yr: 1
Carbon Monoxide Emissions Tons/Yr: 0
NOX - Oxides of Nitrogen Tons/Yr: 0
SOX - Oxides of Sulphur Tons/Yr: 0
Particulate Matter Tons/Yr: 0
Part. Matter 10 Micrometers & Smllr Tons/Yr: 0

 Year:
 1993

 County Code:
 36

 Air Basin:
 SC

 Facility ID:
 80349

 Air District Name:
 SC

 SIC Code:
 3089

Air District Name: SOUTH COAST AQMD

Community Health Air Pollution Info System: Not reported

CAPTIVE PLASTICS INC (Continued)

S104764643

Consolidated Emission Reporting Rule: Not reported

Total Organic Hydrocarbon Gases Tons/Yr: 0
Reactive Organic Gases Tons/Yr: 0
Carbon Monoxide Emissions Tons/Yr: 0
NOX - Oxides of Nitrogen Tons/Yr: 0
SOX - Oxides of Sulphur Tons/Yr: 0
Particulate Matter Tons/Yr: 0
Part. Matter 10 Micrometers & Smllr Tons/Yr: 0

 Year:
 1995

 County Code:
 36

 Air Basin:
 SC

 Facility ID:
 80349

 Air District Name:
 SC

 SIC Code:
 3089

Air District Name: SOUTH COAST AQMD

Community Health Air Pollution Info System: Not reported Consolidated Emission Reporting Rule: Not reported

Total Organic Hydrocarbon Gases Tons/Yr: 0
Reactive Organic Gases Tons/Yr: 0
Carbon Monoxide Emissions Tons/Yr: 0
NOX - Oxides of Nitrogen Tons/Yr: 0
SOX - Oxides of Sulphur Tons/Yr: 0
Particulate Matter Tons/Yr: 0
Part. Matter 10 Micrometers & Smllr Tons/Yr: 0

9 CUCAMONGA MOLD 1251 RESEARCH DR REDLANDS, CA 92374 San Bern. Co. Permit S100933422 HAZNET N/A

San Bern. Co. Permit:

Region: SAN BERNARDINO

Facility ID: FA0002561

Owner: CUCAMONGA MOLD

Permit Number: PT0005322

Permit Category: LIMITED QUANTITY GENERATOR

Facility Status: INACTIVE

Expiration Date: 2003-09-30 00:00:00

HAZNET:

Year: 2002

Gepaid: CAL920944398

Contact: -Telephone: --

Mailing Name: Not reported

Mailing Address: 1251 RESEARCH DR
Mailing City,St,Zip: REDLANDS, CA 923744541

Gen County: San Bernardino
TSD EPA ID: Not reported
TSD County: San Bernardino

Waste Category: Aqueous solution with total organic residues less than 10 percent

Disposal Method: H01
Tons: 0.34
Facility County: Not reported

Year: 2001

Gepaid: CAL920944398

CUCAMONGA MOLD (Continued)

S100933422

Contact: -Telephone: --

Mailing Name: Not reported

Mailing Address: 1251 RESEARCH DR
Mailing City, St, Zip: REDLANDS, CA 923744541

Gen County: San Bernardino
TSD EPA ID: Not reported
TSD County: San Bernardino

Waste Category: Aqueous solution with total organic residues less than 10 percent

Disposal Method: H01 Tons: 0.15

Facility County: Not reported

Year: 2000

Gepaid: CAL920944398

Contact: LINCOLN MOLD & DIE CORPORATION

Telephone: 9082413344 Mailing Name: Not reported

Mailing Address: 1251 RESEARCH DR
Mailing City, St, Zip: REDLANDS, CA 923744541

Gen County: San Bernardino
TSD EPA ID: CAT080013352
TSD County: Los Angeles

Waste Category: Oil/water separation sludge

Disposal Method: R01 Tons: .9382

Facility County: San Bernardino

Year: 2000

Gepaid: CAL920944398

Contact: LINCOLN MOLD & DIE CORPORATION

Telephone: 9082413344
Mailing Name: Not reported

Mailing Address: 1251 RESEARCH DR
Mailing City,St,Zip: REDLANDS, CA 923744541

Gen County: San Bernardino
TSD EPA ID: CAT000613927
TSD County: San Bernardino

Waste Category: Aqueous solution with total organic residues less than 10 percent

Disposal Method: H01 Tons: .4125

Facility County: San Bernardino

Year: 1999

Gepaid: CAL920944398

Contact: LINCOLN MOLD & DIE CORPORATION

Telephone: 9082413344
Mailing Name: Not reported

Mailing Address: 1251 RESEARCH DR
Mailing City, St, Zip: REDLANDS, CA 923744541

Gen County: San Bernardino
TSD EPA ID: CAT000613927
TSD County: San Bernardino

Waste Category: Aqueous solution with total organic residues less than 10 percent

Disposal Method: H01
Tons: 0.5333
Facility County: San Bernardino

CUCAMONGA MOLD (Continued)

S100933422

Click this hyperlink while viewing on your computer to access 4 additional CA_HAZNET: record(s) in the EDR Site Report.

LOMA LINDA OIL COMPANY 1880 MOUNTAIN VIEW AVE

LOMA LINDA, CA 92354

UST U004061588 N/A

UST:

10

Facility ID: 14653

Latitude: 34.0671918383606 Longitude: -117.24391579628

10 LOMA LINDA VALERO 1880 MOUNTAIN VIEW AVE LOMA LINDA, CA 92354 LUST U003784742
San Bern. Co. Permit N/A
HAZNET

LUST REG 8:

Region: 8

County: San Bernardino
Regional Board: Santa Ana Region
Facility Status: Leak being confirmed

083603338T Case Number: Local Case Num: 98093 Case Type: Soil only Substance: 8006619, MTB Qty Leaked: Not reported Abate Method: Not reported Cross Street: 10 HWY Enf Type: Not reported Funding: Not reported

How Discovered: OM

How Stopped: Not reported Leak Cause: UNK Leak Source: Piping T0607100530 Global ID: How Stopped Date: Not reported Enter Date: 3/5/1999 Review Date: 1/1/1965 Prelim Assess: Not reported 11/29/1998 Discover Date: **Enforcement Date:** Not reported Close Date: Not reported Workplan: Not reported Pollution Char: Not reported Remed Plan: Not reported Remed Action: Not reported Not reported Monitoring: Enter Date: 3/5/1999 **GW Qualifies:** ND Soil Qualifies: Not reported

Soil Qualifies: Not reported
Operator: Not reported
Facility Contact: Not reported
Interim: Not reported
Oversite Program: LUST
Latitude: 34.0697453
Longitude: -117.2438064

LOMA LINDA VALERO (Continued)

U003784742

MTBE Date: 12/16/2004

Max MTBE GW: 0
MTBE Concentration: 0

Max MTBE Soil: Not reported

MTBE Fuel: 0

MTBE Tested: MTBE Detected. Site tested for MTBE & MTBE detected

MTBE Class: *
Staff: TME
Staff Initials: JC3

Lead Agency: Local Agency
Local Agency: 36000L

Hydr Basin #: UPPER SANTA ANA VALL

Beneficial: MUN Priority: A2

Cleanup Fund Id: Not reported Work Suspended: Not reported Summary: Not reported

San Bern. Co. Permit:

Region: SAN BERNARDINO

Facility ID: FA0008990

Owner: NEW CINGULAR WIRELESS PCS, LLC

Permit Number: PT0015857

Permit Category: HAZMAT HANDLER - UNSTAFFED REMOTE FACILITY

Facility Status: ACTIVE

Expiration Date: 2012-08-31 00:00:00

HAZNET:

Year: 2008

Gepaid: CAL000310492

Contact: ZAKARIA HAGGAG - OWNER

Telephone: 9097966452 Mailing Name: Not reported

Mailing Address: 1880 MOUNTAIN VIEW AVE Mailing City,St,Zip: LOMA LINDA, CA 923541728

Gen County: San Bernardino
TSD EPA ID: CAD028409019
TSD County: Los Angeles

Waste Category: Aqueous solution with total organic residues less than 10 percent
Disposal Method: FUEL BLENDING PRIOR TO ENERGY RECOVERY AT ANOTHER SITE

Tons: 1.26

Facility County: San Bernardino

10 LOMA LINDA OIL CORPORATION 1880 MOUNTAIN VIEW LOMA LINDA, CA 92354

LUST S103975125 HAZNET N/A

LUST:

 Region:
 STATE

 Global Id:
 T0607100530

 Latitude:
 34.0697453

 Longitude:
 -117.2438064

 Case Type:
 LUST Cleanup Site

 Status:
 Completed - Case Closed

Status Date: 10/14/2005

Lead Agency: SAN BERNARDINO COUNTY LOP

Case Worker: JC3

LOMA LINDA OIL CORPORATION (Continued)

S103975125

Local Agency: SAN BERNARDINO COUNTY LOP

RB Case Number: 083603338T LOC Case Number: 98093 File Location: Local Agency

Potential Media Affect: Soil

Potential Contaminants of Concern: Gasoline, Fuel Oxygenates

Site History: Not reported

Click here to access the California GeoTracker records for this facility:

LUST:

Global Id: T0607100530

Contact Type: Local Agency Caseworker Contact Name: JACKSON CRUTSINGER

Organization Name: SAN BERNARDINO COUNTY LOP

Address: 620 SOUTH E STREET
City: SAN BERNARDINO
Email: jcrutsinger@sbcfire.org

Phone Number: 9093868419

Global Id: T0607100530

Contact Type: Regional Board Caseworker
Contact Name: TOM E. MBEKE-EKANEM

Organization Name: SANTA ANA RWQCB (REGION 8)
Address: 3737 MAIN STREET, SUITE 500

City: RIVERSIDE

Email: tmbeke-ekanem@waterboards.ca.gov

Phone Number: 9513202007

LUST:

 Global Id:
 T0607100530

 Action Type:
 Other

 Date:
 01/01/1950

 Action:
 Leak Reported

 Global Id:
 T0607100530

 Action Type:
 REMEDIATION

 Date:
 01/01/1950

Action: Soil Vapor Extraction w/Other

 Global Id:
 T0607100530

 Action Type:
 Other

 Date:
 01/01/1950

 Action:
 Leak Discovery

HAZNET:

Year: 2003

Gepaid: CAC002105728
Contact: SAMIR HAGGAG
Telephone: 9098457735
Mailing Name: Not reported

Mailing Address: 1880 MOUNTAIN VIEW
Mailing City,St,Zip: LOMA LINDA, CA 923540000

Gen County: San Bernardino
TSD EPA ID: CAD982484933
TSD County: San Bernardino

LOMA LINDA OIL CORPORATION (Continued)

S103975125

U001575155

N/A

Waste Category: Other empty containers 30 gallons or more

Disposal Method: D99 Tons: 2

Facility County: San Bernardino

Year: 1998

Gepaid: CAC002105728

Contact: LOMA LINDA OIL CORPORATION

Telephone: 9098457735 Mailing Name: Not reported

Mailing Address: 1880 MOUNTAIN VIEW
Mailing City,St,Zip: LOMA LINDA, CA 923540000

Gen County: San Bernardino
TSD EPA ID: CAD028409019
TSD County: Los Angeles

Waste Category: Aqueous solution with total organic residues 10 percent or more

Disposal Method: T01 Tons: .6255

Facility County: San Bernardino

11 HAGER SUPPLY CO. 10100 MOUNTAIN VIEW AVE LOMA LINDA, CA 92354

HIST UST:

Region: STATE
Facility ID: 0000007363
Facility Type: Other

Facility Type: Other
Other Type: PRIVATE EQUIP

Total Tanks: 0002

Contact Name: RAMON RIVAS
Telephone: 7147941298
Owner Name: HAGER SUPPLY CO

Owner Name: HAGER SU Owner Address: P O 676

Owner City, St, Zip: MENTONE, CA 92359

Tank Num: 001 Container Num: 2 1964 Year Installed: Tank Capacity: 00001000 **PRODUCT** Tank Used for: Type of Fuel: DIESEL Tank Construction: Not reported Leak Detection: None

Tank Num: 002
Container Num: 1
Year Installed: 1964
Tank Capacity: 00001000
Tank Used for: PRODUCT
Type of Fuel: REGULAR
Tank Construction: Not reported
Leak Detection: None

HIST UST

12 **HOLISTICS OPTIONS VETERINARY CARE** 25837 BUSINESS CENTER DR STE C REDLANDS, CA 92374

San Bern. Co. Permit S104771358

N/A

San Bern. Co. Permit:

Region: SAN BERNARDINO Facility ID: FA0006786 MODGLIN, NANCY Owner:

Permit Number: PT0006681

Permit Category: LIMITED QUANTITY GENERATOR

Facility Status: ACTIVE

Expiration Date: 2012-05-31 00:00:00

TRI CITY PET HOSPITAL 12 25837 BUSINESS CENTER DR

LOMA LINDA, CA 92374 San Bern. Co. Permit:

> Region: SAN BERNARDINO

Facility ID: FA0006787 MODGLIN, NANCY Owner:

Permit Number: PT0008817

Permit Category: LIMITED QUANTITY GENERATOR

Facility Status: INACTIVE

Expiration Date: 2004-04-30 00:00:00

26021 BUSINESS CENTER DR REDLANDS, CA 92374

PROC:

NEXCYCLE

13

PR0373 Certification Number: Effective Date: 07/16/2003

Aluminum: Υ Glass: Υ Plastic: Υ BiMetal:

As Of: 12/12/2011

ZAK'S MOBIL 14 **10260 MOUNTAIN VIEW** LOMA LINDA, CA 92354

HIST UST:

STATE Region: Facility ID: 00000067096 Facility Type: Gas Station Other Type: Not reported

Total Tanks: 0004

HAMID POSTCHY Contact Name: 7147961122 Telephone: LOMA LINDA OIL CO. Owner Name: Owner Address: 10260 MOUNTAIN VIEW Owner City, St, Zip: LOMA LINDA, CA 92354

Tank Num: 001 Container Num: 1

San Bern. Co. Permit S106911151 N/A

> HIST UST U001575161 N/A

PROC S109467173

N/A

ZAK'S MOBIL (Continued)

U001575161

Year Installed: 1984
Tank Capacity: 00005000
Tank Used for: WASTE
Type of Fuel: 4

Tank Construction: /16 2 inches Leak Detection: Vapor Sniff Well

Tank Num: 002
Container Num: 2
Year Installed: 1984
Tank Capacity: 00010000
Tank Used for: PRODUCT
Type of Fuel: PREMIUM
Tank Construction: 5/16 inches
Leak Detection: Vapor Sniff Well

Tank Num: 003 Container Num: 3 Year Installed: 1984 Tank Capacity: 00010000 Tank Used for: **PRODUCT** Type of Fuel: UNLEADED Tank Construction: 5/16 inches Leak Detection: Vapor Sniff Well

Tank Num: 004
Container Num: 4
Year Installed: 1984
Tank Capacity: 00010000
Tank Used for: PRODUCT
Type of Fuel: REGULAR
Tank Construction: 5/16 inches
Leak Detection: Vapor Sniff Well

14 LOMA LINDA OIL COMPANY 10260 MOUNTAIN VIEW LOMA LINDA, CA 92354 CA FID UST S101591037 SWEEPS UST N/A

CA FID UST:

Facility ID: 36000946
Regulated By: UTNKA
Regulated ID: 00067096
Cortese Code: Not reported
SIC Code: Not reported
Facility Phone: Not reported
Mail To: Not reported

Mailing Address: 10260 MOUNTAIN VIEW

Mailing Address 2: Not reported
Mailing City,St,Zip: LOMA LINDA 92354

Contact: Not reported
Contact Phone: Not reported
DUNs Number: Not reported
NPDES Number: Not reported
EPA ID: Not reported
Comments: Not reported
Status: Active

LOMA LINDA OIL COMPANY (Continued)

S101591037

SWEEPS UST:

Status: Α Comp Number: 67096 Number: 9 Board Of Equalization: 44-021461 Ref Date: 07-28-92 Act Date: 07-28-92 Created Date: 02-29-88 Tank Status: Α Owner Tank Id:

Swrcb Tank Id: 36-000-067096-000001

4

Actv Date: 07-07-88 Capacity: 5000 M.V. FUEL Tank Use: Stg: DIESEL Content: Number Of Tanks:

Status: Α Comp Number: 67096 Number:

Board Of Equalization: 44-021461 Ref Date: 07-28-92 Act Date: 07-28-92 Created Date: 02-29-88 Tank Status: Α Owner Tank Id:

36-000-067096-000002 Swrcb Tank Id:

Actv Date: 07-07-88 10000 Capacity: Tank Use: M.V. FUEL

Stg:

REG UNLEADED Content: Number Of Tanks: Not reported

Status: Α 67096 Comp Number: Number:

Board Of Equalization: 44-021461 07-28-92 Ref Date: Act Date: 07-28-92 02-29-88 Created Date: Tank Status: Α

Owner Tank Id:

Swrcb Tank Id: 36-000-067096-000003

Actv Date: 07-07-88 10000 Capacity: Tank Use: M.V. FUEL

Stg:

Content: **REG UNLEADED** Number Of Tanks: Not reported

Status: Α 67096 Comp Number: Number:

Board Of Equalization: 44-021461 Ref Date: 07-28-92

LOMA LINDA OIL COMPANY (Continued)

S101591037

Act Date: 07-28-92
Created Date: 02-29-88
Tank Status: A
Owner Tank Id: 4

Swrcb Tank Id: 36-000-067096-000004

 Actv Date:
 07-07-88

 Capacity:
 10000

 Tank Use:
 M.V. FUEL

Stg: P
Content: LEADED
Number Of Tanks: Not reported

15 CONVERSE CONSULTANTS 10391 CORPORATE DR REDLANDS, CA 92374 San Bern. Co. Permit S104765519 HAZNET N/A

San Bern. Co. Permit:

Region: SAN BERNARDINO

Facility ID: FA0002492

Owner: CONVERSE CONSULTANTS

Permit Number: PT0006864

Permit Category: LIMITED QUANTITY GENERATOR

Facility Status: ACTIVE

Expiration Date: 2012-09-30 00:00:00

HAZNET:

Year: 2004

Gepaid: CAC002573821 Contact: WILLIAM RAGSDALE

Telephone: 9092645145 Mailing Name: Not reported

Mailing Address: 10391 CORPORATE DR
Mailing City,St,Zip: REDLANDS, CA 92374
Gen County: San Bernardino

TSD EPA ID: CAD044429835
TSD County: Los Angeles

Waste Category: Unspecified organic liquid mixture

Disposal Method: D99 Tons: 0

Facility County: Not reported

16 STERICYCLE, INC 10390 ENTERPRISE DR. REDLAND, CA 92374 MWMP S109518216 N/A

MWMP:

Facility Type: MEDICAL WASTE TRANSPORTERS

Sr No: 70

Contact Name: Not reported
Contact Phone: 800-755-3291
Method: Not reported
Registration Number: 3400

16 HYDRO TEK SYSTEMS, INC. 10418 ENTERPRISE DR REDLANDS, CA 92374 San Bern. Co. Permit S104767059 N/A

San Bern. Co. Permit:

Region: SAN BERNARDINO
Facility ID: FA0003892
Owner: KOEN, JOHN JR
Permit Number: PT0006647

Permit Category: SPECIAL GENERATOR

Facility Status: INACTIVE

Expiration Date: 2007-04-30 00:00:00

Region: SAN BERNARDINO
Facility ID: FA0003892
Owner: KOEN, JOHN JR
Permit Number: PT0006644

Permit Category: HAZMAT HANDLER 11-25 EMPLOYEES (W/GEN PRMT)

Facility Status: INACTIVE

Expiration Date: 2007-04-30 00:00:00

17 SCE-TIMOTEO SUBSTATION MT. VIEW & REDLANDS BLVD REDLANDS, CA 92374 AST S105047567 San Bern. Co. Permit N/A

AST:

Owner: SOUTHERN CALIFORNIA EDISON

Total Gallons: 21,845

Certified Unified Program Agencies: San Bernardino

San Bern. Co. Permit:

Region: SAN BERNARDINO

Facility ID: FA0000284

Owner: SOUTHERN CALIFORNIA EDISON

Permit Number: PT0020837

Permit Category: APSA EXEMPT TANK(S)

Facility Status: ACTIVE

Expiration Date: 2012-02-28 00:00:00

Region: SAN BERNARDINO

Facility ID: FA0000284

Owner: SOUTHERN CALIFORNIA EDISON

Permit Number: PT0022735
Permit Category: EPCRA FACILITY

Facility Status: ACTIVE

Expiration Date: 2012-02-28 00:00:00

Region: SAN BERNARDINO

Facility ID: FA0000284

Owner: SOUTHERN CALIFORNIA EDISON

Permit Number: PT0000381

Permit Category: HAZMAT HANDLER 0-10 EMPLOYEES

Facility Status: ACTIVE

Expiration Date: 2012-02-28 00:00:00

17 SCOTT YANG LUST S103647052 25694 REDLANDS HAZNET N/A LOMA LINDA, CA 92354

LUST:

Region: STATE
Global Id: T0607100443
Latitude: 34.0630604
Longitude: -117.2438061
Case Type: LUST Cleanup Site
Status: Completed - Case Closed

Status Date: 09/11/2001

Lead Agency: SAN BERNARDINO COUNTY LOP

Case Worker: LH6

Local Agency: Not reported RB Case Number: 083603002T LOC Case Number: 97014 File Location: Local Agency Potential Media Affect: Soil Potential Contaminants of Concern: Gasoline Site History: Not reported

Click here to access the California GeoTracker records for this facility:

LUST:

Global Id: T0607100443

Contact Type: Regional Board Caseworker

Contact Name: CARL BERNHARDT

Organization Name: SANTA ANA RWQCB (REGION 8)
Address: 3737 MAIN STREET, SUITE 500

City: RIVERSIDE

Email: cbernhardt@waterboards.ca.gov

Phone Number: 9517824495

LUST:

 Global Id:
 T0607100443

 Action Type:
 Other

 Date:
 01/01/1950

 Action:
 Leak Stopped

 Global Id:
 T0607100443

 Action Type:
 Other

 Date:
 01/01/1950

 Action:
 Leak Reported

 Global Id:
 T0607100443

 Action Type:
 Other

 Date:
 01/01/1950

 Action:
 Leak Discovery

HAZNET:

Year: 1997

Gepaid: CAC001259768
Contact: SCOTT YANG
Telephone: 0000000000
Mailing Name: Not reported
Mailing Address: 273 VIKING AVE
Mailing City,St,Zip: BREA, CA 926210000

SCOTT YANG (Continued) \$103647052

Gen County: San Bernardino
TSD EPA ID: CAT080013352
TSD County: Los Angeles
Waste Category: Tank bottom waste

Disposal Method: R01 Tons: 1.0425

Facility County: San Bernardino

17 CRAFTON MOTORS (FORMER) 25694

LOMA LINDA, CA 92354

HIST CORTESE \$101591691 LUST N/A CA FID UST SWEEPS UST

CORTESE:

Region: CORTESE
Facility County Code: 36
Reg By: LTNKA
Reg Id: 083603002T

LUST REG 8:

Region: 8

County: San Bernardino Regional Board: Santa Ana Region

Facility Status: Preliminary site assessment workplan submitted

Case Number: 083603002T Local Case Num: 97014 Case Type: Soil only Substance: Gasoline Qty Leaked: Not reported Abate Method: Not reported MOUNTAIN VIEW Cross Street: Enf Type: Not reported Funding: Not reported How Discovered: Tank Closure How Stopped: Not reported Leak Cause: Not reported Leak Source: Not reported Global ID: T0607100443 How Stopped Date: 2/18/1997 Enter Date: 6/20/1997 2/18/1997 Review Date: Not reported Prelim Assess: Discover Date: 2/18/1997 Not reported **Enforcement Date:** Close Date: Not reported Workplan: 4/11/1997 Pollution Char: Not reported

Monitoring: Not reported Enter Date: 6/20/1997 **GW Qualifies:** Not reported Soil Qualifies: Not reported Operator: Not reported **Facility Contact:** Not reported Not reported Interim: Oversite Program: LUST

Not reported

Not reported

Remed Plan:

Remed Action:

CRAFTON MOTORS (FORMER) (Continued)

S101591691

Latitude: 34.0630276 Longitude: -117.2438623 MTBE Date: Not reported Max MTBE GW: Not reported

MTBE Concentration:

Max MTBE Soil: Not reported

MTBE Fuel:

MTBE Tested: Site NOT Tested for MTBE.Includes Unknown and Not Analyzed.

MTBE Class: CAB Staff: Staff Initials: LH6

Lead Agency: Local Agency

Local Agency: 36000L

Hydr Basin #: UPPER SANTA ANA VALL

Beneficial: Not reported Priority: Not reported Cleanup Fund Id: Not reported Work Suspended: Not reported WASTE OIL ALSO Summary:

CA FID UST:

Facility ID: 36008660 Regulated By: **UTNKA** Regulated ID: Not reported Cortese Code: Not reported SIC Code: Not reported Facility Phone: Not reported Mail To: Not reported

Mailing Address: 1419 WENTWORTH AVE

Mailing Address 2: Not reported Mailing City, St, Zip: LOMA LINDA 92354

Contact: Not reported Contact Phone: Not reported Not reported **DUNs Number:** NPDES Number: Not reported EPA ID: Not reported Comments: Not reported Status: Active

SWEEPS UST:

Status: Α Comp Number: 14017 Number:

Board Of Equalization: 44-020534 Ref Date: 03-24-92 Act Date: 03-24-92 09-16-88 Created Date: Tank Status:

Owner Tank Id: Not reported

Swrcb Tank Id: 36-000-014017-000001

Actv Date: 09-16-88 Capacity:

Tank Use:

UNKNOWN

Stg:

Content: UNKNOWN

Number Of Tanks:

17 PRESTIGE STATIONS INC #705 25715 REDLANDS BLVD REDLANDS, CA 92373 LUST U001575450 HIST UST N/A

LUST:

 Region:
 STATE

 Global Id:
 T0607100322

 Latitude:
 34.0630185

 Longitude:
 -117.2255106

 Case Type:
 LUST Cleanup Site

 Status:
 Completed - Case Closed

Status Date: 06/11/2003

Lead Agency: SAN BERNARDINO COUNTY LOP

Case Worker: CB5

Local Agency: SAN BERNARDINO COUNTY LOP

RB Case Number: 083602433T
LOC Case Number: 94007
File Location: Local Agency
Potential Media Affect: Soil
Potential Contaminants of Concern: Gasoline
Site History: Not reported

Click here to access the California GeoTracker records for this facility:

LUST:

Global Id: T0607100322

Contact Type: Regional Board Caseworker

Contact Name: VALERIE JAHN-BULL

Organization Name: SANTA ANA RWQCB (REGION 8)
Address: 3737 MAIN STREET, SUITE 500

City: RIVERSIDE

Email: vjahn-bull@waterboards.ca.gov

Phone Number: 9517824903

Global Id: T0607100322

Contact Type: Local Agency Caseworker Contact Name: CURTIS BRUNDAGE

Organization Name: SAN BERNARDINO COUNTY LOP

Address: 620 SOUTH E STREET
City: SAN BERNARDINO
Email: cbrundage@sbcfire.org

Phone Number: 9093868419

LUST:

 Global Id:
 T0607100322

 Action Type:
 Other

 Date:
 01/01/1950

 Action:
 Leak Stopped

 Global Id:
 T0607100322

 Action Type:
 Other

 Date:
 01/01/1950

 Action:
 Leak Reported

 Global Id:
 T0607100322

 Action Type:
 REMEDIATION

 Date:
 01/01/1950

Action: Excavate and Dispose

PRESTIGE STATIONS INC #705 (Continued)

U001575450

 Global Id:
 T0607100322

 Action Type:
 REMEDIATION

 Date:
 01/01/1950

 Action:
 Vacuum Extract

 Global Id:
 T0607100322

 Action Type:
 Other

 Date:
 01/01/1950

 Action:
 Leak Discovery

HIST UST:

Region: STATE
Facility ID: 00000026822
Facility Type: Gas Station
Other Type: Not reported
Total Tanks: 0003
Contact Name: Not reported
Telephone: 0000000000

Owner Name: ARCO PETROLEUM PRODUCTS CO.
Owner Address: 515 SOUTH FLOWER STREET
Owner City, St, Zip: LOS ANGELES, CA 90071

Tank Num: 001

Container Num: 0000000001
Year Installed: Not reported
Tank Capacity: 00010000
Tank Used for: PRODUCT
Type of Fuel: REGULAR
Tank Construction: 0000240 inches
Leak Detection: Stock Inventor, 10

Tank Num: 002

Container Num: 0000000002
Year Installed: Not reported
Tank Capacity: 00010000
Tank Used for: PRODUCT
Type of Fuel: UNLEADED
Tank Construction: 0000240 inches
Leak Detection: Stock Inventor, 10

Tank Num: 003

Container Num: 0000000003
Year Installed: Not reported
Tank Capacity: 00010000
Tank Used for: PRODUCT
Type of Fuel: PREMIUM
Tank Construction: U000240 inches
Leak Detection: Stock Inventor, 10

17 ARCO #5205 25715

REDLANDS, CA 92373

HIST CORTESE LUST CA FID UST SWEEPS UST S101591376 N/A

CORTESE:

Region: CORTESE
Facility County Code: 36
Reg By: LTNKA
Reg Id: 083602433T

LUST REG 8:

Region: 8

County: San Bernardino
Regional Board: Santa Ana Region
Facility Status: Pollution Characterization

Case Number: 083602433T 94007 Local Case Num: Case Type: Soil only Substance: Gasoline Qty Leaked: Not reported Not reported Abate Method: Cross Street: MT. VIEW Enf Type: Not reported Funding: Not reported How Discovered: Tank Closure How Stopped: Not reported Leak Cause: UNK Leak Source:

UNK Global ID: T0607100322 How Stopped Date: 10/26/1993 Enter Date: 6/14/1994 Review Date: 10/26/1993 Prelim Assess: Not reported Discover Date: 9/8/1993 Not reported **Enforcement Date:** Close Date: Not reported Workplan: 3/2/1994 Pollution Char: 1/1/1965 Remed Plan: Not reported Remed Action: Not reported Not reported Monitoring: Enter Date: 6/14/1994

GW Qualifies: = Soil Qualifies: ND

Operator: Not reported Facility Contact: Not reported Interim: Not reported Oversite Program: LUST Latitude: 34.0628076 Longitude: -117.2434413 MTBE Date: 11/30/2001 Max MTBE GW: 1.2

MAX MTBE GW: 1.

MTBE Concentration: 0

Max MTBE Soil: 0

MTBE Fuel: 1

MTBE Tested: MTBE Detected. Site tested for MTBE & MTBE detected

MTBE Class: *
Staff: VJJ

ARCO #5205 (Continued) S101591376

Staff Initials: CB5

Local Agency Lead Agency:

Local Agency: 36000L

Hydr Basin #: UPPER SANTA ANA VALL

Beneficial: Not reported Priority: Not reported Cleanup Fund Id: Not reported Work Suspended: Not reported

OTHER RESPONSIBLE PARTY - PRESTIGE STATION, INC., P.O. BOX 6225, CERRITOS, CA Summary:

90701

CA FID UST:

36005781 Facility ID: Regulated By: **UTNKA** Regulated ID: 00026822 Not reported Cortese Code: SIC Code: Not reported Facility Phone: Not reported Mail To: Not reported

Mailing Address: 25715 REDLANDS BLVD

Mailing Address 2: Not reported Mailing City, St, Zip: **REDLANDS 92373** Contact: Not reported Not reported Contact Phone: **DUNs Number:** Not reported NPDES Number: Not reported EPA ID: Not reported Not reported Comments: Active Status:

SWEEPS UST:

Status: Α Comp Number: 26822 Number: 1

Board Of Equalization: 44-000506 Ref Date: 07-28-92 Act Date: 06-13-94 Created Date: 02-29-88 Tank Status: Owner Tank Id: 4-94

36-000-026822-000004 Swrcb Tank Id:

Actv Date: 06-13-94 Capacity: 10000 Tank Use: M.V. FUEL

Stg:

PRM UNLEADED Content:

Number Of Tanks:

Status: Α Comp Number: 26822 Number:

Board Of Equalization: 44-000506 Ref Date: 07-28-92 Act Date: 06-13-94 Created Date: 02-29-88 Tank Status: Α

ARCO #5205 (Continued) \$101591376

Owner Tank Id: 3-94

Swrcb Tank Id: 36-000-026822-000005

 Actv Date:
 06-13-94

 Capacity:
 10000

 Tank Use:
 M.V. FUEL

Stg: F

Content: REG UNLEADED Number Of Tanks: Not reported

 Status:
 A

 Comp Number:
 26822

 Number:
 1

 Board Of Equalization:
 44-000506

 Ref Date:
 07-28-92

 Ref Date:
 07-28-92

 Act Date:
 06-13-94

 Created Date:
 02-29-88

 Tank Status:
 A

 Owner Tank Id:
 2-94

Swrcb Tank Id: 36-000-026822-000006

Actv Date: 06-13-94 Capacity: 10000 Tank Use: M.V. FUEL

Stg: F

Content: REG UNLEADED Number Of Tanks: Not reported

Status: A
Comp Number: 26822
Number: 1

 Board Of Equalization:
 44-000506

 Ref Date:
 07-28-92

 Act Date:
 06-13-94

 Created Date:
 02-29-88

 Tank Status:
 A

 Owner Tank Id:
 1-94

Swrcb Tank Id: 36-000-026822-000007

Actv Date: 06-13-94 Capacity: 10000 Tank Use: M.V. FUEL

Stg:

Content: REG UNLEADED Number Of Tanks: Not reported

Status: Not reported Comp Number: 26822 Number: Not reported 44-000506 Board Of Equalization: Ref Date: Not reported Act Date: Not reported Created Date: Not reported Tank Status: Not reported Owner Tank Id: Not reported

Swrcb Tank Id: 36-000-026822-000001

Actv Date: Not reported Capacity: 10000 Tank Use: M.V. FUEL Stg: PRODUCT

ARCO #5205 (Continued) \$101591376

Content: LEADED Number Of Tanks: 3

Status: Not reported Comp Number: 26822 Number: Not reported Board Of Equalization: 44-000506 Ref Date: Not reported Act Date: Not reported Created Date: Not reported Tank Status: Not reported Owner Tank Id: Not reported

Swrcb Tank Id: 36-000-026822-000002

Actv Date: Not reported
Capacity: 10000
Tank Use: M.V. FUEL
Stg: PRODUCT
Content: REG UNLEADED
Number Of Tanks: Not reported

Status: Not reported Comp Number: 26822 Number: Not reported 44-000506 Board Of Equalization: Ref Date: Not reported Act Date: Not reported Created Date: Not reported Tank Status: Not reported Owner Tank Id: Not reported

Swrcb Tank Id: 36-000-026822-000003

Actv Date: Not reported
Capacity: 10000
Tank Use: M.V. FUEL
Stg: PRODUCT
Content: REG UNLEADED
Number Of Tanks: Not reported

18 KAISER PERMANENTE 25828 REDLANDS BLVD LOMA LINDA, CA 92373

San Bern. Co. Permit:

Region: SAN BERNARDINO

Facility ID: FA0004211

Owner: KAISER PERMANENTE

Permit Number: PT0006957

Permit Category: SPECIAL GENERATOR

Facility Status: INACTIVE

Expiration Date: 2009-07-31 00:00:00

San Bern. Co. Permit S102040776 N/A

18 CAMPER SHELL DEPOT 25877 REDLANDS BLVD REDLANDS, CA 92373 San Bern. Co. Permit S102819370 HAZNET N/A

San Bern. Co. Permit:

Region: SAN BERNARDINO

Facility ID: FA0001752

Owner: CAMPER SHELL DEPOT

Permit Number: PT0009679

Permit Category: HAZMAT HANDLER 0-10 EMPLOYEES (W/GEN PRMT)

Facility Status: INACTIVE

Expiration Date: 2010-04-30 00:00:00

Region: SAN BERNARDINO

Facility ID: FA0001752

Owner: CAMPER SHELL DEPOT

Permit Number: PT0009682

Permit Category: LIMITED QUANTITY GENERATOR

Facility Status: ACTIVE

Expiration Date: 2012-04-30 00:00:00

Region: SAN BERNARDINO

Facility ID: FA0001752

Owner: CAMPER SHELL DEPOT

Permit Number: PT0021695

Permit Category: WASTE-GENERATING RECYCLER (ONSITE)

Facility Status: ACTIVE

Expiration Date: 2012-04-30 00:00:00

HAZNET:

Year: 2009

Gepaid: CAL000112976

Contact: GARTH HUFFAKER-OWNER

Telephone: 9097967238 Mailing Name: Not reported

Mailing Address: 25877 REDLANDS BLVD
Mailing City, St, Zip: REDLANDS, CA 923730000

Gen County: San Bernardino
TSD EPA ID: CAD982444481
TSD County: San Bernardino
Waste Category: Other organic solids

Disposal Method: STORAGE, BULKING, AND/OR TRANSFER OFF SITE--NO TREATMENT/REOVERY

(H010-H129) OR (H131-H135)

Tons: 0.1

Facility County: San Bernardino

Year: 2002

Gepaid: CAL000112976

Contact: GARTH HUFFAKER-OWNER

Telephone: 9097967238 Mailing Name: Not reported

Mailing Address: 25877 REDLANDS BLVD
Mailing City, St, Zip: REDLANDS, CA 923730000

Gen County: San Bernardino
TSD EPA ID: Not reported
TSD County: Los Angeles

Waste Category: Unspecified solvent mixture

Disposal Method: R01 Tons: 0.77

CAMPER SHELL DEPOT (Continued)

S102819370

Facility County: Not reported

Year: 2001

Gepaid: CAL000112976

Contact: GARTH HUFFAKER-OWNER

Telephone: 9097967238 Mailing Name: Not reported

Mailing Address: 25877 REDLANDS BLVD
Mailing City,St,Zip: REDLANDS, CA 923730000

Gen County: San Bernardino
TSD EPA ID: Not reported
TSD County: Los Angeles

Waste Category: Unspecified solvent mixture

Disposal Method: R01 Tons: 3.39

Facility County: Not reported

Year: 2000

Gepaid: CAL000112976
Contact: GARTH HUFFAKER
Telephone: 0000000000

Mailing Name: Not reported

Mailing Address: 25877 REDLANDS BLVD
Mailing City, St, Zip: REDLANDS, CA 923730000

Gen County: San Bernardino
TSD EPA ID: CAD008302903
TSD County: Los Angeles

Waste Category: Unspecified solvent mixture

Disposal Method: R01
Tons: 2.7768
Facility County: San Bernardino

Year: 1999

Gepaid: CAL000112976
Contact: GARTH HUFFAKER
Telephone: 000000000

Telephone: 0000000000 Mailing Name: Not reported

Mailing Address: 25877 REDLANDS BLVD
Mailing City,St,Zip: REDLANDS, CA 923730000

Gen County: San Bernardino
TSD EPA ID: CAD008302903
TSD County: Los Angeles

Waste Category: Unspecified solvent mixture

Disposal Method: R01 Tons: 1.1675

Facility County: San Bernardino

<u>Click this hyperlink</u> while viewing on your computer to access 6 additional CA_HAZNET: record(s) in the EDR Site Report.

19 DEE & WALT'S AUTO MAINTENANCE 10537 MT. VIEW AVE REDLANDS, CA 92373 CA FID UST SWEEPS UST San Bern. Co. Permit HAZNET S101591640 N/A

CA FID UST:

Facility ID: 36008555 Regulated By: UTNKA Regulated ID: Not reported Cortese Code: Not reported SIC Code: Not reported Facility Phone: Not reported Mail To: Not reported Mailing Address: 25 W PALM LN Mailing Address 2: Not reported Mailing City, St, Zip: REDLANDS 92373 Contact: Not reported Contact Phone: Not reported **DUNs Number:** Not reported NPDES Number: Not reported Not reported EPA ID: Not reported

SWEEPS UST:

Comments: Status:

Status: Not reported
Comp Number: 11330
Number: Not reported

Board Of Equalization: 44-020329
Ref Date: Not reported
Act Date: Not reported
Created Date: Not reported
Tank Status: Not reported
Owner Tank Id: Not reported

Swrcb Tank Id: 36-000-011330-000001

Active

Actv Date: Not reported Capacity: 900 Tank Use: OIL Stg: WASTE Content: WASTE OIL

Number Of Tanks: 1

San Bern. Co. Permit:

Region: SAN BERNARDINO
Facility ID: FA0002667
Owner: LUBBEN, JERRY
Permit Number: PT0002908

Permit Category: SPECIAL HANDLER

Facility Status: ACTIVE

Expiration Date: 2012-04-30 00:00:00

Region: SAN BERNARDINO
Facility ID: FA0002667
Owner: LUBBEN, JERRY
Permit Number: PT0002909

Permit Category: SPECIAL GENERATOR

Facility Status: ACTIVE

Expiration Date: 2012-04-30 00:00:00

DEE & WALT'S AUTO MAINTENANCE (Continued)

S101591640

HAZNET:

Year: 2004

Gepaid: CAL000050326 JERRY L LUBBEN Contact:

Telephone:

Mailing Name: Not reported

Mailing Address: 10537 MOUNTAIN VIEW AVE Mailing City, St, Zip: REDLANDS, CA 923730000

Gen County: San Bernardino TSD EPA ID: IND000646943

TSD County:

Waste Category: Hydrocarbon solvents (benzene, hexane, Stoddard, Etc.)

Disposal Method: D80 Tons: 0.22

Facility County: Not reported

Year: 1993

CAL000050326 Gepaid: Contact: Not reported Telephone: 000000000 Mailing Name: Not reported

Mailing Address: 10537 MOUNTAIN VIEW AVE Mailing City, St, Zip: REDLANDS, CA 923730000

Gen County: San Bernardino TSD EPA ID: CAT080013352 TSD County: Los Angeles

Waste oil and mixed oil Waste Category:

Disposal Method: R01 .3336 Tons:

Facility County: San Bernardino

MOUNTAIN VIEW CLEANERS 21 11175 MOUNTAIN VIEW AVE STE B LOMA LINDA, CA 92354

San Bern. Co. Permit:

Region: SAN BERNARDINO

Facility ID: FA0011872

Owner: MOUNTAIN VIEW CLEANERS

Permit Number: PT0020705

Permit Category: SPECIAL GENERATOR

Facility Status: **ACTIVE**

Expiration Date: 2009-10-31 00:00:00

SAN BERNARDINO Region:

Facility ID: FA0011872

MOUNTAIN VIEW CLEANERS Owner:

Permit Number: PT0020704 Permit Category: SPECIAL HANDLER

Facility Status: **ACTIVE**

Expiration Date: 2009-10-31 00:00:00

San Bern, Co. Permit

S109349341

N/A

21 **MOUNTAIN VIEW CLEANERS** 11175 MT VIEW SUITE B LOMA LINDA, CA 92354

DRYCLEANERS S103978518 **HAZNET** N/A

DRYCLEANERS:

EPA Id: CAD982343147

NAICS Code: 81232

NAICS Description: Drycleaning and Laundry Services (except Coin-Operated)

SIC Code: 7211

SIC Description: Power Laundries, Family and Commercial

Create Date: 06/17/1988

Facility Active: No

Inactive Date: 06/30/2002 Facility Addr2: Not reported Mailing Name: Not reported

Mailing Address: 11175 MOUNTAIN VIEW AVE STE B

Mailing Address 2: Not reported Mailing State: CA

Mailing Zip: 923543819

Owner Name: Owner Address:

Owner Address 2: Not reported Owner Telephone: 000000000

Contact Name: ALAN ROSEBERRY OWNER

Contact Address: 952 N PINE Contact Address 2: Not reported Contact Telephone: 9098758049

EPA Id: CAL000271619

NAICS Code:

NAICS Description: Drycleaning and Laundry Services (except Coin-Operated)

SIC Code:

SIC Description: Power Laundries, Family and Commercial

Create Date: 06/12/2003

Facility Active: No

Inactive Date: 06/30/2008 Facility Addr2: Not reported Mailing Name: Not reported

Mailing Address: 11175 MOUNTAIN VIEW STE B

Mailing Address 2: Not reported Mailing State: CA Mailing Zip: 92354

Owner Name:

KATHLEEN JOHNSON Owner Address: 11175 MOUNTAIN VIEW STE B

Owner Address 2: Not reported Owner Telephone: 9097966870

Contact Name: KATHLEEN JOHNSON

Contact Address: 11175 MOUNTAIN VIEW STE B

Not reported Contact Address 2: 9097966870 Contact Telephone:

HAZNET:

2003 Year:

Gepaid: CAD982343147

Contact: ALAN ROSEBERRY OWNER

Telephone: 9098758049 Mailing Name: Not reported

Mailing Address: 11175 MOUNTAIN VIEW AVE STE B Mailing City, St, Zip: LOMA LINDA, CA 923543819

MOUNTAIN VIEW CLEANERS (Continued)

S103978518

Gen County: San Bernardino
TSD EPA ID: CAT000613893
TSD County: San Bernardino
Waste Category: Not reported
Disposal Method: H01

Tons: Not reported Facility County: San Bernardino

Year: 2003

Gepaid: CAD982343147

Contact: ALAN ROSEBERRY OWNER

Telephone: 9098758049 Mailing Name: Not reported

Mailing Address: 11175 MOUNTAIN VIEW AVE STE B Mailing City, St, Zip: LOMA LINDA, CA 923543819

Gen County: San Bernardino TSD EPA ID: CAT000613893 TSD County: San Bernardino

Waste Category: Liquids with halogenated organic compounds >= 1,000 Mg./L

Disposal Method: Not reported Tons: 0.04

Facility County: San Bernardino

Year: 2003

Gepaid: CAD982343147

Contact: ALAN ROSEBERRY OWNER

Telephone: 9098758049
Mailing Name: Not reported

Mailing Address: 11175 MOUNTAIN VIEW AVE STE B Mailing City,St,Zip: LOMA LINDA, CA 923543819

Gen County: San Bernardino

TSD EPA ID: CAT000613893
TSD County: San Bernardino

Waste Category: Liquids with halogenated organic compounds >= 1,000 Mg./L

Disposal Method: H01 Tons: 0.1

Facility County: San Bernardino

Year: 2002

Gepaid: CAD982343147

Contact: ALAN ROSEBERRY OWNER

Telephone: 9098758049 Mailing Name: Not reported

Mailing Address: 11175 MOUNTAIN VIEW AVE STE B Mailing City,St,Zip: LOMA LINDA, CA 923543819

Gen County: San Bernardino
TSD EPA ID: Not reported
TSD County: Los Angeles

Waste Category: Liquids with halogenated organic compounds >= 1,000 Mg./L

Disposal Method: H01
Tons: 0.33
Facility County: Not reported

Year: 2001

Gepaid: CAD982343147

Contact: ALAN ROSEBERRY OWNER

Telephone: 9098758049

MOUNTAIN VIEW CLEANERS (Continued)

S103978518

Mailing Name: Not reported

11175 MOUNTAIN VIEW AVE STE B Mailing Address: Mailing City, St, Zip: LOMA LINDA, CA 923543819

Gen County: San Bernardino TSD EPA ID: Not reported TSD County: Los Angeles

Waste Category: Liquids with halogenated organic compounds >= 1,000 Mg./L

Disposal Method: Not reported Tons: 0.09 Facility County: Not reported

> Click this hyperlink while viewing on your computer to access 11 additional CA_HAZNET: record(s) in the EDR Site Report.

27 **LOMA LINDA MEDICAL SUPPLY** 11255 MT VIEW AVE A LOMA LINDA, CA 92354

San Bern. Co. Permit S104767845

San Bern. Co. Permit \$103820656

HAZNET

N/A

N/A

San Bern. Co. Permit:

SAN BERNARDINO Region:

Facility ID: FA0004470

Owner: LOMA LINDA UNIV MED CTR

Permit Number: PT0006643

Permit Category: HAZMAT HANDLER 0-10 EMPLOYEES

Facility Status: INACTIVE

Expiration Date: 2006-04-30 00:00:00

31 **RITE AID #6256 25710 BARTON RD** LOMA LINDA, CA 92354

San Bern. Co. Permit:

SAN BERNARDINO Region:

Facility ID: FA0005730

RITE AID CORPORATION Owner:

Permit Number: PT0023314

Permit Category: HAZMAT HANDLER 11-25 EMPLOYEES

Facility Status: INACTIVE

Expiration Date: 2012-09-30 00:00:00

SAN BERNARDINO Region:

Facility ID: FA0005730

Owner: RITE AID CORPORATION

Permit Number: PT0009588

Permit Category: LIMITED QUANTITY GENERATOR

Facility Status: ACTIVE

Expiration Date: 2012-09-30 00:00:00

HAZNET:

2010 Year:

CAR000209791 Gepaid: Contact: STEPHANIE CAIATI Telephone: 7177308225

Mailing Name: Not reported Mailing Address: 30 HUNTER LN

Mailing City, St, Zip: CAMP HILL, PA 170110000

RITE AID #6256 (Continued)

S103820656

Gen County: Not reported TSD EPA ID: CAD008364432 TSD County: Not reported

Waste Category: Off-specification, aged or surplus organics

Disposal Method: FUEL BLENDING PRIOR TO ENERGY RECOVERY AT ANOTHER SITE

Tons: 0.01

Facility County: San Bernardino

Year: 2010

Gepaid: CAR000209791 Contact: STEPHANIE CAIATI

Telephone: 7177308225
Mailing Name: Not reported
Mailing Address: 30 HUNTER LN

Mailing City, St, Zip: CAMP HILL, PA 170110000

Gen County: Not reported
TSD EPA ID: CAD008364432
TSD County: Not reported

Waste Category: Unspecified solvent mixture

Disposal Method: FUEL BLENDING PRIOR TO ENERGY RECOVERY AT ANOTHER SITE

Tons: 0.003

Facility County: San Bernardino

31 RITE AID 6256 25710 BARTON RD LOMA LINDA, CA 92354

RCRA-CESQG 1014387445 CAR000209791

RCRA-CESQG:

Date form received by agency: 08/10/2010
Facility name: RITE AID 6256
Facility address: 25710 BARTON RD
LOMA LINDA, CA 92354

EPA ID: CAR000209791
Mailing address: 30 HUNTER LN

CAMP HILL, PA 17011

Contact: STEPHANIE CAIATI
Contact address: 30 HUNTER LN

CAMP HILL, PA 17011

Contact country: US

Contact telephone: 717-730-8225

Contact email: SSCAIATI@RITEAID.COM

EPA Region: 09

Classification: Conditionally Exempt Small Quantity Generator

Description: Handler: generates 100 kg or less of hazardous waste per calendar

month, and accumulates 1000 kg or less of hazardous waste at any time; or generates 1 kg or less of acutely hazardous waste per calendar month, and accumulates at any time: 1 kg or less of acutely hazardous waste; or 100 kg or less of any residue or contaminated soil, waste or other debris resulting from the cleanup of a spill, into or on any

land or water, of acutely hazardous waste; or generates 100 kg or less of any residue or contaminated soil, waste or other debris resulting from the cleanup of a spill, into or on any land or water, of acutely hazardous waste during any calendar month, and accumulates at any time: 1 kg or less of acutely hazardous waste; or 100 kg or less of any residue or contaminated soil, waste or other debris resulting from

the cleanup of a spill, into or on any land or water, of acutely

hazardous waste