Not reported

#### **MATICH CORPORATION (Continued)**

U001573543

SOX - Oxides of Sulphur Tons/Yr: 0
Particulate Matter Tons/Yr: 2
Part. Matter 10 Micrometers & Smllr Tons/Yr: 0

Community Health Air Pollution Info System:

 Year:
 2004

 County Code:
 33

 Air Basin:
 SC

 Facility ID:
 120202

 Air District Name:
 SC

 SIC Code:
 1422

Air District Name: SOUTH COAST AQMD

Consolidated Emission Reporting Rule: Not reported Total Organic Hydrocarbon Gases Tons/Yr: 0.002615

Reactive Organic Gases Tons/Yr: 0

Carbon Monoxide Emissions Tons/Yr: 0

NOX - Oxides of Nitrogen Tons/Yr: 0
SOX - Oxides of Sulphur Tons/Yr: 0
Particulate Matter Tons/Yr: 2.48
Part. Matter 10 Micrometers & Smllr Tons/Yr: 0.25

 Year:
 2005

 County Code:
 33

 Air Basin:
 SC

 Facility ID:
 120202

 Air District Name:
 SC

 SIC Code:
 1422

Air District Name: SOUTH COAST AQMD

Community Health Air Pollution Info System: Not reported Consolidated Emission Reporting Rule: Not reported Total Organic Hydrocarbon Gases Tons/Yr: .00264 Reactive Organic Gases Tons/Yr: .00250272

Carbon Monoxide Emissions Tons/Yr: 0

NOX - Oxides of Nitrogen Tons/Yr: 0

SOX - Oxides of Sulphur Tons/Yr: 0

Particulate Matter Tons/Yr: 3.33

Part. Matter 10 Micrometers & Smllr Tons/Yr: 1.665

 Year:
 2006

 County Code:
 33

 Air Basin:
 SC

 Facility ID:
 120202

 Air District Name:
 SC

 SIC Code:
 1422

Air District Name: SOUTH COAST AQMD

Community Health Air Pollution Info System: Not reported Consolidated Emission Reporting Rule: Not reported

Total Organic Hydrocarbon Gases Tons/Yr: .0021097046413502109

Reactive Organic Gases Tons/Yr: .002
Carbon Monoxide Emissions Tons/Yr: 0
NOX - Oxides of Nitrogen Tons/Yr: 0
SOX - Oxides of Sulphur Tons/Yr: .001
Particulate Matter Tons/Yr: 22.901
Part. Matter 10 Micrometers & Smllr Tons/Yr: 11.4505

Year: 2007 County Code: 33

## **MATICH CORPORATION (Continued)**

U001573543

Air Basin: SC
Facility ID: 120202
Air District Name: SC
SIC Code: 1442

Air District Name: SOUTH COAST AQMD

Community Health Air Pollution Info System: Not reported Consolidated Emission Reporting Rule: Not reported

Total Organic Hydrocarbon Gases Tons/Yr: .0014177215189873417

Reactive Organic Gases Tons/Yr: .001344
Carbon Monoxide Emissions Tons/Yr: 0
NOX - Oxides of Nitrogen Tons/Yr: 0
SOX - Oxides of Sulphur Tons/Yr: .0011568

Particulate Matter Tons/Yr: 3.19
Part. Matter 10 Micrometers & Smllr Tons/Yr: 1.595

 Year:
 2007

 County Code:
 33

 Air Basin:
 SC

 Facility ID:
 120202

 Air District Name:
 SC

 SIC Code:
 1422

Air District Name: SOUTH COAST AQMD

Community Health Air Pollution Info System: Not reported Consolidated Emission Reporting Rule: Not reported

Total Organic Hydrocarbon Gases Tons/Yr: .0021097046413502109

Reactive Organic Gases Tons/Yr: .002
Carbon Monoxide Emissions Tons/Yr: 0
NOX - Oxides of Nitrogen Tons/Yr: 0
SOX - Oxides of Sulphur Tons/Yr: .001
Particulate Matter Tons/Yr: 22.901
Part. Matter 10 Micrometers & Smllr Tons/Yr: 11.4505

67 MATICH CORPORATION
1990 HARGRAVE

CORTESE:

BANNING, CA 92220

Region: CORTESE
Facility County Code: 33
Reg By: LTNKA
Reg Id: 7T2220007

LUST:

Region: STATE
Global Id: T0606500721
Latitude: 33.9401802
Longitude: -116.8593019
Case Type: LUST Cleanup Site
Status: Completed - Case Closed

Status Date: 08/25/1992

Lead Agency: RIVERSIDE COUNTY LOP

Case Worker: RIV

Local Agency: RIVERSIDE COUNTY LOP

RB Case Number: 7T2220007 LOC Case Number: 90517

File Location: Local Agency Warehouse

Potential Media Affect: Soil

HIST CORTESE

LUST

**HAZNET** 

S103952177

N/A

## **MATICH CORPORATION (Continued)**

S103952177

Potential Contaminants of Concern: Diesel Site History: Not reported

Click here to access the California GeoTracker records for this facility:

LUST:

Global Id: T0606500721

Contact Type: Regional Board Caseworker

Contact Name: Phan Le

Organization Name: COLORADO RIVER BASIN RWQCB (REGION 7)
Address: 73720 FRED WARING DRIVE SUITE #100

City: PALM DESERT

Email: ple@waterboards.ca.gov

Phone Number: Not reported

Global Id: T0606500721

Contact Type: Local Agency Caseworker

Contact Name: Riverside County LOP Closed Cases

Organization Name: RIVERSIDE COUNTY LOP

Address: PO Box 1280
City: RIVERSIDE
Email: Not reported
Phone Number: 9519558982

LUST:

 Global Id:
 T0606500721

 Action Type:
 ENFORCEMENT

 Date:
 01/06/2009

Action: File review - #RCDEH Upload Site File 6/15/2010

 Global Id:
 T0606500721

 Action Type:
 Other

 Date:
 01/01/1950

 Action:
 Leak Reported

 Global Id:
 T0606500721

 Action Type:
 Other

 Date:
 01/01/1950

 Action:
 Leak Stopped

 Global Id:
 T0606500721

 Action Type:
 ENFORCEMENT

 Date:
 01/07/2009

Action: Closure/No Further Action Letter - #Site Closure

 Global Id:
 T0606500721

 Action Type:
 Other

 Date:
 01/01/1950

 Action:
 Leak Discovery

LUST REG 7:

Region:

Status: 9 - Case Closed Case Num: 7T2220007

Substance: Diesel fuel oil and additives

ID: 921

## **MATICH CORPORATION (Continued)**

S103952177

Global ID: T0606500721 Lead Agency: Local Agency

Case Worker: RT

HAZNET:

Year: 1998

CAL000070417 Gepaid:

Contact: BEAUMONT CONCRETE COMPANY

Telephone: 9099222611 Mailing Name: Not reported Mailing Address: PO BOX 216

Mailing City, St, Zip: BEAUMONT, CA 922230216

Gen County: Riverside TSD EPA ID: CAD099452708 TSD County: Los Angeles

Waste Category: Oil/water separation sludge

Disposal Method: R01 Tons: .2085 Facility County: Riverside

1997 Year:

Gepaid: CAL000070417

Contact: BEAUMONT CONCRETE COMPANY

Telephone: 9099222611 Mailing Name: Not reported PO BOX 216 Mailing Address:

Mailing City, St, Zip: BEAUMONT, CA 922230216

Gen County: Riverside TSD EPA ID: CAD000088252 TSD County: Los Angeles

Waste Category: Contaminated soil from site clean-up

Disposal Method: H01 2.2500 Tons: Riverside Facility County:

#### 67 **ROBERTSONS READY MIX BANNING R** 1990 N HARGRAVE ST

BANNING, CA 92220

**NPDES** S106929211 **SWEEPS UST** N/A

NPDES:

Npdes Number: CAS000001 Facility Status: Active Agency Id: Not reported

Region:

205487 Regulatory Measure Id: 97-03-DWQ Order No: Regulatory Measure Type: Enrollee Place Id: Not reported WDID: 7 331015297 Program Type: Industrial Adoption Date Of Regulatory Measure: Not reported Effective Date Of Regulatory Measure: 07/26/1999 Expiration Date Of Regulatory Measure: Not reported Termination Date Of Regulatory Measure: Not reported

Discharge Name: Robertsons Ready Mix

Discharge Address: PO Box 3600 Discharge City: Corona

## ROBERTSONS READY MIX BANNING R (Continued)

S106929211

S100179269

N/A

Discharge State: California
Discharge Zip: 92878

SWEEPS UST:

Status: A
Comp Number: 35689
Number: 1

 Board Of Equalization:
 44-018195

 Ref Date:
 10-25-90

 Act Date:
 10-25-90

 Created Date:
 10-25-90

 Tank Status:
 A

 Owner Tank Id:
 BRP-2

Swrcb Tank Id: 33-000-035689-000001

 Actv Date:
 10-25-90

 Capacity:
 1000

 Tank Use:
 M.V. FUEL

Stg: F

Content: REG UNLEADED

Number Of Tanks: 1

67 BANNING FACILITY Notify 65
1990 N. HARGRAVE

BANNING, CA 92220 Notify 65:

Date Reported: Not reported Staff Initials: Not reported Board File Number: Not reported Facility Type: Not reported Discharge Date: Not reported Incident Description: 92220-7000

68 ROBERTSON'S READY MIX LTD MINES 1011128274
N/A

RIVERSIDE (County), CA

MINES:

Mine ID: 0402815

SIC code(s): 14410 00000 00000 00000 00000 00000

Entity name: BANNING

Company: ROBERTSON'S READY MIX LTD

State FIPS code: 06
County FIPS code: 065
Status: 1

Status date: 19730124 Operation Class: non-Coal Mining

Number of shops: 0
Number of plants: 0
Latitude: 33 56 34
Longitude: 116 52 02

Violations Details:

Violation Number: 4144756 Mine Name: Banning

#### ROBERTSON'S READY MIX LTD (Continued)

1011128274

Date Issued: 02/23/2005
Address Type: MineLocation
Address: 1990 N. Hargrave

Operator: Robertson's Ready Mix Ltd

Contractor ID: Not reported

Controller Name: Robertson's Ready Mix Inc; Mitsubishi Corp

Mined Material: Construction Sand and Gravel

Ownership Date: 12/01/1998 Mine Type: Surface Mine Status: Active 01/24/1973 Status Date: Action Type: 104(a) Date Abated: 02/23/2005 Citation/Order: Citation Sig and Sub Designation: N Proposed Penalty: 60.00 Paid Penalty: 60.00 Assessment Status code: Closed Assess. Case Status code: Proposed Assessment Amount: 60.00 Year: 2005

Banning, CA 92220

County Name: Riverside P.O. Box: Not reported

Violation Number: 4144757
Mine Name: Banning
Date Issued: 02/24/2005
Address Type: MineLocation
Address: 1990 N. Hargrave

Operator: Robertson's Ready Mix Ltd

Contractor ID: Not reported

Controller Name: Robertson's Ready Mix Inc; Mitsubishi Corp

Mined Material: Construction Sand and Gravel

Ownership Date: 12/01/1998 Mine Type: Surface Mine Status: Active Status Date: 01/24/1973 Action Type: 104(a) Date Abated: 02/25/2005 Citation/Order: Citation Sig and Sub Designation: N Proposed Penalty: 60.00 Paid Penalty: 60.00 Assessment Status code: Closed Assess. Case Status code: Proposed Assessment Amount: 60.00 2005 Year:

Banning, CA 92220

County Name: Riverside
P.O. Box: Not reported

Violation Number: 6439710

Mine Name: Banning

Date Issued: 02/12/2008

Address Type: MineLocation

Address: 1990 N. Hargrave

## ROBERTSON'S READY MIX LTD (Continued)

1011128274

Operator: Robertson's Ready Mix Ltd

Contractor ID: Not reported

Controller Name: Robertson's Ready Mix Inc; Mitsubishi Corp

Mined Material: Construction Sand and Gravel

Ownership Date: 12/01/1998 Mine Type: Surface Mine Status: Active Status Date: 01/24/1973 Action Type: 104(a) Date Abated: 02/13/2008 Citation/Order: Citation Sig and Sub Designation: N Proposed Penalty: 100.00 Paid Penalty: 100.00 Assessment Status code: Closed Assess. Case Status code: Proposed Assessment Amount: 100.00 Year: 2008

Banning, CA 92220

County Name: Riverside
P.O. Box: Not reported

Violation Number: 6439711
Mine Name: Banning
Date Issued: 02/12/2008
Address Type: MineLocation
Address: 1990 N. Hargrave

Operator: Robertson's Ready Mix Ltd

Contractor ID: Not reported

Controller Name: Robertson's Ready Mix Inc; Mitsubishi Corp

Mined Material: Construction Sand and Gravel Ownership Date: 12/01/1998

Mine Type: Surface Mine Status: Active Status Date: 01/24/1973 Action Type: 104(a) Date Abated: 02/13/2008 Citation/Order: Citation Sig and Sub Designation: N Proposed Penalty: 100.00 Paid Penalty: 100.00 Assessment Status code: Closed Assess. Case Status code: Proposed 100.00 Assessment Amount: Year: 2008

Banning, CA 92220

County Name: Riverside P.O. Box: Not reported

Violation Number: 6439712
Mine Name: Banning
Date Issued: 02/12/2008
Address Type: MineLocation
Address: 1990 N. Hargrave

Contractor ID: Not reported

Controller Name: Robertson's Ready Mix Inc; Mitsubishi Corp

Robertson's Ready Mix Ltd

Operator:

#### ROBERTSON'S READY MIX LTD (Continued)

1011128274

Mined Material: Construction Sand and Gravel

Ownership Date: 12/01/1998 Mine Type: Surface Mine Status: Active Status Date: 01/24/1973 Action Type: 104(a) Date Abated: 02/13/2008 Citation/Order: Citation Sig and Sub Designation: Proposed Penalty: 100.00 Paid Penalty: 100.00 Assessment Status code: Closed Assess. Case Status code: Proposed Assessment Amount: 100.00

2008

Banning, CA 92220
County Name: Riverside
P.O. Box: Not reported

Year:

Violation Number: 6439713
Mine Name: Banning
Date Issued: 02/13/2008
Address Type: MineLocation
Address: 1990 N. Hargrave

Operator: Robertson's Ready Mix Ltd

Contractor ID: Not reported

Controller Name: Robertson's Ready Mix Inc; Mitsubishi Corp

Mined Material: Construction Sand and Gravel Ownership Date: 12/01/1998

Mine Type: Surface Mine Status: Active Status Date: 01/24/1973 Action Type: 104(a) Date Abated: 02/14/2008 Citation/Order: Citation Sig and Sub Designation: Ν Proposed Penalty: 100.00 Paid Penalty: 100.00 Assessment Status code: Closed Assess. Case Status code: Proposed Assessment Amount: 100.00 Year: 2008

Banning, CA 92220

County Name: Riverside P.O. Box: Not reported

Violation Number: 6439714
Mine Name: Banning
Date Issued: 02/13/2008
Address Type: MineLocation
Address: 1990 N. Hargrave

Operator: Robertson's Ready Mix Ltd

Contractor ID: Not reported

Controller Name: Robertson's Ready Mix Inc; Mitsubishi Corp

Mined Material: Construction Sand and Gravel

Ownership Date: 12/01/1998 Mine Type: Surface

## **ROBERTSON'S READY MIX LTD (Continued)**

1011128274

Mine Status: Active Status Date: 01/24/1973 Action Type: 104(a) Date Abated: 02/14/2008 Citation/Order: Citation Sig and Sub Designation: N Proposed Penalty: 100.00 Paid Penalty: 100.00 Assessment Status code: Closed Assess. Case Status code: Proposed Assessment Amount: 100.00 Year: 2008

Banning, CA 92220

County Name: Riverside P.O. Box: Not reported

Violation Number: 6439715
Mine Name: Banning
Date Issued: 02/13/2008
Address Type: MineLocation
Address: 1990 N. Hargrave

Operator: Robertson's Ready Mix Ltd

Contractor ID: Not reported

Controller Name: Robertson's Ready Mix Inc; Mitsubishi Corp

Mined Material: Construction Sand and Gravel Ownership Date: 12/01/1998

Mine Type: Surface Mine Status: Active Status Date: 01/24/1973 Action Type: 104(a) Date Abated: 02/14/2008 Citation/Order: Citation Sig and Sub Designation: N Proposed Penalty: 100.00 Paid Penalty: 100.00 Assessment Status code: Closed Assess. Case Status code: Proposed 100.00 Assessment Amount: 2008 Year:

Banning, CA 92220

County Name: Riverside P.O. Box: Not reported

Violation Number: 6439716
Mine Name: Banning
Date Issued: 02/13/2008
Address Type: MineLocation
Address: 1990 N. Hargrave

Operator: Robertson's Ready Mix Ltd

Contractor ID: Not reported

Controller Name: Robertson's Ready Mix Inc; Mitsubishi Corp

Mined Material: Construction Sand and Gravel

Ownership Date: 12/01/1998
Mine Type: Surface
Mine Status: Active
Status Date: 01/24/1973
Action Type: 104(a)

## ROBERTSON'S READY MIX LTD (Continued)

1011128274

Date Abated: 02/13/2008
Citation/Order: Citation
Sig and Sub Designation: N
Proposed Penalty: 100.00
Paid Penalty: 100.00
Assessment Status code: Closed
Assess. Case Status code: Proposed
Assessment Amount: 100.00
Year: 2008

Banning, CA 92220

County Name: Riverside P.O. Box: Not reported

Violation Number: 6439870
Mine Name: Banning
Date Issued: 07/07/2008
Address Type: MineLocation
Address: 1990 N. Hargrave

Operator: Robertson's Ready Mix Ltd

Contractor ID: Not reported

Controller Name: Robertson's Ready Mix Inc; Mitsubishi Corp

Mined Material: Construction Sand and Gravel

Ownership Date: 12/01/1998 Mine Type: Surface Mine Status: Active Status Date: 01/24/1973 Action Type: 104(a) Date Abated: 07/07/2008 Citation/Order: Citation Sig and Sub Designation: Proposed Penalty: 807.00 Paid Penalty: 807.00 Assessment Status code: Closed Assess. Case Status code: Proposed Assessment Amount: 807.00

Year: 2008

Banning, CA 92220

County Name: Riverside P.O. Box: Not reported

Violation Number: 6439871
Mine Name: Banning
Date Issued: 07/07/2008
Address Type: MineLocation
Address: 1990 N. Hargrave

Operator: Robertson's Ready Mix Ltd

Contractor ID: Not reported

Controller Name: Robertson's Ready Mix Inc; Mitsubishi Corp

Mined Material: Construction Sand and Gravel

Ownership Date: 12/01/1998
Mine Type: Surface
Mine Status: Active
Status Date: 01/24/1973
Action Type: 104(a)
Date Abated: 07/07/2008
Citation/Order: Citation
Sig and Sub Designation: N

## ROBERTSON'S READY MIX LTD (Continued)

1011128274

Proposed Penalty: 243.00
Paid Penalty: 243.00
Assessment Status code: Closed
Assess. Case Status code: Proposed
Assessment Amount: 243.00
Year: 2008

Banning, CA 92220

County Name: Riverside P.O. Box: Not reported

Violation Number: 6439872
Mine Name: Banning
Date Issued: 07/07/2008
Address Type: MineLocation
Address: 1990 N. Hargrave

Operator: Robertson's Ready Mix Ltd

Contractor ID: Not reported

Controller Name: Robertson's Ready Mix Inc; Mitsubishi Corp

Mined Material: Construction Sand and Gravel

12/01/1998 Ownership Date: Mine Type: Surface Mine Status: Active Status Date: 01/24/1973 Action Type: 104(a) Date Abated: 07/07/2008 Citation/Order: Citation Sig and Sub Designation: Proposed Penalty: 150.00 Paid Penalty: 150.00 Assessment Status code: Closed Assess. Case Status code: Proposed

Assessment Amount: 150.00 Year: 2008

Banning, CA 92220

County Name: Riverside P.O. Box: Not reported

Violation Number: 8555106
Mine Name: Banning
Date Issued: 01/04/2011
Address Type: MineLocation
Address: 1990 N. Hargrave

Operator: Robertson's Ready Mix Ltd

Contractor ID: Not reported

Controller Name: Robertson's Ready Mix Inc; Mitsubishi Corp

Mined Material: Construction Sand and Gravel

Ownership Date: 12/01/1998 Mine Type: Surface Mine Status: Active Status Date: 01/24/1973 Action Type: 104(a) 01/04/2011 Date Abated: Citation/Order: Citation Sig and Sub Designation: N Proposed Penalty: 100.00 Paid Penalty: 100.00 Assessment Status code: Closed

## **ROBERTSON'S READY MIX LTD (Continued)**

1011128274

Assess. Case Status code: Proposed Assessment Amount: 100.00 Year: 2011

Banning, CA 92220

County Name: Riverside
P.O. Box: Not reported

Violation Number: 8555107
Mine Name: Banning
Date Issued: 01/04/2011
Address Type: MineLocation
Address: 1990 N. Hargrave

Operator: Robertson's Ready Mix Ltd

Contractor ID: Not reported

Controller Name: Robertson's Ready Mix Inc; Mitsubishi Corp

Mined Material: Construction Sand and Gravel

12/01/1998 Ownership Date: Mine Type: Surface Mine Status: Active Status Date: 01/24/1973 Action Type: 104(a) Date Abated: 01/05/2011 Citation/Order: Citation Sig and Sub Designation: N Proposed Penalty: 100.00 Paid Penalty: 100.00 Assessment Status code: Closed Assess. Case Status code: Proposed 100.00 Assessment Amount: Year: 2011

Banning, CA 92220

County Name: Riverside P.O. Box: Not reported

Violation Number: 8555166
Mine Name: Banning
Date Issued: 09/22/2011
Address Type: MineLocation
Address: 1990 N. Hargrave

Operator: Robertson's Ready Mix Ltd

Contractor ID: Not reported

Controller Name: Robertson's Ready Mix Inc; Mitsubishi Corp

Mined Material: Construction Sand and Gravel

12/01/1998 Ownership Date: Mine Type: Surface Mine Status: Active Status Date: 01/24/1973 Action Type: 104(a) Date Abated: 09/23/2011 Citation/Order: Citation Sig and Sub Designation: Proposed Penalty: 100.00 Paid Penalty: 0.00 Assessment Status code: Printed Assess. Case Status code: Proposed Assessment Amount: 100.00 Year: 2011

#### ROBERTSON'S READY MIX LTD (Continued)

1011128274

Banning, CA 92220

County Name: Riverside P.O. Box: Not reported

Violation Number: 8567967
Mine Name: Banning
Date Issued: 04/27/2011
Address Type: MineLocation
Address: 1990 N. Hargrave

Operator: Robertson's Ready Mix Ltd

Contractor ID: Not reported

Controller Name: Robertson's Ready Mix Inc; Mitsubishi Corp

Mined Material: Construction Sand and Gravel

Ownership Date: 12/01/1998 Mine Type: Surface Mine Status: Active Status Date: 01/24/1973 Action Type: 104(a) Date Abated: 04/28/2011 Citation Citation/Order: Sig and Sub Designation: Y Proposed Penalty: 499.00 Paid Penalty: 499.00 Assessment Status code: Closed Assess. Case Status code: Proposed Assessment Amount: 499.00

Banning, CA 92220

2011

County Name: Riverside P.O. Box: Not reported

Year:

Violation Number: 8555741

Mine Name: Banning

Date Issued: 06/02/2010

Address Type: MineLocation

Address: 1990 N. Hargrave

Operator: Robertson's Ready Mix Ltd

Contractor ID: Not reported

Controller Name: Robertson's Ready Mix Inc; Mitsubishi Corp

Mined Material: Construction Sand and Gravel

Ownership Date: 12/01/1998 Mine Type: Surface Mine Status: Active Status Date: 01/24/1973 Action Type: 104(a) Date Abated: 06/03/2010 Citation/Order: Citation Sig and Sub Designation: N Proposed Penalty: 100.00 Paid Penalty: 100.00 Assessment Status code: Closed Assess. Case Status code: Proposed Assessment Amount: 100.00 Year: 2010

Banning, CA 92220

County Name: Riverside P.O. Box: Not reported

#### ROBERTSON'S READY MIX LTD (Continued)

1011128274

Violation Number: 8555742
Mine Name: Banning
Date Issued: 06/02/2010
Address Type: MineLocation
Address: 1990 N. Hargrave

Operator: Robertson's Ready Mix Ltd

Contractor ID: Not reported

Ownership Date:

Assessment Amount:

Year:

Controller Name: Robertson's Ready Mix Inc; Mitsubishi Corp

12/01/1998

Mined Material: Construction Sand and Gravel

Mine Type: Surface Mine Status: Active Status Date: 01/24/1973 Action Type: 104(a) 06/03/2010 Date Abated: Citation/Order: Citation Sig and Sub Designation: Υ Proposed Penalty: 100.00 Paid Penalty: 100.00 Assessment Status code: Closed Assess. Case Status code: Proposed

> 100.00 2010 Banning, CA 92220

County Name: Riverside
P.O. Box: Not reported

Violation Number: 8555743
Mine Name: Banning
Date Issued: 06/02/2010
Address Type: MineLocation
Address: 1990 N. Hargrave

Operator: Robertson's Ready Mix Ltd

Contractor ID: Not reported

Controller Name: Robertson's Ready Mix Inc; Mitsubishi Corp

Mined Material: Construction Sand and Gravel Ownership Date: 12/01/1998

Mine Type: Surface Mine Status: Active Status Date: 01/24/1973 Action Type: 104(a) Date Abated: 06/03/2010 Citation/Order: Citation Sig and Sub Designation: N Proposed Penalty: 100.00 Paid Penalty: 100.00 Assessment Status code: Closed Assess. Case Status code: Proposed Assessment Amount: 100.00 Year: 2010

Banning, CA 92220

County Name: Riverside
P.O. Box: Not reported

Violation Number: 8555744
Mine Name: Banning
Date Issued: 06/02/2010

## ROBERTSON'S READY MIX LTD (Continued)

1011128274

Address Type: MineLocation Address: 1990 N. Hargrave

Operator: Robertson's Ready Mix Ltd

Contractor ID: Not reported

Controller Name: Robertson's Ready Mix Inc; Mitsubishi Corp

Construction Sand and Gravel Mined Material:

Ownership Date: 12/01/1998 Mine Type: Surface Mine Status: Active Status Date: 01/24/1973 Action Type: 104(a) Date Abated: 06/07/2010 Citation/Order: Citation Sig and Sub Designation: N Proposed Penalty: 100.00 Paid Penalty: 100.00 Assessment Status code: Closed Assess. Case Status code: Proposed Assessment Amount: 100.00 Year:

2010

Banning, CA 92220

County Name: Riverside P.O. Box: Not reported

Violation Number: 8555745 Mine Name: Banning Date Issued: 06/02/2010 Address Type: MineLocation Address: 1990 N. Hargrave

Robertson's Ready Mix Ltd Operator:

Contractor ID: Not reported

Controller Name: Robertson's Ready Mix Inc; Mitsubishi Corp

Construction Sand and Gravel Mined Material:

Ownership Date: 12/01/1998 Mine Type: Surface Mine Status: Active Status Date: 01/24/1973 Action Type: 104(a) Date Abated: 06/21/2010 Citation/Order: Citation Sig and Sub Designation: N Proposed Penalty: 100.00 Paid Penalty: 100.00 Assessment Status code: Closed Assess. Case Status code: Proposed Assessment Amount: 100.00

Year: 2010 Banning, CA 92220

County Name: Riverside P.O. Box: Not reported

8555746 Violation Number: Banning Mine Name: Date Issued: 06/02/2010 Address Type: MineLocation Address: 1990 N. Hargrave

Operator: Robertson's Ready Mix Ltd

# ROBERTSON'S READY MIX LTD (Continued)

1011128274

Contractor ID: Not reported

Controller Name: Robertson's Ready Mix Inc; Mitsubishi Corp

Mined Material: Construction Sand and Gravel

Ownership Date: 12/01/1998 Mine Type: Surface Mine Status: Active Status Date: 01/24/1973 Action Type: 104(a) Date Abated: 06/07/2010 Citation/Order: Citation Sig and Sub Designation: Υ 392.00

Proposed Penalty: 392.00
Paid Penalty: 392.00
Assessment Status code: Closed
Assess. Case Status code: Proposed
Assessment Amount: 392.00
Year: 2010

Banning, CA 92220

County Name: Riverside P.O. Box: Not reported

Violation Number: 8555747
Mine Name: Banning
Date Issued: 06/02/2010
Address Type: MineLocation
Address: 1990 N. Hargrave

Operator: Robertson's Ready Mix Ltd

Contractor ID: Not reported

Controller Name: Robertson's Ready Mix Inc; Mitsubishi Corp

Mined Material: Construction Sand and Gravel

Ownership Date: 12/01/1998 Mine Type: Surface Mine Status: Active Status Date: 01/24/1973 Action Type: 104(a) Date Abated: 06/07/2010 Citation/Order: Citation Sig and Sub Designation: N Proposed Penalty: 100.00 Paid Penalty: 100.00 Assessment Status code: Closed Assess. Case Status code: Proposed 100.00 Assessment Amount: Year: 2010

Banning, CA 92220

County Name: Riverside
P.O. Box: Not reported

Violation Number: 8555748
Mine Name: Banning
Date Issued: 06/03/2010
Address Type: MineLocation
Address: 1990 N. Hargrave

Operator: Robertson's Ready Mix Ltd

Contractor ID: Not reported

Controller Name: Robertson's Ready Mix Inc; Mitsubishi Corp

Mined Material: Construction Sand and Gravel

# ROBERTSON'S READY MIX LTD (Continued)

1011128274

Ownership Date: 12/01/1998 Mine Type: Surface Mine Status: Active Status Date: 01/24/1973 Action Type: 104(a) Date Abated: 06/03/2010 Citation/Order: Citation Sig and Sub Designation: Ν Proposed Penalty: 100.00 Paid Penalty: 100.00 Assessment Status code: Closed Assess. Case Status code: Proposed Assessment Amount: 100.00 Year: 2010

Banning, CA 92220

County Name: Riverside P.O. Box: Not reported

Violation Number: 6339310
Mine Name: Banning
Date Issued: 03/20/2002
Address Type: MineLocation
Address: 1990 N. Hargrave

Operator: Robertson's Ready Mix Ltd

Contractor ID: Not reported

Controller Name: Robertson's Ready Mix Inc; Mitsubishi Corp

Mined Material: Construction Sand and Gravel

Ownership Date: 12/01/1998 Mine Type: Surface Mine Status: Active Status Date: 01/24/1973 Action Type: 104(a) 03/20/2002 Date Abated: Citation/Order: Citation Sig and Sub Designation: Ν Proposed Penalty: 55.00 Paid Penalty: 55.00 Assessment Status code: Closed Assess. Case Status code: Proposed Assessment Amount: 55.00 Year: 2002

Banning, CA 92220

County Name: Riverside P.O. Box: Not reported

Violation Number: 6339311
Mine Name: Banning
Date Issued: 03/20/2002
Address Type: MineLocation
Address: 1990 N. Hargrave

Operator: Robertson's Ready Mix Ltd

Contractor ID: Not reported

Controller Name: Robertson's Ready Mix Inc; Mitsubishi Corp

Mined Material: Construction Sand and Gravel

Ownership Date: 12/01/1998
Mine Type: Surface
Mine Status: Active

#### **ROBERTSON'S READY MIX LTD (Continued)**

1011128274

Status Date: 01/24/1973 Action Type: 104(a) Date Abated: 03/21/2002 Citation/Order: Citation Sig and Sub Designation: Ν Proposed Penalty: 55.00 Paid Penalty: 55.00 Assessment Status code: Closed Assess. Case Status code: Proposed 55.00 Assessment Amount: 2002 Year:

Banning, CA 92220

County Name: Riverside P.O. Box: Not reported

Violation Number: 6339312
Mine Name: Banning
Date Issued: 03/20/2002
Address Type: MineLocation
Address: 1990 N. Hargrave

Operator: Robertson's Ready Mix Ltd

Contractor ID: Not reported

Controller Name: Robertson's Ready Mix Inc; Mitsubishi Corp

Mined Material: Construction Sand and Gravel

Ownership Date: 12/01/1998 Mine Type: Surface Mine Status: Active Status Date: 01/24/1973 Action Type: 104(a) Date Abated: 03/21/2002 Citation/Order: Citation Sig and Sub Designation: 150.00 Proposed Penalty: Paid Penalty: 150.00 Assessment Status code: Closed Assess. Case Status code: Proposed Assessment Amount: 150.00

Year: 2002

Banning, CA 92220

County Name: Riverside P.O. Box: Not reported

Violation Number: 6349938
Mine Name: Banning
Date Issued: 04/10/2003
Address Type: MineLocation
Address: 1990 N. Hargrave

Operator: Robertson's Ready Mix Ltd

Contractor ID: Not reported

Controller Name: Robertson's Ready Mix Inc; Mitsubishi Corp

Mined Material: Construction Sand and Gravel

Ownership Date: 12/01/1998
Mine Type: Surface
Mine Status: Active
Status Date: 01/24/1973
Action Type: 104(a)
Date Abated: 05/19/2003

# ROBERTSON'S READY MIX LTD (Continued)

1011128274

Citation/Order: Citation
Sig and Sub Designation: N
Proposed Penalty: 55
Paid Penalty: 55
Assessment Status code: Closed
Assess. Case Status code: Proposed
Assessment Amount: 55
Year: 2003

Banning, CA 92220

County Name: Riverside P.O. Box: Not reported

Violation Number: 6364097
Mine Name: Banning
Date Issued: 07/12/2004
Address Type: MineLocation
Address: 1990 N. Hargrave

Operator: Robertson's Ready Mix Ltd

Contractor ID: Not reported

Controller Name: Robertson's Ready Mix Inc; Mitsubishi Corp

Mined Material: Construction Sand and Gravel

Ownership Date: 12/01/1998 Mine Type: Surface Mine Status: Active Status Date: 01/24/1973 Action Type: 104(a) Date Abated: 07/19/2004 Citation/Order: Citation Sig and Sub Designation: Ν Proposed Penalty: 60.00 Paid Penalty: 60.00 Assessment Status code: Closed Assess. Case Status code: Proposed Assessment Amount: 60.00 Year: 2004

Banning, CA 92220

County Name: Riverside P.O. Box: Not reported

Violation Number: 6364098
Mine Name: Banning
Date Issued: 07/12/2004
Address Type: MineLocation
Address: 1990 N. Hargrave

Operator: Robertson's Ready Mix Ltd

Contractor ID: Not reported

Controller Name: Robertson's Ready Mix Inc; Mitsubishi Corp

Mined Material: Construction Sand and Gravel

Ownership Date: 12/01/1998 Mine Type: Surface Mine Status: Active Status Date: 01/24/1973 Action Type: 104(a) Date Abated: 07/12/2004 Citation/Order: Citation Sig and Sub Designation: Proposed Penalty: 60.00

## **ROBERTSON'S READY MIX LTD (Continued)**

1011128274

Paid Penalty: 60.00
Assessment Status code: Closed
Assess. Case Status code: Proposed
Assessment Amount: 60.00
Year: 2004

Banning, CA 92220

County Name: Riverside P.O. Box: Not reported

Violation Number: 6364099
Mine Name: Banning
Date Issued: 07/13/2004
Address Type: MineLocation
Address: 1990 N. Hargrave

Operator: Robertson's Ready Mix Ltd

Contractor ID: Not reported

Controller Name: Robertson's Ready Mix Inc; Mitsubishi Corp

Mined Material: Construction Sand and Gravel

Ownership Date: 12/01/1998 Mine Type: Surface Mine Status: Active 01/24/1973 Status Date: Action Type: 104(a) Date Abated: 07/14/2004 Citation/Order: Citation Sig and Sub Designation: Ν Proposed Penalty: 60.00 Paid Penalty: 60.00 Assessment Status code: Closed Assess. Case Status code: Proposed Assessment Amount: 60.00 Year: 2004

Banning, CA 92220

County Name: Riverside P.O. Box: Not reported

Violation Number: 6364100
Mine Name: Banning
Date Issued: 07/13/2004
Address Type: MineLocation
Address: 1990 N. Hargrave

Operator: Robertson's Ready Mix Ltd

Contractor ID: Not reported

Controller Name: Robertson's Ready Mix Inc; Mitsubishi Corp

Mined Material: Construction Sand and Gravel

Ownership Date: 12/01/1998 Mine Type: Surface Mine Status: Active Status Date: 01/24/1973 Action Type: 104(a) Date Abated: 07/13/2004 Citation/Order: Citation Sig and Sub Designation: N Proposed Penalty: 60.00 Paid Penalty: 60.00 Assessment Status code: Closed Assess. Case Status code: Proposed

# ROBERTSON'S READY MIX LTD (Continued)

1011128274

Assessment Amount: 60.00 Year: 2004

Banning, CA 92220

County Name: Riverside P.O. Box: Not reported

Violation Number: 6354723
Mine Name: Banning
Date Issued: 02/04/2004
Address Type: MineLocation
Address: 1990 N. Hargrave
Operator: Robertson's Ready Mix Ltd

Contractor ID: Not reported

Controller Name: Robertson's Ready Mix Inc; Mitsubishi Corp

Mined Material: Construction Sand and Gravel

Ownership Date: 12/01/1998 Mine Type: Surface Mine Status: Active Status Date: 01/24/1973 Action Type: 104(a) Date Abated: 02/04/2004 Citation/Order: Citation Sig and Sub Designation: Proposed Penalty: 60.00 Paid Penalty: 60.00 Assessment Status code: Closed Assess. Case Status code: Proposed Assessment Amount: 60.00 2004 Year:

Banning, CA 92220

County Name: Riverside
P.O. Box: Not reported

Violation Number: 6354724
Mine Name: Banning
Date Issued: 02/03/2004
Address Type: MineLocation
Address: 1990 N. Hargrave

Operator: Robertson's Ready Mix Ltd

Contractor ID: Not reported

Controller Name: Robertson's Ready Mix Inc; Mitsubishi Corp

Mined Material: Construction Sand and Gravel

Ownership Date: 12/01/1998 Mine Type: Surface Mine Status: Active Status Date: 01/24/1973 Action Type: 104(a) 02/04/2004 Date Abated: Citation/Order: Citation Sig and Sub Designation: Ν Proposed Penalty: 60.00 Paid Penalty: 60.00 Assessment Status code: Closed Assess. Case Status code: Proposed Assessment Amount: 60.00 Year: 2004

Banning, CA 92220

## **ROBERTSON'S READY MIX LTD (Continued)**

1011128274

County Name: Riverside P.O. Box: Not reported

Violation Number: 6354725
Mine Name: Banning
Date Issued: 02/03/2004
Address Type: MineLocation
Address: 1990 N. Hargrave
Operator: Robertson's Ready Mix Ltd

Operator. Robertsorr's Ready N

Contractor ID: Not reported

Controller Name: Robertson's Ready Mix Inc; Mitsubishi Corp

Mined Material: Construction Sand and Gravel

Ownership Date: 12/01/1998 Mine Type: Surface Mine Status: Active Status Date: 01/24/1973 Action Type: 104(a) Date Abated: 02/04/2004 Citation/Order: Citation Sig and Sub Designation: Ν Proposed Penalty: 60.00 Paid Penalty: 60.00 Assessment Status code: Closed Assess. Case Status code: Proposed 60.00 Assessment Amount: Year: 2004

Banning, CA 92220

County Name: Riverside P.O. Box: Not reported

Violation Number: 6354726
Mine Name: Banning
Date Issued: 02/03/2004
Address Type: MineLocation
Address: 1990 N. Hargrave

Operator: Robertson's Ready Mix Ltd

Contractor ID: Not reported

Controller Name: Robertson's Ready Mix Inc; Mitsubishi Corp

Mined Material: Construction Sand and Gravel

Ownership Date: 12/01/1998 Mine Type: Surface Mine Status: Active Status Date: 01/24/1973 Action Type: 104(a) Date Abated: 02/03/2004 Citation/Order: Citation Sig and Sub Designation: Ν 60.00 Proposed Penalty: Paid Penalty: 60.00 Assessment Status code: Closed Assess. Case Status code: Proposed Assessment Amount: 60.00 2004 Year:

Banning, CA 92220

County Name: Riverside P.O. Box: Not reported

# ROBERTSON'S READY MIX LTD (Continued)

1011128274

Violation Number: 6354727 Mine Name: Banning Date Issued: 02/03/2004 Address Type: MineLocation Address: 1990 N. Hargrave Operator:

Robertson's Ready Mix Ltd

Contractor ID: Not reported

Controller Name: Robertson's Ready Mix Inc; Mitsubishi Corp

Mined Material: Construction Sand and Gravel

12/01/1998 Ownership Date: Mine Type: Surface Mine Status: Active Status Date: 01/24/1973 Action Type: 104(a) 02/04/2004 Date Abated: Citation/Order: Citation Sig and Sub Designation: Ν Proposed Penalty: 60.00 Paid Penalty: 60.00 Assessment Status code: Closed Assess. Case Status code: Proposed Assessment Amount: 60.00 Year: 2004

Banning, CA 92220

Riverside County Name: Not reported P.O. Box:

Violation Number: 6354728 Mine Name: Banning 02/03/2004 Date Issued: Address Type: MineLocation Address: 1990 N. Hargrave Operator: Robertson's Ready Mix Ltd

Contractor ID: Not reported

Controller Name: Robertson's Ready Mix Inc; Mitsubishi Corp

Construction Sand and Gravel Mined Material:

Ownership Date: 12/01/1998 Mine Type: Surface Mine Status: Active Status Date: 01/24/1973 Action Type: 104(a) Date Abated: 02/03/2004 Citation/Order: Citation Sig and Sub Designation: N Proposed Penalty: 60.00 Paid Penalty: 60.00 Assessment Status code: Closed Assess. Case Status code: Proposed Assessment Amount: 60.00 2004 Year:

Banning, CA 92220

County Name: Riverside P.O. Box: Not reported

Violation Number: 6354729 Mine Name: Banning Date Issued: 02/03/2004

## ROBERTSON'S READY MIX LTD (Continued)

1011128274

Address Type: MineLocation Address: 1990 N. Hargrave

Operator: Robertson's Ready Mix Ltd

Contractor ID: Not reported

Controller Name: Robertson's Ready Mix Inc; Mitsubishi Corp

Construction Sand and Gravel Mined Material:

Ownership Date: 12/01/1998 Mine Type: Surface Mine Status: Active Status Date: 01/24/1973 Action Type: 104(a) Date Abated: 02/04/2004 Citation/Order: Citation

Sig and Sub Designation:

144.00 Proposed Penalty: Paid Penalty: 144.00 Assessment Status code: Closed Assess. Case Status code: Proposed 144.00 Assessment Amount: 2004 Year:

Banning, CA 92220

County Name: Riverside P.O. Box: Not reported

Violation Number: 6354730 Mine Name: Banning Date Issued: 02/03/2004 Address Type: MineLocation Address: 1990 N. Hargrave Operator: Robertson's Ready Mix Ltd

Contractor ID: Not reported

Controller Name: Robertson's Ready Mix Inc; Mitsubishi Corp

Construction Sand and Gravel Mined Material:

Ownership Date: 12/01/1998 Mine Type: Surface Mine Status: Active Status Date: 01/24/1973 Action Type: 104(a) Date Abated: 02/03/2004 Citation/Order: Citation Sig and Sub Designation: Ν Proposed Penalty: 60.00 Paid Penalty: 60.00 Assessment Status code: Closed Assess. Case Status code: Proposed Assessment Amount: 60.00 2004 Year:

Banning, CA 92220

Riverside County Name: Not reported P.O. Box:

6340848 Violation Number: Mine Name: Banning 07/24/2002 Date Issued: Address Type: MineLocation Address: 1990 N. Hargrave Operator: Robertson's Ready Mix Ltd

## ROBERTSON'S READY MIX LTD (Continued)

1011128274

Contractor ID: Not reported

Controller Name: Robertson's Ready Mix Inc; Mitsubishi Corp

Mined Material: Construction Sand and Gravel

Ownership Date: 12/01/1998 Mine Type: Surface Mine Status: Active Status Date: 01/24/1973 Action Type: 104(a) Date Abated: 07/24/2002 Citation/Order: Citation Sig and Sub Designation: Υ Proposed Penalty: 242.00 Paid Penalty: 242.00 Assessment Status code: Closed

Assess. Case Status code: Proposed 242.00 Assessment Amount: Year:

2002

Banning, CA 92220

County Name: Riverside P.O. Box: Not reported

Violation Number: 6340849 Mine Name: Banning Date Issued: 07/24/2002 Address Type: MineLocation Address: 1990 N. Hargrave

Operator: Robertson's Ready Mix Ltd

Contractor ID: Not reported

Controller Name: Robertson's Ready Mix Inc; Mitsubishi Corp

Construction Sand and Gravel Mined Material:

Ownership Date: 12/01/1998 Mine Type: Surface Mine Status: Active Status Date: 01/24/1973 Action Type: 104(a) Date Abated: 07/24/2002 Citation/Order: Citation Sig and Sub Designation:

Proposed Penalty: 196.00 Paid Penalty: 196.00 Assessment Status code: Closed Assess. Case Status code: Proposed 196.00 Assessment Amount: 2002 Year:

Banning, CA 92220

County Name: Riverside Not reported P.O. Box:

Violation Number: 6340850 Mine Name: Banning Date Issued: 07/24/2002 Address Type: MineLocation Address: 1990 N. Hargrave

Operator: Robertson's Ready Mix Ltd

Contractor ID: Not reported

Controller Name: Robertson's Ready Mix Inc; Mitsubishi Corp

Mined Material: Construction Sand and Gravel

## ROBERTSON'S READY MIX LTD (Continued)

1011128274

Ownership Date: 12/01/1998 Mine Type: Surface Mine Status: Active Status Date: 01/24/1973 Action Type: 104(a) Date Abated: 07/24/2002 Citation/Order: Citation Sig and Sub Designation: Ν Proposed Penalty: 55.00 Paid Penalty: 55.00 Assessment Status code: Closed Assess. Case Status code: Proposed Assessment Amount: 55.00 Year: 2002

Banning, CA 92220

County Name: Riverside P.O. Box: Not reported

Violation Number: 6390170 Mine Name: Banning Date Issued: 10/24/2006 Address Type: MineLocation Address: 1990 N. Hargrave

Operator: Robertson's Ready Mix Ltd

Contractor ID: Not reported

Controller Name: Robertson's Ready Mix Inc; Mitsubishi Corp

Mined Material: Construction Sand and Gravel

Ownership Date: 12/01/1998 Mine Type: Surface Mine Status: Active Status Date: 01/24/1973 Action Type: 104(a) 10/24/2006 Date Abated: Citation/Order: Citation Sig and Sub Designation: Υ

Proposed Penalty: Not reported Paid Penalty: Not reported Assessment Status code: Not reported Assess. Case Status code: Not reported Assessment Amount: Not reported Year: 2006

Banning, CA 92220

County Name: Riverside P.O. Box: Not reported

Violation Number: 6390171 Mine Name: Banning 10/24/2006 Date Issued: Address Type: MineLocation Address: 1990 N. Hargrave

Operator: Robertson's Ready Mix Ltd

Contractor ID: Not reported

Controller Name: Robertson's Ready Mix Inc; Mitsubishi Corp

Mined Material: Construction Sand and Gravel

Ownership Date: 12/01/1998 Mine Type: Surface Mine Status: Active

#### ROBERTSON'S READY MIX LTD (Continued)

1011128274

Status Date: 01/24/1973 Action Type: 104(a) Date Abated: 10/24/2006 Citation/Order: Citation Sig and Sub Designation: N Proposed Penalty: 60.00 Paid Penalty: 60.00 Assessment Status code: Closed Assess. Case Status code: Proposed 60.00 Assessment Amount: 2006 Year:

Banning, CA 92220

County Name: Riverside P.O. Box: Not reported

Violation Number: 6390172
Mine Name: Banning
Date Issued: 10/24/2006
Address Type: MineLocation
Address: 1990 N. Hargrave

Operator: Robertson's Ready Mix Ltd

Contractor ID: Not reported

Controller Name: Robertson's Ready Mix Inc; Mitsubishi Corp

Mined Material: Construction Sand and Gravel

Ownership Date: 12/01/1998 Mine Type: Surface Mine Status: Active Status Date: 01/24/1973 Action Type: 104(a) Date Abated: 10/24/2006 Citation/Order: Citation Sig and Sub Designation: Proposed Penalty: 5,300.00 Paid Penalty: 5,300.00

Paid Penalty: 5,300.00
Assessment Status code: Closed
Assess. Case Status code: Proposed
Assessment Amount: 5,300.00
Year: 2006

Banning, CA 92220

County Name: Riverside P.O. Box: Not reported

Violation Number: 6380759
Mine Name: Banning
Date Issued: 12/22/2005
Address Type: MineLocation
Address: 1990 N. Hargrave

Operator: Robertson's Ready Mix Ltd

Contractor ID: Not reported

Controller Name: Robertson's Ready Mix Inc; Mitsubishi Corp

Mined Material: Construction Sand and Gravel

 Ownership Date:
 12/01/1998

 Mine Type:
 Surface

 Mine Status:
 Active

 Status Date:
 01/24/1973

 Action Type:
 104(a)

 Date Abated:
 12/22/2005

# ROBERTSON'S READY MIX LTD (Continued)

1011128274

Citation/Order: Citation
Sig and Sub Designation: Y
Proposed Penalty: 324.00
Paid Penalty: 324.00
Assessment Status code: Closed
Assess. Case Status code: Proposed
Assessment Amount: 324.00
Year: 2005

Banning, CA 92220

County Name: Riverside P.O. Box: Not reported

Violation Number: 6380110
Mine Name: Banning
Date Issued: 08/25/2005
Address Type: MineLocation
Address: 1990 N. Hargrave

Operator: Robertson's Ready Mix Ltd

Contractor ID: Not reported

Controller Name: Robertson's Ready Mix Inc; Mitsubishi Corp

Mined Material: Construction Sand and Gravel

Ownership Date: 12/01/1998 Mine Type: Surface Mine Status: Active Status Date: 01/24/1973 Action Type: 104(a) Date Abated: 08/29/2005 Citation/Order: Citation Sig and Sub Designation: Ν Proposed Penalty: 60.00 Paid Penalty: 60.00 Assessment Status code: Closed Assess. Case Status code: Proposed Assessment Amount: 60.00 Year: 2005

Banning, CA 92220

County Name: Riverside P.O. Box: Not reported

Violation Number: 6380111
Mine Name: Banning
Date Issued: 08/25/2005
Address Type: MineLocation
Address: 1990 N. Hargrave

Operator: Robertson's Ready Mix Ltd

Contractor ID: Not reported

Controller Name: Robertson's Ready Mix Inc; Mitsubishi Corp

Mined Material: Construction Sand and Gravel

Ownership Date: 12/01/1998 Mine Type: Surface Mine Status: Active Status Date: 01/24/1973 Action Type: 104(a) Date Abated: 08/29/2005 Citation/Order: Citation Sig and Sub Designation: Proposed Penalty: 60.00

## **ROBERTSON'S READY MIX LTD (Continued)**

1011128274

Paid Penalty: 60.00
Assessment Status code: Closed
Assess. Case Status code: Proposed
Assessment Amount: 60.00
Year: 2005

Banning, CA 92220

County Name: Riverside P.O. Box: Not reported

Violation Number: 6380112
Mine Name: Banning
Date Issued: 08/29/2005
Address Type: MineLocation
Address: 1990 N. Hargrave

Operator: Robertson's Ready Mix Ltd

Contractor ID: Not reported

Controller Name: Robertson's Ready Mix Inc; Mitsubishi Corp

Mined Material: Construction Sand and Gravel

Ownership Date: 12/01/1998 Mine Type: Surface Mine Status: Active 01/24/1973 Status Date: Action Type: 104(a) Date Abated: 08/30/2005 Citation/Order: Citation Sig and Sub Designation: Ν Proposed Penalty: 60.00 Paid Penalty: 60.00 Assessment Status code: Closed Assess. Case Status code: Proposed Assessment Amount: 60.00 Year: 2005

Banning, CA 92220

County Name: Riverside P.O. Box: Not reported

Violation Number: 6380113
Mine Name: Banning
Date Issued: 08/30/2005
Address Type: MineLocation
Address: 1990 N. Hargrave

Operator: Robertson's Ready Mix Ltd

Contractor ID: Not reported

Controller Name: Robertson's Ready Mix Inc; Mitsubishi Corp

Mined Material: Construction Sand and Gravel

Ownership Date: 12/01/1998 Mine Type: Surface Mine Status: Active Status Date: 01/24/1973 Action Type: 104(a) Date Abated: 08/31/2005 Citation/Order: Citation Sig and Sub Designation: N Proposed Penalty: 60.00 Paid Penalty: 60.00 Assessment Status code: Closed Assess. Case Status code: Proposed

# ROBERTSON'S READY MIX LTD (Continued)

1011128274

Assessment Amount: 60.00 2005 Year:

Banning, CA 92220

County Name: Riverside Not reported P.O. Box:

Violation Number: 6380927 Mine Name: Banning 04/05/2006 Date Issued: Address Type: MineLocation Address: 1990 N. Hargrave

Operator: Robertson's Ready Mix Ltd

Contractor ID: Not reported

Robertson's Ready Mix Inc; Mitsubishi Corp Controller Name:

Construction Sand and Gravel Mined Material:

Ownership Date: 12/01/1998 Mine Type: Surface Mine Status: Active Status Date: 01/24/1973 Action Type: 103(k) Date Abated: 04/11/2006 Citation/Order: Order Sig and Sub Designation: Not reported

Proposed Penalty: Not reported Paid Penalty: Not reported Not reported Assessment Status code: Assess. Case Status code: Not reported Assessment Amount: Not reported

Year: 2006

Banning, CA 92220

County Name: Riverside P.O. Box: Not reported

Violation Number: 6380928 Mine Name: Banning Date Issued: 04/05/2006 Address Type: MineLocation Address: 1990 N. Hargrave

Operator: Robertson's Ready Mix Ltd

Contractor ID: Not reported

Controller Name: Robertson's Ready Mix Inc; Mitsubishi Corp

Mined Material: Construction Sand and Gravel

Ownership Date: 12/01/1998 Mine Type: Surface Mine Status: Active Status Date: 01/24/1973 Action Type: 104(g)(1) 06/06/2006 Date Abated: Citation/Order: Order Sig and Sub Designation: Ν Proposed Penalty: 437.00 Paid Penalty: 437.00 Assessment Status code: Closed Assess. Case Status code: Proposed Assessment Amount: 437.00 Year: 2006

Banning, CA 92220

## ROBERTSON'S READY MIX LTD (Continued)

1011128274

County Name: Riverside P.O. Box: Not reported

Violation Number: 6380929 Mine Name: Banning 04/05/2006 Date Issued: Address Type: MineLocation Address: 1990 N. Hargrave Operator: Robertson's Ready Mix Ltd

Contractor ID: Not reported

Controller Name: Robertson's Ready Mix Inc; Mitsubishi Corp

Mined Material: Construction Sand and Gravel

Ownership Date: 12/01/1998 Mine Type: Surface Mine Status: Active Status Date: 01/24/1973 Action Type: 104(d)(1) Date Abated: 04/12/2006 Citation/Order: Citation Υ

Sig and Sub Designation: Proposed Penalty: 19,000.00 Paid Penalty: 19,000.00 Assessment Status code: Closed Assess. Case Status code: Proposed 19,000.00 Assessment Amount: Year: 2006

Banning, CA 92220

County Name: Riverside P.O. Box: Not reported

Violation Number: 6380930 Mine Name: Banning Date Issued: 04/05/2006 Address Type: MineLocation Address: 1990 N. Hargrave

Operator: Robertson's Ready Mix Ltd

Contractor ID: Not reported

Ownership Date:

Controller Name: Robertson's Ready Mix Inc; Mitsubishi Corp

12/01/1998

Construction Sand and Gravel Mined Material:

Mine Type: Surface Mine Status: Active Status Date: 01/24/1973 Action Type: 104(a) Date Abated: 04/11/2006 Citation/Order: Citation Sig and Sub Designation: 375.00 Proposed Penalty: Paid Penalty: 375.00 Assessment Status code: Closed Assess. Case Status code: Proposed Assessment Amount: 375.00 Year: 2006

Banning, CA 92220

County Name: Riverside P.O. Box: Not reported

#### ROBERTSON'S READY MIX LTD (Continued)

1011128274

Violation Number: 6381750
Mine Name: Banning
Date Issued: 07/24/2006
Address Type: MineLocation
Address: 1990 N. Hargrave

Operator: Robertson's Ready Mix Ltd

Contractor ID: Not reported

Controller Name: Robertson's Ready Mix Inc; Mitsubishi Corp

Mined Material: Construction Sand and Gravel

12/01/1998 Ownership Date: Mine Type: Surface Mine Status: Active Status Date: 01/24/1973 Action Type: 104(a) 07/25/2006 Date Abated: Citation/Order: Citation Sig and Sub Designation: Ν Proposed Penalty: 60.00 Paid Penalty: 60.00 Assessment Status code: Closed Assess. Case Status code: Proposed Assessment Amount: 60.00 Year: 2006

Banning, CA 92220

County Name: Riverside P.O. Box: Not reported

Violation Number: 6381751
Mine Name: Banning
Date Issued: 07/24/2006
Address Type: MineLocation
Address: 1990 N. Hargrave

Operator: Robertson's Ready Mix Ltd

Contractor ID: Not reported

Controller Name: Robertson's Ready Mix Inc; Mitsubishi Corp

Mined Material: Construction Sand and Gravel

Ownership Date: 12/01/1998 Mine Type: Surface Mine Status: Active Status Date: 01/24/1973 Action Type: 104(a) Date Abated: 07/25/2006 Citation/Order: Citation Sig and Sub Designation: N Proposed Penalty: 60.00 Paid Penalty: 60.00 Assessment Status code: Closed Assess. Case Status code: Proposed Assessment Amount: 60.00 Year: 2006

Banning, CA 92220

County Name: Riverside P.O. Box: Not reported

Violation Number: 6381752 Mine Name: Banning Date Issued: 07/24/2006

## ROBERTSON'S READY MIX LTD (Continued)

1011128274

Address Type: MineLocation
Address: 1990 N. Hargrave

Operator: Robertson's Ready Mix Ltd

Contractor ID: Not reported

Controller Name: Robertson's Ready Mix Inc; Mitsubishi Corp

Mined Material: Construction Sand and Gravel

Ownership Date: 12/01/1998 Mine Type: Surface Mine Status: Active Status Date: 01/24/1973 Action Type: 104(a) Date Abated: 07/25/2006 Citation/Order: Citation Sig and Sub Designation: Proposed Penalty: 247.00 Paid Penalty: 247.00 Assessment Status code: Closed Assess. Case Status code: Proposed Assessment Amount: 247.00 2006 Year:

Banning, CA 92220

County Name: Riverside P.O. Box: Not reported

Violation Number: 6381753
Mine Name: Banning
Date Issued: 07/24/2006
Address Type: MineLocation
Address: 1990 N. Hargrave

Operator: Robertson's Ready Mix Ltd

Contractor ID: Not reported

Ownership Date:

Controller Name: Robertson's Ready Mix Inc; Mitsubishi Corp

12/01/1998

Mined Material: Construction Sand and Gravel

Mine Type: Surface Mine Status: Active Status Date: 01/24/1973 Action Type: 104(a) Date Abated: 07/25/2006 Citation/Order: Citation Sig and Sub Designation: Ν Proposed Penalty: 60.00 Paid Penalty: 60.00 Closed Assessment Status code: Assess. Case Status code: Proposed Assessment Amount: 60.00 Year: 2006

Banning, CA 92220

County Name: Riverside P.O. Box: Not reported

Violation Number: 6381754
Mine Name: Banning
Date Issued: 07/25/2006
Address Type: MineLocation
Address: 1990 N. Hargrave
Operator: Robertson's Ready Mix Ltd

## ROBERTSON'S READY MIX LTD (Continued)

1011128274

Contractor ID: Not reported

Controller Name: Robertson's Ready Mix Inc; Mitsubishi Corp

Mined Material: Construction Sand and Gravel

Ownership Date: 12/01/1998 Mine Type: Surface Mine Status: Active Status Date: 01/24/1973 Action Type: 104(a) 07/27/2006 Date Abated: Citation Citation/Order: Sig and Sub Designation: Ν Proposed Penalty: 60.00 Paid Penalty: 60.00 Assessment Status code: Closed Assess. Case Status code: Proposed Assessment Amount: 60.00 2006 Year:

Banning, CA 92220

County Name: Riverside P.O. Box: Not reported

Violation Number: 6381755
Mine Name: Banning
Date Issued: 07/25/2006
Address Type: MineLocation
Address: 1990 N. Hargrave

Operator: Robertson's Ready Mix Ltd

Contractor ID: Not reported

Controller Name: Robertson's Ready Mix Inc; Mitsubishi Corp

Mined Material: Construction Sand and Gravel

Ownership Date: 12/01/1998 Mine Type: Surface Mine Status: Active Status Date: 01/24/1973 Action Type: 104(a) Date Abated: 07/25/2006 Citation/Order: Citation Sig and Sub Designation: N Proposed Penalty: 60.00 Paid Penalty: 60.00 Assessment Status code: Closed Assess. Case Status code: Proposed 60.00 Assessment Amount: Year: 2006

Banning, CA 92220

County Name: Riverside
P.O. Box: Not reported

Violation Number: 7952596
Mine Name: Banning
Date Issued: 06/21/2007
Address Type: MineLocation
Address: 1990 N. Hargrave

Operator: Robertson's Ready Mix Ltd

Contractor ID: Not reported

Controller Name: Robertson's Ready Mix Inc; Mitsubishi Corp

Mined Material: Construction Sand and Gravel

#### **ROBERTSON'S READY MIX LTD (Continued)**

1011128274

Ownership Date: 12/01/1998 Mine Type: Surface Mine Status: Active Status Date: 01/24/1973 Action Type: 104(a) Date Abated: 06/25/2007 Citation/Order: Citation Sig and Sub Designation: Ν Proposed Penalty: 100.00 Paid Penalty: 100.00 Assessment Status code: Closed Assess. Case Status code: Proposed Assessment Amount: 100.00 Year: 2007

Banning, CA 92220

County Name: Riverside P.O. Box: Not reported

Violation Number: 7952597
Mine Name: Banning
Date Issued: 06/21/2007
Address Type: MineLocation
Address: 1990 N. Hargrave

Operator: Robertson's Ready Mix Ltd

Contractor ID: Not reported

Controller Name: Robertson's Ready Mix Inc; Mitsubishi Corp

Mined Material: Construction Sand and Gravel

Ownership Date: 12/01/1998 Mine Type: Surface Mine Status: Active Status Date: 01/24/1973 Action Type: 104(a) 06/25/2007 Date Abated: Citation/Order: Citation Sig and Sub Designation: N Proposed Penalty: 100.00 Paid Penalty: 100.00 Assessment Status code: Closed Assess. Case Status code: Proposed Assessment Amount: 100.00 Year: 2007

Banning, CA 92220

County Name: Riverside P.O. Box: Not reported

Violation Number: 7952598
Mine Name: Banning
Date Issued: 06/21/2007
Address Type: MineLocation
Address: 1990 N. Hargrave

Operator: Robertson's Ready Mix Ltd

Contractor ID: Not reported

Controller Name: Robertson's Ready Mix Inc; Mitsubishi Corp

Mined Material: Construction Sand and Gravel

Ownership Date: 12/01/1998
Mine Type: Surface
Mine Status: Active

# ROBERTSON'S READY MIX LTD (Continued)

1011128274

Status Date: 01/24/1973 Action Type: 104(a) Date Abated: 06/25/2007 Citation/Order: Citation Sig and Sub Designation: Proposed Penalty: 207.00 Paid Penalty: 207.00 Assessment Status code: Closed Assess. Case Status code: Proposed 207.00 Assessment Amount: 2007 Year:

Banning, CA 92220

County Name: Riverside P.O. Box: Not reported

Violation Number: 7980994
Mine Name: Banning
Date Issued: 12/22/2009
Address Type: MineLocation
Address: 1990 N. Hargrave

Operator: Robertson's Ready Mix Ltd

Contractor ID: Not reported

Controller Name: Robertson's Ready Mix Inc; Mitsubishi Corp

Mined Material: Construction Sand and Gravel

Ownership Date: 12/01/1998 Mine Type: Surface Mine Status: Active Status Date: 01/24/1973 Action Type: 104(a) Date Abated: 12/23/2009 Citation/Order: Citation Sig and Sub Designation: Proposed Penalty: 100.00 Paid Penalty: 100.00 Assessment Status code: Closed Assess, Case Status code: Proposed Assessment Amount: 100.00 2009 Year:

Banning, CA 92220

County Name: Riverside P.O. Box: Not reported

Violation Number: 7980995
Mine Name: Banning
Date Issued: 12/22/2009
Address Type: MineLocation
Address: 1990 N. Hargrave

Operator: Robertson's Ready Mix Ltd

Contractor ID: Not reported

Controller Name: Robertson's Ready Mix Inc; Mitsubishi Corp

Mined Material: Construction Sand and Gravel

Ownership Date: 12/01/1998
Mine Type: Surface
Mine Status: Active
Status Date: 01/24/1973
Action Type: 104(a)
Date Abated: 12/22/2009

Map ID Site Database(s) EPA ID Number

## **ROBERTSON'S READY MIX LTD (Continued)**

1011128274

Citation/Order: Citation
Sig and Sub Designation: N
Proposed Penalty: 100.00
Paid Penalty: 100.00
Assessment Status code: Closed
Assess. Case Status code: Proposed
Assessment Amount: 100.00
Year: 2009

Banning, CA 92220

County Name: Riverside P.O. Box: Not reported

Violation Number: 7999950
Mine Name: Banning
Date Issued: 11/04/2008
Address Type: MineLocation
Address: 1990 N. Hargrave

Operator: Robertson's Ready Mix Ltd

Contractor ID: Not reported

Controller Name: Robertson's Ready Mix Inc; Mitsubishi Corp

Mined Material: Construction Sand and Gravel

Ownership Date: 12/01/1998 Mine Type: Surface Mine Status: Active Status Date: 01/24/1973 Action Type: 104(a) Date Abated: 11/05/2008 Citation/Order: Citation Sig and Sub Designation: Ν Proposed Penalty: 127.00 Paid Penalty: 127.00 Assessment Status code: Closed Assess. Case Status code: Proposed Assessment Amount: 127.00 Year: 2008

Banning, CA 92220

County Name: Riverside P.O. Box: Not reported

Violation Number: 7999951
Mine Name: Banning
Date Issued: 11/05/2008
Address Type: MineLocation
Address: 1990 N. Hargrave

Operator: Robertson's Ready Mix Ltd
Contractor ID: Not reported

Controller Name: Robertson's Ready Mix Inc; Mitsubishi Corp

Mined Material: Construction Sand and Gravel

Ownership Date: 12/01/1998 Mine Type: Surface Mine Status: Active Status Date: 01/24/1973 Action Type: 104(a) Date Abated: 11/05/2008 Citation/Order: Citation Sig and Sub Designation: Proposed Penalty: 150.00

Map ID Site Database(s) EPA ID Number

## ROBERTSON'S READY MIX LTD (Continued)

1011128274

Paid Penalty: 150.00
Assessment Status code: Closed
Assess. Case Status code: Proposed
Assessment Amount: 150.00
Year: 2008

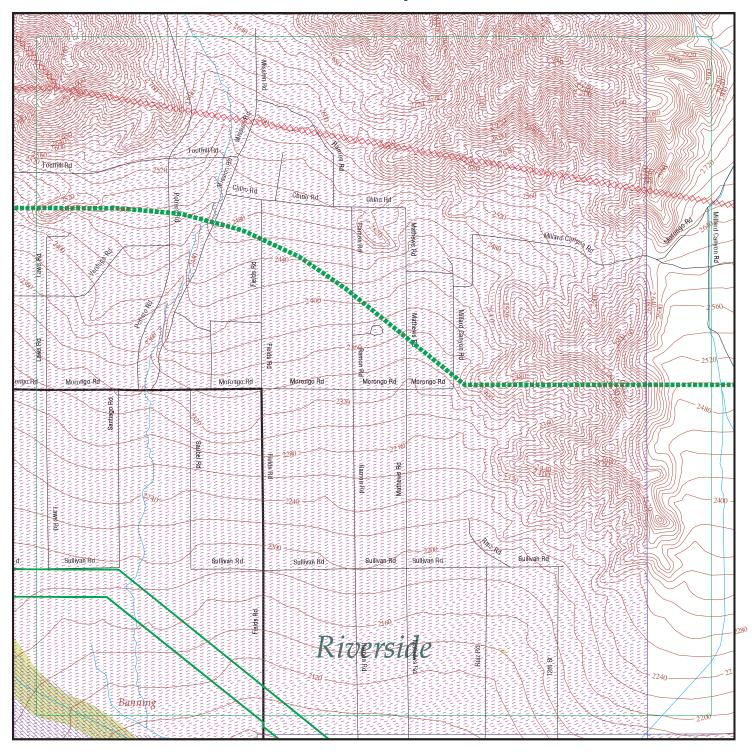
Banning, CA 92220

County Name: Riverside P.O. Box: Not reported

### Count: 9 records

### FOCUS MAP 38 ORPHAN SUMMARY

City	EDR ID	Site Name	Site Address	Zip	Database(s)
BANNING	S106922936	AT&T RANGER MICROWAVE STATION	RT 1 N/W VGRS	92220	SWEEPS UST
BANNING	1000698165	USDA FS VISTA GRANDE	HWY 243 9 MILES S OF BANNING	92220	RCRA-SQG, FINDS
BANNING	U003802131	BANNING MUNICIPAL AIRPORT	200 HATHAWAY ST	92220	UST
BANNING	94362063	EB I-10 WEST OF APACHE	EB I-10 WEST OF APACHE	92220	ERNS
BANNING	94393520	WB I-10 WEST OF SUNSET	WB I-10 WEST OF SUNSET	92220	ERNS
BANNING	1003879869	MORONGO LAB WASTE	1 MIL N. OF MORONGO RD ADJ GARCIA RD	92220	CERC-NFRAP
BANNING	91220238	WILSON, 1/2 MILE WEST OF SUNSET	WILSON, 1/2 MILE WEST OF SUNSET	92220	ERNS
RIVERSIDE COUNTY	M300003140	WEST COAST AGGREGATES, INC.	WEST COAST AGGREGATES INC		MINES
RIVERSIDE COUNTY	M300006400	HANSON AGGREGATES WEST, INC.	EAGLE VALLEY QUARRY		MINES





## EDR DataMap® - Environmental Atlas

#### **SCE/West of Devers** Legend Roads Powerlines Waterways Water Listed Sites Major Roads Railroads Superfund Sites Pipelines Sensitive Receptors 1/2 1/4 Study Boundary Fault Lines Scale in Miles National Wetlands Inventory 100-Yr Flood Zones Indian Reservations BIA Copyright @ 2012 EDR, Inc. @ 2010 Tele Atlas Rel. 07/2009.

Page H-640 October 2013 Proponent's Environmental Assessment West of Devers Upgrade Project

## FOCUS MAP 39 SUMMARY

	Database	Total Plotted
FEDERAL RECORDS		
	NE	
	NPL Proposed NPL	0
	Delisted NPL	0
	NPL LIENS	0
	CERCLIS	Ö
	CERC-NFRAP	0
	LIENS 2	0
	CORRACTS	0
	RCRA-TSDF RCRA-LQG	0
	RCRA-SQG	0
	RCRA-CESQG	Ö
	RCRA-NonGen	0
	US ENG CONTROLS	0
	US INST CONTROL	0
	ERNS	0
	HMIRS DOT OPS	0
	US CDL	0
	US BROWNFIELDS	0
	DOD	0
	FUDS	0
	LUCIS	0
	CONSENT	0
	ROD UMTRA	0
	DEBRIS REGION 9	0
	ODI	Ö
	MINES	0
	TRIS	0
	TSCA	0
	FTTS	0
	HIST FTTS SSTS	0
	ICIS	0
	PADS	0
	MLTS	0
	RADINFO	0
	FINDS	0
	RAATS	0
	SCRD DRYCLEANERS US HIST CDL	0
	PCB TRANSFORMER	0
	FEDERAL FACILITY	Ö
	COAL ASH DOE	0
	FEMA UST	0
	COAL ASH EPA	0
STATE AND LOCAL RECO	RDS	
	HIST Cal-Sites	0

## **FOCUS MAP 39 SUMMARY**

	Database	Total Plotted
	CA BOND EXP. PLAN SCH Toxic Pits SWF/LF WDS WMUDS/SWAT NPDES Cortese HIST CORTESE SWRCY LUST CA FID UST SLIC UST HIST UST LIENS SWEEPS UST CHMIRS LDS AST MCS Notify 65 DEED VCP DRYCLEANERS WIP CDL ENF RESPONSE HAZNET EMI ENVIROSTOR HAULERS HWP FINANCIAL ASSURANCE MWMP PROC HWT	
TRIBAL RECORDS		
	INDIAN RESERV INDIAN ODI INDIAN LUST INDIAN UST INDIAN VCP	2 0 0 0 0
EDR PROPRIETARY RECOR	<del>_</del>	
	Manufactured Gas Plants	0

## NOTES:

Sites may be listed in more than one database

## MAP FINDINGS FOCUS MAP 39

Map ID Site Database(s) EPA ID Number

IND RES Region MORONGO INDIAN RESERVATION

INDIAN RESERV CINE

CIND100397 N/A

MORONGO INDIAN RESERVATIO (County), CA

INDIAN RESERV:

Feature: Indian Reservation

Name: Morongo Indian Reservation

Agency: BIA State: CA

IND RES Region MORONGO INDIAN RESERVATION

INDIAN RESERV CIND100400 N/A

MORONGO INDIAN RESERVATIO (County), CA

INDIAN RESERV:

Feature: Indian Reservation

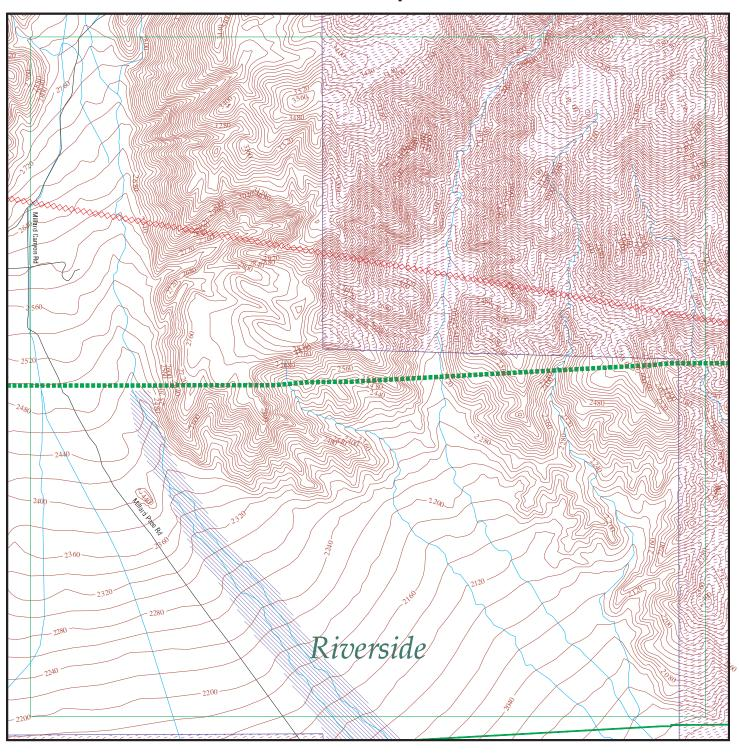
Name: Morongo Indian Reservation

Agency: BIA State: CA

### Count: 8 records

### FOCUS MAP 39 ORPHAN SUMMARY

City	EDR ID	Site Name	Site Address	Zip	Database(s)
BANNING	S106922936	AT&T RANGER MICROWAVE STATION	RT 1 N/W VGRS	92220	SWEEPS UST
BANNING	1000698165	USDA FS VISTA GRANDE	HWY 243 9 MILES S OF BANNING	92220	RCRA-SQG, FINDS
BANNING	94362063	EB I-10 WEST OF APACHE	EB I-10 WEST OF APACHE	92220	ERNS
BANNING	94393520	WB I-10 WEST OF SUNSET	WB I-10 WEST OF SUNSET	92220	ERNS
BANNING	1003879869	MORONGO LAB WASTE	1 MIL N. OF MORONGO RD ADJ GARCIA RD	92220	CERC-NFRAP
BANNING	91220238	WILSON, 1/2 MILE WEST OF SUNSET	WILSON, 1/2 MILE WEST OF SUNSET	92220	ERNS
RIVERSIDE COUNTY	M300003140	WEST COAST AGGREGATES, INC.	WEST COAST AGGREGATES INC		MINES
RIVERSIDE COUNTY	M300006400	HANSON AGGREGATES WEST, INC.	FAGLE VALLEY OLIARRY		MINES





# EDR DataMap® - Environmental Atlas

#### **SCE/West of Devers** Legend Roads Powerlines Waterways Listed Sites Major Roads X X Railroads Pipelines Superfund Sites 1/4 1/2 Contour Lines Study Boundary Fault Lines Federal DOD Sites Scale in Miles 100-Yr Flood Zones Indian Reservations BIA Copyright $\otimes$ 2012 EDR, Inc. $\otimes$ 2010 Tele Atlas Rel. 07/2009.

Proponent's Environmental Assessment West of Devers Upgrade Project Page H-645 October 2013

## FOCUS MAP 40 SUMMARY

	Database	Total Plotted
FEDERAL RECORDS		
	NPL	0
	Proposed NPL	0 0
	Delisted NPL	Ö
	NPL LIENS	0
	CERCLIS	0
	CERC-NFRAP	0
	LIENS 2 CORRACTS	0
	RCRA-TSDF	0
	RCRA-LQG	0
	RCRA-SQG	0
	RCRA-CESQG	0
	RCRA-NonGen US ENG CONTROLS	0 0
	US INST CONTROL	0
	ERNS	ő
	HMIRS	0
	DOT OPS	0
	US CDL US BROWNFIELDS	0
	DOD	0
	FUDS	Ö
	LUCIS	0
	CONSENT	0
	ROD	0
	UMTRA DEBRIS REGION 9	0 0
	ODI	Ö
	MINES	0
	TRIS	0
	TSCA	0
	FTTS HIST FTTS	0
	SSTS	0
	ICIS	0
	PADS	0
	MLTS	0
	RADINFO FINDS	0
	RAATS	0
	SCRD DRYCLEANERS	0
	US HIST CDL	0
	PCB TRANSFORMER	0
	FEDERAL FACILITY COAL ASH DOE	0
	FEMA UST	0
	COAL ASH EPA	0
STATE AND LOCAL REC	CORDS	
	HIST Cal-Sites	0

## **FOCUS MAP 40 SUMMARY**

	Database	Total Plotted
	CA BOND EXP. PLAN SCH Toxic Pits SWF/LF	0 0 0 0
	WDS WMUDS/SWAT NPDES	0 0 0
	Cortese HIST CORTESE SWRCY	0 0 0
	LUST CA FID UST SLIC UST	0 0 0 0
	HIST UST LIENS SWEEPS UST	0 0 0
	CHMIRS LDS AST MCS	0 0 0 0
	Notify 65 DEED VCP	0 0 0
	DRYCLEANERS WIP CDL	0 0 0
	ENF RESPONSE HAZNET EMI	0 0 0 0
	ENVIROSTOR HAULERS HWP FINANCIAL ASSURANCE	0 0 0 0
	MWMP PROC HWT	0 0 0
TRIBAL RECORDS		
	INDIAN RESERV INDIAN ODI INDIAN LUST INDIAN UST INDIAN VCP	2 0 0 0 0
EDR PROPRIETARY REC		
	Manufactured Gas Plants	0

## NOTES:

Sites may be listed in more than one database

## MAP FINDINGS FOCUS MAP 40

Map ID Site Database(s) EPA ID Number

IND RES Region MORONGO INDIAN RESERVATION

INDIAN RESERV CI

CIND100397 N/A

MORONGO INDIAN RESERVATIO (County), CA

INDIAN RESERV:

Feature: Indian Reservation

Name: Morongo Indian Reservation

Agency: BIA State: CA

IND RES Region MORONGO INDIAN RESERVATION

INDIAN RESERV CIND100400 N/A

MORONGO INDIAN RESERVATIO (County), CA

INDIAN RESERV:

Feature: Indian Reservation

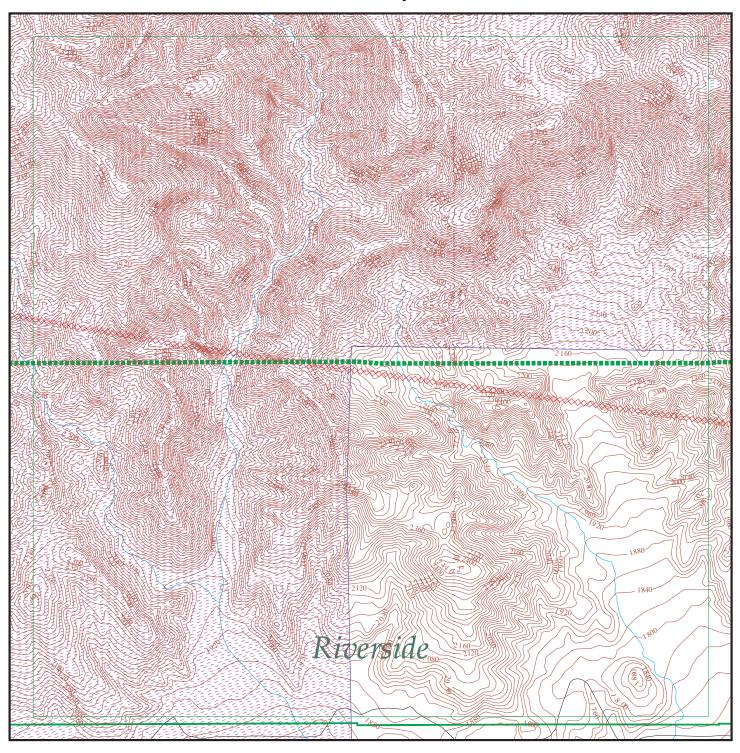
Name: Morongo Indian Reservation

Agency: BIA State: CA

### Count: 9 records

### FOCUS MAP 40 ORPHAN SUMMARY

City	EDR ID	Site Name	Site Address	Zip	Database(s)
BANNING	S106922936	AT&T RANGER MICROWAVE STATION	RT 1 N/W VGRS	92220	SWEEPS UST
BANNING	1000698165	USDA FS VISTA GRANDE	HWY 243 9 MILES S OF BANNING	92220	RCRA-SQG, FINDS
BANNING	94362063	EB I-10 WEST OF APACHE	EB I-10 WEST OF APACHE	92220	ERNS
BANNING	94393520	WB I-10 WEST OF SUNSET	WB I-10 WEST OF SUNSET	92220	ERNS
BANNING	1003879869	MORONGO LAB WASTE	1 MIL N. OF MORONGO RD ADJ GARCIA RD	92220	CERC-NFRAP
BANNING	91220238	WILSON, 1/2 MILE WEST OF SUNSET	WILSON, 1/2 MILE WEST OF SUNSET	92220	ERNS
CABAZON	91201876	E/B INT. 10 WEST OF MIAN ST.	E/B INT. 10 WEST OF MIAN ST.	92230	ERNS
RIVERSIDE COUNTY	M300003140	WEST COAST AGGREGATES, INC.	WEST COAST AGGREGATES INC		MINES
RIVERSIDE COUNTY	M300006400	HANSON AGGREGATES WEST, INC.	EAGLE VALLEY QUARRY		MINES





Page H-650 October 2013 Proponent's Environmental Assessment West of Devers Upgrade Project

## FOCUS MAP 41 SUMMARY

	Database	Total Plotted
FEDERAL RECORDS		
	NPL	0
	Proposed NPL	0
	Delisted NPL	0
	NPL LIENS	0
	CERCLIS	0
	CERC-NFRAP	0
	LIENS 2 CORRACTS	0
	RCRA-TSDF	0 0
	RCRA-LQG	0
	RCRA-SQG	Ö
	RCRA-CESQG	Ö
	RCRA-NonGen	0
	US ENG CONTROLS	0
	US INST CONTROL	0
	ERNS	0
	HMIRS DOT OPS	0
	US CDL	0 0
	US BROWNFIELDS	0
	DOD	Ö
	FUDS	Ō
	LUCIS	0
	CONSENT	0
	ROD	0
	UMTRA	0
	DEBRIS REGION 9 ODI	0 0
	MINES	0
	TRIS	0
	TSCA	Ö
	FTTS	0
	HIST FTTS	0
	SSTS	0
	ICIS	0
	PADS	0
	MLTS RADINFO	0 0
	FINDS	0
	RAATS	Ö
	SCRD DRYCLEANERS	Ő
	US HIST CDL	0
	PCB TRANSFORMER	0
	FEDERAL FACILITY	0
	COAL ASH DOE	0
	FEMA UST	0
	COAL ASH EPA	0
STATE AND LOCAL RECORD	<u>os</u>	

HIST Cal-Sites

0

## **FOCUS MAP 41 SUMMARY**

	Database	Total Plotted
	CA BOND EXP. PLAN SCH Toxic Pits SWF/LF WDS WMUDS/SWAT NPDES Cortese HIST CORTESE SWRCY LUST CA FID UST SLIC UST HIST UST LIENS SWEEPS UST CHMIRS LDS AST MCS Notify 65 DEED VCP DRYCLEANERS WIP CDL ENF RESPONSE HAZNET EMI ENVIROSTOR HAULERS HWP FINANCIAL ASSURANCE MWMP	
	PROC HWT	0
TRIBAL RECORDS		
	INDIAN RESERV INDIAN ODI INDIAN LUST INDIAN UST INDIAN VCP	1 0 0 0
EDR PROPRIETARY RECOR	DS	
	Manufactured Gas Plants	0

## NOTES:

Sites may be listed in more than one database

Map ID Site Database(s) EPA ID Number

IND RES Region MORONGO INDIAN RESERVATION

INDIAN RESERV CIND100397 N/A

MORONGO INDIAN RESERVATIO (County), CA

INDIAN RESERV:

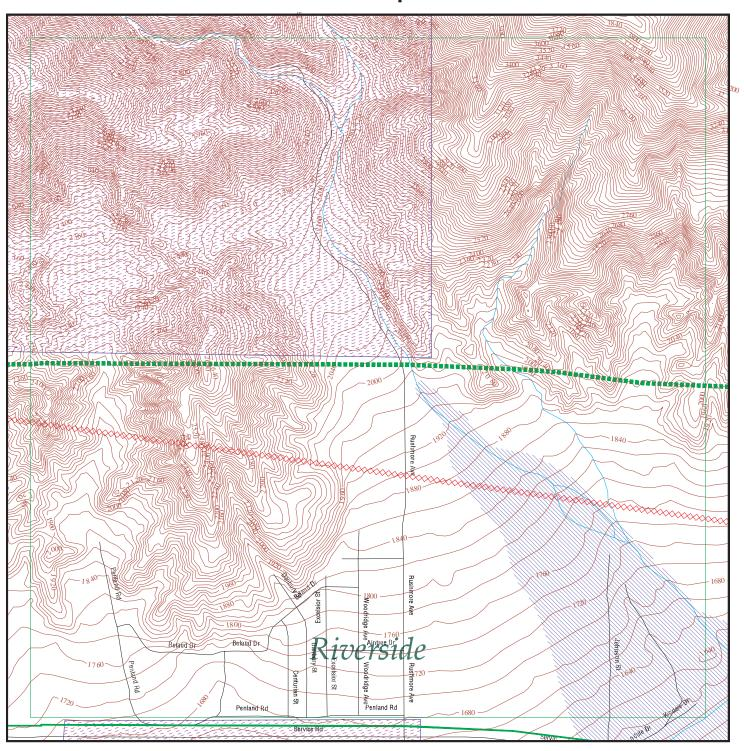
Feature: Indian Reservation

Name: Morongo Indian Reservation

Agency: BIA State: CA

### FOCUS MAP 41 ORPHAN SUMMARY

City	EDR ID	Site Name	Site Address	Zip	Database(s)
BANNING	S106922936	AT&T RANGER MICROWAVE STATION	RT 1 N/W VGRS	92220	SWEEPS UST
BANNING	1000698165	USDA FS VISTA GRANDE	HWY 243 9 MILES S OF BANNING	92220	RCRA-SQG, FINDS
BANNING	94362063	EB I-10 WEST OF APACHE	EB I-10 WEST OF APACHE	92220	ERNS
BANNING	94393520	WB I-10 WEST OF SUNSET	WB I-10 WEST OF SUNSET	92220	ERNS
BANNING	1003879869	MORONGO LAB WASTE	1 MIL N. OF MORONGO RD ADJ GARCIA RD	92220	CERC-NFRAP
BANNING	91220238	WILSON, 1/2 MILE WEST OF SUNSET	WILSON, 1/2 MILE WEST OF SUNSET	92220	ERNS
CABAZON	91201876	E/B INT. 10 WEST OF MIAN ST.	E/B INT. 10 WEST OF MIAN ST.	92230	ERNS
RIVERSIDE COUNTY	M300003140	WEST COAST AGGREGATES, INC.	WEST COAST AGGREGATES INC		MINES
RIVERSIDE COUNTY	M300006400	HANSON AGGREGATES WEST, INC.	EAGLE VALLEY QUARRY		MINES
WHITEWATER	S101590080	WHITEWATER ROCK & SPLY CO	58645 OLD HIGHWAY 60	92282	CA FID UST, SWEEPS UST, HAZNET
WHITEWATER	S105027405	GTE - WHITEWATER	WHITEWATER AVE OFF HWY 10	92282	HIST CORTESE
WHITEWATER	S101590370	GTE WHITEWATER MICRO	WHITEWATER AV/HWY 10	92282	CA FID UST, SWEEPS UST





# EDR DataMap® - Environmental Atlas

#### **SCE/West of Devers** Legend Roads Powerlines Listed Sites Waterways Major Roads | Railroads Pipelines Superfund Sites Sensitive Receptors 1/2 Contour Lines Study Boundary Fault Lines Federal DOD Sites Scale in Miles 100-Yr Flood Zones Indian Reservations BIA Copyright $\circledcirc$ 2012 EDR, Inc. $\circledcirc$ 2010 Tele Atlas Rel. 07/2009.

## FOCUS MAP 42 SUMMARY

	Database	Total Plotted
FEDERAL RECORDS		
	NPL	0
	Proposed NPL Delisted NPL	0
	NPL LIENS	0
	CERCLIS	Ö
	CERC-NFRAP	0
	LIENS 2	0
	CORRACTS	0
	RCRA-TSDF RCRA-LQG	0
	RCRA-LQG RCRA-SQG	0
	RCRA-CESQG	Õ
	RCRA-NonGen	0
	US ENG CONTROLS	0
	US INST CONTROL	0
	ERNS HMIRS	0
	DOT OPS	0
	US CDL	0
	US BROWNFIELDS	0
	DOD	0
	FUDS	0
	LUCIS	0
	CONSENT ROD	0
	UMTRA	0
	DEBRIS REGION 9	0
	ODI	0
	MINES	0
	TRIS	0
	TSCA FTTS	0
	HIST FTTS	0
	SSTS	0
	ICIS	0
	PADS	0
	MLTS	0
	RADINFO	0
	FINDS RAATS	0
	SCRD DRYCLEANERS	0
	US HIST CDL	Õ
	PCB TRANSFORMER	0
	FEDERAL FACILITY	0
	COAL ASH DOE	0
	FEMA UST	0
	COAL ASH EPA	0
STATE AND LOCAL RECO	ORDS .	
	HIST Cal-Sites	0

## **FOCUS MAP 42 SUMMARY**

	Database	Total Plotted
	CA BOND EXP. PLAN SCH Toxic Pits SWF/LF WDS WMUDS/SWAT NPDES Cortese HIST CORTESE SWRCY LUST CA FID UST SLIC UST HIST UST LIENS SWEEPS UST CHMIRS LDS AST MCS Notify 65 DEED VCP DRYCLEANERS WIP CDL ENF RESPONSE HAZNET EMI ENVIROSTOR HAULERS HWP FINANCIAL ASSURANCE MWMP PROC	
TRIBAL RECORDS	HWT	0
	INDIAN RESERV INDIAN ODI INDIAN LUST INDIAN UST INDIAN VCP	2 0 0 0 0
EDR PROPRIETARY RE		
	Manufactured Gas Plants	0

## NOTES:

Sites may be listed in more than one database

## MAP FINDINGS FOCUS MAP 42

Map ID Site Database(s) EPA ID Number

IND RES Region MORONGO INDIAN RESERVATION

INDIAN RESERV CIND100397

N/A

MORONGO INDIAN RESERVATIO (County), CA

INDIAN RESERV:

Feature: Indian Reservation

Name: Morongo Indian Reservation

Agency: BIA State: CA

IND RES Region MORONGO INDIAN RESERVATION

INDIAN RESERV CIND100399 N/A

MORONGO INDIAN RESERVATIO (County), CA

INDIAN RESERV:

Feature: Indian Reservation

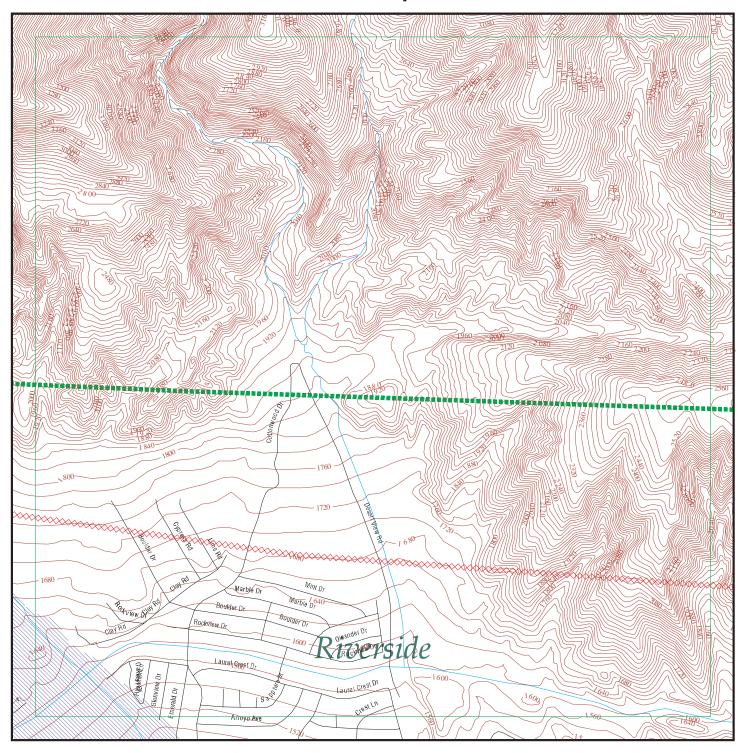
Name: Morongo Indian Reservation

Agency: BIA State: CA

### Count: 12 records

### FOCUS MAP 42 ORPHAN SUMMARY

City	EDR ID	Site Name	Site Address	Zip	Database(s)
BANNING	S106922936	AT&T RANGER MICROWAVE STATION	RT 1 N/W VGRS	92220	SWEEPS UST
BANNING	1000698165	USDA FS VISTA GRANDE	HWY 243 9 MILES S OF BANNING	92220	RCRA-SQG, FINDS
BANNING	94362063	EB I-10 WEST OF APACHE	EB I-10 WEST OF APACHE	92220	ERNS
BANNING	94393520	WB I-10 WEST OF SUNSET	WB I-10 WEST OF SUNSET	92220	ERNS
BANNING	1003879869	MORONGO LAB WASTE	1 MIL N. OF MORONGO RD ADJ GARCIA RD	92220	CERC-NFRAP
BANNING	91220238	WILSON, 1/2 MILE WEST OF SUNSET	WILSON, 1/2 MILE WEST OF SUNSET	92220	ERNS
CABAZON	91201876	E/B INT. 10 WEST OF MIAN ST.	E/B INT. 10 WEST OF MIAN ST.	92230	ERNS
RIVERSIDE COUNTY	M300003140	WEST COAST AGGREGATES, INC.	WEST COAST AGGREGATES INC		MINES
RIVERSIDE COUNTY	M300006400	HANSON AGGREGATES WEST, INC.	EAGLE VALLEY QUARRY		MINES
WHITEWATER	S101590080	WHITEWATER ROCK & SPLY CO	58645 OLD HIGHWAY 60	92282	CA FID UST, SWEEPS UST, HAZNET
WHITEWATER	S105027405	GTE - WHITEWATER	WHITEWATER AVE OFF HWY 10	92282	HIST CORTESE
WHITEWATER	S101590370	GTE WHITEWATER MICRO	WHITEWATER AV/HWY 10	92282	CA FID UST. SWEEPS UST





# EDR DataMap® - Environmental Atlas

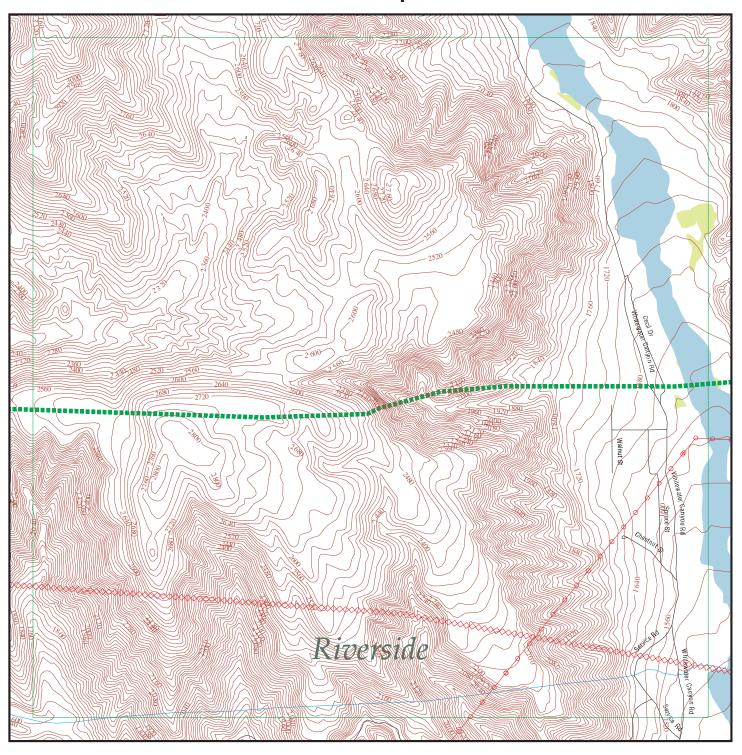
#### **SCE/West of Devers** Legend Roads Powerlines Waterways Water Listed Sites Major Roads | Railroads Superfund Sites Pipelines Sensitive Receptors 1/2 1/4 Contour Lines Study Boundary Fault Lines Scale in Miles 100-Yr Flood Zones Indian Reservations BIA Copyright @ 2012 EDR, Inc. @ 2010 Tele Atlas Rel. 07/2009.

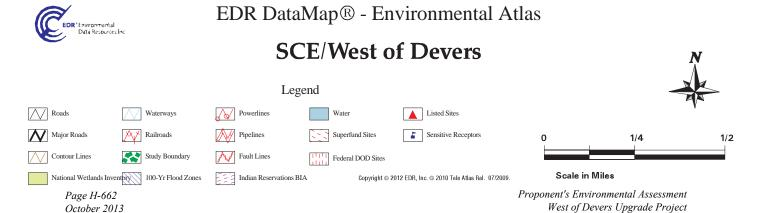
Page H-660 October 2013 Proponent's Environmental Assessment West of Devers Upgrade Project

### Count: 8 records

### FOCUS MAP 43 ORPHAN SUMMARY

City	EDR ID	Site Name	Site Address	Zip	Database(s)
DESERT HOT SPRINGS	S111214769	DPV2 DEVERS YARD	POWER LINE ROAD OF DIABLO RD E		NPDES
RIVERSIDE COUNTY	M300003140	WEST COAST AGGREGATES, INC.	WEST COAST AGGREGATES INC		MINES
RIVERSIDE COUNTY	M300006400	HANSON AGGREGATES WEST, INC.	EAGLE VALLEY QUARRY		MINES
RIVERSIDE COUNTY	M300003150	WYROC INC.	PACIFIC CLAY		MINES
RIVERSIDE COUNTY	M300003149	ROBERT R. FORD TRUCKING, INC.	PACIFIC CLAY / FORD PIT		MINES
WHITEWATER	S101590080	WHITEWATER ROCK & SPLY CO	58645 OLD HIGHWAY 60	92282	CA FID UST, SWEEPS UST, HAZNET
WHITEWATER	S105027405	GTE - WHITEWATER	WHITEWATER AVE OFF HWY 10	92282	HIST CORTESE
WHITEWATER	S101590370	GTE WHITEWATER MICRO	WHITEWATER AV/HWY 10	92282	CA FID UST, SWEEPS UST

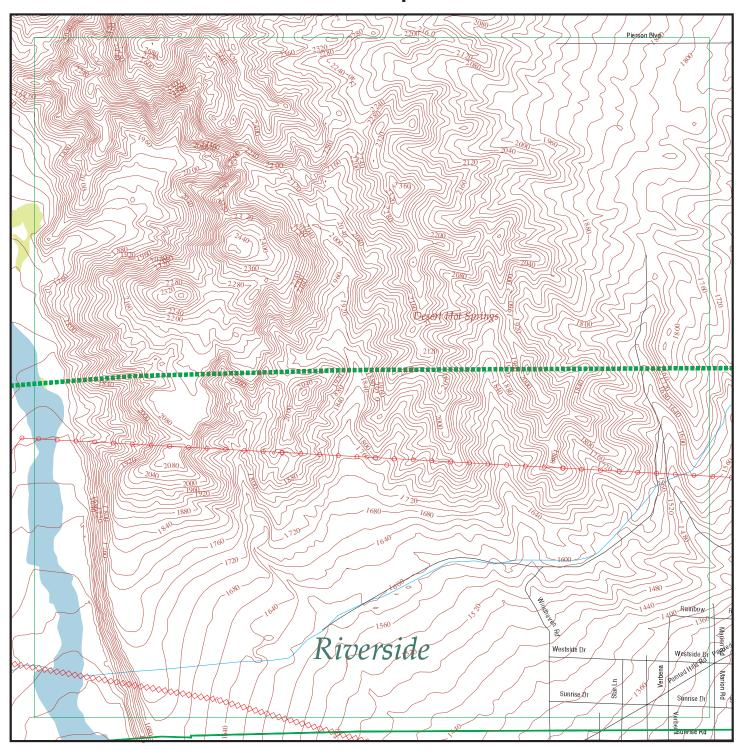




### Count: 7 records

### FOCUS MAP 44 ORPHAN SUMMARY

City	EDR ID	Site Name	Site Address	Zip	Database(s)
DESERT HOT SPRINGS	S11121/760	DPV2 DEVERS YARD	POWER LINE ROAD OF DIABLO RD E		NPDES
RIVERSIDE COUNTY		WEST COAST AGGREGATES, INC.	WEST COAST AGGREGATES INC		MINES
RIVERSIDE COUNTY	M300006400	HANSON AGGREGATES WEST, INC.	EAGLE VALLEY QUARRY		MINES
WHITEWATER	S101590080	WHITEWATER ROCK & SPLY CO	58645 OLD HIGHWAY 60	92282	CA FID UST, SWEEPS UST, HAZNET
WHITEWATER	S101590210	COMMUNICATIONS - WHITEWATER	79 WHITEWATER HILL	92282	CA FID UST, SWEEPS UST
WHITEWATER	S105027405	GTE - WHITEWATER	WHITEWATER AVE OFF HWY 10	92282	HIST CORTESE
WHITEWATER	S101590370	GTE WHITEWATER MICRO	WHITEWATER AV/HWY 10	92282	CA FID UST, SWEEPS UST





# EDR DataMap® - Environmental Atlas

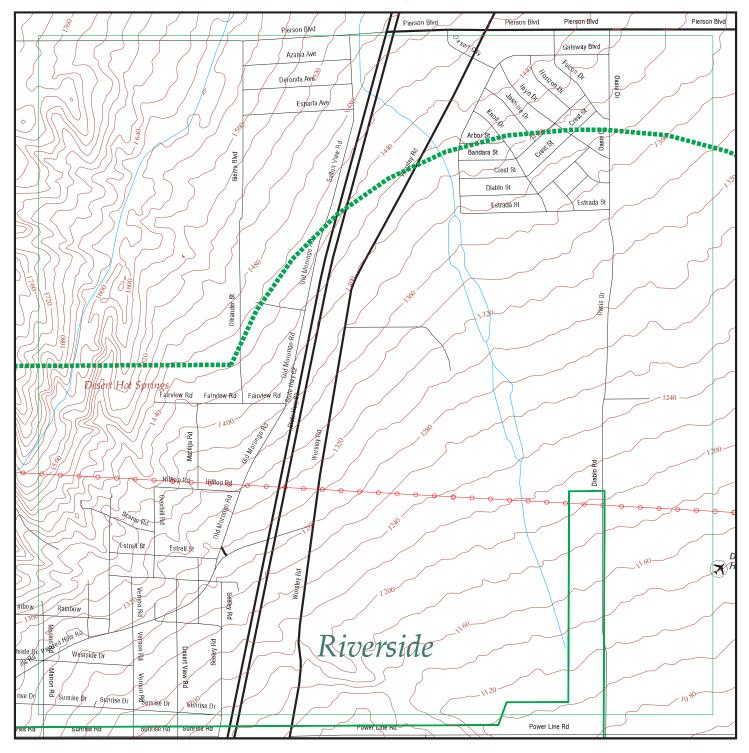
#### **SCE/West of Devers** Legend Roads Listed Sites Waterways Powerlines Water Major Roads Pipelines Superfund Sites Railroads Sensitive Receptors 1/2 1/4 Contour Lines Study Boundary Fault Lines Federal DOD Sites Scale in Miles National Wetlands Inventory 100-Yr Flood Zones Indian Reservations BIA Copyright @ 2012 EDR, Inc. @ 2010 Tele Atlas Rel. 07/2009.

Page H-664 October 2013 Proponent's Environmental Assessment West of Devers Upgrade Project

### Count: 7 records

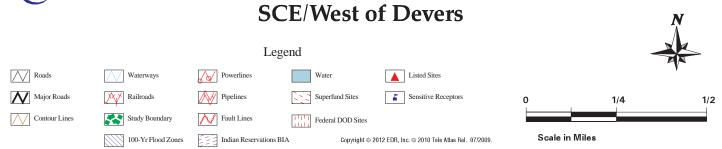
### FOCUS MAP 45 ORPHAN SUMMARY

City	EDR ID	Site Name	Site Address	Zip	Database(s)
DESERT HOT SPRINGS	S111214769	DPV2 DEVERS YARD	POWER LINE ROAD OF DIABLO RD E		NPDES
RIVERSIDE COUNTY		WEST COAST AGGREGATES, INC.	WEST COAST AGGREGATES INC		MINES
RIVERSIDE COUNTY	M300006400	HANSON AGGREGATES WEST, INC.	EAGLE VALLEY QUARRY		MINES
RIVERSIDE COUNTY	M300001891	WHITEWATER ROCK & SUPPLY CO	PAINTED HILLS OPERATION		MINES
WHITEWATER	S101590080	WHITEWATER ROCK & SPLY CO	58645 OLD HIGHWAY 60	92282	CA FID UST, SWEEPS UST, HAZNET
WHITEWATER	S105027405	GTE - WHITEWATER	WHITEWATER AVE OFF HWY 10	92282	HIST CORTESE
WHITEWATER	S101590370	GTE WHITEWATER MICRO	WHITEWATER AV/HWY 10	92282	CA FID UST, SWEEPS UST





# EDR DataMap® - Environmental Atlas

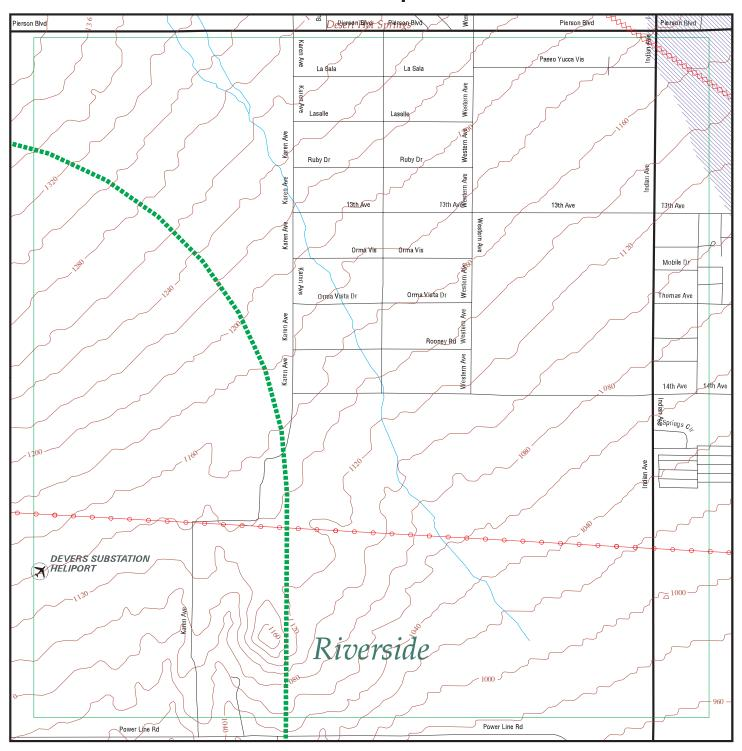


Page H-666 October 2013 Proponent's Environmental Assessment West of Devers Upgrade Project

### Count: 14 records


### FOCUS MAP 46 ORPHAN SUMMARY

City	EDR ID	Site Name	Site Address	Zip	Database(s)
DESERT HOT SPRINGS	U001573860	DESERT HOT SPRINGS CORPORATION	DESERT HOT SPRINGS	92240	HIST UST
DESERT HOT SPRINGS	S111214769	DPV2 DEVERS YARD	POWER LINE ROAD OF DIABLO RD E		NPDES
DESERT HOT SPRINGS	1014465351	CPV SENTINEL ENERGY PROJECT	62575 POWER LINE RD	92240	RCRA-LQG
DESERT HOT SPRINGS	S106388941	THRIFTY BEST SEVICES	65350 SAN JACINTO	92240	SLIC
DESERT HOT SPRINGS	1014674073	DEVERS SUBSTATION	UNKNOWN	92240	FINDS
RIVERSIDE	S110732949	DEVERS 1 CONSTRUCTION STORAGE YARD	POWERLINE ROAD OF DIABLO RD E	92240	NPDES
RIVERSIDE COUNTY	M300003147	COACHELLA VALLEY AGGREGATE	COACHELLA VALLEY AGGREGATE		MINES
RIVERSIDE COUNTY	M300003140	WEST COAST AGGREGATES, INC.	WEST COAST AGGREGATES INC		MINES
RIVERSIDE COUNTY	M300006400	HANSON AGGREGATES WEST, INC.	EAGLE VALLEY QUARRY		MINES
RIVERSIDE COUNTY	M300001891	WHITEWATER ROCK & SUPPLY CO	PAINTED HILLS OPERATION		MINES
RIVERSIDE COUNTY	M300003139	CHANDLER AGGREGATES, INC.	SIERRA PLANT		MINES
WHITEWATER	S101590080	WHITEWATER ROCK & SPLY CO	58645 OLD HIGHWAY 60	92282	CA FID UST, SWEEPS UST, HAZNET
WHITEWATER	S105027405	GTE - WHITEWATER	WHITEWATER AVE OFF HWY 10	92282	HIST CORTESE
WHITEWATER	S101590370	GTE WHITEWATER MICRO	WHITEWATER AV/HWY 10	92282	CA FID UST, SWEEPS UST





# EDR DataMap® - Environmental Atlas

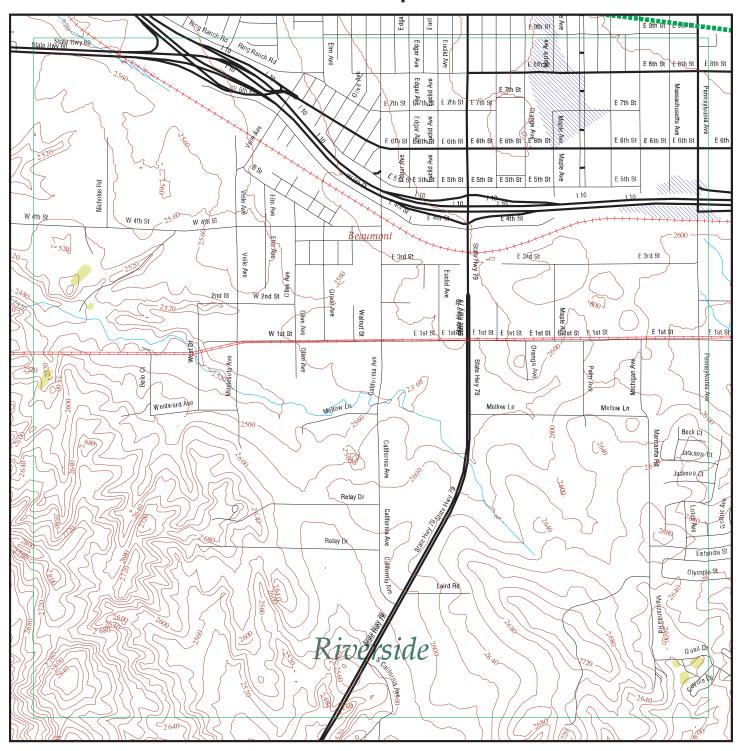


Page H-668 October 2013 Proponent's Environmental Assessment West of Devers Upgrade Project

### Count: 8 records


### FOCUS MAP 47 ORPHAN SUMMARY

City	EDR ID	Site Name	Site Address	Zip	Database(s)
DESERT HOT SPRINGS	U001573860	DESERT HOT SPRINGS CORPORATION	DESERT HOT SPRINGS	92240	HIST UST
DESERT HOT SPRINGS	U004183235	ARCO AM/PM #82686	20000 INDIAN CANYON AVE	92240	UST
DESERT HOT SPRINGS	S111214769	DPV2 DEVERS YARD	POWER LINE ROAD OF DIABLO RD E		NPDES
DESERT HOT SPRINGS	1014465351	CPV SENTINEL ENERGY PROJECT	62575 POWER LINE RD	92240	RCRA-LQG
DESERT HOT SPRINGS	1014674073	DEVERS SUBSTATION	UNKNOWN	92240	FINDS
RIVERSIDE	S110732949	DEVERS 1 CONSTRUCTION STORAGE YARD	POWERLINE ROAD OF DIABLO RD E	92240	NPDES
RIVERSIDE COUNTY	M300003140	WEST COAST AGGREGATES, INC.	WEST COAST AGGREGATES INC		MINES
RIVERSIDE COUNTY	M300006400	HANSON AGGREGATES WEST, INC.	EAGLE VALLEY QUARRY		MINES





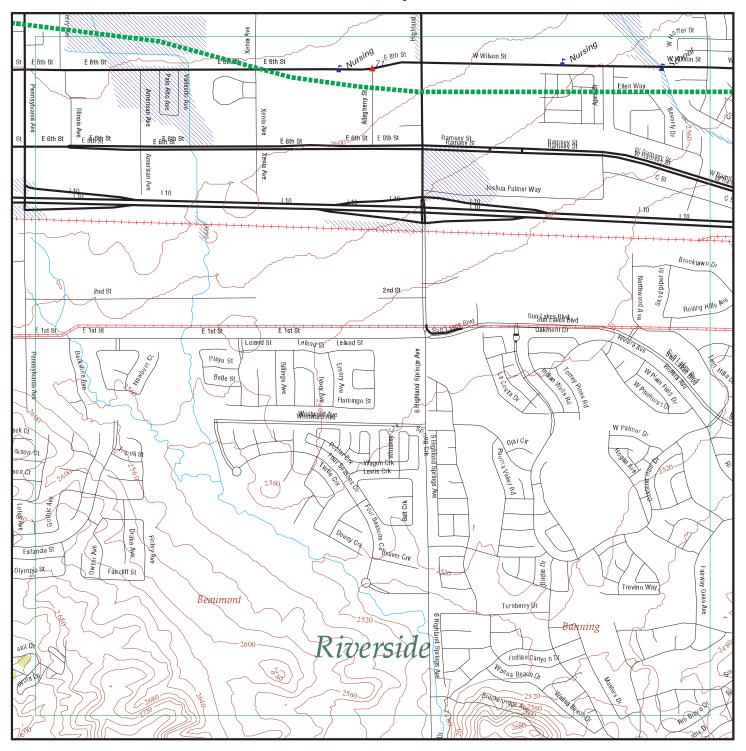
## EDR DataMap® - Environmental Atlas



Page H-670 October 2013

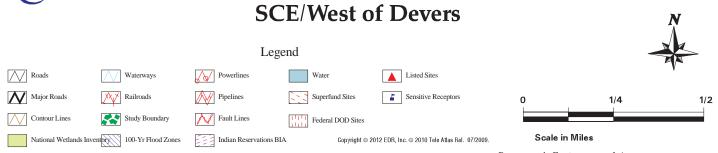
### FOCUS MAP 48 ORPHAN SUMMARY

City	EDR ID	Site Name	Site Address	Zip	Database(s)
BEAUMONT	U004151239	SOUTHLAND PETROLEUM, INC-ARCO AM/PM	450 1ST ST	92223	UST
BEAUMONT	1014387170	WALMART SUPERCENTER NO 5156	1540 E 2ND ST	92223	RCRA-SQG
BEAUMONT	1010313546	HOME DEPOT NO HD8987	1480 E 2ND ST	92223	RCRA-SQG
BEAUMONT	1010313573	HOME DEPOT NO HD8987	1480 E 2ND ST	92223	RCRA-NonGen
BEAUMONT	A100325304	WAL-MART SUPERCENTER #5156	1540 E 2ND STREET	92223	AST
BEAUMONT	U001573592	THREE RINGS RANCH	W. 8TH ST	92223	HIST UST
BEAUMONT	S110654908	CAL TRANS	BEAUMONT AVE & I 10	92223	LUST
BEAUMONT	S107736152	COMMUNITY DAY SCHOOL NO. 1	CHERRY AVE & ANTONELLE AVE	92223	SCH, ENVIROSTOR
BEAUMONT	S106924834	COMMUNICATIONS - MT DAVID	31 MT DAVID	92223	SWEEPS UST
BEAUMONT	S109284930	THRIFTY #347/ARCO #9719	401 E E 6TH ST	92223	LUST
BEAUMONT	S105022732	SO CAL GAS/BEAUMONT MGP	S. E. CNR. CALIFORNIA / 3	92223	HIST CORTESE
BEAUMONT	1003878770	LOCKHEED CORP AIRCRAFT LDFL	HIGHLAND SPRINGS RD	92223	CERC-NFRAP
BEAUMONT	1010313267	RISCO, INC.	390 RISCO CIRCLE	92223	RCRA-LQG
BEAUMONT	1000698009	FOUR COR PIPELINE CO BEAUMONT	7 MI S OF BEAUMONT	92223	RCRA-NonGen, FINDS
BEAUMONT	S109284843	SOUTHWEST MOTORS	449 W W 6TH ST	92223	LUST
RIVERSIDE	S110735963	SCE - EL CASCO SYSTEM PROJECT	SAN TIMOTEO CANYON RD	92223	NPDES
RIVERSIDE COUNTY	M300002115	AUDREY LYNN MINE	AUDREY LYNN MINE		MINES
RIVERSIDE COUNTY	M300003140	WEST COAST AGGREGATES, INC.	WEST COAST AGGREGATES INC		MINES
RIVERSIDE COUNTY	M300006400	HANSON AGGREGATES WEST, INC.	EAGLE VALLEY QUARRY		MINES
RIVERSIDE COUNTY	M300003143	E. L. YEARGER CONSTRUCTION	PLANTS A & B		MINES





# EDR DataMap® - Environmental Atlas



Page H-672 October 2013 Proponent's Environmental Assessment West of Devers Upgrade Project

### FOCUS MAP 49 SUMMARY

	Database	Total Plotted
FEDERAL RECORDS		
STATE AND LOCAL RECO	NPL Proposed NPL Delisted NPL NPL LIENS CERCLIS CERC-NFRAP LIENS 2 CORRACTS RCRA-TSDF RCRA-LQG RCRA-SQG RCRA-CESQG RCRA-NonGen US ENG CONTROLS US INST CONTROL ERNS HMIRS DOT OPS US CDL US BROWNFIELDS DOD FUDS LUCIS CONSENT ROD UMTRA DEBRIS REGION 9 ODI MINES TRIS TSCA FTTS HIST FTTS SSTS ICIS PADS MLTS RADINFO FINDS RAATS SCRD DRYCLEANERS US HIST CDL PCB TRANSFORMER FEDERAL FACILITY COAL ASH DOE FEMA UST COALS	
THE PART HOUSE REGU	HIST Cal-Sites	0
	HIST Cal-Sites	0

### **FOCUS MAP 49 SUMMARY**

	Database	Total Plotted
	CA BOND EXP. PLAN SCH Toxic Pits SWF/LF WDS WMUDS/SWAT NPDES Cortese HIST CORTESE SWRCY LUST CA FID UST SLIC UST HIST UST LIENS SWEEPS UST CHMIRS LDS AST MCS Notify 65 DEED VCP DRYCLEANERS WIP CDL ENF RESPONSE HAZNET EMI ENVIROSTOR HAULERS HWP	0 1 0 0 0 0 0 0 0 0 0 0 0 0 0 0 0 0 0 0
	FINANCIAL ASSURANCE MWMP PROC HWT	0 0 0 0
TRIBAL RECORDS		
	INDIAN RESERV INDIAN ODI INDIAN LUST INDIAN UST INDIAN VCP	0 0 0 0
EDR PROPRIETARY RE	CORDS	
		_

## NOTES:

Sites may be listed in more than one database

Manufactured Gas Plants

0

#### 71 DEUTCH ELEMENTARY SCHOOL NO. 1 8TH/ALLEGHENY BEAUMONT, CA 92223

SCH S107736218 ENVIROSTOR N/A

SCH:

Facility ID: 33010032

Site Type: School Investigation

Site Type Detail: School

Site Mgmt. Req.: NONE SPECIFIED

Acres: 12.5
National Priorities List: NO
Cleanup Oversight Agencies: SMBRP
Lead Agency: SMBRP

Lead Agency Description: DTSC - Site Mitigation And Brownfield Reuse Program

Project Manager: Not reported Supervisor: Javier Hinojosa

Division Branch: Southern California Schools & Brownfields Outreach

 Site Code:
 404188

 Assembly:
 65

 Senate:
 37

Special Program Status: Not reported
Status: No Further Action
Status Date: 12/18/2001

Restricted Use: NO

Funding: School District
Latitude: 33.933
Longitude: -116.95

APN: NONE SPECIFIED

Past Use: AGRICULTURAL - ROW CROPS
Potential COC: 30001, 30004, 30006, 30007, 30008

Confirmed COC: 30001-NO,30004-NO,30006-NO,30007-NO,30008-NO

Potential Description: SOIL

Alias Name: BEAUMONT UNIFIED SCHOOL DISTRICT

Alias Type: Alternate Name

Alias Name: BEAUMONT USD-DEUTSCH 1 PROPOSED ELE SCH

Alias Type: Alternate Name

Alias Name: DEUTCH ELEMENTARY NO. 1 (PROPOSED)

Alias Type: Alternate Name

Alias Name: 404188

Alias Type: Project Code (Site Code)

Alias Name: 33010032

Alias Type: Envirostor ID Number

Completed Info:

Completed Area Name: PROJECT WIDE Completed Sub Area Name: Not reported

Completed Document Type: Cost Recovery Closeout Memo

Completed Date: 03/06/2002 Comments: Not reported

Completed Area Name: PROJECT WIDE Completed Sub Area Name: Not reported

Completed Document Type: Preliminary Endangerment Assessment Report

Completed Date: 12/18/2001

Comments: DTSC approved the PEA Report with a no further action determination.

Completed Area Name: PROJECT WIDE Completed Sub Area Name: Not reported

Completed Document Type: Preliminary Endangerment Assessment Workplan

#### **DEUTCH ELEMENTARY SCHOOL NO. 1 (Continued)**

S107736218

Completed Date: 06/06/2001 Comments: Not reported

Future Area Name: Not reported Future Sub Area Name: Not reported Not reported Future Document Type: Future Due Date: Not reported Schedule Area Name: Not reported Schedule Sub Area Name: Not reported Not reported Schedule Document Type: Not reported Schedule Due Date: Schedule Revised Date: Not reported

**ENVIROSTOR:** 

Site Type: School Investigation

Site Type Detailed: School
Acres: 12.5
NPL: NO
Regulatory Agencies: SMBRP
Lead Agency: SMBRP
Program Manager: Not reported
Supervisor: Javier Hinojosa

Division Branch: Southern California Schools & Brownfields Outreach

 Facility ID:
 33010032

 Site Code:
 404188

 Assembly:
 65

 Senate:
 37

Special Program: Not reported
Status: No Further Action
Status Date: 12/18/2001

Restricted Use: NO

Site Mgmt. Req.: NONE SPECIFIED Funding: School District 116.95 NONE SPECIFIED School District 116.95

APN: NONE SPECIFIED

Past Use: AGRICULTURAL - ROW CROPS
Potential COC: 30001, 30004, 30006, 30007, 30008

Confirmed COC: 30001-NO,30004-NO,30006-NO,30007-NO,30008-NO

Potential Description: SOIL

Alias Name: BEAUMONT UNIFIED SCHOOL DISTRICT

Alias Type: Alternate Name

Alias Name: BEAUMONT USD-DEUTSCH 1 PROPOSED ELE SCH

Alias Type: Alternate Name

Alias Name: DEUTCH ELEMENTARY NO. 1 (PROPOSED)

Alias Type: Alternate Name

Alias Name: 404188

Alias Type: Project Code (Site Code)

Alias Name: 33010032

Alias Type: Envirostor ID Number

Completed Info:

Completed Area Name: PROJECT WIDE Completed Sub Area Name: Not reported

Completed Document Type: Cost Recovery Closeout Memo

Completed Date: 03/06/2002 Comments: Not reported

### **DEUTCH ELEMENTARY SCHOOL NO. 1 (Continued)**

S107736218

Completed Area Name: PROJECT WIDE Completed Sub Area Name: Not reported

Completed Document Type: Preliminary Endangerment Assessment Report

Completed Date: 12/18/2001

Comments: DTSC approved the PEA Report with a no further action determination.

Completed Area Name: PROJECT WIDE Completed Sub Area Name: Not reported

Completed Document Type: Preliminary Endangerment Assessment Workplan

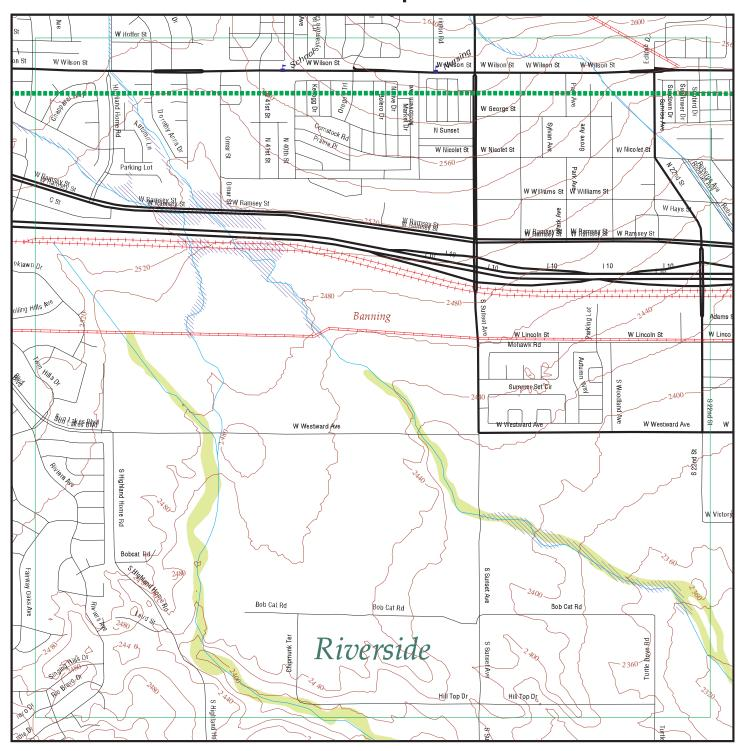
Completed Date: 06/06/2001 Comments: Not reported

Future Area Name: Not reported Not reported Future Sub Area Name: Not reported Future Document Type: Not reported Future Due Date: Schedule Area Name: Not reported Not reported Schedule Sub Area Name: Schedule Document Type: Not reported Not reported Schedule Due Date: Schedule Revised Date: Not reported

#### FOCUS MAP 49 ORPHAN SUMMARY

City	EDR ID	Site Name	Site Address	Zip	Database(s)
BANNING	S106922936	AT&T RANGER MICROWAVE STATION	RT 1 N/W VGRS	92220	SWEEPS UST
BANNING	1000698165	USDA FS VISTA GRANDE	HWY 243 9 MILES S OF BANNING	92220	RCRA-SQG, FINDS
BANNING	S109284966	SHELL BANNING	780 E E RAMSEY ST	92220	LUST
BANNING	94362063	EB I-10 WEST OF APACHE	EB I-10 WEST OF APACHE	92220	ERNS
BANNING	94393520	WB I-10 WEST OF SUNSET	WB I-10 WEST OF SUNSET	92220	ERNS
BANNING	1003879869	MORONGO LAB WASTE	1 MIL N. OF MORONGO RD ADJ GARCIA RD	92220	CERC-NFRAP
BANNING	1014387430	RITE AID 5672	806 RAMSEY ST	92220	RCRA-CESQG
BANNING	A100340173	BANNING (DISTRICT 8)	2033 RAMSEY	92220	AST
BANNING	S111290834	CALTRANS BANNING MAINTENANCE STATION	2033 E RAMSEY SREET		SWF/LF
BANNING	1006833674	TWIN PINES RANCH	TWIN PINES RD SE	92220	FINDS, LUST
BANNING	91220238	WILSON, 1/2 MILE WEST OF SUNSET	WILSON, 1/2 MILE WEST OF SUNSET	92220	ERNS
BEAUMONT	U004151239	SOUTHLAND PETROLEUM, INC-ARCO AM/PM	450 1ST ST	92223	UST
BEAUMONT	1014387170	WALMART SUPERCENTER NO 5156	1540 E 2ND ST	92223	RCRA-SQG
BEAUMONT	1010313546	HOME DEPOT NO HD8987	1480 E 2ND ST	92223	RCRA-SQG
BEAUMONT	1010313573	HOME DEPOT NO HD8987	1480 E 2ND ST	92223	RCRA-NonGen
BEAUMONT	A100325304	WAL-MART SUPERCENTER #5156	1540 E 2ND STREET	92223	AST
BEAUMONT	U001573592	THREE RINGS RANCH	W. 8TH ST	92223	HIST UST
BEAUMONT	S110654908	CAL TRANS	BEAUMONT AVE & I 10	92223	LUST
BEAUMONT	S107736152	COMMUNITY DAY SCHOOL NO. 1	CHERRY AVE & ANTONELLE AVE	92223	SCH, ENVIROSTOR
BEAUMONT	S109284930	THRIFTY #347/ARCO #9719	401 E E 6TH ST	92223	LUST
BEAUMONT	S107736622	LOCKHEED PROPULSION-BEAUMONT NO. 1	HIGHLAND SPRINGS RD	92223	RESPONSE, ENVIROSTOR
BEAUMONT	1003878770	LOCKHEED CORP AIRCRAFT LDFL	HIGHLAND SPRINGS RD	92223	CERC-NFRAP
BEAUMONT	S109284843	SOUTHWEST MOTORS	449 W W 6TH ST	92223	LUST
RIVERSIDE	S110735963	SCE - EL CASCO SYSTEM PROJECT	SAN TIMOTEO CANYON RD	92223	NPDES
RIVERSIDE COUNTY	M300002115	AUDREY LYNN MINE	AUDREY LYNN MINE		MINES
RIVERSIDE COUNTY	M300003140	WEST COAST AGGREGATES, INC.	WEST COAST AGGREGATES INC		MINES
RIVERSIDE COUNTY	M300006400	HANSON AGGREGATES WEST, INC.	EAGLE VALLEY QUARRY		MINES
RIVERSIDE COUNTY	M300003139	CHANDLER AGGREGATES, INC.	SIERRA PLANT		MINES
RIVERSIDE COUNTY	M300003144	WYROC, INC.	WYROC LAKE STREET PLANT		MINES

# Focus Map 50





# EDR DataMap® - Environmental Atlas

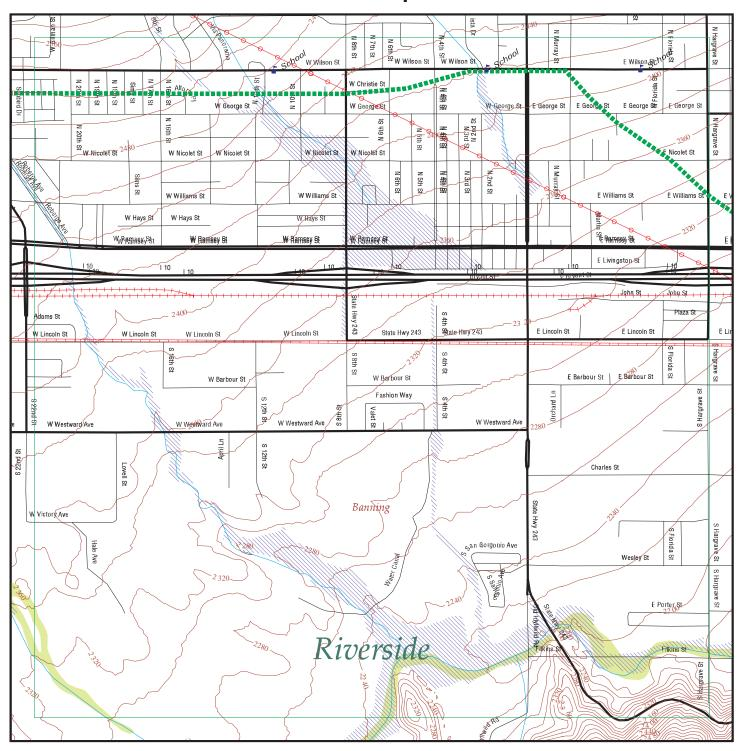
#### **SCE/West of Devers** Legend Roads Listed Sites Powerlines Water Waterways Major Roads Superfund Sites XXX Railroads Pipelines Sensitive Receptors 1/4 1/2 Contour Lines Study Boundary Fault Lines Federal DOD Sites Scale in Miles National Wetlands Inventory 100-Yr Flood Zones Indian Reservations BIA Copyright $\circledcirc$ 2012 EDR, Inc. $\circledcirc$ 2010 Tele Atlas Rel. 07/2009.

Proponent's Environmental Assessment West of Devers Upgrade Project Page H-679 October 2013

#### FOCUS MAP 50 ORPHAN SUMMARY

City	EDR ID	Site Name	Site Address	Zip	Database(s)
BANNING	S106922936	AT&T RANGER MICROWAVE STATION	RT 1 N/W VGRS	92220	SWEEPS UST
BANNING	1000698165	USDA FS VISTA GRANDE	HWY 243 9 MILES S OF BANNING	92220	RCRA-SQG, FINDS
BANNING	S109284966	SHELL BANNING	780 E E RAMSEY ST	92220	LUST
BANNING	1000213847	GENERAL TELPHONE OF CA	91708160 W HAYS ST	92220	RCRA-SQG, FINDS
BANNING	94362063	EB I-10 WEST OF APACHE	EB I-10 WEST OF APACHE	92220	ERNS
BANNING	94393520	WB I-10 WEST OF SUNSET	WB I-10 WEST OF SUNSET	92220	ERNS
BANNING	1003879869	MORONGO LAB WASTE	1 MIL N. OF MORONGO RD ADJ GARCIA RD	92220	CERC-NFRAP
BANNING	1014387430	RITE AID 5672	806 RAMSEY ST	92220	RCRA-CESQG
BANNING	A100340173	BANNING (DISTRICT 8)	2033 RAMSEY	92220	AST
BANNING	1006833674	TWIN PINES RANCH	TWIN PINES RD SE	92220	FINDS, LUST
BANNING	S106924833	COMMUNICATIONS - BANNING	WILLIAMS / ALESSANDR	92220	SWEEPS UST
BANNING	91220238	WILSON, 1/2 MILE WEST OF SUNSET	WILSON, 1/2 MILE WEST OF SUNSET	92220	ERNS
RIVERSIDE COUNTY	M300003140	WEST COAST AGGREGATES, INC.	WEST COAST AGGREGATES INC		MINES
RIVERSIDE COUNTY	M300006400	HANSON AGGREGATES WEST, INC.	EAGLE VALLEY QUARRY		MINES
RIVERSIDE COUNTY	M300003141	SAN JACINTO AGGREGATES, INC	SOBOBA PLANT		MINES

# Focus Map 51





# EDR DataMap® - Environmental Atlas



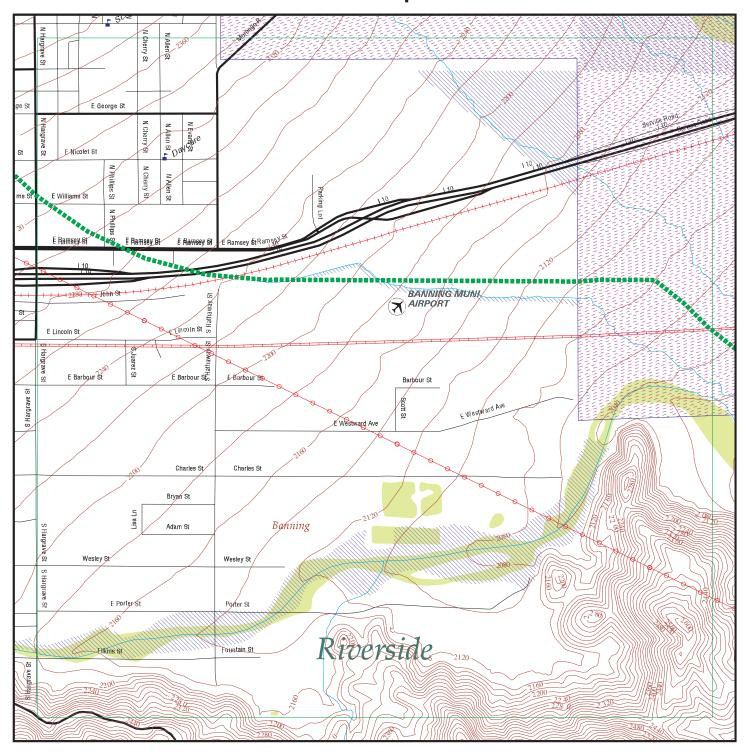
Proponent's Environmental Assessment West of Devers Upgrade Project

October 2013

#### FOCUS MAP 51 ORPHAN SUMMARY

City	EDR ID	Site Name	Site Address	Zip	Database(s)
BANNING	S106922936	AT&T RANGER MICROWAVE STATION	RT 1 N/W VGRS	92220	SWEEPS UST
BANNING	1000698165	USDA FS VISTA GRANDE	HWY 243 9 MILES S OF BANNING	92220	RCRA-SQG, FINDS
BANNING	U001573528	BEAUMONT FUELING STATION	41331 E 5TH ST.	92220	HIST UST
BANNING	S109284966	SHELL BANNING	780 E E RAMSEY ST	92220	LUST
BANNING	1000213847	GENERAL TELPHONE OF CA	91708160 W HAYS ST	92220	RCRA-SQG, FINDS
BANNING	94362063	EB I-10 WEST OF APACHE	EB I-10 WEST OF APACHE	92220	ERNS
BANNING	94393520	WB I-10 WEST OF SUNSET	WB I-10 WEST OF SUNSET	92220	ERNS
BANNING	1003879869	MORONGO LAB WASTE	1 MIL N. OF MORONGO RD ADJ GARCIA RD	92220	CERC-NFRAP
BANNING	1014387430	RITE AID 5672	806 RAMSEY ST	92220	RCRA-CESQG
BANNING	A100340173	BANNING (DISTRICT 8)	2033 RAMSEY	92220	AST
BANNING	S110711859	BANNING RIFLE RANGE	E SAN BERN S	92220	ENVIROSTOR
BANNING	S106924833	COMMUNICATIONS - BANNING	WILLIAMS / ALESSANDR	92220	SWEEPS UST
BANNING	91220238	WILSON, 1/2 MILE WEST OF SUNSET	WILSON, 1/2 MILE WEST OF SUNSET	92220	ERNS
RIVERSIDE COUNTY	M300003140	WEST COAST AGGREGATES, INC.	WEST COAST AGGREGATES INC		MINES
RIVERSIDE COUNTY	M300006400	HANSON AGGREGATES WEST, INC.	EAGLE VALLEY QUARRY		MINES

# Focus Map 52





# EDR DataMap® - Environmental Atlas

#### **SCE/West of Devers** Legend Roads Powerlines Waterways Water Listed Sites Major Roads | Railroads Superfund Sites Pipelines Sensitive Receptors 1/4 1/2 Contour Lines Study Boundary Fault Lines Federal DOD Sites Scale in Miles National Wetlands Inventory 100-Yr Flood Zones Indian Reservations BIA Copyright $\circledcirc$ 2012 EDR, Inc. $\circledcirc$ 2010 Tele Atlas Rel. 07/2009. Page H-683 Proponent's Environmental Assessment

Proponent's Environmental Assessment West of Devers Upgrade Project

Page H-683 October 2013

# FOCUS MAP 52 SUMMARY

	Database	Total Plotted
FEDERAL RECORDS		
LIDENAL NEUGONIDO	NPL Proposed NPL Delisted NPL NPL LIENS CERCLIS CERC-NFRAP LIENS 2 CORRACTS RCRA-TSDF RCRA-LQG RCRA-SQG RCRA-CESQG RCRA-NonGen US ENG CONTROLS US INST CONTROL ERNS HMIRS DOT OPS US CDL US BROWNFIELDS DOD FUDS LUCIS CONSENT ROD UMTRA DEBRIS REGION 9 ODI MINES TRIS TSCA FTTS HIST FTTS SSTS ICIS PADS MLTS RADINFO FINDS RAATS SCRD DRYCLEANERS US HIST CDL PCB TRANSFORMER FEDERAL FACIETY	000000000000000000000000000000000000000
	COAL ASH DOE FEMA UST COAL ASH EPA	0 0 0
STATE AND LOCAL REC		-
	HIST Cal-Sites	0

# FOCUS MAP 52 SUMMARY

	Database	Total Plotted
	CA BOND EXP. PLAN SCH Toxic Pits SWF/LF WDS WMUDS/SWAT NPDES Cortese HIST CORTESE SWRCY LUST CA FID UST SLIC UST HIST UST LIENS SWEEPS UST CHMIRS LDS AST MCS Notify 65 DEED VCP DRYCLEANERS WIP CDL ENF RESPONSE HAZNET EMI ENVIROSTOR HAULERS HWP FINANCIAL ASSURANCE MWMP PROC HWT	
TRIBAL RECORDS		
	INDIAN RESERV INDIAN ODI INDIAN LUST INDIAN UST INDIAN VCP	1 0 0 0 0
EDR PROPRIETARY RECORI	DS Manufactured Gas Plants	0
	manadarea Gas Fiants	J

## NOTES:

Sites may be listed in more than one database

IND RES Region MORONGO INDIAN RESERVATION

INDIAN RESERV CIND100397 N/A

MORONGO INDIAN RESERVATIO (County), CA

INDIAN RESERV:

Feature: Indian Reservation

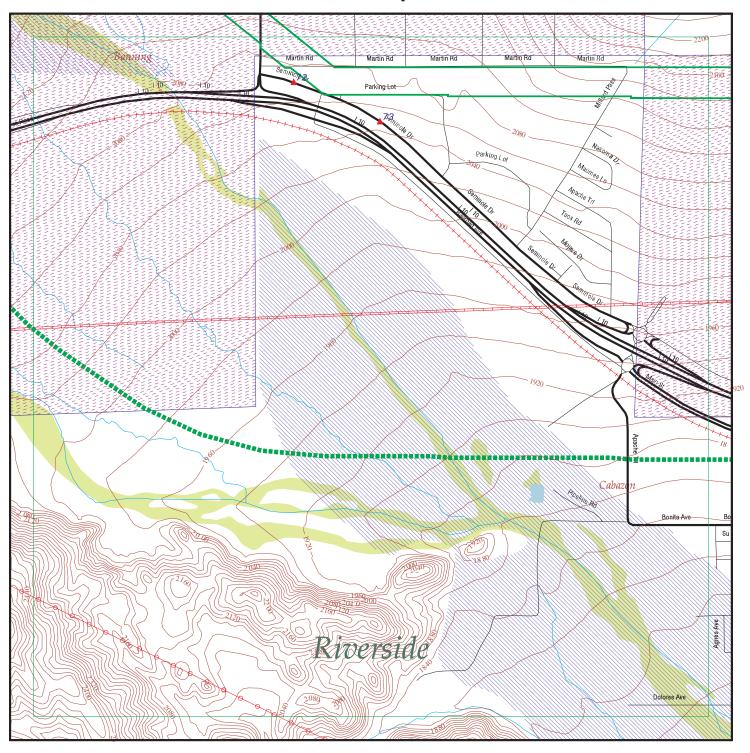
Name: Morongo Indian Reservation

Agency: BIA State: CA

#### FOCUS MAP 52 ORPHAN SUMMARY

City	EDR ID	Site Name	Site Address	Zip	Database(s)
BANNING	S106922936	AT&T RANGER MICROWAVE STATION	RT 1 N/W VGRS	92220	SWEEPS UST
BANNING	1000698165	USDA FS VISTA GRANDE	HWY 243 9 MILES S OF BANNING	92220	RCRA-SQG, FINDS
BANNING	S109284966	SHELL BANNING	780 E E RAMSEY ST	92220	LUST
BANNING	U003802131	BANNING MUNICIPAL AIRPORT	200 HATHAWAY ST	92220	UST
BANNING	94362063	EB I-10 WEST OF APACHE	EB I-10 WEST OF APACHE	92220	ERNS
BANNING	94393520	WB I-10 WEST OF SUNSET	WB I-10 WEST OF SUNSET	92220	ERNS
BANNING	1003879869	MORONGO LAB WASTE	1 MIL N. OF MORONGO RD ADJ GARCIA RD	92220	CERC-NFRAP
BANNING	1014387430	RITE AID 5672	806 RAMSEY ST	92220	RCRA-CESQG
BANNING	A100340173	BANNING (DISTRICT 8)	2033 RAMSEY	92220	AST
BANNING	S106924833	COMMUNICATIONS - BANNING	WILLIAMS / ALESSANDR	92220	SWEEPS UST
BANNING	91220238	WILSON, 1/2 MILE WEST OF SUNSET	WILSON, 1/2 MILE WEST OF SUNSET	92220	ERNS
CABAZON	91201876	E/B INT. 10 WEST OF MIAN ST.	E/B INT. 10 WEST OF MIAN ST.	92230	ERNS
RIVERSIDE COUNTY	M300003140	WEST COAST AGGREGATES, INC.	WEST COAST AGGREGATES INC		MINES
RIVERSIDE COUNTY	M300006400	HANSON AGGREGATES WEST, INC.	EAGLE VALLEY QUARRY		MINES

# Focus Map 53





# EDR DataMap® - Environmental Atlas

#### **SCE/West of Devers** Legend Roads Waterways Powerlines Listed Sites Major Roads Railroads Pipelines Superfund Sites Sensitive Receptors 1/4 Study Boundary Fault Lines Federal DOD Sites Scale in Miles National Wetlands Inventory 100-Yr Flood Zones Indian Reservations BIA Copyright © 2012 EDR, Inc. © 2010 Tele Atlas Rel. 07/2009.

Page H-688 October 2013 Proponent's Environmental Assessment West of Devers Upgrade Project

# FOCUS MAP 53 SUMMARY

	Database	Total Plotted
FEDERAL RECORDS		
	NPL Proposed NPL Delisted NPL NPL LIENS CERCLIS CERC-NFRAP LIENS 2 CORRACTS RCRA-TSDF RCRA-LQG RCRA-SQG RCRA-SQG RCRA-ONGEN US ENG CONTROLS US INST CONTROL ERNS HMIRS DOT OPS US CDL US BROWNFIELDS DOD FUDS LUCIS CONSENT ROD UMTRA DEBRIS REGION 9 ODI MINES TRIS TSCA FTTS HIST FTTS SSTS ICIS PADS MLTS RADINFO FINDS RAATS SCRD DRYCLEANERS US HIST CDL PCB TRANSFORMER FEDERAL FACILITY COAL ASH DOE FEMA UST COAL ASH EPA	0 0 0 0 0 0 0 0 0 0 0 0 0 0 0 0 0 0 0
STATE AND LOCAL REC		
	HIST Cal-Sites	0

### **FOCUS MAP 53 SUMMARY**

	Database	Total Plotted
	CA BOND EXP. PLAN SCH Toxic Pits SWF/LF WDS WMUDS/SWAT NPDES Cortese HIST CORTESE SWRCY LUST CA FID UST SLIC UST HIST UST LIENS SWEEPS UST CHMIRS LDS AST MCS Notify 65 DEED VCP DRYCLEANERS WIP CDL ENF RESPONSE HAZNET EMI ENVIROSTOR HAULERS HWP FINANCIAL ASSURANCE MWMP PROC HWT	0 0 0 0 0 0 0 0 0 0 0 0 0 0 0 0 0 0 0
TRIBAL RECORDS		
	INDIAN RESERV INDIAN ODI INDIAN LUST INDIAN UST INDIAN VCP	2 0 0 0 0
EDR PROPRIETARY RE		
	Manufactured Gas Plants	0

## NOTES:

Sites may be listed in more than one database

IND RES Region MORONGO INDIAN RESERVATION

INDIAN RESERV CIND100397

N/A

MORONGO INDIAN RESERVATIO (County), CA

INDIAN RESERV:

Feature: Indian Reservation

Name: Morongo Indian Reservation

Agency: BIA State: CA

IND RES Region MORONGO INDIAN RESERVATION

INDIAN RESERV CIND100400

N/A

MORONGO INDIAN RESERVATIO (County), CA

INDIAN RESERV:

Feature: Indian Reservation

Name: Morongo Indian Reservation

Agency: BIA State: CA

72

CHEVRON STATION NO 207497 48320 SEMINOLE CABAZON, CA 92230 RCRA-SQG 1006804927 FINDS CAR000118448 HAZNET

RCRA-SQG:

Date form received by agency: 05/16/2002

Facility name: CHEVRON STATION NO 207497

Facility address: 48320 SEMINOLE

CABAZON, CA 92230

EPA ID: CAR000118448 Mailing address: P O BOX 6004

SAN RAMON, CA 94583

Contact: KATHY NORRIS
Contact address: P O BOX 6004

SAN RAMON, CA 94583

Contact country: US

Contact telephone: (925) 842-5931 Contact email: Not reported

EPA Region: 09

Classification: Small Small Quantity Generator

Description: Handler: generates more than 100 and less than 1000 kg of hazardous

waste during any calendar month and accumulates less than 6000 kg of hazardous waste at any time; or generates 100 kg or less of hazardous waste during any calendar month, and accumulates more than 1000 kg of

hazardous waste at any time

Owner/Operator Summary:

Owner/operator name: CHEVRON PRODUCTS CO

Owner/operator address: P O BOX 6004

SAN RAMON, CA 94583

Owner/operator country: Not reported
Owner/operator telephone: (925) 842-5931

Legal status: Private
Owner/Operator Type: Owner
Owner/Op start date: Not reported
Owner/Op end date: Not reported

#### **CHEVRON STATION NO 207497 (Continued)**

1006804927

Handler Activities Summary:

U.S. importer of hazardous waste: No Mixed waste (haz. and radioactive): No Recycler of hazardous waste: No Transporter of hazardous waste: No Treater, storer or disposer of HW: Nο Underground injection activity: No On-site burner exemption: No Furnace exemption: No Used oil fuel burner: No Used oil processor: No User oil refiner: No Used oil fuel marketer to burner: No Used oil Specification marketer: No Used oil transfer facility: No Used oil transporter: No

Hazardous Waste Summary:

Waste code: D001

Waste name: IGNITABLE HAZARDOUS WASTES ARE THOSE WASTES WHICH HAVE A FLASHPOINT OF

LESS THAN 140 DEGREES FAHRENHEIT AS DETERMINED BY A PENSKY-MARTENS CLOSED CUP FLASH POINT TESTER. ANOTHER METHOD OF DETERMINING THE FLASH POINT OF A WASTE IS TO REVIEW THE MATERIAL SAFETY DATA SHEET, WHICH CAN BE OBTAINED FROM THE MANUFACTURER OR DISTRIBUTOR OF THE MATERIAL. LACQUER THINNER IS AN EXAMPLE OF A COMMONLY USED SOLVENT

WHICH WOULD BE CONSIDERED AS IGNITABLE HAZARDOUS WASTE.

Waste code: D018 BENZENE Waste name:

Violation Status: No violations found

FINDS:

Registry ID: 110013311451

Environmental Interest/Information System

California Hazardous Waste Tracking System - Datamart (HWTS-DATAMART) provides California with information on hazardous waste shipments for generators, transporters, and treatment, storage, and disposal

facilities.

RCRAInfo is a national information system that supports the Resource Conservation and Recovery Act (RCRA) program through the tracking of events and activities related to facilities that generate, transport, and treat, store, or dispose of hazardous waste. RCRAInfo allows RCRA program staff to track the notification, permit, compliance, and corrective action activities required under RCRA.

HAZNET:

2010 Year:

Gepaid: CAR000118448

Contact: KATHY NORRIS - RM L2173

Telephone: 9258425931 Mailing Name: Not reported

### **CHEVRON STATION NO 207497 (Continued)**

1006804927

Mailing Address: PO BOX 6004

Mailing City, St, Zip: SAN RAMON, CA 945830000

Gen County: Not reported
TSD EPA ID: CAD044429835
TSD County: Not reported

Waste Category: Unspecified organic liquid mixture

Disposal Method: STORAGE, BULKING, AND/OR TRANSFER OFF SITE--NO TREATMENT/REOVERY

(H010-H129) OR (H131-H135)

Tons: 0.102 Facility County: Riverside

Year: 2010

Gepaid: CAR000118448

Contact: KATHY NORRIS - RM L2173

Telephone: 9258425931 Mailing Name: Not reported Mailing Address: PO BOX 6004

Mailing City, St, Zip: SAN RAMON, CA 945830000

Gen County: Not reported
TSD EPA ID: CAD044429835
TSD County: Not reported

Waste Category: Unspecified oil-containing waste

Disposal Method: STORAGE, BULKING, AND/OR TRANSFER OFF SITE--NO TREATMENT/REOVERY

(H010-H129) OR (H131-H135)

Tons: 0.0075 Facility County: Riverside

Year: 2010

Gepaid: CAR000118448

Contact: KATHY NORRIS - RM L2173

Telephone: 9258425931 Mailing Name: Not reported Mailing Address: PO BOX 6004

Mailing City, St, Zip: SAN RAMON, CA 945830000

Gen County: Not reported
TSD EPA ID: CAD982444481
TSD County: Not reported
Waste Category: Other organic solids
Disposal Method: OTHER TREATMENT

Tons: 0.0075 Facility County: Riverside

Year: 2010

Gepaid: CAR000118448

Contact: KATHY NORRIS - RM L2173

Telephone: 9258425931
Mailing Name: Not reported
Mailing Address: PO BOX 6004

Mailing City, St, Zip: SAN RAMON, CA 945830000

Gen County: Not reported
TSD EPA ID: CAD044429835
TSD County: Not reported

Waste Category: Unspecified oil-containing waste

Disposal Method: STORAGE, BULKING, AND/OR TRANSFER OFF SITE--NO TREATMENT/REOVERY

(H010-H129) OR (H131-H135)

Tons: 0.0075 Facility County: Riverside

### CHEVRON STATION NO 207497 (Continued)

1006804927

Year: 2010

Gepaid: CAR000118448

Contact: KATHY NORRIS - RM L2173

Telephone: 9258425931 Mailing Name: Not reported Mailing Address: PO BOX 6004

Mailing City, St, Zip: SAN RAMON, CA 945830000

Gen County: Not reported
TSD EPA ID: CAD044429835
TSD County: Not reported

Waste Category: Unspecified organic liquid mixture

Disposal Method: STORAGE, BULKING, AND/OR TRANSFER OFF SITE--NO TREATMENT/REOVERY

(H010-H129) OR (H131-H135)

Tons: 0.085 Facility County: Riverside

Click this hyperlink while viewing on your computer to access 15 additional CA\_HAZNET: record(s) in the EDR Site Report.

### 72 CHEVRON STATIONS #1886/207497 48320 SEMINOLE DR

UST U003989481 N/A

CABAZON, CA 92230

UST:

Facility ID: 5374 Latitude: 33.93204 Longitude: -116.82278

RIVERSIDE CO. UST:

Region: RIVERSIDE

Total Tanks: 2

### 73 HILL'S CABINET MANUFACTURING 48510 SEMINOLE DR BANNING, CA 92220

SWEEPS UST S106927294 N/A

SWEEPS UST:

Status: A
Comp Number: 37093
Number: 2

 Board Of Equalization:
 44-018216

 Ref Date:
 11-03-92

 Act Date:
 11-03-92

 Created Date:
 02-29-88

 Tank Status:
 A

 Owner Tank Id:
 001373

Swrcb Tank Id: 33-000-037093-000001

 Actv Date:
 11-03-92

 Capacity:
 8000

 Tank Use:
 M.V. FUEL

 Stg:
 P

 Content:
 DIESEL

Status: A Comp Number: 37093

Number Of Tanks:

### HILL'S CABINET MANUFACTURING (Continued)

S106927294

Number: 2

 Board Of Equalization:
 44-018216

 Ref Date:
 11-03-92

 Act Date:
 11-03-92

 Created Date:
 02-29-88

 Tank Status:
 A

Owner Tank Id: 001373

Swrcb Tank Id: 33-000-037093-000002

 Actv Date:
 11-03-92

 Capacity:
 8000

 Tank Use:
 M.V. FUEL

Stg:

Content: REG UNLEADED Number Of Tanks: Not reported

73 HILL'S CABINET MANUFACTURING, 48-510 SEMINOLE DR. BANNING, CA 92220 HIST UST U001573539 EMI N/A

HIST UST:

Region: STATE Facility ID: 00000037093

Facility Type: Other

Other Type: CABINET MANUFACTURIN

Total Tanks: 0002 Contact Name: O.L. BURRAGE Telephone: 7148497814

Owner Name: HILL'S CABINET MANUFACTURING,

Owner Address: 48-510 SEMINOLE DR. Owner City, St, Zip: BANNING, CA 92220

Tank Num: 001
Container Num: 1
Year Installed: 1984
Tank Capacity: 00008000
Tank Used for: PRODUCT
Type of Fuel: DIESEL
Tank Construction: 5/16 inches

Leak Detection: Stock Inventor, None

Tank Num: 002
Container Num: 2
Year Installed: 1984
Tank Capacity: 00008000
Tank Used for: PRODUCT
Type of Fuel: UNLEADED
Tank Construction: 5/16 inches

Leak Detection: Stock Inventor, None

EMI:

 Year:
 1987

 County Code:
 33

 Air Basin:
 SC

 Facility ID:
 21885

 Air District Name:
 SC

 SIC Code:
 2511

Air District Name: SOUTH COAST AQMD

#### HILL'S CABINET MANUFACTURING, (Continued)

U001573539

Community Health Air Pollution Info System: Not reported Consolidated Emission Reporting Rule: Not reported

Total Organic Hydrocarbon Gases Tons/Yr: 8
Reactive Organic Gases Tons/Yr: 8
Carbon Monoxide Emissions Tons/Yr: 0
NOX - Oxides of Nitrogen Tons/Yr: 0
SOX - Oxides of Sulphur Tons/Yr: 0
Particulate Matter Tons/Yr: 1
Part. Matter 10 Micrometers & Smllr Tons/Yr: 0

 Year:
 1990

 County Code:
 33

 Air Basin:
 SC

 Facility ID:
 21885

 Air District Name:
 SC

 SIC Code:
 2434

Air District Name: SOUTH COAST AQMD

Community Health Air Pollution Info System: Not reported Consolidated Emission Reporting Rule: Not reported

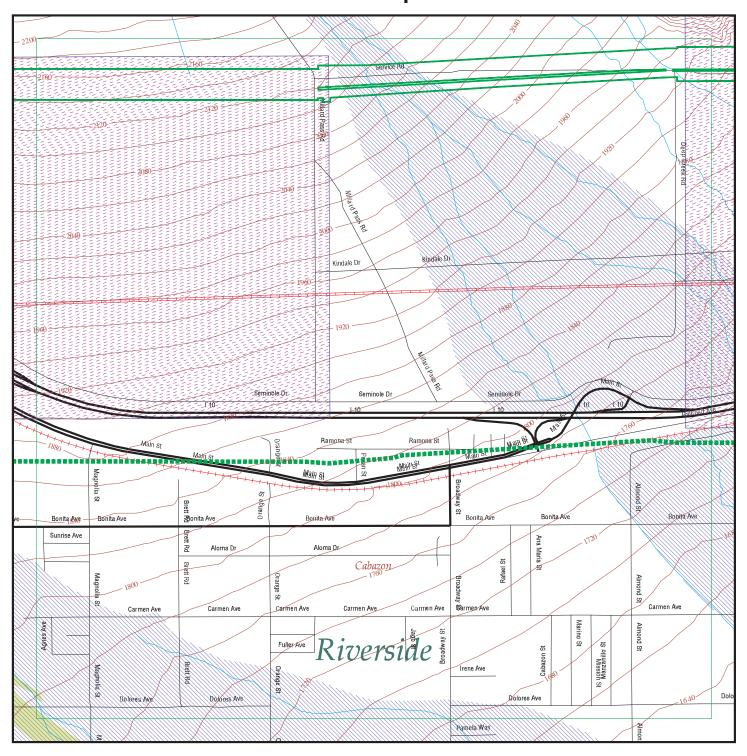
Total Organic Hydrocarbon Gases Tons/Yr: 11
Reactive Organic Gases Tons/Yr: 7
Carbon Monoxide Emissions Tons/Yr: 0
NOX - Oxides of Nitrogen Tons/Yr: 0
SOX - Oxides of Sulphur Tons/Yr: 0
Particulate Matter Tons/Yr: 0
Part. Matter 10 Micrometers & Smllr Tons/Yr: 0

#### Count: 10 records

#### FOCUS MAP 53 ORPHAN SUMMARY

City	EDR ID	Site Name	Site Address	Zip	Database(s)
BANNING	S106922936	AT&T RANGER MICROWAVE STATION	RT 1 N/W VGRS	92220	SWEEPS UST
BANNING	1000698165	USDA FS VISTA GRANDE	HWY 243 9 MILES S OF BANNING	92220	RCRA-SQG, FINDS
BANNING	94362063	EB I-10 WEST OF APACHE	EB I-10 WEST OF APACHE	92220	ERNS
BANNING	94393520	WB I-10 WEST OF SUNSET	WB I-10 WEST OF SUNSET	92220	ERNS
BANNING	1003879869	MORONGO LAB WASTE	1 MIL N. OF MORONGO RD ADJ GARCIA RD	92220	CERC-NFRAP
BANNING	91220238	WILSON, 1/2 MILE WEST OF SUNSET	WILSON, 1/2 MILE WEST OF SUNSET	92220	ERNS
CABAZON	91201876	E/B INT. 10 WEST OF MIAN ST.	E/B INT. 10 WEST OF MIAN ST.	92230	ERNS
CABAZON	U001573743	TEXACO	50876 SEMINOLE / I10	92230	HIST UST
RIVERSIDE COUNTY	M300003140	WEST COAST AGGREGATES, INC.	WEST COAST AGGREGATES INC		MINES
RIVERSIDE COUNTY	M300006400	HANSON AGGREGATES WEST, INC.	EAGLE VALLEY QUARRY		MINES

# Focus Map 54





# EDR DataMap® - Environmental Atlas

#### **SCE/West of Devers** Legend Roads Waterways Powerlines Water Listed Sites Major Roads XXX Railroads Pipelines Superfund Sites Sensitive Receptors 1/4 1/2 Contour Lines Study Boundary Fault Lines Federal DOD Sites Scale in Miles National Wetlands Inventory 100-Yr Flood Zones Indian Reservations BIA Copyright @ 2012 EDR, Inc. @ 2010 Tele Atlas Rel. 07/2009.

Page H-698 October 2013 Proponent's Environmental Assessment West of Devers Upgrade Project

### FOCUS MAP 54 SUMMARY

	<u>Database</u>	Total Plotted
FEDERAL RECORDS		
STATE AND LOCAL RECO	NPL Proposed NPL Delisted NPL NPL LIENS CERCLIS CERC-NFRAP LIENS 2 CORRACTS RCRA-TSDF RCRA-LQG RCRA-SQG RCRA-SQG RCRA-OESQG RCRA-NonGen US ENG CONTROLS US INST CONTROL ERNS HMIRS DOT OPS US CDL US BROWNFIELDS DOD FUDS LUCIS CONSENT ROD UMTRA DEBRIS REGION 9 ODI MINES TRIS TSCA FTTS HIST FTTS SSTS ICIS PADS MLTS RADINFO FINDS RAATS SCRD DRYCLEANERS US HIST CDL PCB TRANSFORMER FEDERAL FACILITY COAL ASH DOE FEMA UST COAL SCRD	
	HIST Cal-Sites	0
		•

### **FOCUS MAP 54 SUMMARY**

	Database	Total Plotted
	CA BOND EXP. PLAN SCH Toxic Pits SWF/LF WDS WMUDS/SWAT NPDES Cortese HIST CORTESE SWRCY LUST CA FID UST SLIC UST HIST UST LIENS SWEEPS UST CHMIRS LDS AST MCS Notify 65 DEED VCP DRYCLEANERS WIP CDL ENF RESPONSE HAZNET EMI ENVIROSTOR HAULERS HWP FINANCIAL ASSURANCE MWMP PROC HWT	
TRIBAL RECORDS	INDIAN RESERV INDIAN ODI INDIAN LUST INDIAN UST INDIAN VCP	2 0 0 0 0
EDR PROPRIETARY RE	CORDS	
	Manufactured Gas Plants	0

## NOTES:

Sites may be listed in more than one database

### MAP FINDINGS FOCUS MAP 54

Map ID Site Database(s) EPA ID Number

IND RES Region MORONGO INDIAN RESERVATION

INDIAN RESERV CIND100397

N/A

MORONGO INDIAN RESERVATIO (County), CA

INDIAN RESERV:

Feature: Indian Reservation

Name: Morongo Indian Reservation

Agency: BIA State: CA

IND RES Region MORONGO INDIAN RESERVATION

INDIAN RESERV CIND100400 N/A

MORONGO INDIAN RESERVATIO (County), CA

INDIAN RESERV:

Feature: Indian Reservation

Name: Morongo Indian Reservation

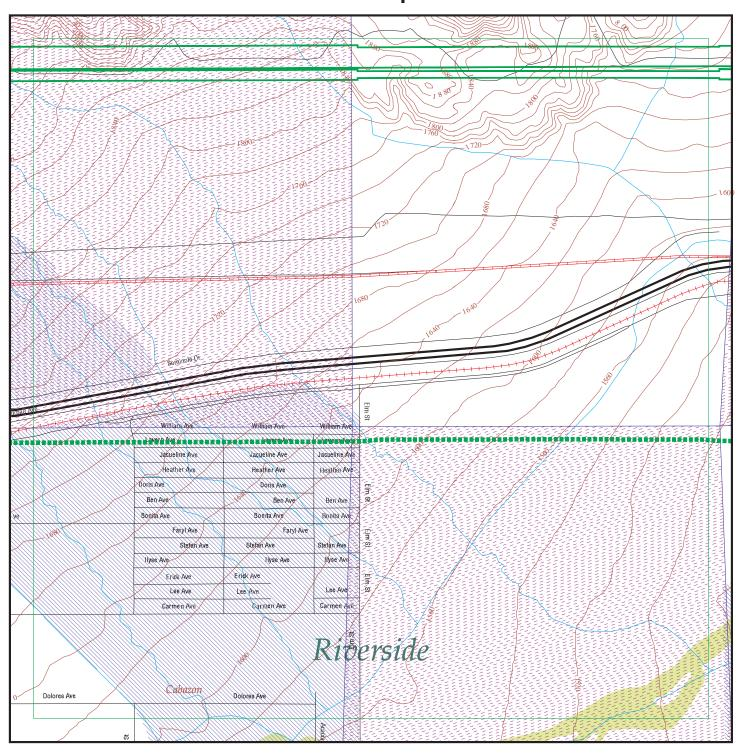
Agency: BIA State: CA

#### Count: 12 records

#### FOCUS MAP 54 ORPHAN SUMMARY

City	EDR ID	Site Name	Site Address	Zip	Database(s)
BANNING	S106922936	AT&T RANGER MICROWAVE STATION	RT 1 N/W VGRS	92220	SWEEPS UST
BANNING	1000698165	USDA FS VISTA GRANDE	HWY 243 9 MILES S OF BANNING	92220	RCRA-SQG, FINDS
BANNING	94362063	EB I-10 WEST OF APACHE	EB I-10 WEST OF APACHE	92220	ERNS
BANNING	94393520	WB I-10 WEST OF SUNSET	WB I-10 WEST OF SUNSET	92220	ERNS
BANNING	1003879869	MORONGO LAB WASTE	1 MIL N. OF MORONGO RD ADJ GARCIA RD	92220	CERC-NFRAP
BANNING	91220238	WILSON, 1/2 MILE WEST OF SUNSET	WILSON, 1/2 MILE WEST OF SUNSET	92220	ERNS
CABAZON	U003111608	FORMER GAS STATION	CITRUS	92230	UST
CABAZON	91201876	E/B INT. 10 WEST OF MIAN ST.	E/B INT. 10 WEST OF MIAN ST.	92230	ERNS
CABAZON	U001573743	TEXACO	50876 SEMINOLE / I10	92230	HIST UST
RIVERSIDE COUNTY	M300003133	ROBERTSONS READY MIX, INC.	CABAZON PIT		MINES
RIVERSIDE COUNTY	M300003140	WEST COAST AGGREGATES, INC.	WEST COAST AGGREGATES INC		MINES
RIVERSIDE COUNTY	M300006400	HANSON AGGREGATES WEST, INC.	EAGLE VALLEY QUARRY		MINES

# Focus Map 55





# EDR DataMap® - Environmental Atlas

#### **SCE/West of Devers** Legend Roads Waterways Powerlines Water Listed Sites Major Roads | Railroads Pipelines Superfund Sites Sensitive Receptors 1/4 1/2 Contour Lines Study Boundary Fault Lines Federal DOD Sites Scale in Miles National Wetlands Inventory 100-Yr Flood Zones Indian Reservations BIA Copyright © 2012 EDR, Inc. © 2010 Tele Atlas Rel. 07/2009. Page H-703

Proponent's Environmental Assessment West of Devers Upgrade Project

Page H-703 October 2013

# FOCUS MAP 55 SUMMARY

	Database	Total Plotted
FEDERAL RECORDS		
	NPL Proposed NPL Delisted NPL NPL LIENS CERCLIS CERC-NFRAP LIENS 2 CORRACTS RCRA-TSDF RCRA-LQG RCRA-SQG RCRA-SQG RCRA-NonGen US ENG CONTROLS US INST CONTROL ERNS HMIRS DOT OPS US CDL US BROWNFIELDS DOD FUDS LUCIS CONSENT ROD UMTRA DEBRIS REGION 9 ODI MINES TRIS TSCA FTTS HIST FTTS SSTS ICIS PADS MLTS RADINFO FINDS RAATS SCRD DRYCLEANERS US HIST CDL PCB TRANSFORMER FEDERAL FACILITY COAL ASH DOE FEMA UST COAL ASH EPA	
STATE AND LOCAL RECO	DRDS	

HIST Cal-Sites

0

### **FOCUS MAP 55 SUMMARY**

	Database	Total Plotted	
	CA BOND EXP. PLAN SCH	0	
	Toxic Pits	0	
	SWF/LF WDS	0 0	
	WMUDS/SWAT	0	
	NPDES	0	
	Cortese	0	
	HIST CORTESE	0	
	SWRCY	0	
	LUST	0	
	CA FID UST	0	
	SLIC	0	
	UST	0	
	HIST UST	0	
	LIENS	0	
	SWEEPS UST	0	
	CHMIRS LDS	0	
	AST	0	
	MCS	0	
	Notify 65	ŏ	
	DEED	Ö	
	VCP	0	
	DRYCLEANERS	0	
	WIP	0	
	CDL	0	
	ENF	0	
	RESPONSE	0	
	HAZNET	0	
	EMI	0	
	ENVIROSTOR	0	
	HAULERS	0	
	HWP	0	
	FINANCIAL ASSURANCE MWMP	0	
	PROC	0	
	HWT	0	
TRIBAL RECORDS			
	INDIAN RESERV	3	
	INDIAN ODI	0	
	INDIAN LUST	Ö	
	INDIAN UST	Ő	
	INDIAN VCP	0	
EDR PROPRIETARY RE	CORDS		
	Manufactured Gas Plants	0	
		-	

## NOTES:

Sites may be listed in more than one database

IND RES Region MORONGO INDIAN RESERVATION

INDIAN RESERV CIND100397

N/A

MORONGO INDIAN RESERVATIO (County), CA

INDIAN RESERV:

Feature: Indian Reservation

Name: Morongo Indian Reservation

Agency: BIA State: CA

IND RES Region MORONGO INDIAN RESERVATION

INDIAN RESERV CIN

CIND100399 N/A

MORONGO INDIAN RESERVATIO (County), CA

INDIAN RESERV:

Feature: Indian Reservation

Name: Morongo Indian Reservation

Agency: BIA State: CA

IND RES Region MORONGO INDIAN RESERVATION

INDIAN RESERV CIND100401

N/A

MORONGO INDIAN RESERVATIO (County), CA

INDIAN RESERV:

Feature: Indian Reservation

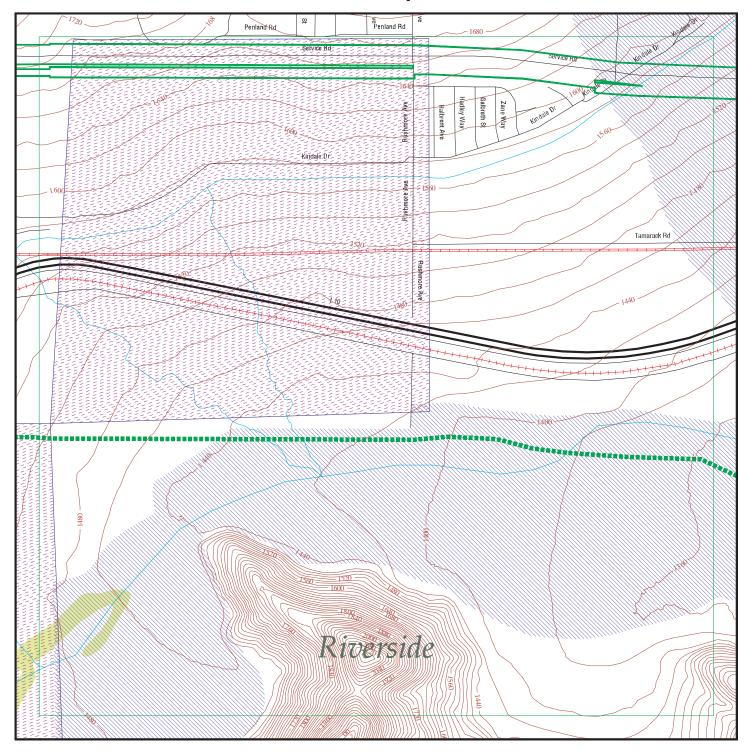
Name: Morongo Indian Reservation

Agency: BIA State: CA

#### FOCUS MAP 55 ORPHAN SUMMARY

City	EDR ID	Site Name	Site Address	Zip	Database(s)
BANNING	S106922936	AT&T RANGER MICROWAVE STATION	RT 1 N/W VGRS	92220	SWEEPS UST
BANNING	1000698165	USDA FS VISTA GRANDE	HWY 243 9 MILES S OF BANNING	92220	RCRA-SQG, FINDS
BANNING	94362063	EB I-10 WEST OF APACHE	EB I-10 WEST OF APACHE	92220	ERNS
BANNING	94393520	WB I-10 WEST OF SUNSET	WB I-10 WEST OF SUNSET	92220	ERNS
BANNING	1003879869	MORONGO LAB WASTE	1 MIL N. OF MORONGO RD ADJ GARCIA RD	92220	CERC-NFRAP
BANNING	91220238	WILSON, 1/2 MILE WEST OF SUNSET	WILSON, 1/2 MILE WEST OF SUNSET	92220	ERNS
CABAZON	91201876	E/B INT. 10 WEST OF MIAN ST.	E/B INT. 10 WEST OF MIAN ST.	92230	ERNS
CABAZON	U001573743	TEXACO	50876 SEMINOLE / I10	92230	HIST UST
RIVERSIDE COUNTY	M300003140	WEST COAST AGGREGATES, INC.	WEST COAST AGGREGATES INC		MINES
RIVERSIDE COUNTY	M300006400	HANSON AGGREGATES WEST, INC.	EAGLE VALLEY QUARRY		MINES
WHITE WATER	1000595813	WINTEC RIVERVIEW SITE	58625 I 10 SEC 14	92282	RCRA-SQG, FINDS, HAZNET
WHITEWATER	S101590080	WHITEWATER ROCK & SPLY CO	58645 OLD HIGHWAY 60	92282	CA FID UST, SWEEPS UST, HAZNET
WHITEWATER	S105027405	GTE - WHITEWATER	WHITEWATER AVE OFF HWY 10	92282	HIST CORTESE
WHITEWATER	S101590370	GTE WHITEWATER MICRO	WHITEWATER AV/HWY 10	92282	CA FID UST, SWEEPS UST

# Focus Map 56





# EDR DataMap® - Environmental Atlas

#### **SCE/West of Devers** Legend Roads Listed Sites Waterways Powerlines Water Major Roads Superfund Sites XXX Railroads Pipelines Sensitive Receptors 1/4 1/2 Contour Lines Study Boundary Fault Lines Federal DOD Sites Scale in Miles National Wetlands Inventory 100-Yr Flood Zones Indian Reservations BIA Copyright © 2012 EDR, Inc. © 2010 Tele Atlas Rel. 07/2009.

Page H-708 October 2013 Proponent's Environmental Assessment West of Devers Upgrade Project

# FOCUS MAP 56 SUMMARY

	<u>Database</u>	Total Plotted
FEDERAL RECORDS		
STATE AND LOCAL RECO	NPL Proposed NPL Delisted NPL NPL LIENS CERCLIS CERC-NFRAP LIENS 2 CORRACTS RCRA-TSDF RCRA-LQG RCRA-SQG RCRA-SQG RCRA-OESQG RCRA-NonGen US ENG CONTROLS US INST CONTROL ERNS HMIRS DOT OPS US CDL US BROWNFIELDS DOD FUDS LUCIS CONSENT ROD UMTRA DEBRIS REGION 9 ODI MINES TRIS TSCA FTTS HIST FTTS SSTS ICIS PADS MLTS RADINFO FINDS RAATS SCRD DRYCLEANERS US HIST CDL PCB TRANSFORMER FEDERAL FACILITY COAL ASH DOE FEMA UST COAL SCRD	
	HIST Cal-Sites	0
		•

# **FOCUS MAP 56 SUMMARY**

	Database	Total Plotted
	CA BOND EXP. PLAN SCH Toxic Pits SWF/LF WDS WMUDS/SWAT NPDES Cortese HIST CORTESE SWRCY LUST CA FID UST SLIC UST HIST UST LIENS SWEEPS UST CHMIRS LDS AST MCS Notify 65 DEED VCP DRYCLEANERS WIP CDL ENF RESPONSE HAZNET EMI ENVIROSTOR HAULERS HWP FINANCIAL ASSURANCE MWMP PROC HWT	
TRIBAL RECORDS		·
	INDIAN RESERV INDIAN ODI INDIAN LUST INDIAN UST INDIAN VCP	2 0 0 0 0
EDR PROPRIETARY REC	<del></del>	_
	Manufactured Gas Plants	0

# NOTES:

Sites may be listed in more than one database

## MAP FINDINGS FOCUS MAP 56

Map ID Site Database(s) EPA ID Number

IND RES Region MORONGO INDIAN RESERVATION

INDIAN RESERV CIND100399

N/A

MORONGO INDIAN RESERVATIO (County), CA

INDIAN RESERV:

Feature: Indian Reservation

Name: Morongo Indian Reservation

Agency: BIA State: CA

IND RES Region MORONGO INDIAN RESERVATION

INDIAN RESERV CIND100401 N/A

MORONGO INDIAN RESERVATIO (County), CA

INDIAN RESERV:

Feature: Indian Reservation

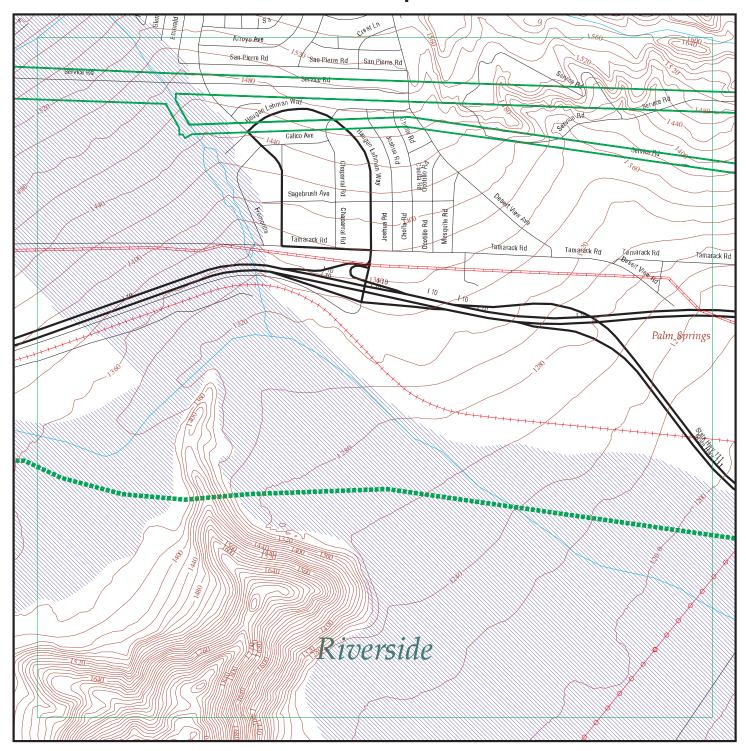
Name: Morongo Indian Reservation

Agency: BIA State: CA

## FOCUS MAP 56 ORPHAN SUMMARY

City	EDR ID	Site Name	Site Address	Zip	Database(s)
BANNING	S106922936	AT&T RANGER MICROWAVE STATION	RT 1 N/W VGRS	92220	SWEEPS UST
BANNING	1000698165	USDA FS VISTA GRANDE	HWY 243 9 MILES S OF BANNING	92220	RCRA-SQG, FINDS
BANNING	94362063	EB I-10 WEST OF APACHE	EB I-10 WEST OF APACHE	92220	ERNS
BANNING	94393520	WB I-10 WEST OF SUNSET	WB I-10 WEST OF SUNSET	92220	ERNS
BANNING	1003879869	MORONGO LAB WASTE	1 MIL N. OF MORONGO RD ADJ GARCIA RD	92220	CERC-NFRAP
BANNING	91220238	WILSON, 1/2 MILE WEST OF SUNSET	WILSON, 1/2 MILE WEST OF SUNSET	92220	ERNS
CABAZON	91201876	E/B INT. 10 WEST OF MIAN ST.	E/B INT. 10 WEST OF MIAN ST.	92230	ERNS
CABAZON	U001573743	TEXACO	50876 SEMINOLE / I10	92230	HIST UST
RIVERSIDE COUNTY	M300003140	WEST COAST AGGREGATES, INC.	WEST COAST AGGREGATES INC		MINES
RIVERSIDE COUNTY	M300006400	HANSON AGGREGATES WEST, INC.	EAGLE VALLEY QUARRY		MINES
WHITE WATER	1000595813	WINTEC RIVERVIEW SITE	58625 I 10 SEC 14	92282	RCRA-SQG, FINDS, HAZNET
WHITEWATER	S101590080	WHITEWATER ROCK & SPLY CO	58645 OLD HIGHWAY 60	92282	CA FID UST, SWEEPS UST, HAZNET
WHITEWATER	S105027405	GTE - WHITEWATER	WHITEWATER AVE OFF HWY 10	92282	HIST CORTESE
WHITEWATER	S101590370	GTE WHITEWATER MICRO	WHITEWATER AV/HWY 10	92282	CA FID UST, SWEEPS UST

# Focus Map 57





# EDR DataMap® - Environmental Atlas



Proponent's Environmental Assessment West of Devers Upgrade Project

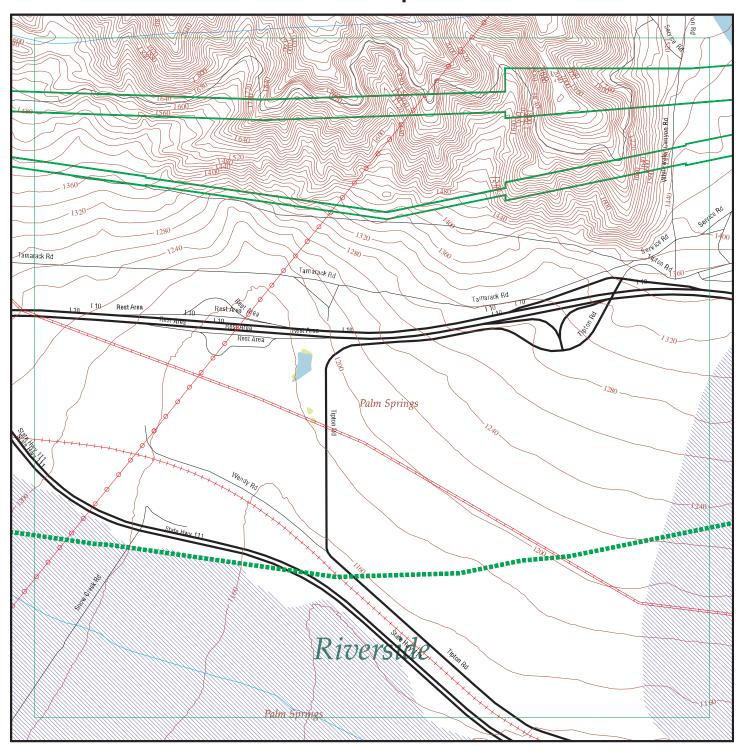
Page H-/13 October 2013

#### Count: 8 records


## FOCUS MAP 57 ORPHAN SUMMARY

City	EDR ID	Site Name	Site Address	Zip	Database(s)
DESERT HOT SPRINGS RIVERSIDE		DPV2 DEVERS YARD DEVERS MIRAGE 115 KV SUBTRANSMISSION	POWER LINE ROAD OF DIABLO RD E CHINO ST	92262	NPDES NPDES
RIVERSIDE COUNTY RIVERSIDE COUNTY		SYSTEM SPLIT WEST COAST AGGREGATES, INC. HANSON AGGREGATES WEST, INC.	WEST COAST AGGREGATES INC EAGLE VALLEY QUARRY		MINES MINES
WHITE WATER	1000595813	WINTEC RIVERVIEW SITE	58625 I 10 SEC 14	92282	RCRA-SQG, FINDS, HAZNET
WHITEWATER		WHITEWATER ROCK & SPLY CO	58645 OLD HIGHWAY 60		CA FID UST, SWEEPS UST, HAZNET
WHITEWATER WHITEWATER		GTE - WHITEWATER GTE WHITEWATER MICRO	WHITEWATER AVE OFF HWY 10 WHITEWATER AV/HWY 10		HIST CORTESE CA FID UST, SWEEPS UST
					,

# Focus Map 58







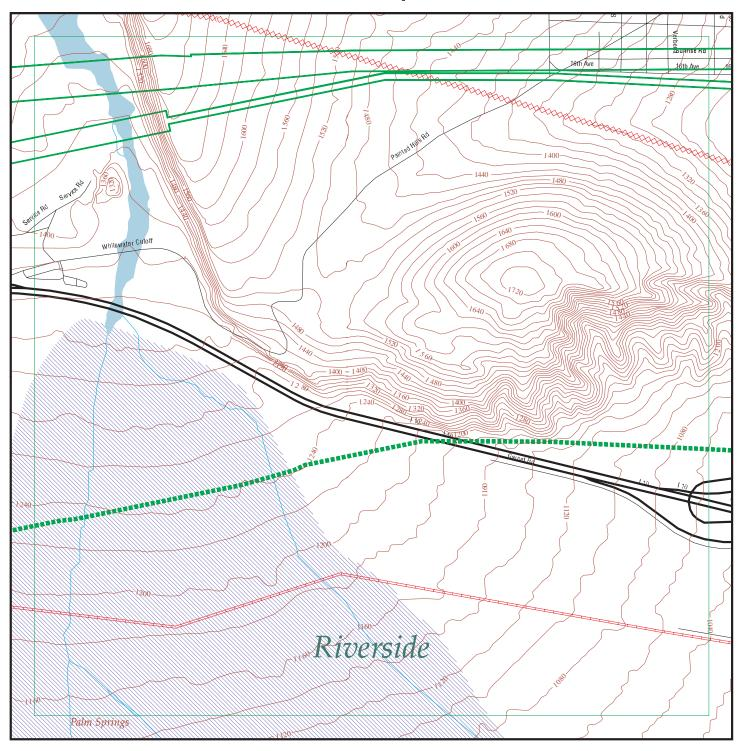
Proponent's Environmental Assessment West of Devers Upgrade Project Page H-715 October 2013

#### Count: 9 records

## FOCUS MAP 58 ORPHAN SUMMARY

City	EDR ID	Site Name	Site Address	Zip	Database(s)
DESERT HOT SPRINGS	S111214769	DPV2 DEVERS YARD	POWER LINE ROAD OF DIABLO RD E		NPDES
RIVERSIDE	S110732950	DEVERS MIRAGE 115 KV SUBTRANSMISSION	CHINO ST	92262	NPDES
		SYSTEM SPLIT			
RIVERSIDE COUNTY	M300003140	WEST COAST AGGREGATES, INC.	WEST COAST AGGREGATES INC		MINES
RIVERSIDE COUNTY	M300006400	HANSON AGGREGATES WEST, INC.	EAGLE VALLEY QUARRY		MINES
WHITE WATER	1000595813	WINTEC RIVERVIEW SITE	58625 I 10 SEC 14	92282	RCRA-SQG, FINDS, HAZNET
WHITEWATER	S101590080	WHITEWATER ROCK & SPLY CO	58645 OLD HIGHWAY 60	92282	CA FID UST, SWEEPS UST, HAZNET
WHITEWATER	S101590210	COMMUNICATIONS - WHITEWATER	79 WHITEWATER HILL	92282	CA FID UST, SWEEPS UST
WHITEWATER	S105027405	GTE - WHITEWATER	WHITEWATER AVE OFF HWY 10	92282	HIST CORTESE
WHITEWATER	S101590370	GTE WHITEWATER MICRO	WHITEWATER AV/HWY 10	92282	CA FID UST, SWEEPS UST

# Focus Map 59





# EDR DataMap® - Environmental Atlas

#### **SCE/West of Devers** Legend Roads Waterways Powerlines Water Listed Sites Major Roads | Railroads Superfund Sites Pipelines Sensitive Receptors 1/4 1/2 Contour Lines Study Boundary Fault Lines Federal DOD Sites Scale in Miles 100-Yr Flood Zones Indian Reservations BIA Copyright © 2012 EDR, Inc. © 2010 Tele Atlas Rel. 07/2009. Proponent's Environmental Assessment

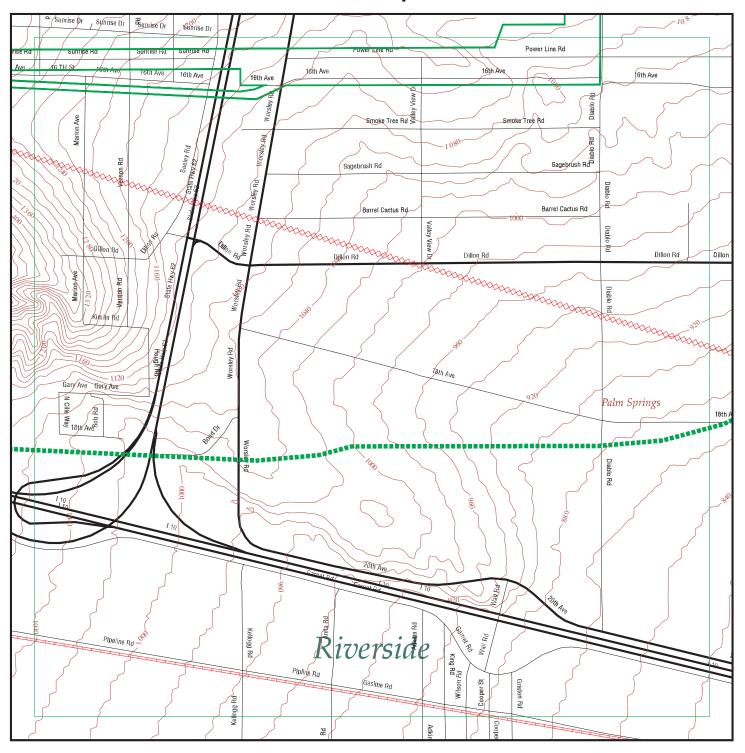
West of Devers Upgrade Project

Page H-717 October 2013

## FOCUS MAP 59 ORPHAN SUMMARY

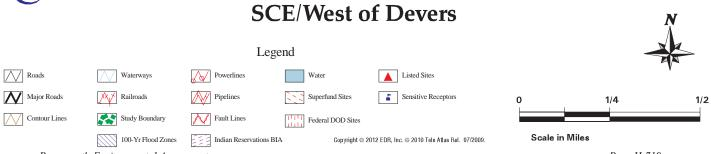
City	EDR ID	Site Name	Site Address	Zip	Database(s)
DESERT HOT SPRINGS	S111214769	DPV2 DEVERS YARD	POWER LINE ROAD OF DIABLO RD E		NPDES
DESERT HOT SPRINGS	1014674073	DEVERS SUBSTATION	UNKNOWN	92240	FINDS
DESERT HOT SPRINGS (	S103442576	DESERT HOT SPRINGS DISP SITE	N. OF I-10	92240	WMUDS/SWAT
RIVERSIDE	S110732949	DEVERS 1 CONSTRUCTION STORAGE YARD	POWERLINE ROAD OF DIABLO RD E	92240	NPDES
RIVERSIDE COUNTY	M300003140	WEST COAST AGGREGATES, INC.	WEST COAST AGGREGATES INC		MINES
RIVERSIDE COUNTY	M300006400	HANSON AGGREGATES WEST, INC.	EAGLE VALLEY QUARRY		MINES
RIVERSIDE COUNTY	M300001891	WHITEWATER ROCK & SUPPLY CO	PAINTED HILLS OPERATION		MINES
WHITE WATER	1000595813	WINTEC RIVERVIEW SITE	58625 I 10 SEC 14	92282	RCRA-SQG, FINDS, HAZNET
WHITEWATER	S101590080	WHITEWATER ROCK & SPLY CO	58645 OLD HIGHWAY 60	92282	CA FID UST, SWEEPS UST, HAZNET
WHITEWATER	1012176345	SOUTHERN CALIFORNIA GAS COMPANY	0.3 MI S OF GARNET AVE AND	92282	RCRA-SQG
WHITEWATER	S101590210	COMMUNICATIONS - WHITEWATER	79 WHITEWATER HILL	92282	CA FID UST, SWEEPS UST
WHITEWATER	S105027405	GTE - WHITEWATER	WHITEWATER AVE OFF HWY 10	92282	HIST CORTESE
WHITEWATER	S101590370	GTE WHITEWATER MICRO	WHITEWATER AV/HWY 10	92282	CA FID UST. SWEEPS UST

# Focus Map 60





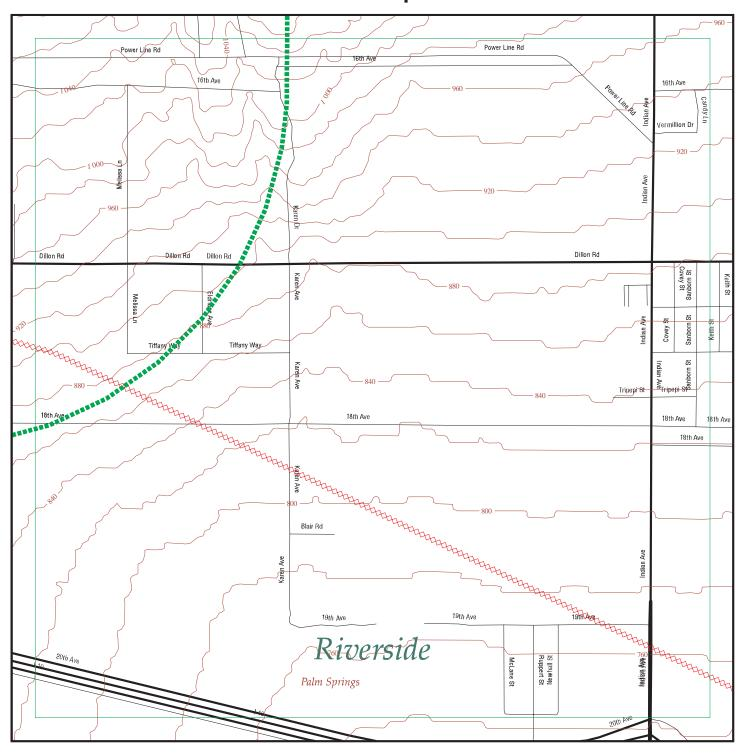
# EDR DataMap® - Environmental Atlas



## FOCUS MAP 60 ORPHAN SUMMARY

City EDR ID Site Name Site Address Zip	Database(s)
DESERT HOT SPRINGS U001573860 DESERT HOT SPRINGS CORPORATION DESERT HOT SPRINGS 922	40 HIST UST
DESERT HOT SPRINGS S111214769 DPV2 DEVERS YARD POWER LINE ROAD OF DIABLO RD E	NPDES
DESERT HOT SPRINGS 1014465351 CPV SENTINEL ENERGY PROJECT 62575 POWER LINE RD 922-	10 RCRA-LQG
DESERT HOT SPRINGS S106388941 THRIFTY BEST SEVICES 65350 SAN JACINTO 922	40 SLIC
DESERT HOT SPRINGS 1014674073 DEVERS SUBSTATION UNKNOWN 922:	10 FINDS
DESERT HOT SPRINGS ( S103442576 DESERT HOT SPRINGS DISP SITE N. OF I-10 922-	40 WMUDS/SWAT
RIVERSIDE S110732949 DEVERS 1 CONSTRUCTION STORAGE YARD POWERLINE ROAD OF DIABLO RD E 922	10 NPDES
RIVERSIDE COUNTY M300003147 COACHELLA VALLEY AGGREGATE COACHELLA VALLEY AGGREGATE	MINES
RIVERSIDE COUNTY M300003140 WEST COAST AGGREGATES, INC. WEST COAST AGGREGATES INC	MINES
RIVERSIDE COUNTY M300006400 HANSON AGGREGATES WEST, INC. EAGLE VALLEY QUARRY	MINES
WHITE WATER         1000595813         WINTEC RIVERVIEW SITE         58625 I 10 SEC 14         922	32 RCRA-SQG, FINDS, HAZNET
WHITEWATER S101590080 WHITEWATER ROCK & SPLY CO 58645 OLD HIGHWAY 60 922	32 CA FID UST, SWEEPS UST, HAZNET
WHITEWATER 1012176345 SOUTHERN CALIFORNIA GAS COMPANY 0.3 MI S OF GARNET AVE AND 922	32 RCRA-SQG
WHITEWATER S105027405 GTE - WHITEWATER WHITEWATER AVE OFF HWY 10 922	32 HIST CORTESE
WHITEWATER S101590370 GTE WHITEWATER MICRO WHITEWATER AV/HWY 10 922	32 CA FID UST, SWEEPS UST

# Focus Map 61





# EDR DataMap® - Environmental Atlas

#### **SCE/West of Devers** Legend Roads Waterways Powerlines Water Listed Sites Major Roads | Railroads Sensitive Receptors Pipelines Superfund Sites 1/4 1/2 Contour Lines Study Boundary Fault Lines Federal DOD Sites Scale in Miles 100-Yr Flood Zones Indian Reservations BIA Copyright © 2012 EDR, Inc. © 2010 Tele Atlas Rel. 07/2009.

Proponent's Environmental Assessment West of Devers Upgrade Project Page H-721 October 2013

#### Count: 8 records

## FOCUS MAP 61 ORPHAN SUMMARY

City	EDR ID	Site Name	Site Address	Zip	Database(s)	
DESERT HOT SPRINGS	U004183235	ARCO AM/PM #82686	20000 INDIAN CANYON AVE	92240	UST	
DESERT HOT SPRINGS	S111214769	DPV2 DEVERS YARD	POWER LINE ROAD OF DIABLO RD E		NPDES	
DESERT HOT SPRINGS	1014465351	CPV SENTINEL ENERGY PROJECT	62575 POWER LINE RD	92240	RCRA-LQG	
DESERT HOT SPRINGS	1014674073	DEVERS SUBSTATION	UNKNOWN	92240	FINDS	
DESERT HOT SPRINGS (	S103442576	DESERT HOT SPRINGS DISP SITE	N. OF I-10	92240	WMUDS/SWAT	
RIVERSIDE	S110732949	DEVERS 1 CONSTRUCTION STORAGE YARD	POWERLINE ROAD OF DIABLO RD E	92240	NPDES	
RIVERSIDE COUNTY	M300003140	WEST COAST AGGREGATES, INC.	WEST COAST AGGREGATES INC		MINES	
RIVERSIDE COUNTY	M300006400	HANSON AGGREGATES WEST, INC.	FAGLE VALLEY QUARRY		MINES	

# **Section 3 County Level Orphan Sites**

City	EDR ID	Site Name	Site Address	Zip	Database(s)
DESERT HOT SPRINGS	94100285		HWY 62		HMIRS
DESERT HOT SPRINGS	S106389797		E A COUPLE MILES FROM E		CHMIRS
DESERT HOT SPRINGS	S110420669		71175 AURORA AVE		CHMIRS
DESERT HOT SPRINGS	8850384	EAST B SECTION CANYON	EAST B SECTION CANYON		ERNS
DESERT HOT SPRINGS	S110979135		13369 BEL RAY ST		CHMIRS
DESERT HOT SPRINGS		17480 BENMAR DR	17480 BENMAR DR		ERNS
DESERT HOT SPRINGS	S109036658		17000 BLOCK PALM DR		CHMIRS
DESERT HOT SPRINGS	S108402012		CLL BLANCO		CHMIRS
DESERT HOT SPRINGS		SKYBORNE TTM 32030	NW COR PIERSON		NPDES
DESERT HOT SPRINGS	S105675165		17300 CORN HILL RD		CHMIRS
DESERT HOT SPRINGS		VISTA HACIENDA	SW CORNER OF HACIENDA & MCCARGER		NPDES
DESERT HOT SPRINGS		NORTH PALM SPRINGS 1	SE CORNER OF WORSLEY AND DILLON RD		NPDES
DESERT HOT SPRINGS	S105654068		66568 ESTRELA		CHMIRS
DESERT HOT SPRINGS	S105654035		46220 ESTRELLA AVE		CHMIRS
DESERT HOT SPRINGS	S110418362		16675 FLORENCE ST		CHMIRS
DESERT HOT SPRINGS	S105660865		HACIENDA ST AND LONG CANYON RD		CHMIRS
DESERT HOT SPRINGS	S110418375		16819 LITTLE MORONGO		CHMIRS
DESERT HOT SPRINGS	S110979523		16819 LITTLE MORANGO RD		CHMIRS
DESERT HOT SPRINGS	S105649727		N LONG CANYON RD		CHMIRS
DESERT HOT SPRINGS	S105677513		MISSION CREEK TRL		CHMIRS
DESERT HOT SPRINGS	S105666287		588 N NEARINDIA RD		CHMIRS
DESERT HOT SPRINGS	S109443942	FOXDALE	NWC PIERSON BLVD & FOXDALE DR		NPDES
DESERT HOT SPRINGS	S105657854		W OF AVENUE 15 AND INDIAN AVE		CHMIRS
DESERT HOT SPRINGS	S107450617		69278 PARK SIDE		CHMIRS
DESERT HOT SPRINGS	S105671221		PIERSEN		CHMIRS
DESERT HOT SPRINGS	S105671270		PIERSON CROSS OF W		CHMIRS
DESERT HOT SPRINGS	S111214769	DPV2 DEVERS YARD	POWER LINE ROAD OF DIABLO RD E		NPDES
DESERT HOT SPRINGS	S111214623	CPV SENTINAL ENERGY PROJECT	62575 POWERLINE RD		NPDES
DESERT HOT SPRINGS	S109043777		SAFEWAY & 14030 PALM DR		CHMIRS
DESERT HOT SPRINGS	S107453431		SAFEWAY STORE		CHMIRS
DESERT HOT SPRINGS	S109464544	VISTA SANTA FE	SONORA DR		NPDES
DESERT HOT SPRINGS	S105666477		W ST AT MISSION LAKE ST		CHMIRS
DESERT HOT SPRINGS	S110979522		68855 UPPERMAN DR		CHMIRS
DESERT HOT SPRINGS	S105883517		VARNER RD AT PALM DR		CHMIRS
DESERT HOT SPRINGS	S110979075		16360 VIA CORTO E		CHMIRS
MORENO VALLEY	U003989477	RIVERSIDE COUNTY REGIONAL MEDICAL CENTER	26520 CACTUS AVE	92555	HAZNET, EMI
MORENO VALLEY	1008152311	SDG&E (C/O SEMPRA ENERGY) ENVTL HQ05D	14601 VIRGINIA ST BOX 114	92555	HAZNET
REDLAND	S107138972	1X REDLANDS UNIFIED SCHOOL DISTRICT	850 EAST COLTON AVENEU	92374	HAZNET
SAN BERNARDINO COUN	S105641883		"BOWL" AREA WEST COLTON YARD		CHMIRS
SAN BERNARDINO COUN	S105634532		SR 138 AT I 15		CHMIRS
SAN BERNARDINO COUN	S107538721		HIGHWAY 138 E OF HIGHWAY 2	0	CDL
SAN BERNARDINO COUN	S105629840		I 15 AT BAILEY ROAD NEAR "MOUNTAIN PASS"		CHMIRS
SAN BERNARDINO COUN	S105633317		N/B 15, JUST SOUTH OF BEAR VALLEY TURNOFF		CHMIRS

City	EDR ID	Site Name	Site Address	Zip	Database(s)
SAN BERNARDINO COUN	S105642335		SR 18 , COMMUNITY OF ARROW/BEAR LAKE		CHMIRS
SAN BERNARDINO COUN	S107538848		HWY 18, 3 MILES NO OF WATERMAN CANYON	0	CDL
SAN BERNARDINO COUN	S105631350		S/B 2-15 E/B SR - 30		CHMIRS
SAN BERNARDINO COUNT	2011981220	MP 38.8	MP 38.8		ERNS
SAN BERNARDINO COUN	S106389107		N.B 395 3 MILE N. OF I-15 SOUTH OF MAIN STREET HES		CHMIRS
SAN BERNARDINO COUN	S106389015		S/R 395 1/2 MILE WEST OF I-15 WITHIN CITY LIMITS		CHMIRS
SAN BERNARDINO COUN	S105637380		US 395 7 MI NORTH OF SHADOW MTN		CHMIRS
SAN BERNARDINO COUN	2011973161	1535 WEST 4TH ST	1535 WEST 4TH ST		ERNS
SAN BERNARDINO COUN	S105631217		HWY 58 2 MI WEST OF HWY 359		CHMIRS
SAN BERNARDINO COUN	S107538905		IN 9100 BLOCK OF DESOTO, APPROXIMATELY 7-8 MILES N	0	CDL
SAN BERNARDINO COUN	S102005523	CALTRANS DISTRICT 8 99-06DWQ	ALL CALTRANS HWYS IN REGION 7	0	WDS
SAN BERNARDINO COUN	S107537516		ALONG SIDE GRAY ST NEAR 3RD ST BEND	0	CDL
SAN BERNARDINO COUN	M300002823	CV ORGANIC FERTILIZERS CO	AMBOY MINE		MINES
SAN BERNARDINO COUN	M300002763	TETRA TECHNOLOGIES INC	AMBOY PLANT		MINES
SAN BERNARDINO COUN	2011980045	ON AN EMPTY LOT NUMBER EITHER 1127 OR 1129. NONE	ON AN EMPTY LOT NUMBER EITHER 1127 OR 1129. NONE		ERNS
SAN BERNARDINO COUN	M300002118	APACHE CANYON MINING CO	APACHE CANYON AND NEW HIMALAYA MINES		MINES
SAN BERNARDINO COUN	M300006051	IMC CHEMICALS INC	ARGUS PLANT		MINES
SAN BERNARDINO COUN	M300006410	VICTORVILLE INDUSTRIAL MINERALS	ATLAS MINE		MINES
SAN BERNARDINO COUN	S105631703		AUTO HOBBY SHOP BLDG 1083 29 PALMS MARINE BASE		CHMIRS
SAN BERNARDINO COUN	S105630983		BARSTON YARD		CHMIRS
SAN BERNARDINO COUN	M300003167	SERVICE ROCK PRODUCTS CORP.	BARSTOW PLANT		MINES
SAN BERNARDINO COUN	2011976856	15320 BEAR VALLEY RD	15320 BEAR VALLEY RD		ERNS
SAN BERNARDINO COUN	S107537822		BELL ROAD, I-15	0	CDL
SAN BERNARDINO COUN	S106390457		BETWEEN NEWBERRY AND BARSTOW NORTH MAIN TRACK, MIL		CHMIRS
SAN BERNARDINO COUN	S105637422		S. BOUND I-15 AT ARGICULTURE STATION		CHMIRS
SAN BERNARDINO COUN	S105631537		NORTH BOUND I - 15 1 MI. S. OF PALM DAB.		CHMIRS
SAN BERNARDINO COUN	M300006403	BRUBAKER-MANN, INC.	BRUBAKER-MANN QUARRY		MINES
SAN BERNARDINO COUN	S107539748		ON BUCKWHEAT ROAD, NORTH OF JUNIPER, NEAR PHELAN C	0	CDL
SAN BERNARDINO COUN	1012121453	BASELINE GARDENS MWC	CA		ICIS
SAN BERNARDINO COUN	S106389526		CALABASH AVE, NORTH OF JURUPA AVE CLOSEST TOWN IS		CHMIRS
SAN BERNARDINO COUN	S105630684		CAMP WILSON ON 29 PALMS		CHMIRS
SAN BERNARDINO COUN	M300003169	HOLLIDAY ROCK CO., INC.	CAMPUS PLANT		MINES
SAN BERNARDINO COUN	S105634394		CANYON, CALIF - BETWEEN WEST COLTON AND PALMDALE		CHMIRS
SAN BERNARDINO COUN	S105630992		CAPIZ RAWEH OUTSIDE AMBOY		CHMIRS
SAN BERNARDINO COUN	M300002206	VICEROY RESOURCES CORP	CASTLE MOUNTAIN MINE		MINES
SAN BERNARDINO COUN	M300006013	VICEROY RESOURCES CORP	CASTLE MOUNTAIN MINE		MINES
SAN BERNARDINO COUN	M200000117	VICEROY RESOURCES CORP	CASTLE MOUNTAIN MINE		MINES
SAN BERNARDINO COUN	M200000047	VICEROY RESOURCES CORP	CASTLE MOUNTAIN MINE		MINES
SAN BERNARDINO COUN	2011976823	CHEVRON GAS STATION 14797 LAPAZ DR.	CHEVRON GAS STATION 14797 LAPAZ DR.		ERNS
SAN BERNARDINO COUN	S105629480		WEST COLTON YARDS TRACK 905		CHMIRS
SAN BERNARDINO COUN	S105630382		WEST COLTON YARD 19100 SLOVER AVE. COLTON		CHMIRS
SAN BERNARDINO COUN			WEST COLTON YARD TRACK 905. BLUMINGTON CA		CHMIRS
		CALIFORNIA PORTLAND CEMENT CO.	COLTON QUARRY		MINES
SAN BERNARDINO COUN	M300000953	CALIFORNIA PORTLAND CEMENT CO	COLTON PLANT		MINES
SAN BERNARDINO COUN	M300003173	HOLLIDAY TRUCKING, INC.	COLTON PLANT		MINES
SAN BERNARDINO COUN	S106389145		COOL WATER GENERATING STATION EAST SANTA FE ST PA		CHMIRS

City	EDR ID	Site Name	Site Address	Zip	Database(s)
SAN BERNARDINO COUN	S107538165		CORNER OF HWY 247 / 18 AND 76 STATION	0	CDL
		CROSS STREETS: KELBAKER AND KELSO CIMA	CROSS STREETS: KELBAKER AND KELSO CIMA MAIN LINE		ERNS
		MAIN LINE			
SAN BERNARDINO COUN	M300006405	MITSUBISHI CEMENT CORP.	CUSHENBURY PLANT		MINES
SAN BERNARDINO COUN	M300002762	SUPERIOR SALT INC	DALE LAKE		MINES
SAN BERNARDINO COUN	S107538260		DALE EVANS RD, W OF CORWIN RD	0	CDL
SAN BERNARDINO COUN	M300003180	DAYTON TRUCKING CO.	DAYTON TRUCKING		MINES
SAN BERNARDINO COUN	S107538298		DIRT ROAD @ END OF GRANDVIEW OFF FREM	0	CDL
SAN BERNARDINO COUN	2011978104	ON DOCK IN TERMINAL 9880 BANANA AVE	ON DOCK IN TERMINAL 9880 BANANA AVE		ERNS
SAN BERNARDINO COUN	S105630895		I-40 EASTBOUND OF FT CADY APPROX . M.P 22		CHMIRS
SAN BERNARDINO COUN	S105630866		EAST END OF TRACK #202 WEST COLTON YARDS		CHMIRS
SAN BERNARDINO COUN	2009923127	END OF ALAMO RD	END OF ALAMO RD		ERNS
SAN BERNARDINO COUN	S105631983		2246 SOUTH EUCLID AVE ONTARIO		CHMIRS
SAN BERNARDINO COUN	S105639639		EXIT 15 TO BAILEY ROAD 5 MILES TO WINDMILL PASS		CHMIRS
SAN BERNARDINO COUN	S105631990		FLIGHT LINE PARKING AREA D-1 NORTON AFB		CHMIRS
SAN BERNARDINO COUN	M300003166	HOLLIDAY ROCK CO., INC.	FOOTHILL PIT		MINES
SAN BERNARDINO COUN	S103442535	FORT IRWIN LUCKY FUSE DISPOSAL	FORT IRWIN		WMUDS/SWAT, HIST CORTESE, CHI
SAN BERNARDINO COUN	M300003164	FOURTH STREET ROCK CRUSHER, INC.	FOURTH ST. ROCK		MINES
SAN BERNARDINO COUN	2011975968	9426 FRIANT STREET	9426 FRIANT STREET		ERNS
SAN BERNARDINO COUNT	S107538579		GLEN HELEN PARKWAY, 1 MI E OF I-15	0	CDL
SAN BERNARDINO COUNT	2011979386	GOLD DUST WAY 13437 GOLD DUST WAY	GOLD DUST WAY 13437 GOLD DUST WAY		ERNS
SAN BERNARDINO COUNT	2007326103	GRADE CROSSING	GRADE CROSSING		ERNS
SAN BERNARDINO COUNT	S106389051		GREEN VALLEY RD NEAR FIRE HOUSE AT GREEN VALLEY LA		CHMIRS
SAN BERNARDINO COUN	M300003176	A-1 GRIT CO.	A-1 GRIT		MINES
SAN BERNARDINO COUN	2011972762	4265 E. GUASTI ROAD	4265 E. GUASTI ROAD		ERNS
SAN BERNARDINO COUNT	2011981420	43880 HARPER LAKE RD	43880 HARPER LAKE RD		ERNS
SAN BERNARDINO COUNT	M300000679	FORT CADY MINERAL CO	HECTOR		MINES
SAN BERNARDINO COUNT	M300000110	ELEMENTIS SPECIALTIES INC	HECTOR MINE		MINES
SAN BERNARDINO COUNT	S107539873		ON HIGHWAY 395, 2 MILES NORTH OF ADELANTO	0	CDL
SAN BERNARDINO COUNT	S107538781		HINKLEY	0	CDL
SAN BERNARDINO COUNT	S107539885		ON HWY 138, 1 1/2 MI W OF HWY 15	0	CDL
SAN BERNARDINO COUN	S105631630		WB I 40, 9 MI EAST LUDLOW		CHMIRS
SAN BERNARDINO COUNT	S105631011		S/B I - 15 AT HALLORAN SPRING		CHMIRS
SAN BERNARDINO COUN	S105641593		NB I 15 , NORTH OF BASELINE		CHMIRS
SAN BERNARDINO COUN	S105634543		W/B I-10, EAST OF MILLS AVE		CHMIRS
SAN BERNARDINO COUN	S105631821		SB I-15 AT HALLAGER OFF RAMP NORTH OF BEKER.		CHMIRS
SAN BERNARDINO COUN	S106389055		S/B I-15 CENTER DIVIDER 1 MILE NORTH OF WILDWA		CHMIRS
SAN BERNARDINO COUN	S105634706		N/B I-15 AT CLYDE KING REST STOP		CHMIRS
SAN BERNARDINO COUN	S107539471		N I-215, SOUTH OF PALM EXIT	0	CDL
SAN BERNARDINO COUN	S105635194		W/B I-40, EAST OF MP 149 AG INSPECTION STATION		CHMIRS
		DEWATERING,MW-1,2,3, & 4	4 INDIVIDUAL LOCATIONS		NPDES
SAN BERNARDINO COUN		LIVINGSTON GRAHAM	INLAND PLANT		MINES
SAN BERNARDINO COUN			INSPECTION STN. AT NEEDLES		CHMIRS
SAN BERNARDINO COUN	2011975998		JOSHUA TREE MONUMENT BELLEPEAK MICROWAVE SITE.		ERNS
		SITE.			
		2900 EAST JURUPA STREET	2900 EAST JURUPA STREET		ERNS
SAN BERNARDINO COUN	S105642577		KRAMER JUNCTION , AT US 395		CHMIRS

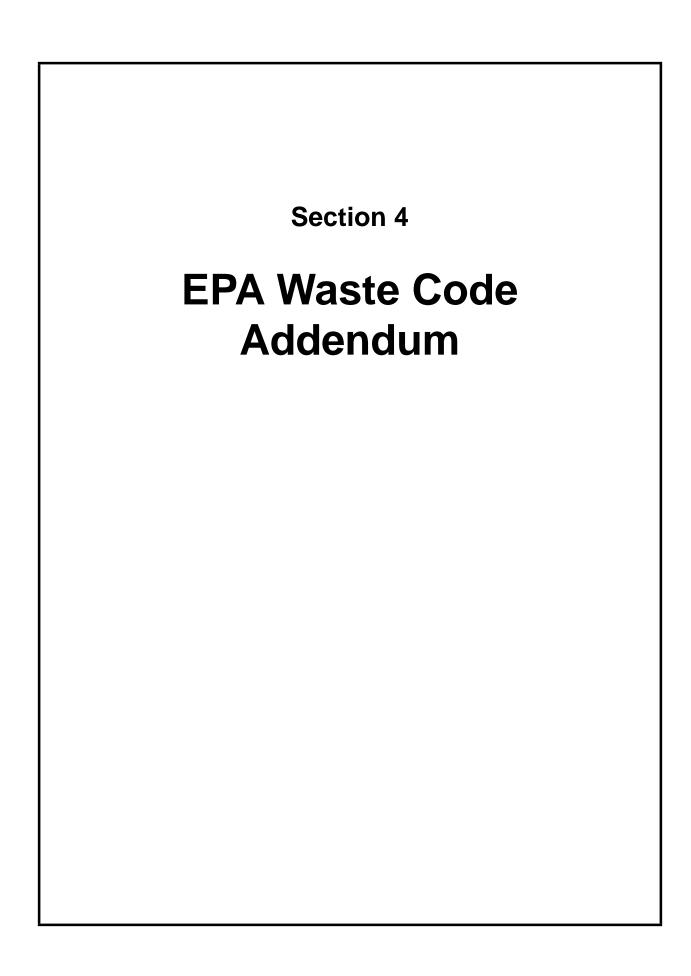
City	EDR ID	Site Name	Site Address	Zip	Database(s)
SAN BERNARDINO COUN	S105630622		LANDING ZONE SAND HILL ON BASE		CHMIRS
SAN BERNARDINO COUN	S105630448		LEAKING SPICKET ON 5 GAL CAN		CHMIRS
SAN BERNARDINO COUN	S106389343		LOWER ALISO CANYON CREEK NEAR FIRE RAOD FROM RANGE		CHMIRS
SAN BERNARDINO COUN	M300000964	MITSUBISHI CEMENT CO	LUCERNE VALLEY (CUSHENBURY PLANT)		MINES
SAN BERNARDINO COUN	M300003171	HI-GRADE MATERIALS CO.	LUCERNE VALLEY PIT & PLANT		MINES
SAN BERNARDINO COUN	M300003179	CEMEX, INC.	LYTLE CREEK PIT		MINES
SAN BERNARDINO COUN	2009894745	MAINLINE	MAINLINE		ERNS
SAN BERNARDINO COUN	2008894745	MAINLINE	MAINLINE		ERNS
SAN BERNARDINO COUN	M300006408	SPECIALTY MINERALS, INC.	MARBLE CANYON		MINES
SAN BERNARDINO COUN			MATICH ASPHALT PLANT		MINES
SAN BERNARDINO COUN	S107532438		3 1/2 MI E OF BEAR VALLEY / HWY 18	0	CDL
SAN BERNARDINO COUN	S105630926		1-15 1 MILE NORTH OF WILD WASH 15 SOUTH OF BARSTOW		CHMIRS
SAN BERNARDINO COUN	2011977650	MILE POST:49	MILE POST:49		ERNS
SAN BERNARDINO COUN	2011976356	MILEPOST 81.2	MILEPOST 81.2		ERNS
SAN BERNARDINO COUN	2011977432	MILEPOST 36.704 NONE	MILEPOST 36.704 NONE		ERNS
SAN BERNARDINO COUN	2011980175	MILEPOST: 536 19100 SLOVER AVE.	MILEPOST: 536 19100 SLOVER AVE.		ERNS
SAN BERNARDINO COUN	S105641888		MILL SITE 6775 BAILEY ROAD		CHMIRS
SAN BERNARDINO COUN	2009917900	MOUNT VERNON AVE.	MOUNT VERNON AVE.		ERNS
SAN BERNARDINO COUN	S105636673		RR MP 52 KAJON SUB		CHMIRS
SAN BERNARDINO COUN	M300006652	STEELHEAD SPECIALTY MINERALS INC	MUD HILLS		MINES
SAN BERNARDINO COUN	S106391740		I-15 N. BOUND, NEAR GLEN HELEN PARKWAY, NEAR DEVOR		CHMIRS
SAN BERNARDINO COUN	S105637126		T-2N N/W CORNER OF S-7 R-12E BRISTOLL LAKE S/W		CHMIRS
SAN BERNARDINO COUN	S106389516		NEAR HESPERIA AT MP# 45, TRAIN STOPPED AT LYNWOOD,		CHMIRS
SAN BERNARDINO COUN	M300006414	HANSON AGGREGATES WEST, INC.	NEWBERRY QUARRY		MINES
SAN BERNARDINO COUN	2011975999	NIPTON RD.	NIPTON RD.		ERNS
SAN BERNARDINO COUN	2010940424	NONE	NONE		ERNS
SAN BERNARDINO COUN	2011977515	NONE 14543 NATIONAL TRAILS HW	NONE 14543 NATIONAL TRAILS HW		ERNS
SAN BERNARDINO COUN	S105629417		NORTHBOUND I 15 SOUTH OF BLUECUT		CHMIRS
SAN BERNARDINO COUN	S105630274		NORTHBOUND I 15 AT TEJON WEIGH SCALES		CHMIRS
SAN BERNARDINO COUN	M300006407	OMYA CALIFORNIA, INC.	OMYA CALIFORNIA QUARRY		MINES
SAN BERNARDINO COUN	M300003177	AGCON, INC.	ORD GRANDE PIT		MINES
SAN BERNARDINO COUN	M300000975	TXI RIVERSIDE CEMENT	ORO GRANDE PLANT		MINES
SAN BERNARDINO COUN	M300002463	TXI RIVERSIDE CEMENT	ORO GRANDE PLANT		MINES
SAN BERNARDINO COUN	S107540201		PALM MEADOWS DR (X-E OF TIPPICANOE)	0	CDL
SAN BERNARDINO COUN	S107540280		PISGAH CRATEN LAVA TUBE CIO	0	CDL
SAN BERNARDINO COUN	M300006191	CALTALC INC	K-1 PIT		MINES
SAN BERNARDINO COUN	S106389350		QUAIL HOLLOW S 16 T 2N R 27E (SAN BERNARDINO M		CHMIRS
SAN BERNARDINO COUN	M300006412	CEMEX CALIFORNIA CEMENT LLC.	QUARTZITE OPERATION		MINES
SAN BERNARDINO COUN	2010944419	RAIL CAR	RAIL CAR		ERNS
SAN BERNARDINO COUN	2010944417	RAIL YARD	RAIL YARD		ERNS
SAN BERNARDINO COUN	M300006413	SIERRA AGGREGATE, INC.	RED TOP MINE		MINES
SAN BERNARDINO COUN	M300003175	ROBERTSONS READY MIX, INC.	REDLANDS EXCAVATION		MINES
SAN BERNARDINO COUN	M300003163	CEMEX, INC.	REDLANDS PLANT		MINES
SAN BERNARDINO COUN	S106571528	UTILITY VAULT DISCHARGES	REGION-WIDE	0	WDS
SAN BERNARDINO COUN	S105631675		RIALTO AIRPORT		CHMIRS
		ROBERTSON READY MIX, INC.	RIALTO		MINES
SAN BERNARDINO COUN	2011974138	2359 SOUTH RIVERSIDE AVENUE	2359 SOUTH RIVERSIDE AVENUE		ERNS

City	EDR ID	Site Name	Site Address	Zip	Database(s)
SAN BERNARDINO COUN	2011978218	2359 SOUTH RIVERSIDE AVENUE	2359 SOUTH RIVERSIDE AVENUE		ERNS
SAN BERNARDINO COUN	S107540506		ROAD INO9, 3/2 MI E OF HWY 330	0	CDL
SAN BERNARDINO COUN	M300003174	HOLLIDAY TRUCKING, INC.	SAN BERARDINO PIT		MINES
SAN BERNARDINO COUN	M300003168	VULCAN MATERIALS CO.	SAN BERNARDINO (#010)		MINES
SAN BERNARDINO COUN	M300002761	PACIFIC SALT AND CHEMICAL CO	SEARLES DRY LAKE		MINES
SAN BERNARDINO COUN	S109286173	MOUNTAIN VIEW, VARIOUS LEASES	SECS 14,22,23,33, T31S,R29E		LDS
SAN BERNARDINO COUN	S105557916	MOUNTAIN VIEW, VARIOUS LEASES	SECS 14,22,23,33, T31S,R29E	0	WDS
SAN BERNARDINO COUN	S105644564		LA SIERRA RR STATION		CHMIRS
SAN BERNARDINO COUN	2011981380	SIERRA AVE CROSSING	SIERRA AVE CROSSING		ERNS
SAN BERNARDINO COUN	S107540087		ON STATE HIGHWAY 173, ~2 MILES SOUTH OF LAKE ARROW	0	CDL
SAN BERNARDINO COUN	S107540849		TANNER RD, EL MIRAGE RD, + SHEEN CRK	0	CDL
SAN BERNARDINO COUN	2011980897	IN THE MOJAVE DESERT AT MILEPOST: 271.8	IN THE MOJAVE DESERT AT MILEPOST: 271.8		ERNS
SAN BERNARDINO COUN	2011972893	AT THE INTERSECTION OF SERRIA AVE AND INTERSTATE 10. NONE	AT THE INTERSECTION OF SERRIA AVE AND INTERSTATE 10. NONE		ERNS
SAN BERNARDINO COUN	S106390212		R/R TRACKS NEAR COLTON NEAREST INTERSECTION IS ME		CHMIRS
SAN BERNARDINO COUN	M300000690	IMC GLOBAL INC	TRONA PLANT		MINES
SAN BERNARDINO COUN	M300003165	GRANITE CONSTRUCTION CO.	TWENTYNINE PALMS		MINES
SAN BERNARDINO COUN	M300003170	VULCAN MATERIALS CO.	UPLAND (#009)		MINES
SAN BERNARDINO COUN	2011978121	UPS GROUND FREIGHT FACILITY 9880 BANANA	UPS GROUND FREIGHT FACILITY 9880 BANANA AVE.		ERNS
		AVE.			
SAN BERNARDINO COUN	M300000988	CEMEX USA	VICTORVILLE PLANT		MINES
SAN BERNARDINO COUN	M300006409	CEMEX CALIFORNIA CEMENT LLC.	VICTORVILLE-BLACK MOUTAIN QUARRY		MINES
SAN BERNARDINO COUNT	S107526653		10 MI W OF YATES WELL RD OFF RAMP I15	0	CDL
SAN BERNARDINO COUN	S107533643		4 MI W OF KOALA RD ON CRIPPON RD	0	CDL
SAN BERNARDINO COUN	S105631569		WBSR 60, GROVE AVE ON RAMP		CHMIRS
SAN BERNARDINO COUN	M300006058	IMC GLOBAL INC	WESTEND PLANT		MINES
SAN BERNARDINO COUN	M300000701	IMC GLOBAL INC	WESTEND PLANT		MINES
SAN BERNARDINO COUN	M300006411	CEMEX CALIFORNIA CEMENT LLC.	WHITE MOUNTAIN QUARRY		MINES
SAN BERNARDINO COUNT	S105630405		YELLOW FREIGHT SYSTEMS 2951 LENWOOD RD		CHMIRS
SAN BERNARDINO COUNT	S105631886		YERMO YARD EAST OF BARSTOW		CHMIRS
SAN BERNARDINO COUNT	S105631178		YERMO, OUTSIDE OF BARS TOWN		CHMIRS

City	EDR ID	Site Name	Site Address	Zip	Database(s)
DESERT HOT SPRINGS	94100285		HWY 62		HMIRS
DESERT HOT SPRINGS	S106389797		E A COUPLE MILES FROM E		CHMIRS
DESERT HOT SPRINGS	S110420669		71175 AURORA AVE		CHMIRS
DESERT HOT SPRINGS	8850384	EAST B SECTION CANYON	EAST B SECTION CANYON		ERNS
DESERT HOT SPRINGS	S110979135		13369 BEL RAY ST		CHMIRS
DESERT HOT SPRINGS	2009926405	17480 BENMAR DR	17480 BENMAR DR		ERNS
DESERT HOT SPRINGS	S109036658		17000 BLOCK PALM DR		CHMIRS
DESERT HOT SPRINGS	S108402012		CLL BLANCO		CHMIRS
DESERT HOT SPRINGS		SKYBORNE TTM 32030	NW COR PIERSON		NPDES
DESERT HOT SPRINGS	S105675165		17300 CORN HILL RD		CHMIRS
DESERT HOT SPRINGS	S109464525	VISTA HACIENDA	SW CORNER OF HACIENDA & MCCARGER		NPDES
DESERT HOT SPRINGS	S111215668	NORTH PALM SPRINGS 1	SE CORNER OF WORSLEY AND DILLON RD		NPDES
DESERT HOT SPRINGS	S105654068		66568 ESTRELA		CHMIRS
DESERT HOT SPRINGS	S105654035		46220 ESTRELLA AVE		CHMIRS
DESERT HOT SPRINGS	S110418362		16675 FLORENCE ST		CHMIRS
DESERT HOT SPRINGS	S105660865		HACIENDA ST AND LONG CANYON RD		CHMIRS
DESERT HOT SPRINGS	S110418375		16819 LITTLE MORONGO		CHMIRS
DESERT HOT SPRINGS	S110979523		16819 LITTLE MORANGO RD		CHMIRS
DESERT HOT SPRINGS	S105649727		N LONG CANYON RD		CHMIRS
DESERT HOT SPRINGS	S105677513		MISSION CREEK TRL		CHMIRS
DESERT HOT SPRINGS	S105666287		588 N NEARINDIA RD		CHMIRS
DESERT HOT SPRINGS	S109443942	FOXDALE	NWC PIERSON BLVD & FOXDALE DR		NPDES
DESERT HOT SPRINGS	S105657854		W OF AVENUE 15 AND INDIAN AVE		CHMIRS
DESERT HOT SPRINGS	S107450617		69278 PARK SIDE		CHMIRS
DESERT HOT SPRINGS	S105671221		PIERSEN		CHMIRS
DESERT HOT SPRINGS	S105671270		PIERSON CROSS OF W		CHMIRS
DESERT HOT SPRINGS	S111214769	DPV2 DEVERS YARD	POWER LINE ROAD OF DIABLO RD E		NPDES
DESERT HOT SPRINGS	S111214623	CPV SENTINAL ENERGY PROJECT	62575 POWERLINE RD		NPDES
DESERT HOT SPRINGS	S109043777		SAFEWAY & 14030 PALM DR		CHMIRS
DESERT HOT SPRINGS	S107453431		SAFEWAY STORE		CHMIRS
DESERT HOT SPRINGS	S109464544	VISTA SANTA FE	SONORA DR		NPDES
DESERT HOT SPRINGS	S105666477		W ST AT MISSION LAKE ST		CHMIRS
DESERT HOT SPRINGS	S110979522		68855 UPPERMAN DR		CHMIRS
DESERT HOT SPRINGS	S105883517		VARNER RD AT PALM DR		CHMIRS
DESERT HOT SPRINGS	S110979075		16360 VIA CORTO E		CHMIRS
MORENO VALLEY	U003989477	RIVERSIDE COUNTY REGIONAL MEDICAL CENTER	26520 CACTUS AVE	92555	HAZNET, EMI
MORENO VALLEY	1008152311	SDG&E (C/O SEMPRA ENERGY) ENVTL HQ05D	14601 VIRGINIA ST BOX 114	92555	HAZNET
REDLAND	S107138972	1X REDLANDS UNIFIED SCHOOL DISTRICT	850 EAST COLTON AVENEU	92374	HAZNET
RIVERSIDE COUNTY	S105637314		I 10 , CROSS OF FRONTAGE ROAD		CHMIRS
RIVERSIDE COUNTY	S105631100		IR 215 1 MI SOUTH OF 2R 74 EAST		CHMIRS
RIVERSIDE COUNTY	M300003145	FST SAND & GRAVEL, INC.	3M		MINES
RIVERSIDE COUNTY	S105630369		SR 91 MAPLE ST RAMP		CHMIRS
RIVERSIDE COUNTY	M300003135	SHAMROCK SAND & ROCK, INC.	AGUANGA PLANT		MINES

City	EDR ID	Site Name	Site Address	Zip	Database(s)
RIVERSIDE COUNTY	S105629485		I-15 AT RAINBOW CANYON, NEAR TEMECULA		CHMIRS
RIVERSIDE COUNTY	M300002115	AUDREY LYNN MINE	AUDREY LYNN MINE		MINES
RIVERSIDE COUNTY	S107537652		AVACADO MESA (SEE GREEN SHEET)	0	CDL
RIVERSIDE COUNTY	S105630900		AVE 53 WEST OF MADISON LA QUINTA		CHMIRS
RIVERSIDE COUNTY	M300003134	ROBERTSONS READY MIX, INC.	BANNING PIT		MINES
RIVERSIDE COUNTY	S106389139		BETWEEN WEST COLTON / YUMA AZ, ON SO PACIFIC RR		CHMIRS
RIVERSIDE COUNTY	S105631388		2000 BLOCK OF ORANGE ST.		CHMIRS
RIVERSIDE COUNTY	S107530372		19541 BLUE SKY (NEAR SANTA ROSA MINE ROAD) / NEA	0	CDL
RIVERSIDE COUNTY	S107537885		BOX SPRINGS RD / HWY 215 (SEE CLUE)	0	CDL
RIVERSIDE COUNTY	S107537916		BRIGGS ROAD/300' FROM POWERLINE	0	CDL
RIVERSIDE COUNTY	M300003133	ROBERTSONS READY MIX, INC.	CABAZON PIT		MINES
RIVERSIDE COUNTY	S105641986		L10111 CAJALCO		CHMIRS
RIVERSIDE COUNTY	S107538044		CHIRIAKO SUMMIT - TRAFFIC STOP	0	CDL
RIVERSIDE COUNTY	S105037016	SYNAGRO W CHUCKAWALLA 97-026	CHUCKAWALA HYDROLOGIC UNIT	0	WDS
RIVERSIDE COUNTY	S111213559	SYNAGRO W CHUCKAWALLA 97-026	CHUCKAWALA HYDROLOGIC UNIT		ENF
RIVERSIDE COUNTY	S102860133	SYNAGRO CHUCKWALLA 97-104	CHUCKWALLA HYDROLOGIC UNIT	0	WDS
RIVERSIDE COUNTY	2011980472	46725 CLINTON ST	46725 CLINTON ST		ERNS
RIVERSIDE COUNTY	S106388993		CLOVERDALE AND HARRISON N/W CORNER OF RIVERSIDE CO		CHMIRS
RIVERSIDE COUNTY	M300003147	COACHELLA VALLEY AGGREGATE	COACHELLA VALLEY AGGREGATE		MINES
RIVERSIDE COUNTY	M300003140	WEST COAST AGGREGATES, INC.	WEST COAST AGGREGATES INC		MINES
RIVERSIDE COUNTY		SYNAGRO W COLORADO 97-027	COLORADO HYDROLOGIC UNIT	0	WDS
RIVERSIDE COUNTY		SYNAGRO W COLORADO 97-027	COLORADO HYDROLOGIC UNIT		ENF
RIVERSIDE COUNTY	M300006397	MINNESOTA MINING & MANUFACTURING CO.	CORONA PLANT		MINES
RIVERSIDE COUNTY		ALL AMERICAN AGGREGATES	CORONA PLANT		MINES
RIVERSIDE COUNTY		VULCAN MATERIALS CO.	CORONA ROCK (#171)		MINES
RIVERSIDE COUNTY		TXI RIVERSIDE CEMENT	CRESTMORE PLANT		MINES
RIVERSIDE COUNTY	S105630539		DEVONSHIRE AND STATE STREET		CHMIRS
RIVERSIDE COUNTY		JAMES E SIMON CO.	DILLION ROAD PIT		MINES
RIVERSIDE COUNTY		WHITEWATER SAFETY ROADSIDE	I-10 E. CABAZON	0	WDS
RIVERSIDE COUNTY		WHITEWATER SAFETY RDSDE. 97-500157	I-10 E. CABAZON		ENF
RIVERSIDE COUNTY		HANSON AGGREGATES WEST, INC.	EAGLE VALLEY QUARRY		MINES
RIVERSIDE COUNTY	S107538378		EAGLE VLY METRO WATER DIST. PROPERTY	0	CDL
RIVERSIDE COUNTY	S105629437		EASTBOUND I 10 1 MI WEST OF DESERT CENTER		CHMIRS
RIVERSIDE COUNTY	M300003132	ELSINORE READY MIX CO., INC.	ELSINORE PIT		MINES
RIVERSIDE COUNTY	S106389136	·	210 W. FAN JACINTO ST. PARRIS HQ'S CDF RIVERSIDE		CHMIRS
RIVERSIDE COUNTY	2011976300	33276 FOX RD	33276 FOX RD		ERNS
RIVERSIDE COUNTY	M300003146	FST SAND & GRAVEL, INC.	FST OGLEBAY NORTON		MINES
RIVERSIDE COUNTY	S105630368	,	GAVILAN RD SOUTH OF MULTIVIAN		CHMIRS
RIVERSIDE COUNTY	S107538597		GRANITE HILL DR, NR FLEEMING ST	0	CDL
RIVERSIDE COUNTY	S107538669		HARRISON AVE.	0	CDL
RIVERSIDE COUNTY	S105630395		E/B I-10 EAST OF DILLON RD		CHMIRS
RIVERSIDE COUNTY		2260 NORTH INDIAN CANYON DRIVE APT B	2260 NORTH INDIAN CANYON DRIVE APT B		ERNS
RIVERSIDE COUNTY	S105632241		INDIO BLVD BETWEEN CIVIC CENTER / DILLION RD		CHMIRS
RIVERSIDE COUNTY		GRANITE CONSTRUCTION CO.	INDIO AGGREGATE PLANT		MINES
RIVERSIDE COUNTY	S107538960		INDIO HILLS, DILLON RD / DOLLAR RD	0	CDL
RIVERSIDE COUNTY	S105641388		INTER 10, AT CHIRIACO PK CUTOFF	-	CHMIRS
RIVERSIDE COUNTY	S105641074		INTER/MILES AND OASIS		CHMIRS

City	EDR ID	Site Name	Site Address	Zip	Database(s)
RIVERSIDE COUNTY	S105631764		KELLER RD AT I215, GUNEITY		CHMIRS
RIVERSIDE COUNTY	S109457548	SBC (PACIFIC BELL) 0111DWQ40	3540 KINGS WY, ROOM 128D		NPDES
RIVERSIDE COUNTY	2011971805	17140 KITCHING ST.	17140 KITCHING ST.		ERNS
RIVERSIDE COUNTY	S105630357		201 SOUTH LOUKIN BLYTHE AT I-10		CHMIRS
RIVERSIDE COUNTY	S107539271		LUKENS LANE X METZ RD	0	CDL
RIVERSIDE COUNTY	M300003129	FOSTER SAND & GRAVEL CO.	MAITRI CANYON PLANT		MINES
RIVERSIDE COUNTY	M300003138	CEMEX, INC.	MAYHEW PLANT		MINES
RIVERSIDE COUNTY	S105636671		10 MILES SOUTH WEST OF BLYTHE		CHMIRS
RIVERSIDE COUNTY	S105631737		33833 MILL POND DR. LAKE ELSINORE		CHMIRS
RIVERSIDE COUNTY	2011976179	MONTEREY ROAD AND COUNTRY CLUB AVENUE	MONTEREY ROAD AND COUNTRY CLUB AVENUE		ERNS
RIVERSIDE COUNTY	2011981323	NONE 17140 KITCHING	NONE 17140 KITCHING		ERNS
RIVERSIDE COUNTY	S105637710		NORTHBOUND I 215, NORTH OF PENNSYLVANIA AVE		CHMIRS
RIVERSIDE COUNTY	S106389305		WB ON HWY 62 WEST OF RIVERSIDE SAN BERNARDINO COUN		CHMIRS
RIVERSIDE COUNTY	M300003149	ROBERT R. FORD TRUCKING, INC.	PACIFIC CLAY / FORD PIT		MINES
RIVERSIDE COUNTY	M300003150	WYROC INC.	PACIFIC CLAY		MINES
RIVERSIDE COUNTY	M300001891	WHITEWATER ROCK & SUPPLY CO	PAINTED HILLS OPERATION		MINES
RIVERSIDE COUNTY	S105636433		PALM DRIVE AT I 10		CHMIRS
RIVERSIDE COUNTY	S105630901		63 PENNSYVANIA BEAUMONT		CHMIRS
RIVERSIDE COUNTY	S105630385		PHOENIX DRIVE AT 34TH STREET		CHMIRS
RIVERSIDE COUNTY	2010939235	26664 PIERCE CIRCLE UNIT E	26664 PIERCE CIRCLE UNIT E		ERNS
RIVERSIDE COUNTY	S105631945		PIO RICO RD. / AMERITA, TEMECULA		CHMIRS
RIVERSIDE COUNTY	M300003143	E. L. YEARGER CONSTRUCTION	PLANTS A & B		MINES
RIVERSIDE COUNTY	M300006398	PAUL HUBBS CONSTRUCTION CO.	PYRITE QUARRY		MINES
RIVERSIDE COUNTY	S107537442		@ RAMONA EXPRESSWAY / RIDER ST	0	CDL
RIVERSIDE COUNTY	S107540375		RED GUM DR,100 YD W OF CAMBERN AVE	0	CDL
RIVERSIDE COUNTY	M300003151	KEC ENGINEERING	RIVER ROAD SAND JOB		MINES
RIVERSIDE COUNTY	M300002452	PACIFIC CLAY PRODS CO	RIVERSIDE COUNTY PITS (5 OPERATIONS)		MINES
RIVERSIDE COUNTY	M300003130	WHITEWATER ROCK & SUPPLY CO.	SAND & GRAVEL OPERATION		MINES
RIVERSIDE COUNTY	2011976214	44325 SANEIA CREEK DR	44325 SANEIA CREEK DR		ERNS
RIVERSIDE COUNTY	S106389002		SARDCO WELL #11 BEHIND PRADO DAM ON SANTA ANA RIVE		CHMIRS
RIVERSIDE COUNTY	2010961839	EAST SIDE OF FILLMORE STREET	EAST SIDE OF FILLMORE STREET		ERNS
RIVERSIDE COUNTY	M300003139	CHANDLER AGGREGATES, INC.	SIERRA PLANT		MINES
RIVERSIDE COUNTY	M300003141	SAN JACINTO AGGREGATES, INC	SOBOBA PLANT		MINES
RIVERSIDE COUNTY	S107540860		TEMECULA VEHICLE / TRANSPORT CHKPOINT	0	CDL
RIVERSIDE COUNTY	2011977751	AT THE INTERSECTION OF KADIAN RD GOETZ	AT THE INTERSECTION OF KADIAN RD GOETZ		ERNS
RIVERSIDE COUNTY	S105630717		68890 TORTULA RD CATHEDRAL CITY		CHMIRS
RIVERSIDE COUNTY	S105635512		UNICAL TRUCK STOP 7 MI WEST OF BLYTHE ON I-10		CHMIRS
RIVERSIDE COUNTY	S105630657		81929 EAST VALLEY PARKWAY		CHMIRS
RIVERSIDE COUNTY	S107538951		IN VAN @ CENTRAL AVENUE AND CHICAGO	0	CDL
RIVERSIDE COUNTY	S107539457		MT VERNON RD / SERPENTINE	0	CDL
RIVERSIDE COUNTY	S106389387		VOID - THIS WAS A SECOND CALL TO SAME ADDRESS FOR		CHMIRS
RIVERSIDE COUNTY	S107541091		VOLTAIRE VISTA RD/1 MI E TWIN CANYON	0	CDL
RIVERSIDE COUNTY	S105635101		WHITE WATER WASH OFF I-10 AND PALM DRIVE		CHMIRS
RIVERSIDE COUNTY	S105037014	SYNAGRO W WHITEWATER 97-028	WHITEWATER HYDROLOGIC UNIT	0	WDS
RIVERSIDE COUNTY		SYNAGRO W WHITEWATER 97-028	WHITEWATER HYDROLOGIC UNIT		ENF
RIVERSIDE COUNTY	S107541240		WINEVILLE, SW CORNER OF GAGELENA	0	CDL
RIVERSIDE COUNTY	M300003144	WYROC, INC.	WYROC LAKE STREET PLANT		MINES



SECTION 4 - EPA WASTE CODES

There are no epa codes to report for this search area.

**Section 5 Databases Searched and Update Dates** 

To maintain currency of the following federal and state databases, EDR contacts the appropriate governmental agency on a monthly or quarterly basis, as required.

**Number of Days to Update:** Provides confirmation that EDR is reporting records that have been updated within 90 days from the date the government agency made the information available to the public.

#### **FEDERAL RECORDS**

NPL: National Priority List

National Priorities List (Superfund). The NPL is a subset of CERCLIS and identifies over 1,200 sites for priority cleanup under the Superfund Program. NPL sites may encompass relatively large areas. As such, EDR provides polygon coverage for over 1,000 NPL site boundaries produced by EPA's Environmental Photographic Interpretation Center (EPIC) and regional EPA offices.

Date of Government Version: 06/30/2011 Sou Date Data Arrived at EDR: 07/12/2011 Tell Date Made Active in Reports: 09/29/2011 Las

Number of Days to Update: 79

Source: EPA Telephone: N/A

Last EDR Contact: 02/29/2012

Next Scheduled EDR Contact: 04/23/2012 Data Release Frequency: Quarterly

**NPL Site Boundaries** 

Sources:

EPA's Environmental Photographic Interpretation Center (EPIC)

Telephone: 202-564-7333

EPA Region 1 EPA Region 6

Telephone 617-918-1143 Telephone: 214-655-6659

EPA Region 3 EPA Region 7

Telephone 215-814-5418 Telephone: 913-551-7247

EPA Region 4 EPA Region 8

Telephone 404-562-8033 Telephone: 303-312-6774

EPA Region 5 EPA Region 9

Telephone 312-886-6686 Telephone: 415-947-4246

EPA Region 10

Telephone 206-553-8665

Proposed NPL: Proposed National Priority List Sites

A site that has been proposed for listing on the National Priorities List through the issuance of a proposed rule in the Federal Register. EPA then accepts public comments on the site, responds to the comments, and places on the NPL those sites that continue to meet the requirements for listing.

Date of Government Version: 06/30/2011 Date Data Arrived at EDR: 07/12/2011 Date Made Active in Reports: 09/29/2011

Number of Days to Update: 79

Source: EPA Telephone: N/A

Last EDR Contact: 02/29/2012

Next Scheduled EDR Contact: 04/23/2012 Data Release Frequency: Quarterly

DELISTED NPL: National Priority List Deletions

The National Oil and Hazardous Substances Pollution Contingency Plan (NCP) establishes the criteria that the EPA uses to delete sites from the NPL. In accordance with 40 CFR 300.425.(e), sites may be deleted from the NPL where no further response is appropriate.

Date of Government Version: 06/30/2011 Date Data Arrived at EDR: 07/12/2011 Date Made Active in Reports: 09/29/2011

Number of Days to Update: 79

Source: EPA Telephone: N/A

Last EDR Contact: 02/29/2012

Next Scheduled EDR Contact: 04/23/2012 Data Release Frequency: Quarterly

NPL LIENS: Federal Superfund Liens

Federal Superfund Liens. Under the authority granted the USEPA by CERCLA of 1980, the USEPA has the authority to file liens against real property in order to recover remedial action expenditures or when the property owner received notification of potential liability. USEPA compiles a listing of filed notices of Superfund Liens.

Source: EPA

Date of Government Version: 10/15/1991 Date Data Arrived at EDR: 02/02/1994 Date Made Active in Reports: 03/30/1994

Number of Days to Update: 56

Telephone: 202-564-4267 Last EDR Contact: 08/15/2011

Next Scheduled EDR Contact: 11/28/2011 Data Release Frequency: No Update Planned

CERCLIS: Comprehensive Environmental Response, Compensation, and Liability Information System

CERCLIS contains data on potentially hazardous waste sites that have been reported to the USEPA by states, municipalities, private companies and private persons, pursuant to Section 103 of the Comprehensive Environmental Response, Compensation, and Liability Act (CERCLA). CERCLIS contains sites which are either proposed to or on the National Priorities List (NPL) and sites which are in the screening and assessment phase for possible inclusion on the NPL.

Date of Government Version: 02/25/2011 Date Data Arrived at EDR: 03/01/2011 Date Made Active in Reports: 05/02/2011

Number of Days to Update: 62

Source: EPA

Telephone: 703-412-9810 Last EDR Contact: 02/27/2012

Next Scheduled EDR Contact: 06/11/2012 Data Release Frequency: Quarterly

CERCLIS-NFRAP: CERCLIS No Further Remedial Action Planned

Archived sites are sites that have been removed and archived from the inventory of CERCLIS sites. Archived status indicates that, to the best of EPA's knowledge, assessment at a site has been completed and that EPA has determined no further steps will be taken to list this site on the National Priorities List (NPL), unless information indicates this decision was not appropriate or other considerations require a recommendation for listing at a later time. This decision does not necessarily mean that there is no hazard associated with a given site; it only means that, based upon available information, the location is not judged to be a potential NPL site.

Date of Government Version: 02/25/2011 Date Data Arrived at EDR: 03/01/2011 Date Made Active in Reports: 05/02/2011

Number of Days to Update: 62

Source: EPA

Telephone: 703-412-9810 Last EDR Contact: 02/27/2012

Next Scheduled EDR Contact: 06/11/2012 Data Release Frequency: Quarterly

LIENS 2: CERCLA Lien Information

A Federal CERCLA ('Superfund') lien can exist by operation of law at any site or property at which EPA has spent Superfund monies. These monies are spent to investigate and address releases and threatened releases of contamination. CERCLIS provides information as to the identity of these sites and properties.

Date of Government Version: 09/09/2011 Date Data Arrived at EDR: 09/16/2011 Date Made Active in Reports: 09/29/2011

Number of Days to Update: 13

Source: Environmental Protection Agency

Telephone: 202-564-6023 Last EDR Contact: 01/30/2012

Next Scheduled EDR Contact: 05/14/2012 Data Release Frequency: Varies

CORRACTS: Corrective Action Report

CORRACTS identifies hazardous waste handlers with RCRA corrective action activity.

Date of Government Version: 08/19/2011 Date Data Arrived at EDR: 08/31/2011 Date Made Active in Reports: 01/10/2012 Number of Days to Update: 132 Source: EPA Telephone: 800-424-9346 Last EDR Contact: 02/13/2012

Next Scheduled EDR Contact: 05/28/2012 Data Release Frequency: Quarterly

RCRA-TSDF: RCRA - Treatment, Storage and Disposal

RCRAInfo is EPA's comprehensive information system, providing access to data supporting the Resource Conservation and Recovery Act (RCRA) of 1976 and the Hazardous and Solid Waste Amendments (HSWA) of 1984. The database includes selective information on sites which generate, transport, store, treat and/or dispose of hazardous waste as defined by the Resource Conservation and Recovery Act (RCRA). Transporters are individuals or entities that move hazardous waste from the generator offsite to a facility that can recycle, treat, store, or dispose of the waste.

Date of Government Version: 06/15/2011 Date Data Arrived at EDR: 07/07/2011 Date Made Active in Reports: 08/08/2011

Number of Days to Update: 32

Source: Environmental Protection Agency

Telephone: (415) 495-8895 Last EDR Contact: 01/05/2012

Next Scheduled EDR Contact: 04/16/2012 Data Release Frequency: Quarterly

#### RCRA-LQG: RCRA - Large Quantity Generators

RCRAInfo is EPA's comprehensive information system, providing access to data supporting the Resource Conservation and Recovery Act (RCRA) of 1976 and the Hazardous and Solid Waste Amendments (HSWA) of 1984. The database includes selective information on sites which generate, transport, store, treat and/or dispose of hazardous waste as defined by the Resource Conservation and Recovery Act (RCRA). Large quantity generators (LQGs) generate over 1,000 kilograms (kg) of hazardous waste, or over 1 kg of acutely hazardous waste per month.

Date of Government Version: 06/15/2011 Date Data Arrived at EDR: 07/07/2011 Date Made Active in Reports: 08/08/2011

Number of Days to Update: 32

Source: Environmental Protection Agency

Telephone: (415) 495-8895 Last EDR Contact: 01/05/2012

Next Scheduled EDR Contact: 04/16/2012 Data Release Frequency: Quarterly

#### RCRA-SQG: RCRA - Small Quantity Generators

RCRAInfo is EPA's comprehensive information system, providing access to data supporting the Resource Conservation and Recovery Act (RCRA) of 1976 and the Hazardous and Solid Waste Amendments (HSWA) of 1984. The database includes selective information on sites which generate, transport, store, treat and/or dispose of hazardous waste as defined by the Resource Conservation and Recovery Act (RCRA). Small quantity generators (SQGs) generate between 100 kg and 1,000 kg of hazardous waste per month.

Date of Government Version: 06/15/2011 Date Data Arrived at EDR: 07/07/2011 Date Made Active in Reports: 08/08/2011

Number of Days to Update: 32

Source: Environmental Protection Agency

Telephone: (415) 495-8895 Last EDR Contact: 01/05/2012

Next Scheduled EDR Contact: 04/16/2012 Data Release Frequency: Quarterly

#### RCRA-CESQG: RCRA - Conditionally Exempt Small Quantity Generators

RCRAInfo is EPA's comprehensive information system, providing access to data supporting the Resource Conservation and Recovery Act (RCRA) of 1976 and the Hazardous and Solid Waste Amendments (HSWA) of 1984. The database includes selective information on sites which generate, transport, store, treat and/or dispose of hazardous waste as defined by the Resource Conservation and Recovery Act (RCRA). Conditionally exempt small quantity generators (CESQGs) generate less than 100 kg of hazardous waste, or less than 1 kg of acutely hazardous waste per month.

Date of Government Version: 06/15/2011 Date Data Arrived at EDR: 07/07/2011 Date Made Active in Reports: 08/08/2011

Number of Days to Update: 32

Source: Environmental Protection Agency

Telephone: (415) 495-8895 Last EDR Contact: 01/05/2012

Next Scheduled EDR Contact: 04/16/2012 Data Release Frequency: Varies

#### RCRA-NonGen: RCRA - Non Generators

RCRAInfo is EPA's comprehensive information system, providing access to data supporting the Resource Conservation and Recovery Act (RCRA) of 1976 and the Hazardous and Solid Waste Amendments (HSWA) of 1984. The database includes selective information on sites which generate, transport, store, treat and/or dispose of hazardous waste as defined by the Resource Conservation and Recovery Act (RCRA). Non-Generators do not presently generate hazardous waste.

Date of Government Version: 06/15/2011 Date Data Arrived at EDR: 07/07/2011 Date Made Active in Reports: 08/08/2011

Number of Days to Update: 32

Source: Environmental Protection Agency

Telephone: (415) 495-8895 Last EDR Contact: 01/05/2012

Next Scheduled EDR Contact: 04/16/2012 Data Release Frequency: Varies

#### US ENG CONTROLS: Engineering Controls Sites List

A listing of sites with engineering controls in place. Engineering controls include various forms of caps, building foundations, liners, and treatment methods to create pathway elimination for regulated substances to enter environmental media or effect human health.

Date of Government Version: 12/30/2011 Date Data Arrived at EDR: 12/30/2011 Date Made Active in Reports: 01/10/2012

Number of Days to Update: 11

Source: Environmental Protection Agency

Telephone: 703-603-0695 Last EDR Contact: 12/09/2011

Next Scheduled EDR Contact: 03/26/2012 Data Release Frequency: Varies

#### US INST CONTROL: Sites with Institutional Controls

A listing of sites with institutional controls in place. Institutional controls include administrative measures, such as groundwater use restrictions, construction restrictions, property use restrictions, and post remediation care requirements intended to prevent exposure to contaminants remaining on site. Deed restrictions are generally required as part of the institutional controls.

Date of Government Version: 12/30/2011 Date Data Arrived at EDR: 12/30/2011 Date Made Active in Reports: 01/10/2012

Number of Days to Update: 11

Source: Environmental Protection Agency

Telephone: 703-603-0695 Last EDR Contact: 12/09/2011

Next Scheduled EDR Contact: 03/26/2012 Data Release Frequency: Varies

#### ERNS: Emergency Response Notification System

Emergency Response Notification System. ERNS records and stores information on reported releases of oil and hazardous substances

Date of Government Version: 10/03/2011 Date Data Arrived at EDR: 10/04/2011 Date Made Active in Reports: 11/11/2011

Number of Days to Update: 38

Source: National Response Center, United States Coast Guard

Telephone: 202-267-2180 Last EDR Contact: 01/18/2012

Next Scheduled EDR Contact: 04/16/2012 Data Release Frequency: Annually

# HMIRS: Hazardous Materials Information Reporting System

Hazardous Materials Incident Report System. HMIRS contains hazardous material spill incidents reported to DOT.

Date of Government Version: 10/04/2011 Date Data Arrived at EDR: 10/04/2011 Date Made Active in Reports: 11/11/2011

Number of Days to Update: 38

Source: U.S. Department of Transportation

Telephone: 202-366-4555 Last EDR Contact: 01/03/2012

Next Scheduled EDR Contact: 04/16/2012 Data Release Frequency: Annually

# DOT OPS: Incident and Accident Data

Department of Transporation, Office of Pipeline Safety Incident and Accident data.

Date of Government Version: 07/29/2011 Date Data Arrived at EDR: 08/09/2011 Date Made Active in Reports: 11/11/2011

Number of Days to Update: 94

Source: Department of Transporation, Office of Pipeline Safety

Telephone: 202-366-4595 Last EDR Contact: 02/07/2012

Next Scheduled EDR Contact: 05/21/2012 Data Release Frequency: Varies

#### US CDL: Clandestine Drug Labs

A listing of clandestine drug lab locations. The U.S. Department of Justice ("the Department") provides this web site as a public service. It contains addresses of some locations where law enforcement agencies reported they found chemicals or other items that indicated the presence of either clandestine drug laboratories or dumpsites. In most cases, the source of the entries is not the Department, and the Department has not verified the entry and does not guarantee its accuracy. Members of the public must verify the accuracy of all entries by, for example, contacting local law enforcement and local health departments.

Date of Government Version: 10/07/2011 Date Data Arrived at EDR: 12/09/2011 Date Made Active in Reports: 01/10/2012

Number of Days to Update: 32

Source: Drug Enforcement Administration

Telephone: 202-307-1000 Last EDR Contact: 12/05/2011

Next Scheduled EDR Contact: 03/19/2012 Data Release Frequency: Quarterly

#### US BROWNFIELDS: A Listing of Brownfields Sites

Brownfields are real property, the expansion, redevelopment, or reuse of which may be complicated by the presence or potential presence of a hazardous substance, pollutant, or contaminant. Cleaning up and reinvesting in these properties takes development pressures off of undeveloped, open land, and both improves and protects the environment. Assessment, Cleanup and Redevelopment Exchange System (ACRES) stores information reported by EPA Brownfields grant recipients on brownfields properties assessed or cleaned up with grant funding as well as information on Targeted Brownfields Assessments performed by EPA Regions. A listing of ACRES Brownfield sites is obtained from Cleanups in My Community. Cleanups in My Community provides information on Brownfields properties for which information is reported back to EPA, as well as areas served by Brownfields grant programs.

Date of Government Version: 06/27/2011 Date Data Arrived at EDR: 06/27/2011 Date Made Active in Reports: 09/13/2011

Number of Days to Update: 78

Source: Environmental Protection Agency

Telephone: 202-566-2777 Last EDR Contact: 12/27/2011

Next Scheduled EDR Contact: 04/09/2012 Data Release Frequency: Semi-Annually

#### DOD: Department of Defense Sites

This data set consists of federally owned or administered lands, administered by the Department of Defense, that have any area equal to or greater than 640 acres of the United States, Puerto Rico, and the U.S. Virgin Islands.

Date of Government Version: 12/31/2005 Date Data Arrived at EDR: 11/10/2006 Date Made Active in Reports: 01/11/2007

Number of Days to Update: 62

Source: USGS

Telephone: 888-275-8747 Last EDR Contact: 01/20/2012

Next Scheduled EDR Contact: 04/30/2012 Data Release Frequency: Semi-Annually

#### FUDS: Formerly Used Defense Sites

The listing includes locations of Formerly Used Defense Sites properties where the US Army Corps of Engineers is actively working or will take necessary cleanup actions.

Date of Government Version: 12/31/2009 Date Data Arrived at EDR: 08/12/2010 Date Made Active in Reports: 12/02/2010

Number of Days to Update: 112

Source: U.S. Army Corps of Engineers

Telephone: 202-528-4285 Last EDR Contact: 12/09/2011

Next Scheduled EDR Contact: 03/26/2012 Data Release Frequency: Varies

#### LUCIS: Land Use Control Information System

LUCIS contains records of land use control information pertaining to the former Navy Base Realignment and Closure properties.

Date of Government Version: 12/09/2005 Date Data Arrived at EDR: 12/11/2006 Date Made Active in Reports: 01/11/2007

Number of Days to Update: 31

Source: Department of the Navy Telephone: 843-820-7326 Last EDR Contact: 02/20/2012

Next Scheduled EDR Contact: 06/04/2012 Data Release Frequency: Varies

## CONSENT: Superfund (CERCLA) Consent Decrees

Major legal settlements that establish responsibility and standards for cleanup at NPL (Superfund) sites. Released periodically by United States District Courts after settlement by parties to litigation matters.

Date of Government Version: 09/01/2011 Date Data Arrived at EDR: 11/18/2011 Date Made Active in Reports: 01/10/2012

Number of Days to Update: 53

Source: Department of Justice, Consent Decree Library

Telephone: Varies

Last EDR Contact: 12/27/2011

Next Scheduled EDR Contact: 04/16/2012

Data Release Frequency: Varies

ROD: Records Of Decision

Record of Decision. ROD documents mandate a permanent remedy at an NPL (Superfund) site containing technical

and health information to aid in the cleanup.

Date of Government Version: 09/28/2011 Date Data Arrived at EDR: 12/14/2011 Date Made Active in Reports: 01/10/2012

Number of Days to Update: 27

Source: EPA

Telephone: 703-416-0223 Last EDR Contact: 12/14/2011

Next Scheduled EDR Contact: 03/26/2012 Data Release Frequency: Annually

UMTRA: Uranium Mill Tailings Sites

Uranium ore was mined by private companies for federal government use in national defense programs. When the mills shut down, large piles of the sand-like material (mill tailings) remain after uranium has been extracted from the ore. Levels of human exposure to radioactive materials from the piles are low; however, in some cases tailings were used as construction materials before the potential health hazards of the tailings were recognized.

Date of Government Version: 09/14/2010 Date Data Arrived at EDR: 10/21/2010 Date Made Active in Reports: 01/28/2011

Number of Days to Update: 99

Source: Department of Energy Telephone: 505-845-0011 Last EDR Contact: 02/28/2012

Next Scheduled EDR Contact: 06/11/2012 Data Release Frequency: Varies

DEBRIS REGION 9: Torres Martinez Reservation Illegal Dump Site Locations

A listing of illegal dump sites location on the Torres Martinez Indian Reservation located in eastern Riverside County and northern Imperial County, California.

Date of Government Version: 01/12/2009 Date Data Arrived at EDR: 05/07/2009 Date Made Active in Reports: 09/21/2009

Number of Days to Update: 137

Source: EPA, Region 9 Telephone: 415-947-4219 Last EDR Contact: 12/21/2011

Next Scheduled EDR Contact: 04/09/2012 Data Release Frequency: No Update Planned

ODI: Open Dump Inventory

An open dump is defined as a disposal facility that does not comply with one or more of the Part 257 or Part 258 Subtitle D Criteria.

Date of Government Version: 06/30/1985 Date Data Arrived at EDR: 08/09/2004 Date Made Active in Reports: 09/17/2004

Number of Days to Update: 39

Source: Environmental Protection Agency

Telephone: 800-424-9346 Last EDR Contact: 06/09/2004 Next Scheduled EDR Contact: N/A

Data Release Frequency: No Update Planned

MINES: Mines Master Index File

Contains all mine identification numbers issued for mines active or opened since 1971. The data also includes violation information.

Date of Government Version: 08/18/2011 Date Data Arrived at EDR: 09/08/2011 Date Made Active in Reports: 09/29/2011

Number of Days to Update: 21

Source: Department of Labor, Mine Safety and Health Administration

Telephone: 303-231-5959 Last EDR Contact: 12/07/2011

Next Scheduled EDR Contact: 03/19/2012 Data Release Frequency: Semi-Annually

TRIS: Toxic Chemical Release Inventory System

Toxic Release Inventory System. TRIS identifies facilities which release toxic chemicals to the air, water and land in reportable quantities under SARA Title III Section 313.

Date of Government Version: 12/31/2009 Date Data Arrived at EDR: 09/01/2011 Date Made Active in Reports: 01/10/2012

Number of Days to Update: 131

Source: EPA

Telephone: 202-566-0250 Last EDR Contact: 02/28/2012

Next Scheduled EDR Contact: 06/11/2012 Data Release Frequency: Annually

TSCA: Toxic Substances Control Act

Toxic Substances Control Act. TSCA identifies manufacturers and importers of chemical substances included on the TSCA Chemical Substance Inventory list. It includes data on the production volume of these substances by plant site.

Date of Government Version: 12/31/2006 Date Data Arrived at EDR: 09/29/2010 Date Made Active in Reports: 12/02/2010

Number of Days to Update: 64

Source: EPA Telephone: 202-260-5521 Last EDR Contact: 12/27/2011

Next Scheduled EDR Contact: 04/09/2012 Data Release Frequency: Every 4 Years

FTTS: FIFRA/ TSCA Tracking System - FIFRA (Federal Insecticide, Fungicide, & Rodenticide Act)/TSCA (Toxic Substances Control Act) FTTS tracks administrative cases and pesticide enforcement actions and compliance activities related to FIFRA, TSCA and EPCRA (Emergency Planning and Community Right-to-Know Act). To maintain currency, EDR contacts the Agency on a quarterly basis.

Date of Government Version: 04/09/2009 Date Data Arrived at EDR: 04/16/2009 Date Made Active in Reports: 05/11/2009

Number of Days to Update: 25

Source: EPA/Office of Prevention, Pesticides and Toxic Substances

Telephone: 202-566-1667 Last EDR Contact: 02/27/2012

Next Scheduled EDR Contact: 06/11/2012 Data Release Frequency: Quarterly

FTTS INSP: FIFRA/ TSCA Tracking System - FIFRA (Federal Insecticide, Fungicide, & Rodenticide Act)/TSCA (Toxic Substances Control Act) A listing of FIFRA/TSCA Tracking System (FTTS) inspections and enforcements.

Date of Government Version: 04/09/2009 Date Data Arrived at EDR: 04/16/2009 Date Made Active in Reports: 05/11/2009

Number of Days to Update: 25

Source: EPA Telephone: 202-566-1667 Last EDR Contact: 02/27/2012

Next Scheduled EDR Contact: 06/11/2012 Data Release Frequency: Quarterly

HIST FTTS: FIFRA/TSCA Tracking System Administrative Case Listing

A complete administrative case listing from the FIFRA/TSCA Tracking System (FTTS) for all ten EPA regions. The information was obtained from the National Compliance Database (NCDB). NCDB supports the implementation of FIFRA (Federal Insecticide, Fungicide, and Rodenticide Act) and TSCA (Toxic Substances Control Act). Some EPA regions are now closing out records. Because of that, and the fact that some EPA regions are not providing EPA Headquarters with updated records, it was decided to create a HIST FTTS database. It included records that may not be included in the newer FTTS database updates. This database is no longer updated.

Date of Government Version: 10/19/2006 Date Data Arrived at EDR: 03/01/2007 Date Made Active in Reports: 04/10/2007

Number of Days to Update: 40

Source: Environmental Protection Agency

Telephone: 202-564-2501 Last EDR Contact: 12/17/2007

Next Scheduled EDR Contact: 03/17/2008

Data Release Frequency: No Update Planned

HIST FTTS INSP: FIFRA/TSCA Tracking System Inspection & Enforcement Case Listing

A complete inspection and enforcement case listing from the FIFRA/TSCA Tracking System (FTTS) for all ten EPA regions. The information was obtained from the National Compliance Database (NCDB). NCDB supports the implementation of FIFRA (Federal Insecticide, Fungicide, and Rodenticide Act) and TSCA (Toxic Substances Control Act). Some EPA regions are now closing out records. Because of that, and the fact that some EPA regions are not providing EPA Headquarters with updated records, it was decided to create a HIST FTTS database. It included records that may not be included in the newer FTTS database updates. This database is no longer updated.

Date of Government Version: 10/19/2006 Date Data Arrived at EDR: 03/01/2007 Date Made Active in Reports: 04/10/2007 Number of Days to Update: 40 Source: Environmental Protection Agency

Telephone: 202-564-2501 Last EDR Contact: 12/17/2008

Next Scheduled EDR Contact: 03/17/2008 Data Release Frequency: No Update Planned

#### SSTS: Section 7 Tracking Systems

Section 7 of the Federal Insecticide, Fungicide and Rodenticide Act, as amended (92 Stat. 829) requires all registered pesticide-producing establishments to submit a report to the Environmental Protection Agency by March 1st each year. Each establishment must report the types and amounts of pesticides, active ingredients and devices being produced, and those having been produced and sold or distributed in the past year.

Source: EPA

Date of Government Version: 12/31/2009 Date Data Arrived at EDR: 12/10/2010 Date Made Active in Reports: 02/25/2011 Number of Days to Update: 77

Telephone: 202-564-4203 Last EDR Contact: 01/30/2012

Next Scheduled EDR Contact: 05/14/2012 Data Release Frequency: Annually

#### ICIS: Integrated Compliance Information System

The Integrated Compliance Information System (ICIS) supports the information needs of the national enforcement and compliance program as well as the unique needs of the National Pollutant Discharge Elimination System (NPDES) program.

Date of Government Version: 07/20/2011 Date Data Arrived at EDR: 11/10/2011 Date Made Active in Reports: 01/10/2012 Source: Environmental Protection Agency Telephone: 202-564-5088

Last EDR Contact: 12/21/2011

Number of Days to Update: 61

Next Scheduled EDR Contact: 04/09/2012 Data Release Frequency: Quarterly

#### PADS: PCB Activity Database System

PCB Activity Database. PADS Identifies generators, transporters, commercial storers and/or brokers and disposers of PCB's who are required to notify the EPA of such activities.

Date of Government Version: 11/01/2010 Date Data Arrived at EDR: 11/10/2010 Date Made Active in Reports: 02/16/2011 Source: EPA Telephone: 202-566-0500

Last EDR Contact: 01/20/2012 Next Scheduled EDR Contact: 04/30/2012

Number of Days to Update: 98

Data Release Frequency: Annually

# MLTS: Material Licensing Tracking System

MLTS is maintained by the Nuclear Regulatory Commission and contains a list of approximately 8,100 sites which possess or use radioactive materials and which are subject to NRC licensing requirements. To maintain currency, EDR contacts the Agency on a quarterly basis.

Date of Government Version: 06/21/2011 Date Data Arrived at EDR: 07/15/2011

Source: Nuclear Regulatory Commission

Date Made Active in Reports: 09/13/2011

Telephone: 301-415-7169 Last EDR Contact: 12/12/2011

Number of Days to Update: 60

Next Scheduled EDR Contact: 03/26/2012 Data Release Frequency: Quarterly

#### RADINFO: Radiation Information Database

The Radiation Information Database (RADINFO) contains information about facilities that are regulated by U.S. Environmental Protection Agency (EPA) regulations for radiation and radioactivity.

Date of Government Version: 01/11/2011 Date Data Arrived at EDR: 01/13/2011

Source: Environmental Protection Agency

Date Made Active in Reports: 02/16/2011

Telephone: 202-343-9775 Last EDR Contact: 01/12/2012

Number of Days to Update: 34

Next Scheduled EDR Contact: 04/23/2012 Data Release Frequency: Quarterly

#### FINDS: Facility Index System/Facility Registry System

Facility Index System. FINDS contains both facility information and 'pointers' to other sources that contain more detail. EDR includes the following FINDS databases in this report: PCS (Permit Compliance System), AIRS (Aerometric Information Retrieval System), DOCKET (Enforcement Docket used to manage and track information on civil judicial enforcement cases for all environmental statutes), FURS (Federal Underground Injection Control), C-DOCKET (Criminal Docket System used to track criminal enforcement actions for all environmental statutes), FFIS (Federal Facilities Information System), STATE (State Environmental Laws and Statutes), and PADS (PCB Activity Data System).

Date of Government Version: 08/02/2011 Date Data Arrived at EDR: 09/13/2011 Date Made Active in Reports: 01/10/2012

Number of Days to Update: 119

Source: EPA

Telephone: (415) 947-8000 Last EDR Contact: 12/13/2011

Next Scheduled EDR Contact: 03/26/2012 Data Release Frequency: Quarterly

#### RAATS: RCRA Administrative Action Tracking System

RCRA Administration Action Tracking System. RAATS contains records based on enforcement actions issued under RCRA pertaining to major violators and includes administrative and civil actions brought by the EPA. For administration actions after September 30, 1995, data entry in the RAATS database was discontinued. EPA will retain a copy of the database for historical records. It was necessary to terminate RAATS because a decrease in agency resources made it impossible to continue to update the information contained in the database.

Date of Government Version: 04/17/1995 Date Data Arrived at EDR: 07/03/1995 Date Made Active in Reports: 08/07/1995

Number of Days to Update: 35

Source: EPA Telephone: 202-564-4104

Last EDR Contact: 06/02/2008 Next Scheduled EDR Contact: 09/01/2008 Data Release Frequency: No Update Planned

#### BRS: Biennial Reporting System

The Biennial Reporting System is a national system administered by the EPA that collects data on the generation and management of hazardous waste. BRS captures detailed data from two groups: Large Quantity Generators (LQG) and Treatment, Storage, and Disposal Facilities.

Date of Government Version: 12/31/2009 Date Data Arrived at EDR: 03/01/2011 Date Made Active in Reports: 05/02/2011

Number of Days to Update: 62

Source: EPA/NTIS Telephone: 800-424-9346 Last EDR Contact: 02/27/2012

Next Scheduled EDR Contact: 06/11/2012 Data Release Frequency: Biennially

#### FEDERAL FACILITY: Federal Facility Site Information listing

A listing of National Priority List (NPL) and Base Realignment and Closure (BRAC) sites found in the Comprehensive Environmental Response, Compensation and Liability Information System (CERCLIS) Database where EPA Federal Facilities Restoration and Reuse Office is involved in cleanup activities.

Date of Government Version: 12/10/2010 Date Data Arrived at EDR: 01/11/2011 Date Made Active in Reports: 02/16/2011

Number of Days to Update: 36

Source: Environmental Protection Agency

Telephone: 703-603-8704 Last EDR Contact: 01/13/2012

Next Scheduled EDR Contact: 04/23/2012 Data Release Frequency: Varies

#### US HIST CDL: National Clandestine Laboratory Register

A listing of clandestine drug lab locations. The U.S. Department of Justice ("the Department") provides this web site as a public service. It contains addresses of some locations where law enforcement agencies reported they found chemicals or other items that indicated the presence of either clandestine drug laboratories or dumpsites. In most cases, the source of the entries is not the Department, and the Department has not verified the entry and does not guarantee its accuracy. Members of the public must verify the accuracy of all entries by, for example, contacting local law enforcement and local health departments.

Date of Government Version: 09/01/2007 Date Data Arrived at EDR: 11/19/2008 Date Made Active in Reports: 03/30/2009

Number of Days to Update: 131

Source: Drug Enforcement Administration

Telephone: 202-307-1000 Last EDR Contact: 03/23/2009

Next Scheduled EDR Contact: 06/22/2009 Data Release Frequency: No Update Planned

## PCB TRANSFORMER: PCB Transformer Registration Database

The database of PCB transformer registrations that includes all PCB registration submittals.

Date of Government Version: 02/01/2011 Date Data Arrived at EDR: 10/19/2011 Date Made Active in Reports: 01/10/2012

Number of Days to Update: 83

Source: Environmental Protection Agency

Telephone: 202-566-0517 Last EDR Contact: 02/03/2012

Next Scheduled EDR Contact: 05/14/2012

Data Release Frequency: Varies

COAL ASH DOE: Sleam-Electric Plan Operation Data

A listing of power plants that store ash in surface ponds.

Date of Government Version: 12/31/2005 Date Data Arrived at EDR: 08/07/2009 Date Made Active in Reports: 10/22/2009

Number of Days to Update: 76

Source: Department of Energy Telephone: 202-586-8719 Last EDR Contact: 01/18/2012

Next Scheduled EDR Contact: 04/30/2012 Data Release Frequency: Varies

FEMA UST: Underground Storage Tank Listing

A listing of all FEMA owned underground storage tanks.

Date of Government Version: 01/01/2010 Date Data Arrived at EDR: 02/16/2010 Date Made Active in Reports: 04/12/2010

Number of Days to Update: 55

Source: FEMA

Telephone: 202-646-5797 Last EDR Contact: 01/16/2012

Next Scheduled EDR Contact: 04/30/2012 Data Release Frequency: Varies

COAL ASH EPA: Coal Combustion Residues Surface Impoundments List

A listing of coal combustion residues surface impoundments with high hazard potential ratings.

Date of Government Version: 08/17/2010 Date Data Arrived at EDR: 01/03/2011 Date Made Active in Reports: 03/21/2011

Number of Days to Update: 77

Source: Environmental Protection Agency

Telephone: N/A

Last EDR Contact: 12/08/2011

Next Scheduled EDR Contact: 03/26/2012 Data Release Frequency: Varies

SCRD DRYCLEANERS: State Coalition for Remediation of Drycleaners Listing

The State Coalition for Remediation of Drycleaners was established in 1998, with support from the U.S. EPA Office of Superfund Remediation and Technology Innovation. It is comprised of representatives of states with established drycleaner remediation programs. Currently the member states are Alabama, Connecticut, Florida, Illinois, Kansas, Minnesota, Missouri, North Carolina, Oregon, South Carolina, Tennessee, Texas, and Wisconsin.

Date of Government Version: 03/07/2011 Date Data Arrived at EDR: 03/09/2011 Date Made Active in Reports: 05/02/2011

Number of Days to Update: 54

Source: Environmental Protection Agency

Telephone: 615-532-8599 Last EDR Contact: 02/06/2012

Next Scheduled EDR Contact: 05/07/2012 Data Release Frequency: Varies

#### STATE AND LOCAL RECORDS

HIST CAL-SITES: Calsites Database

The Calsites database contains potential or confirmed hazardous substance release properties. In 1996, California EPA reevaluated and significantly reduced the number of sites in the Calsites database. No longer updated by the state agency. It has been replaced by ENVIROSTOR.

Date of Government Version: 08/08/2005 Date Data Arrived at EDR: 08/03/2006 Date Made Active in Reports: 08/24/2006

Number of Days to Update: 21

Source: Department of Toxic Substance Control

Telephone: 916-323-3400 Last EDR Contact: 02/23/2009

Next Scheduled EDR Contact: 05/25/2009 Data Release Frequency: No Update Planned

CA BOND EXP. PLAN: Bond Expenditure Plan

Department of Health Services developed a site-specific expenditure plan as the basis for an appropriation of Hazardous Substance Cleanup Bond Act funds. It is not updated.

Date of Government Version: 01/01/1989 Date Data Arrived at EDR: 07/27/1994 Date Made Active in Reports: 08/02/1994

Number of Days to Update: 6

Source: Department of Health Services

Telephone: 916-255-2118 Last EDR Contact: 05/31/1994 Next Scheduled EDR Contact: N/A

Data Release Frequency: No Update Planned

#### SCH: School Property Evaluation Program

This category contains proposed and existing school sites that are being evaluated by DTSC for possible hazardous materials contamination. In some cases, these properties may be listed in the CalSites category depending on the level of threat to public health and safety or the environment they pose.

Date of Government Version: 02/07/2012 Date Data Arrived at EDR: 02/07/2012 Date Made Active in Reports: 02/22/2012

Number of Days to Update: 15

Source: Department of Toxic Substances Control

Telephone: 916-323-3400 Last EDR Contact: 02/07/2012

Next Scheduled EDR Contact: 05/21/2012 Data Release Frequency: Quarterly

#### TOXIC PITS: Toxic Pits Cleanup Act Sites

Toxic PITS Cleanup Act Sites. TOXIC PITS identifies sites suspected of containing hazardous substances where cleanup has not yet been completed.

Date of Government Version: 07/01/1995 Date Data Arrived at EDR: 08/30/1995 Date Made Active in Reports: 09/26/1995

Number of Days to Update: 27

Source: State Water Resources Control Board

Telephone: 916-227-4364 Last EDR Contact: 01/26/2009

Next Scheduled EDR Contact: 04/27/2009 Data Release Frequency: No Update Planned

#### SWF/LF (SWIS): Solid Waste Information System

Active, Closed and Inactive Landfills. SWF/LF records typically contain an inventory of solid waste disposal facilities or landfills. These may be active or inactive facilities or open dumps that failed to meet RCRA Section 4004 criteria for solid waste landfills or disposal sites.

Date of Government Version: 11/21/2011 Date Data Arrived at EDR: 11/22/2011 Date Made Active in Reports: 12/13/2011 Number of Days to Update: 21 Source: Department of Resources Recycling and Recovery

Telephone: 916-341-6320 Last EDR Contact: 02/20/2012

Next Scheduled EDR Contact: 06/04/2012 Data Release Frequency: Quarterly

#### WMUDS/SWAT: Waste Management Unit Database

Waste Management Unit Database System. WMUDS is used by the State Water Resources Control Board staff and the Regional Water Quality Control Boards for program tracking and inventory of waste management units. WMUDS is composed of the following databases: Facility Information, Scheduled Inspections Information, Waste Management Unit Information, SWAT Program Information, SWAT Report Summary Information, SWAT Report Summary Data, Chapter 15 (formerly Subchapter 15) Information, Chapter 15 Monitoring Parameters, TPCA Program Information, RCRA Program Information, Closure Information, and Interested Parties Information.

Date of Government Version: 04/01/2000 Date Data Arrived at EDR: 04/10/2000 Date Made Active in Reports: 05/10/2000

Number of Days to Update: 30

Source: State Water Resources Control Board

Telephone: 916-227-4448 Last EDR Contact: 02/13/2012

Next Scheduled EDR Contact: 05/28/2012 Data Release Frequency: No Update Planned

#### NPDES: NPDES Permits Listing

A listing of NPDES permits, including stormwater.

Date of Government Version: 11/21/2011 Date Data Arrived at EDR: 11/22/2011 Date Made Active in Reports: 12/13/2011

Number of Days to Update: 21

Source: State Water Resources Control Board

Telephone: 916-445-9379 Last EDR Contact: 02/20/2012

Next Scheduled EDR Contact: 06/04/2012 Data Release Frequency: Quarterly

## WDS: Waste Discharge System

Sites which have been issued waste discharge requirements.

Date of Government Version: 06/19/2007 Date Data Arrived at EDR: 06/20/2007 Date Made Active in Reports: 06/29/2007

Number of Days to Update: 9

Source: State Water Resources Control Board

Telephone: 916-341-5227 Last EDR Contact: 02/27/2012

Next Scheduled EDR Contact: 06/11/2012 Data Release Frequency: Quarterly

CORTESE: "Cortese" Hazardous Waste & Substances Sites List

The sites for the list are designated by the State Water Resource Control Board (LUST), the Integrated Waste Board (SWF/LS), and the Department of Toxic Substances Control (Cal-Sites). This listing is no longer updated by the state agency.

Date of Government Version: 01/03/2012 Date Data Arrived at EDR: 01/03/2012 Date Made Active in Reports: 01/19/2012

Number of Days to Update: 16

Source: CAL EPA/Office of Emergency Information

Telephone: 916-323-3400 Last EDR Contact: 01/03/2012

Next Scheduled EDR Contact: 04/16/2012 Data Release Frequency: Quarterly

HIST CORTESE: Hazardous Waste & Substance Site List

The sites for the list are designated by the State Water Resource Control Board [LUST], the Integrated Waste Board [SWF/LS], and the Department of Toxic Substances Control [CALSITES].

Date of Government Version: 04/01/2001 Date Data Arrived at EDR: 01/22/2009 Date Made Active in Reports: 04/08/2009

Number of Days to Update: 76

Source: Department of Toxic Substances Control

Telephone: 916-323-3400 Last EDR Contact: 01/22/2009 Next Scheduled EDR Contact: N/A

Data Release Frequency: No Update Planned

SWRCY: Recycler Database

A listing of recycling facilities in California.

Date of Government Version: 12/12/2011 Date Data Arrived at EDR: 12/19/2011 Date Made Active in Reports: 01/19/2012

Number of Days to Update: 31

Source: Department of Conservation Telephone: 916-323-3836

Last EDR Contact: 12/19/2011

Next Scheduled EDR Contact: 04/02/2012 Data Release Frequency: Quarterly

LUST: Geotracker's Leaking Underground Fuel Tank Report

Leaking Underground Storage Tank Incident Reports. LUST records contain an inventory of reported leaking underground storage tank incidents. Not all states maintain these records, and the information stored varies by state. For more information on a particular leaking underground storage tank sites, please contact the appropriate regulatory agency.

Date of Government Version: 01/20/2012 Date Data Arrived at EDR: 01/20/2012 Date Made Active in Reports: 02/21/2012

Number of Days to Update: 32

Source: State Water Resources Control Board Telephone: see region list

Last EDR Contact: 01/20/2012

Next Scheduled EDR Contact: 04/02/2012 Data Release Frequency: Quarterly

LUST REG 1: Active Toxic Site Investigation

Del Norte, Humboldt, Lake, Mendocino, Modoc, Siskiyou, Sonoma, Trinity counties. For more current information, please refer to the State Water Resources Control Board's LUST database.

Date of Government Version: 02/01/2001 Date Data Arrived at EDR: 02/28/2001 Date Made Active in Reports: 03/29/2001

Number of Days to Update: 29

Source: California Regional Water Quality Control Board North Coast (1)

Telephone: 707-570-3769 Last EDR Contact: 08/01/2011

Next Scheduled EDR Contact: 11/14/2011 Data Release Frequency: No Update Planned

LUST REG 2: Fuel Leak List

Leaking Underground Storage Tank locations. Alameda, Contra Costa, Marin, Napa, San Francisco, San Mateo, Santa Clara, Solano, Sonoma counties.

Date of Government Version: 09/30/2004 Date Data Arrived at EDR: 10/20/2004 Date Made Active in Reports: 11/19/2004

Number of Days to Update: 30

Source: California Regional Water Quality Control Board San Francisco Bay Region (2)

Telephone: 510-622-2433 Last EDR Contact: 09/19/2011

Next Scheduled EDR Contact: 01/02/2012 Data Release Frequency: Quarterly

LUST REG 3: Leaking Underground Storage Tank Database

Leaking Underground Storage Tank locations. Monterey, San Benito, San Luis Obispo, Santa Barbara, Santa Cruz counties.

Date of Government Version: 05/19/2003 Date Data Arrived at EDR: 05/19/2003 Date Made Active in Reports: 06/02/2003 Number of Days to Update: 14

Source: California Regional Water Quality Control Board Central Coast Region (3) Telephone: 805-542-4786 Last EDR Contact: 07/18/2011

Next Scheduled EDR Contact: 10/31/2011 Data Release Frequency: No Update Planned

LUST REG 9: Leaking Underground Storage Tank Report

Orange, Riverside, San Diego counties. For more current information, please refer to the State Water Resources Control Board's LUST database.

Date of Government Version: 03/01/2001 Date Data Arrived at EDR: 04/23/2001 Date Made Active in Reports: 05/21/2001 Number of Days to Update: 28

Source: California Regional Water Quality Control Board San Diego Region (9)

Telephone: 858-637-5595 Last EDR Contact: 09/26/2011

Next Scheduled EDR Contact: 01/09/2012 Data Release Frequency: No Update Planned

LUST REG 5: Leaking Underground Storage Tank Database

Leaking Underground Storage Tank locations. Alameda, Alpine, Amador, Butte, Colusa, Contra Costa, Calveras, El Dorado, Fresno, Glenn, Kern, Kings, Lake, Lassen, Madera, Mariposa, Merced, Modoc, Napa, Nevada, Placer, Plumas, Sacramento, San Joaquin, Shasta, Solano, Stanislaus, Sutter, Tehama, Tulare, Tuolumne, Yolo, Yuba counties.

Date of Government Version: 07/01/2008 Date Data Arrived at EDR: 07/22/2008 Date Made Active in Reports: 07/31/2008 Source: California Regional Water Quality Control Board Central Valley Region (5)

Telephone: 916-464-4834 Last EDR Contact: 07/01/2011

Number of Days to Update: 9

Next Scheduled EDR Contact: 10/17/2011 Data Release Frequency: Quarterly

LUST REG 6L: Leaking Underground Storage Tank Case Listing

For more current information, please refer to the State Water Resources Control Board's LUST database.

Date of Government Version: 09/09/2003 Date Data Arrived at EDR: 09/10/2003 Date Made Active in Reports: 10/07/2003 Source: California Regional Water Quality Control Board Lahontan Region (6)

Source: California Regional Water Quality Control Board Colorado River Basin Region (7)

Telephone: 530-542-5572 Last EDR Contact: 09/12/2011

Next Scheduled EDR Contact: 12/26/2011 Data Release Frequency: No Update Planned

LUST REG 6V: Leaking Underground Storage Tank Case Listing

Leaking Underground Storage Tank locations. Inyo, Kern, Los Angeles, Mono, San Bernardino counties.

Date of Government Version: 06/07/2005 Date Data Arrived at EDR: 06/07/2005

Source: California Regional Water Quality Control Board Victorville Branch Office (6) Telephone: 760-241-7365 Last EDR Contact: 09/12/2011

Date Made Active in Reports: 06/29/2005

Next Scheduled EDR Contact: 12/26/2011 Data Release Frequency: No Update Planned

Number of Days to Update: 22

Number of Days to Update: 27

LUST REG 7: Leaking Underground Storage Tank Case Listing

Leaking Underground Storage Tank locations. Imperial, Riverside, San Diego, Santa Barbara counties.

Date of Government Version: 02/26/2004 Date Data Arrived at EDR: 02/26/2004 Date Made Active in Reports: 03/24/2004

Telephone: 760-776-8943 Last EDR Contact: 08/01/2011

Next Scheduled EDR Contact: 11/14/2011

Number of Days to Update: 27

Data Release Frequency: No Update Planned

LUST REG 8: Leaking Underground Storage Tanks

California Regional Water Quality Control Board Santa Ana Region (8). For more current information, please refer to the State Water Resources Control Board's LUST database.

Date of Government Version: 02/14/2005 Date Data Arrived at EDR: 02/15/2005 Date Made Active in Reports: 03/28/2005

Number of Days to Update: 41

Source: California Regional Water Quality Control Board Santa Ana Region (8)

Telephone: 909-782-4496 Last EDR Contact: 08/15/2011

Next Scheduled EDR Contact: 11/28/2011 Data Release Frequency: Varies

LUST REG 4: Underground Storage Tank Leak List

Los Angeles, Ventura counties. For more current information, please refer to the State Water Resources Control

Board's LUST database.

Date of Government Version: 09/07/2004 Date Data Arrived at EDR: 09/07/2004 Date Made Active in Reports: 10/12/2004

Number of Days to Update: 35

Source: California Regional Water Quality Control Board Los Angeles Region (4)

Telephone: 213-576-6710 Last EDR Contact: 09/06/2011

Next Scheduled EDR Contact: 12/19/2011 Data Release Frequency: No Update Planned

CA FID UST: Facility Inventory Database

The Facility Inventory Database (FID) contains a historical listing of active and inactive underground storage tank locations from the State Water Resource Control Board. Refer to local/county source for current data.

Date of Government Version: 10/31/1994 Date Data Arrived at EDR: 09/05/1995 Date Made Active in Reports: 09/29/1995

Number of Days to Update: 24

Source: California Environmental Protection Agency

Telephone: 916-341-5851 Last EDR Contact: 12/28/1998 Next Scheduled EDR Contact: N/A

Data Release Frequency: No Update Planned

SLIC: Statewide SLIC Cases

The SLIC (Spills, Leaks, Investigations and Cleanup) program is designed to protect and restore water quality

from spills, leaks, and similar discharges.

Date of Government Version: 01/20/2012 Date Data Arrived at EDR: 01/20/2012 Date Made Active in Reports: 02/21/2012

Number of Days to Update: 32

Source: State Water Resources Control Board

Telephone: 866-480-1028 Last EDR Contact: 01/20/2012

Next Scheduled EDR Contact: 04/02/2012 Data Release Frequency: Varies

SLIC REG 1: Active Toxic Site Investigations

The SLIC (Spills, Leaks, Investigations and Cleanup) program is designed to protect and restore water quality

from spills, leaks, and similar discharges.

Date of Government Version: 04/03/2003 Date Data Arrived at EDR: 04/07/2003 Date Made Active in Reports: 04/25/2003

Number of Days to Update: 18

Source: California Regional Water Quality Control Board, North Coast Region (1)

Telephone: 707-576-2220 Last EDR Contact: 08/01/2011

Next Scheduled EDR Contact: 11/14/2011 Data Release Frequency: No Update Planned

SLIC REG 2: Spills, Leaks, Investigation & Cleanup Cost Recovery Listing

The SLIC (Spills, Leaks, Investigations and Cleanup) program is designed to protect and restore water quality

from spills, leaks, and similar discharges.

Date of Government Version: 09/30/2004 Date Data Arrived at EDR: 10/20/2004 Date Made Active in Reports: 11/19/2004

Number of Days to Update: 30

Source: Regional Water Quality Control Board San Francisco Bay Region (2)

Telephone: 510-286-0457 Last EDR Contact: 09/19/2011

Next Scheduled EDR Contact: 01/02/2012 Data Release Frequency: Quarterly

SLIC REG 3: Spills, Leaks, Investigation & Cleanup Cost Recovery Listing

The SLIC (Spills, Leaks, Investigations and Cleanup) program is designed to protect and restore water quality

from spills, leaks, and similar discharges.

Date of Government Version: 05/18/2006 Date Data Arrived at EDR: 05/18/2006 Date Made Active in Reports: 06/15/2006

Number of Days to Update: 28

Source: California Regional Water Quality Control Board Central Coast Region (3)

Telephone: 805-549-3147 Last EDR Contact: 07/18/2011

Next Scheduled EDR Contact: 10/31/2011 Data Release Frequency: Semi-Annually

SLIC REG 4: Spills, Leaks, Investigation & Cleanup Cost Recovery Listing

The SLIC (Spills, Leaks, Investigations and Cleanup) program is designed to protect and restore water quality

from spills, leaks, and similar discharges.

Date of Government Version: 11/17/2004 Date Data Arrived at EDR: 11/18/2004 Date Made Active in Reports: 01/04/2005

Number of Days to Update: 47

Source: Region Water Quality Control Board Los Angeles Region (4)

Telephone: 213-576-6600 Last EDR Contact: 07/01/2011

Next Scheduled EDR Contact: 10/17/2011

Data Release Frequency: Varies

SLIC REG 5: Spills, Leaks, Investigation & Cleanup Cost Recovery Listing

The SLIC (Spills, Leaks, Investigations and Cleanup) program is designed to protect and restore water quality

from spills, leaks, and similar discharges.

Date of Government Version: 04/01/2005 Date Data Arrived at EDR: 04/05/2005 Date Made Active in Reports: 04/21/2005

Number of Days to Update: 16

Source: Regional Water Quality Control Board Central Valley Region (5)

Telephone: 916-464-3291 Last EDR Contact: 09/12/2011

Next Scheduled EDR Contact: 12/26/2011 Data Release Frequency: Semi-Annually

SLIC REG 6V: Spills, Leaks, Investigation & Cleanup Cost Recovery Listing

The SLIC (Spills, Leaks, Investigations and Cleanup) program is designed to protect and restore water quality

from spills, leaks, and similar discharges.

Date of Government Version: 05/24/2005 Date Data Arrived at EDR: 05/25/2005 Date Made Active in Reports: 06/16/2005

Number of Days to Update: 22

Source: Regional Water Quality Control Board, Victorville Branch

Telephone: 619-241-6583 Last EDR Contact: 08/15/2011

Next Scheduled EDR Contact: 11/28/2011 Data Release Frequency: Semi-Annually

SLIC REG 6L: SLIC Sites

The SLIC (Spills, Leaks, Investigations and Cleanup) program is designed to protect and restore water quality

from spills, leaks, and similar discharges.

Date of Government Version: 09/07/2004 Date Data Arrived at EDR: 09/07/2004 Date Made Active in Reports: 10/12/2004

Number of Days to Update: 35

Source: California Regional Water Quality Control Board, Lahontan Region

Telephone: 530-542-5574 Last EDR Contact: 08/15/2011

Next Scheduled EDR Contact: 11/28/2011 Data Release Frequency: No Update Planned

SLIC REG 7: SLIC List

The SLIC (Spills, Leaks, Investigations and Cleanup) program is designed to protect and restore water quality

from spills, leaks, and similar discharges.

Date of Government Version: 11/24/2004 Date Data Arrived at EDR: 11/29/2004 Date Made Active in Reports: 01/04/2005

Number of Days to Update: 36

Source: California Regional Quality Control Board, Colorado River Basin Region

Telephone: 760-346-7491 Last EDR Contact: 08/01/2011

Next Scheduled EDR Contact: 11/14/2011 Data Release Frequency: No Update Planned

SLIC REG 8: Spills, Leaks, Investigation & Cleanup Cost Recovery Listing

The SLIC (Spills, Leaks, Investigations and Cleanup) program is designed to protect and restore water quality

from spills, leaks, and similar discharges.

Date of Government Version: 04/03/2008 Date Data Arrived at EDR: 04/03/2008 Date Made Active in Reports: 04/14/2008

Number of Days to Update: 11

Source: California Region Water Quality Control Board Santa Ana Region (8)

Telephone: 951-782-3298 Last EDR Contact: 09/12/2011

Next Scheduled EDR Contact: 12/26/2011 Data Release Frequency: Semi-Annually

SLIC REG 9: Spills, Leaks, Investigation & Cleanup Cost Recovery Listing

The SLIC (Spills, Leaks, Investigations and Cleanup) program is designed to protect and restore water quality

from spills, leaks, and similar discharges.

Date of Government Version: 09/10/2007 Date Data Arrived at EDR: 09/11/2007 Date Made Active in Reports: 09/28/2007

Number of Days to Update: 17

Source: California Regional Water Quality Control Board San Diego Region (9)

Telephone: 858-467-2980 Last EDR Contact: 08/08/2011

Next Scheduled EDR Contact: 11/21/2011 Data Release Frequency: Annually

UST: Active UST Facilities

Active UST facilities gathered from the local regulatory agencies

Date of Government Version: 01/20/2012 Date Data Arrived at EDR: 01/20/2012 Date Made Active in Reports: 02/22/2012

Number of Days to Update: 33

Source: SWRCB Telephone: 916-480-1028 Last EDR Contact: 01/20/2012

Next Scheduled EDR Contact: 04/02/2012 Data Release Frequency: Semi-Annually

UST MENDOCINO: Mendocino County UST Database

A listing of underground storage tank locations in Mendocino County.

Date of Government Version: 09/23/2009 Date Data Arrived at EDR: 09/23/2009 Date Made Active in Reports: 10/01/2009

Number of Days to Update: 8

Source: Department of Public Health Telephone: 707-463-4466 Last EDR Contact: 12/05/2012

Next Scheduled EDR Contact: 03/19/2012 Data Release Frequency: Annually

HIST UST: Hazardous Substance Storage Container Database

The Hazardous Substance Storage Container Database is a historical listing of UST sites. Refer to local/county source for current data.

Date of Government Version: 10/15/1990 Date Data Arrived at EDR: 01/25/1991 Date Made Active in Reports: 02/12/1991

Number of Days to Update: 18

Source: State Water Resources Control Board

Telephone: 916-341-5851 Last EDR Contact: 07/26/2001 Next Scheduled EDR Contact: N/A

Data Release Frequency: No Update Planned

LIENS: Environmental Liens Listing

A listing of property locations with environmental liens for California where DTSC is a lien holder.

Date of Government Version: 12/16/2011 Date Data Arrived at EDR: 12/16/2011 Date Made Active in Reports: 01/19/2012

Number of Days to Update: 34

Source: Department of Toxic Substances Control

Telephone: 916-323-3400 Last EDR Contact: 12/09/2011

Next Scheduled EDR Contact: 03/26/2012 Data Release Frequency: Varies

SWEEPS UST: SWEEPS UST Listing

Statewide Environmental Evaluation and Planning System. This underground storage tank listing was updated and maintained by a company contacted by the SWRCB in the early 1990's. The listing is no longer updated or maintained.

The local agency is the contact for more information on a site on the SWEEPS list.

Date of Government Version: 06/01/1994 Date Data Arrived at EDR: 07/07/2005 Date Made Active in Reports: 08/11/2005

Number of Days to Update: 35

Source: State Water Resources Control Board

Telephone: N/A

Last EDR Contact: 06/03/2005 Next Scheduled EDR Contact: N/A

Data Release Frequency: No Update Planned

CHMIRS: California Hazardous Material Incident Report System

California Hazardous Material Incident Reporting System. CHMIRS contains information on reported hazardous material

incidents (accidental releases or spills).

Date of Government Version: 12/31/2010 Date Data Arrived at EDR: 05/03/2011 Date Made Active in Reports: 06/15/2011

Number of Days to Update: 43

Source: Office of Emergency Services

Telephone: 916-845-8400 Last EDR Contact: 01/30/2012

Next Scheduled EDR Contact: 05/14/2012 Data Release Frequency: Varies

LDS: Land Disposal Sites Listing

The Land Disposal program regulates of waste discharge to land for treatment, storage and disposal in waste management

Date of Government Version: 01/20/2012 Date Data Arrived at EDR: 01/20/2012 Date Made Active in Reports: 02/21/2012

Number of Days to Update: 32

Source: State Water Quality Control Board

Telephone: 866-480-1028 Last EDR Contact: 01/20/2012

Next Scheduled EDR Contact: 04/02/2012 Data Release Frequency: Quarterly

AST: Aboveground Petroleum Storage Tank Facilities

Registered Aboveground Storage Tanks.

Date of Government Version: 08/01/2009 Date Data Arrived at EDR: 09/10/2009 Date Made Active in Reports: 10/01/2009

Number of Days to Update: 21

Source: State Water Resources Control Board

Telephone: 916-341-5712 Last EDR Contact: 01/23/2012

Next Scheduled EDR Contact: 04/23/2012 Data Release Frequency: Quarterly

MCS: Military Cleanup Sites Listing

The State Water Resources Control Board and nine Regional Water Quality Control Boards partner with the Department of Defense (DoD) through the Defense and State Memorandum of Agreement (DSMOA) to oversee the investigation and remediation of water quality issues at military facilities.

Date of Government Version: 01/20/2012 Date Data Arrived at EDR: 01/20/2012 Date Made Active in Reports: 02/21/2012

Number of Days to Update: 32

Source: State Water Resources Control Board

Telephone: 866-480-1028 Last EDR Contact: 01/20/2012

Next Scheduled EDR Contact: 04/02/2012 Data Release Frequency: Quarterly

NOTIFY 65: Proposition 65 Records

Listings of all Proposition 65 incidents reported to counties by the State Water Resources Control Board and the Regional Water Quality Control Board. This database is no longer updated by the reporting agency.

Date of Government Version: 10/21/1993 Date Data Arrived at EDR: 11/01/1993 Date Made Active in Reports: 11/19/1993

Number of Days to Update: 18

Source: State Water Resources Control Board

Telephone: 916-445-3846 Last EDR Contact: 12/20/2011

Next Scheduled EDR Contact: 04/09/2012 Data Release Frequency: No Update Planned

**DEED: Deed Restriction Listing** 

West of Devers Upgrade Project

Site Mitigation and Brownfields Reuse Program Facility Sites with Deed Restrictions & Hazardous Waste Management Program Facility Sites with Deed / Land Use Restriction. The DTSC Site Mitigation and Brownfields Reuse Program (SMBRP) list includes sites cleaned up under the program's oversight and generally does not include current or former hazardous waste facilities that required a hazardous waste facility permit. The list represents deed restrictions that are active. Some sites have multiple deed restrictions. The DTSC Hazardous Waste Management Program (HWMP) has developed a list of current or former hazardous waste facilities that have a recorded land use restriction at the local county recorder's office. The land use restrictions on this list were required by the DTSC HWMP as a result of the presence of hazardous substances that remain on site after the facility (or part of the facility) has been closed or cleaned up. The types of land use restriction include deed notice, deed restriction, or a land use restriction that binds current and future owners.

Date of Government Version: 12/12/2011 Date Data Arrived at EDR: 12/13/2011 Date Made Active in Reports: 01/19/2012

Number of Days to Update: 37

Source: Department of Toxic Substances Control

Telephone: 916-323-3400 Last EDR Contact: 12/13/2011

Next Scheduled EDR Contact: 03/26/2012 Data Release Frequency: Semi-Annually

#### VCP: Voluntary Cleanup Program Properties

Contains low threat level properties with either confirmed or unconfirmed releases and the project proponents have request that DTSC oversee investigation and/or cleanup activities and have agreed to provide coverage for DTSC's costs.

Date of Government Version: 02/07/2012 Date Data Arrived at EDR: 02/07/2012 Date Made Active in Reports: 02/22/2012

Number of Days to Update: 15

Source: Department of Toxic Substances Control

Telephone: 916-323-3400 Last EDR Contact: 02/07/2012

Next Scheduled EDR Contact: 05/21/2012 Data Release Frequency: Quarterly

#### DRYCLEANERS: Cleaner Facilities

A list of drycleaner related facilities that have EPA ID numbers. These are facilities with certain SIC codes: power laundries, family and commercial; garment pressing and cleaner's agents; linen supply; coin-operated laundries and cleaning; drycleaning plants, except rugs; carpet and upholster cleaning; industrial launderers; laundry and garment services.

Date of Government Version: 01/19/2012 Date Data Arrived at EDR: 01/19/2012 Date Made Active in Reports: 02/21/2012

Number of Days to Update: 33

Source: Department of Toxic Substance Control

Telephone: 916-327-4498 Last EDR Contact: 12/21/2011

Next Scheduled EDR Contact: 03/26/2012 Data Release Frequency: Annually

## WIP: Well Investigation Program Case List

Well Investigation Program case in the San Gabriel and San Fernando Valley area.

Date of Government Version: 07/03/2009 Date Data Arrived at EDR: 07/21/2009 Date Made Active in Reports: 08/03/2009

Number of Days to Update: 13

Source: Los Angeles Water Quality Control Board

Telephone: 213-576-6726 Last EDR Contact: 01/23/2012

Next Scheduled EDR Contact: 04/16/2012 Data Release Frequency: Varies

## **ENF: Enforcement Action Listing**

A listing of Water Board Enforcement Actions. Formal is everything except Oral/Verbal Communication, Notice of Violation, Expedited Payment Letter, and Staff Enforcement Letter.

Date of Government Version: 08/15/2011 Date Data Arrived at EDR: 08/23/2011 Date Made Active in Reports: 10/03/2011

Number of Days to Update: 41

Source: State Water Resoruces Control Board

Telephone: 916-445-9379 Last EDR Contact: 02/20/2012

Next Scheduled EDR Contact: 05/14/2012 Data Release Frequency: Varies

#### CDL: Clandestine Drug Labs

A listing of drug lab locations. Listing of a location in this database does not indicate that any illegal drug lab materials were or were not present there, and does not constitute a determination that the location either requires or does not require additional cleanup work.

Date of Government Version: 12/31/2011 Date Data Arrived at EDR: 02/14/2012 Date Made Active in Reports: 02/21/2012

Number of Days to Update: 7

Source: Department of Toxic Substances Control

Telephone: 916-255-6504 Last EDR Contact: 02/07/2012

Next Scheduled EDR Contact: 04/16/2012 Data Release Frequency: Varies

#### RESPONSE: State Response Sites

Identifies confirmed release sites where DTSC is involved in remediation, either in a lead or oversight capacity. These confirmed release sites are generally high-priority and high potential risk.

Date of Government Version: 02/07/2012 Date Data Arrived at EDR: 02/07/2012 Date Made Active in Reports: 02/22/2012

Number of Days to Update: 15

Source: Department of Toxic Substances Control

Telephone: 916-323-3400 Last EDR Contact: 02/07/2012

Next Scheduled EDR Contact: 05/21/2012 Data Release Frequency: Quarterly

#### HAZNET: Facility and Manifest Data

Facility and Manifest Data. The data is extracted from the copies of hazardous waste manifests received each year by the DTSC. The annual volume of manifests is typically 700,000 - 1,000,000 annually, representing approximately 350,000 - 500,000 shipments. Data are from the manifests submitted without correction, and therefore many contain some invalid values for data elements such as generator ID, TSD ID, waste category, and disposal method.

Date of Government Version: 12/31/2010 Date Data Arrived at EDR: 07/19/2011 Date Made Active in Reports: 08/16/2011

Number of Days to Update: 28

Source: California Environmental Protection Agency

Telephone: 916-255-1136 Last EDR Contact: 01/20/2012

Next Scheduled EDR Contact: 04/30/2012 Data Release Frequency: Annually

## EMI: Emissions Inventory Data

Toxics and criteria pollutant emissions data collected by the ARB and local air pollution agencies.

Date of Government Version: 12/31/2008 Date Data Arrived at EDR: 09/29/2010 Date Made Active in Reports: 10/18/2010

Number of Days to Update: 19

Source: California Air Resources Board

Telephone: 916-322-2990 Last EDR Contact: 12/30/2011

Next Scheduled EDR Contact: 04/09/2012 Data Release Frequency: Varies

# HAULERS: Registered Waste Tire Haulers Listing A listing of registered waste tire haulers.

Date of Government Version: 01/20/2012 Date Data Arrived at EDR: 01/24/2012 Date Made Active in Reports: 02/21/2012

Number of Days to Update: 28

Source: Integrated Waste Management Board

Telephone: 916-341-6422 Last EDR Contact: 02/20/2012

Next Scheduled EDR Contact: 06/04/2012 Data Release Frequency: Varies

## ENVIROSTOR: EnviroStor Database

The Department of Toxic Substances Control's (DTSC's) Site Mitigation and Brownfields Reuse Program's (SMBRP's) EnviroStor database identifies sites that have known contamination or sites for which there may be reasons to investigate further. The database includes the following site types: Federal Superfund sites (National Priorities List (NPL)); State Response, including Military Facilities and State Superfund; Voluntary Cleanup; and School sites. EnviroStor provides similar information to the information that was available in CalSites, and provides additional site information, including, but not limited to, identification of formerly-contaminated properties that have been released for reuse, properties where environmental deed restrictions have been recorded to prevent inappropriate land uses, and risk characterization information that is used to assess potential impacts to public health and the environment at contaminated sites.

Date of Government Version: 02/07/2012 Date Data Arrived at EDR: 02/07/2012 Date Made Active in Reports: 02/22/2012

Number of Days to Update: 15

Source: Department of Toxic Substances Control

Telephone: 916-323-3400 Last EDR Contact: 02/07/2012

Next Scheduled EDR Contact: 05/21/2012 Data Release Frequency: Quarterly

FINANCIAL ASSURANCE 1: Financial Assurance Information Listing

Financial Assurance information

Date of Government Version: 03/01/2007 Date Data Arrived at EDR: 06/01/2007 Date Made Active in Reports: 06/29/2007

Number of Days to Update: 28

Source: Department of Toxic Substances Control

Telephone: 916-255-3628 Last EDR Contact: 02/03/2012

Next Scheduled EDR Contact: 05/14/2012 Data Release Frequency: Varies

FINANCIAL ASSURANCE 2: Financial Assurance Information Listing

A listing of financial assurance information for solid waste facilities. Financial assurance is intended to ensure that resources are available to pay for the cost of closure, post-closure care, and corrective measures if the

owner or operator of a regulated facility is unable or unwilling to pay.

Date of Government Version: 11/29/2011 Date Data Arrived at EDR: 11/30/2011 Date Made Active in Reports: 12/13/2011

Number of Days to Update: 13

Source: California Integrated Waste Management Board

Telephone: 916-341-6066 Last EDR Contact: 02/20/2012

Next Scheduled EDR Contact: 06/04/2012

Data Release Frequency: Varies

HWP: EnviroStor Permitted Facilities Listing

Detailed information on permitted hazardous waste facilities and corrective action ("cleanups") tracked in EnviroStor.

Date of Government Version: 08/09/2010 Date Data Arrived at EDR: 08/11/2010 Date Made Active in Reports: 08/20/2010

Number of Days to Update: 9

Source: Department of Toxic Substances Control

Telephone: 916-323-3400 Last EDR Contact: 12/02/2011

Next Scheduled EDR Contact: 03/12/2012 Data Release Frequency: Quarterly

HWT: Registered Hazardous Waste Transporter Database

A listing of hazardous waste transporters. In California, unless specifically exempted, it is unlawful for any person to transport hazardous wastes unless the person holds a valid registration issued by DTSC. A hazardous waste transporter registration is valid for one year and is assigned a unique registration number.

Date of Government Version: 01/18/2012 Date Data Arrived at EDR: 01/18/2012 Date Made Active in Reports: 02/21/2012

Number of Days to Update: 34

Source: Department of Toxic Substances Control

Telephone: 916-440-7145 Last EDR Contact: 01/18/2012

Next Scheduled EDR Contact: 04/30/2012 Data Release Frequency: Quarterly

MWMP: Medical Waste Management Program Listing

The Medical Waste Management Program (MWMP) ensures the proper handling and disposal of medical waste by permitting and inspecting medical waste Offsite Treatment Facilities (PDF) and Transfer Stations (PDF) throughout the state. MWMP also oversees all Medical Waste Transporters.

Date of Government Version: 12/07/2011 Date Data Arrived at EDR: 12/15/2011 Date Made Active in Reports: 01/19/2012

Number of Days to Update: 35

Source: Department of Public Health Telephone: 916-558-1784 Last EDR Contact: 12/12/2011

Next Scheduled EDR Contact: 03/26/2012 Data Release Frequency: Varies

PROC: Certified Processors Database A listing of certified processors.

Date of Government Version: 12/12/2011 Date Data Arrived at EDR: 12/19/2011 Date Made Active in Reports: 01/19/2012

Number of Days to Update: 31

Source: Department of Conservation

Telephone: 916-323-3836 Last EDR Contact: 12/19/2011

Next Scheduled EDR Contact: 04/02/2012 Data Release Frequency: Quarterly

## TRIBAL RECORDS

INDIAN RESERV: Indian Reservations

This map layer portrays Indian administered lands of the United States that have any area equal to or greater

than 640 acres.

Date of Government Version: 12/31/2005
Date Data Arrived at EDR: 12/08/2006
Date Made Active in Reports: 01/11/2007

Number of Days to Update: 34

Source: USGS

Telephone: 202-208-3710 Last EDR Contact: 01/20/2012

Next Scheduled EDR Contact: 04/30/2012 Data Release Frequency: Semi-Annually

INDIAN ODI: Report on the Status of Open Dumps on Indian Lands

Location of open dumps on Indian land.

Date of Government Version: 12/31/1998 Date Data Arrived at EDR: 12/03/2007 Date Made Active in Reports: 01/24/2008

Number of Days to Update: 52

Source: Environmental Protection Agency

Telephone: 703-308-8245 Last EDR Contact: 02/06/2012

Next Scheduled EDR Contact: 05/21/2012

Data Release Frequency: Varies

INDIAN LUST R7: Leaking Underground Storage Tanks on Indian Land

LUSTs on Indian land in Iowa, Kansas, and Nebraska

Date of Government Version: 11/01/2011 Date Data Arrived at EDR: 11/21/2011 Date Made Active in Reports: 01/10/2012

Number of Days to Update: 50

Source: EPA Region 7 Telephone: 913-551-7003 Last EDR Contact: 01/30/2012

Next Scheduled EDR Contact: 05/14/2012 Data Release Frequency: Varies

INDIAN LUST R1: Leaking Underground Storage Tanks on Indian Land
A listing of leaking underground storage tank locations on Indian Land.

Date of Government Version: 10/01/2011 Date Data Arrived at EDR: 11/01/2011 Date Made Active in Reports: 11/11/2011

Number of Days to Update: 10

Source: EPA Region 1 Telephone: 617-918-1313 Last EDR Contact: 02/03/2012

Next Scheduled EDR Contact: 05/14/2012 Data Release Frequency: Varies

INDIAN LUST R9: Leaking Underground Storage Tanks on Indian Land LUSTs on Indian land in Arizona. California. New Mexico and Nevada

Date of Government Version: 12/05/2011 Date Data Arrived at EDR: 12/07/2011 Date Made Active in Reports: 01/10/2012

Number of Days to Update: 34

Source: Environmental Protection Agency

Telephone: 415-972-3372 Last EDR Contact: 01/30/2012

Next Scheduled EDR Contact: 05/14/2012 Data Release Frequency: Quarterly

INDIAN LUST R10: Leaking Underground Storage Tanks on Indian Land LUSTs on Indian land in Alaska, Idaho, Oregon and Washington.

Date of Government Version: 11/02/2011 Date Data Arrived at EDR: 11/04/2011 Date Made Active in Reports: 11/11/2011

Number of Days to Update: 7

Source: EPA Region 10 Telephone: 206-553-2857 Last EDR Contact: 01/30/2012

Next Scheduled EDR Contact: 05/14/2012 Data Release Frequency: Quarterly

INDIAN LUST R6: Leaking Underground Storage Tanks on Indian Land

LUSTs on Indian land in New Mexico and Oklahoma.

Date of Government Version: 09/12/2011 Date Data Arrived at EDR: 09/13/2011 Date Made Active in Reports: 11/11/2011

Number of Days to Update: 59

Source: EPA Region 6 Telephone: 214-665-6597 Last EDR Contact: 01/30/2012

Next Scheduled EDR Contact: 05/14/2012 Data Release Frequency: Varies

INDIAN LUST R4: Leaking Underground Storage Tanks on Indian Land LUSTs on Indian land in Florida, Mississippi and North Carolina.

Date of Government Version: 12/14/2011 Date Data Arrived at EDR: 12/15/2011 Date Made Active in Reports: 01/10/2012

Number of Days to Update: 26

Source: EPA Region 4 Telephone: 404-562-8677 Last EDR Contact: 01/30/2012

Next Scheduled EDR Contact: 05/14/2012 Data Release Frequency: Semi-Annually

INDIAN LUST R8: Leaking Underground Storage Tanks on Indian Land

LUSTs on Indian land in Colorado, Montana, North Dakota, South Dakota, Utah and Wyoming.

Date of Government Version: 08/18/2011 Date Data Arrived at EDR: 08/19/2011 Date Made Active in Reports: 09/13/2011

Number of Days to Update: 25

Source: EPA Region 8 Telephone: 303-312-6271 Last EDR Contact: 01/30/2012

Next Scheduled EDR Contact: 05/14/2012 Data Release Frequency: Quarterly

INDIAN UST R10: Underground Storage Tanks on Indian Land

The Indian Underground Storage Tank (UST) database provides information about underground storage tanks on Indian land in EPA Region 10 (Alaska, Idaho, Oregon, Washington, and Tribal Nations).

Date of Government Version: 11/02/2011 Date Data Arrived at EDR: 11/04/2011 Date Made Active in Reports: 11/11/2011

Number of Days to Update: 7

Source: EPA Region 10 Telephone: 206-553-2857 Last EDR Contact: 01/30/2012

Next Scheduled EDR Contact: 05/14/2012
Data Release Frequency: Quarterly

INDIAN UST R9: Underground Storage Tanks on Indian Land

The Indian Underground Storage Tank (UST) database provides information about underground storage tanks on Indian land in EPA Region 9 (Arizona, California, Hawaii, Nevada, the Pacific Islands, and Tribal Nations).

Date of Government Version: 11/28/2011 Date Data Arrived at EDR: 11/29/2011 Date Made Active in Reports: 01/10/2012

Number of Days to Update: 42

Source: EPA Region 9 Telephone: 415-972-3368 Last EDR Contact: 01/30/2012

Next Scheduled EDR Contact: 05/14/2012 Data Release Frequency: Quarterly

INDIAN UST R8: Underground Storage Tanks on Indian Land

The Indian Underground Storage Tank (UST) database provides information about underground storage tanks on Indian land in EPA Region 8 (Colorado, Montana, North Dakota, South Dakota, Utah, Wyoming and 27 Tribal Nations).

Date of Government Version: 08/18/2011 Date Data Arrived at EDR: 08/19/2011 Date Made Active in Reports: 09/13/2011

Number of Days to Update: 25

Source: EPA Region 8 Telephone: 303-312-6137 Last EDR Contact: 01/30/2012

Next Scheduled EDR Contact: 05/14/2012 Data Release Frequency: Quarterly

INDIAN UST R7: Underground Storage Tanks on Indian Land

The Indian Underground Storage Tank (UST) database provides information about underground storage tanks on Indian land in EPA Region 7 (Iowa, Kansas, Missouri, Nebraska, and 9 Tribal Nations).

Date of Government Version: 11/01/2011 Date Data Arrived at EDR: 11/21/2011 Date Made Active in Reports: 01/10/2012

Number of Days to Update: 50

Source: EPA Region 7 Telephone: 913-551-7003 Last EDR Contact: 01/30/2012

Next Scheduled EDR Contact: 05/14/2012 Data Release Frequency: Varies

INDIAN UST R6: Underground Storage Tanks on Indian Land

The Indian Underground Storage Tank (UST) database provides information about underground storage tanks on Indian land in EPA Region 6 (Louisiana, Arkansas, Oklahoma, New Mexico, Texas and 65 Tribes).

Date of Government Version: 05/10/2011 Date Data Arrived at EDR: 05/11/2011 Date Made Active in Reports: 06/14/2011

Number of Days to Update: 34

Source: EPA Region 6 Telephone: 214-665-7591 Last EDR Contact: 01/30/2012

Next Scheduled EDR Contact: 05/14/2012 Data Release Frequency: Semi-Annually

INDIAN UST R5: Underground Storage Tanks on Indian Land

The Indian Underground Storage Tank (UST) database provides information about underground storage tanks on Indian land in EPA Region 5 (Michigan, Minnesota and Wisconsin and Tribal Nations).

Date of Government Version: 07/01/2011 Date Data Arrived at EDR: 08/26/2011 Date Made Active in Reports: 09/13/2011

Number of Days to Update: 18

Source: EPA Region 5 Telephone: 312-886-6136 Last EDR Contact: 01/30/2012

Next Scheduled EDR Contact: 05/14/2012

Data Release Frequency: Varies

INDIAN UST R4: Underground Storage Tanks on Indian Land

The Indian Underground Storage Tank (UST) database provides information about underground storage tanks on Indian land in EPA Region 4 (Alabama, Florida, Georgia, Kentucky, Mississippi, North Carolina, South Carolina, Tennessee and Tribal Nations)

Date of Government Version: 12/14/2011 Date Data Arrived at EDR: 12/15/2011 Date Made Active in Reports: 01/10/2012

Number of Days to Update: 26

Source: EPA Region 4 Telephone: 404-562-9424 Last EDR Contact: 01/30/2012

Next Scheduled EDR Contact: 05/14/2012 Data Release Frequency: Semi-Annually

INDIAN UST R1: Underground Storage Tanks on Indian Land

The Indian Underground Storage Tank (UST) database provides information about underground storage tanks on Indian land in EPA Region 1 (Connecticut, Maine, Massachusetts, New Hampshire, Rhode Island, Vermont and ten Tribal Nations).

Date of Government Version: 10/01/2011 Date Data Arrived at EDR: 11/01/2011 Date Made Active in Reports: 11/11/2011

Number of Days to Update: 10

Source: EPA, Region 1 Telephone: 617-918-1313 Last EDR Contact: 02/03/2012

Next Scheduled EDR Contact: 05/14/2012 Data Release Frequency: Varies

INDIAN VCP R7: Voluntary Cleanup Priority Lisitng

A listing of voluntary cleanup priority sites located on Indian Land located in Region 7.

Date of Government Version: 03/20/2008 Date Data Arrived at EDR: 04/22/2008 Date Made Active in Reports: 05/19/2008 Number of Days to Update: 27 Source: EPA, Region 7 Telephone: 913-551-7365 Last EDR Contact: 04/20/2009

Next Scheduled EDR Contact: 07/20/2009 Data Release Frequency: Varies

INDIAN VCP R1: Voluntary Cleanup Priority Listing

A listing of voluntary cleanup priority sites located on Indian Land located in Region 1.

Date of Government Version: 08/04/2011 Date Data Arrived at EDR: 10/04/2011 Date Made Active in Reports: 11/11/2011

Number of Days to Update: 38

Source: EPA, Region 1 Telephone: 617-918-1102 Last EDR Contact: 01/06/2012

Next Scheduled EDR Contact: 04/16/2012 Data Release Frequency: Varies

#### **EDR PROPRIETARY RECORDS**

Manufactured Gas Plants: EDR Proprietary Manufactured Gas Plants

The EDR Proprietary Manufactured Gas Plant Database includes records of coal gas plants (manufactured gas plants) compiled by EDR's researchers. Manufactured gas sites were used in the United States from the 1800's to 1950's to produce a gas that could be distributed and used as fuel. These plants used whale oil, rosin, coal, or a mixture of coal, oil, and water that also produced a significant amount of waste. Many of the byproducts of the gas production, such as coal tar (oily waste containing volatile and non-volatile chemicals), sludges, oils and other compounds are potentially hazardous to human health and the environment. The byproduct from this process was frequently disposed of directly at the plant site and can remain or spread slowly, serving as a continuous source of soil and groundwater contamination.

Date of Government Version: N/A Date Data Arrived at EDR: N/A Date Made Active in Reports: N/A

Number of Days to Update: N/A

Source: EDR, Inc. Telephone: N/A Last EDR Contact: N/A

Next Scheduled EDR Contact: N/A

Data Release Frequency: No Update Planned

#### **COUNTY RECORDS**

#### ALAMEDA COUNTY:

#### **Contaminated Sites**

A listing of contaminated sites overseen by the Toxic Release Program (oil and groundwater contamination from chemical releases and spills) and the Leaking Underground Storage Tank Program (soil and ground water contamination from leaking petroleum USTs).

Date of Government Version: 01/12/2012 Date Data Arrived at EDR: 01/13/2012 Date Made Active in Reports: 02/21/2012

Number of Days to Update: 39

Source: Alameda County Environmental Health Services

Telephone: 510-567-6700 Last EDR Contact: 12/30/2011

Next Scheduled EDR Contact: 04/16/2012 Data Release Frequency: Semi-Annually

## **Underground Tanks**

Underground storage tank sites located in Alameda county.

Date of Government Version: 01/12/2012 Date Data Arrived at EDR: 01/13/2012 Date Made Active in Reports: 02/24/2012

Number of Days to Update: 42

Source: Alameda County Environmental Health Services

Telephone: 510-567-6700 Last EDR Contact: 12/30/2011

Next Scheduled EDR Contact: 04/16/2012 Data Release Frequency: Semi-Annually

## CONTRA COSTA COUNTY:

## Site List

List includes sites from the underground tank, hazardous waste generator and business plan/2185 programs.

Date of Government Version: 11/28/2011 Date Data Arrived at EDR: 11/29/2011 Date Made Active in Reports: 12/13/2011

Number of Days to Update: 14

Source: Contra Costa Health Services Department

Telephone: 925-646-2286 Last EDR Contact: 02/07/2012

Next Scheduled EDR Contact: 05/21/2012 Data Release Frequency: Semi-Annually

#### KERN COUNTY:

Underground Storage Tank Sites & Tank Listing Kern County Sites and Tanks Listing.

Date of Government Version: 08/31/2010 Date Data Arrived at EDR: 09/01/2010 Date Made Active in Reports: 09/30/2010

Number of Days to Update: 29

Source: Kern County Environment Health Services Department

Telephone: 661-862-8700 Last EDR Contact: 02/27/2012

Next Scheduled EDR Contact: 05/28/2012
Data Release Frequency: Quarterly

#### LOS ANGELES COUNTY:

#### San Gabriel Valley Areas of Concern

San Gabriel Valley areas where VOC contamination is at or above the MCL as designated by region 9 EPA office.

Date of Government Version: 03/30/2009 Date Data Arrived at EDR: 03/31/2009 Date Made Active in Reports: 10/23/2009

Number of Days to Update: 206

Source: EPA Region 9 Telephone: 415-972-3178 Last EDR Contact: 12/20/2011

Next Scheduled EDR Contact: 04/09/2012
Data Release Frequency: No Update Planned

#### HMS: Street Number List

Industrial Waste and Underground Storage Tank Sites.

Date of Government Version: 09/29/2011 Date Data Arrived at EDR: 12/15/2011 Date Made Active in Reports: 01/19/2012

Number of Days to Update: 35

Source: Department of Public Works Telephone: 626-458-3517 Last EDR Contact: 10/17/2011

Next Scheduled EDR Contact: 01/30/2012 Data Release Frequency: Semi-Annually

#### List of Solid Waste Facilities

Solid Waste Facilities in Los Angeles County.

Date of Government Version: 01/23/2012
Date Data Arrived at EDR: 01/24/2012
Date Made Active in Reports: 02/21/2012

Number of Days to Update: 28

Source: La County Department of Public Works

Telephone: 818-458-5185 Last EDR Contact: 01/24/2012

Next Scheduled EDR Contact: 05/07/2012 Data Release Frequency: Varies

## City of Los Angeles Landfills

Landfills owned and maintained by the City of Los Angeles.

Date of Government Version: 03/05/2009 Date Data Arrived at EDR: 03/10/2009 Date Made Active in Reports: 04/08/2009

Number of Days to Update: 29

Source: Engineering & Construction Division

Telephone: 213-473-7869 Last EDR Contact: 11/17/2011

Next Scheduled EDR Contact: 03/05/2012 Data Release Frequency: Varies

## Site Mitigation List

Industrial sites that have had some sort of spill or complaint.

Date of Government Version: 12/29/2011 Date Data Arrived at EDR: 02/02/2012 Date Made Active in Reports: 02/21/2012

Number of Days to Update: 19

Source: Community Health Services Telephone: 323-890-7806

Last EDR Contact: 01/23/2012 Next Scheduled EDR Contact: 05/07/2012 Data Release Frequency: Annually

## City of El Segundo Underground Storage Tank

Underground storage tank sites located in El Segundo city.

Date of Government Version: 01/23/2012 Date Data Arrived at EDR: 01/25/2012 Date Made Active in Reports: 02/22/2012

Number of Days to Update: 28

Source: City of El Segundo Fire Department

Telephone: 310-524-2236 Last EDR Contact: 01/23/2012

Next Scheduled EDR Contact: 04/06/2012 Data Release Frequency: Semi-Annually

City of Long Beach Underground Storage Tank

Underground storage tank sites located in the city of Long Beach.

Date of Government Version: 03/28/2003 Date Data Arrived at EDR: 10/23/2003 Date Made Active in Reports: 11/26/2003

Number of Days to Update: 34

Source: City of Long Beach Fire Department

Telephone: 562-570-2563 Last EDR Contact: 02/20/2012

Next Scheduled EDR Contact: 05/14/2012 Data Release Frequency: Annually

City of Torrance Underground Storage Tank

Underground storage tank sites located in the city of Torrance.

Date of Government Version: 01/16/2012 Date Data Arrived at EDR: 01/18/2012 Date Made Active in Reports: 02/22/2012

Number of Days to Update: 35

Source: City of Torrance Fire Department

Telephone: 310-618-2973

Last EDR Contact: 01/16/2012

Next Scheduled EDR Contact: 04/30/2012 Data Release Frequency: Semi-Annually

MARIN COUNTY:

Underground Storage Tank Sites

Currently permitted USTs in Marin County.

Date of Government Version: 01/13/2012 Date Data Arrived at EDR: 01/24/2012 Date Made Active in Reports: 02/22/2012

Number of Days to Update: 29

Source: Public Works Department Waste Management

Telephone: 415-499-6647 Last EDR Contact: 01/09/2012

Next Scheduled EDR Contact: 04/23/2012 Data Release Frequency: Semi-Annually

NAPA COUNTY:

Sites With Reported Contamination

A listing of leaking underground storage tank sites located in Napa county.

Date of Government Version: 12/05/2011 Date Data Arrived at EDR: 12/06/2011 Date Made Active in Reports: 02/07/2012

Number of Days to Update: 63

Source: Napa County Department of Environmental Management

Telephone: 707-253-4269 Last EDR Contact: 12/05/2011

Next Scheduled EDR Contact: 03/19/2012 Data Release Frequency: No Update Planned

Closed and Operating Underground Storage Tank Sites

Underground storage tank sites located in Napa county.

Date of Government Version: 01/15/2008 Date Data Arrived at EDR: 01/16/2008 Date Made Active in Reports: 02/08/2008

Number of Days to Update: 23

Source: Napa County Department of Environmental Management

Telephone: 707-253-4269 Last EDR Contact: 12/05/2012

Next Scheduled EDR Contact: 03/19/2012 Data Release Frequency: No Update Planned

ORANGE COUNTY:

List of Industrial Site Cleanups

Petroleum and non-petroleum spills.

Date of Government Version: 02/01/2012 Date Data Arrived at EDR: 02/17/2012 Date Made Active in Reports: 02/21/2012

Number of Days to Update: 4

Source: Health Care Agency Telephone: 714-834-3446 Last EDR Contact: 02/13/2012

Next Scheduled EDR Contact: 05/28/2012 Data Release Frequency: Annually

List of Underground Storage Tank Cleanups

Orange County Underground Storage Tank Cleanups (LUST).

Date of Government Version: 02/01/2012 Date Data Arrived at EDR: 02/17/2012 Date Made Active in Reports: 02/21/2012

Number of Days to Update: 4

Source: Health Care Agency Telephone: 714-834-3446 Last EDR Contact: 02/13/2012

Next Scheduled EDR Contact: 05/28/2012 Data Release Frequency: Quarterly

List of Underground Storage Tank Facilities

Orange County Underground Storage Tank Facilities (UST).

Date of Government Version: 11/02/2011 Date Data Arrived at EDR: 11/18/2011 Date Made Active in Reports: 12/14/2011

Number of Days to Update: 26

Source: Health Care Agency Telephone: 714-834-3446 Last EDR Contact: 02/13/2012

Next Scheduled EDR Contact: 05/28/2012 Data Release Frequency: Quarterly

## PLACER COUNTY:

Master List of Facilities

List includes aboveground tanks, underground tanks and cleanup sites.

Date of Government Version: 12/12/2011 Date Data Arrived at EDR: 12/13/2011 Date Made Active in Reports: 01/19/2012

Number of Days to Update: 37

Source: Placer County Health and Human Services

Telephone: 530-889-7312 Last EDR Contact: 12/09/2011

Next Scheduled EDR Contact: 03/26/2012 Data Release Frequency: Semi-Annually

## RIVERSIDE COUNTY:

Listing of Underground Tank Cleanup Sites

Riverside County Underground Storage Tank Cleanup Sites (LUST).

Date of Government Version: 01/18/2012 Date Data Arrived at EDR: 01/26/2012 Date Made Active in Reports: 02/21/2012

Number of Days to Update: 26

Source: Department of Environmental Health

Telephone: 951-358-5055 Last EDR Contact: 12/21/2011

Next Scheduled EDR Contact: 04/09/2012 Data Release Frequency: Quarterly

Underground Storage Tank Tank List

Underground storage tank sites located in Riverside county.

Date of Government Version: 01/18/2012 Date Data Arrived at EDR: 01/26/2012 Date Made Active in Reports: 02/24/2012

Number of Days to Update: 29

Source: Department of Environmental Health

Telephone: 951-358-5055 Last EDR Contact: 12/21/2011

Next Scheduled EDR Contact: 04/26/2012 Data Release Frequency: Quarterly

SACRAMENTO COUNTY:

October 2013

Toxic Site Clean-Up List

List of sites where unauthorized releases of potentially hazardous materials have occurred.

Date of Government Version: 08/02/2011 Date Data Arrived at EDR: 10/12/2011 Date Made Active in Reports: 11/08/2011

Number of Days to Update: 27

Source: Sacramento County Environmental Management

Telephone: 916-875-8406 Last EDR Contact: 01/13/2012

Next Scheduled EDR Contact: 04/23/2012 Data Release Frequency: Quarterly

Master Hazardous Materials Facility List

Any business that has hazardous materials on site - hazardous material storage sites, underground storage tanks, waste generators.

Date of Government Version: 08/02/2011 Date Data Arrived at EDR: 10/14/2011 Date Made Active in Reports: 11/08/2011

Number of Days to Update: 25

Source: Sacramento County Environmental Management

Telephone: 916-875-8406 Last EDR Contact: 01/13/2012

Next Scheduled EDR Contact: 04/23/2012 Data Release Frequency: Quarterly

#### SAN BERNARDINO COUNTY:

#### Hazardous Material Permits

This listing includes underground storage tanks, medical waste handlers/generators, hazardous materials handlers, hazardous waste generators, and waste oil generators/handlers.

Date of Government Version: 11/30/2011 Date Data Arrived at EDR: 12/01/2011 Date Made Active in Reports: 12/16/2011 Number of Days to Update: 15

Source: San Bernardino County Fire Department Hazardous Materials Division

Telephone: 909-387-3041 Last EDR Contact: 02/13/2012

Next Scheduled EDR Contact: 05/28/2012 Data Release Frequency: Quarterly

## SAN DIEGO COUNTY:

## Hazardous Materials Management Division Database

The database includes: HE58 - This report contains the business name, site address, business phone number, establishment 'H' permit number, type of permit, and the business status. HE17 - In addition to providing the same information provided in the HE58 listing, HE17 provides inspection dates, violations received by the establishment, hazardous waste generated, the quantity, method of storage, treatment/disposal of waste and the hauler, and information on underground storage tanks. Unauthorized Release List - Includes a summary of environmental contamination cases in San Diego County (underground tank cases, non-tank cases, groundwater contamination, and soil contamination are included.)

Date of Government Version: 09/09/2010 Date Data Arrived at EDR: 09/15/2010 Date Made Active in Reports: 09/29/2010

Number of Days to Update: 14

Source: Hazardous Materials Management Division

Telephone: 619-338-2268 Last EDR Contact: 12/16/2011

Next Scheduled EDR Contact: 03/26/2012 Data Release Frequency: Quarterly

#### Solid Waste Facilities

San Diego County Solid Waste Facilities.

Date of Government Version: 10/31/2011 Date Data Arrived at EDR: 11/04/2011 Date Made Active in Reports: 12/13/2011

Number of Days to Update: 39

Source: Department of Health Services

Telephone: 619-338-2209 Last EDR Contact: 01/30/2012

Next Scheduled EDR Contact: 05/14/2012 Data Release Frequency: Varies

#### **Environmental Case Listing**

The listing contains all underground tank release cases and projects pertaining to properties contaminated with hazardous substances that are actively under review by the Site Assessment and Mitigation Program.

Date of Government Version: 03/23/2010 Date Data Arrived at EDR: 06/15/2010 Date Made Active in Reports: 07/09/2010

Number of Days to Update: 24

Source: San Diego County Department of Environmental Health

Telephone: 619-338-2371 Last EDR Contact: 12/12/2011

Next Scheduled EDR Contact: 03/26/2012 Data Release Frequency: No Update Planned

#### SAN FRANCISCO COUNTY:

#### Local Oversite Facilities

A listing of leaking underground storage tank sites located in San Francisco county.

Date of Government Version: 09/19/2008 Date Data Arrived at EDR: 09/19/2008 Date Made Active in Reports: 09/29/2008

Number of Days to Update: 10

Source: Department Of Public Health San Francisco County

Telephone: 415-252-3920 Last EDR Contact: 02/13/2012

Next Scheduled EDR Contact: 05/28/2012 Data Release Frequency: Quarterly

#### **Underground Storage Tank Information**

Underground storage tank sites located in San Francisco county.

Date of Government Version: 11/29/2010 Date Data Arrived at EDR: 03/10/2011 Date Made Active in Reports: 03/15/2011

Number of Days to Update: 5

Source: Department of Public Health Telephone: 415-252-3920 Last EDR Contact: 02/13/2012

Next Scheduled EDR Contact: 05/28/2012 Data Release Frequency: Quarterly

#### SAN JOAQUIN COUNTY:

## San Joaquin Co. UST

A listing of underground storage tank locations in San Joaquin county.

Date of Government Version: 01/18/2012
Date Data Arrived at EDR: 01/18/2012

Date Made Active in Reports: 02/22/2012

Number of Days to Update: 35

Source: Environmental Health Department

Telephone: N/A

Last EDR Contact: 01/09/2012

Next Scheduled EDR Contact: 04/09/2012 Data Release Frequency: Semi-Annually

## SAN MATEO COUNTY:

#### **Business Inventory**

List includes Hazardous Materials Business Plan, hazardous waste generators, and underground storage tanks.

Date of Government Version: 01/17/2012 Date Data Arrived at EDR: 01/17/2012 Date Made Active in Reports: 02/21/2012

Number of Days to Update: 35

Source: San Mateo County Environmental Health Services Division

Telephone: 650-363-1921 Last EDR Contact: 12/14/2011

Next Scheduled EDR Contact: 04/02/2012 Data Release Frequency: Annually

#### Fuel Leak List

A listing of leaking underground storage tank sites located in San Mateo county.

Date of Government Version: 12/15/2011 Date Data Arrived at EDR: 12/15/2011 Date Made Active in Reports: 01/19/2012

Number of Days to Update: 35

Source: San Mateo County Environmental Health Services Division

Telephone: 650-363-1921 Last EDR Contact: 12/14/2011

Next Scheduled EDR Contact: 04/02/2012 Data Release Frequency: Semi-Annually

## SANTA CLARA COUNTY:

#### HIST LUST - Fuel Leak Site Activity Report

A listing of open and closed leaking underground storage tanks. This listing is no longer updated by the county. Leaking underground storage tanks are now handled by the Department of Environmental Health.

Date of Government Version: 03/29/2005 Date Data Arrived at EDR: 03/30/2005 Date Made Active in Reports: 04/21/2005

Number of Days to Update: 22

Source: Santa Clara Valley Water District

Telephone: 408-265-2600 Last EDR Contact: 03/23/2009

Next Scheduled EDR Contact: 06/22/2009 Data Release Frequency: No Update Planned

#### LOP Listing

A listing of leaking underground storage tanks located in Santa Clara county.

Date of Government Version: 12/05/2011 Date Data Arrived at EDR: 12/09/2011 Date Made Active in Reports: 01/19/2012

Number of Days to Update: 41

Source: Department of Environmental Health

Telephone: 408-918-3417 Last EDR Contact: 12/05/2011

Next Scheduled EDR Contact: 03/19/2012 Data Release Frequency: Annually

#### Hazardous Material Facilities

Hazardous material facilities, including underground storage tank sites.

Date of Government Version: 02/16/2012 Date Data Arrived at EDR: 02/17/2012 Date Made Active in Reports: 02/21/2012

Number of Days to Update: 4

Source: City of San Jose Fire Department

Telephone: 408-535-7694 Last EDR Contact: 02/13/2012

Next Scheduled EDR Contact: 05/28/2012 Data Release Frequency: Annually

#### SOLANO COUNTY:

#### Leaking Underground Storage Tanks

A listing of leaking underground storage tank sites located in Solano county.

Date of Government Version: 12/19/2011 Date Data Arrived at EDR: 01/06/2012 Date Made Active in Reports: 01/27/2012

Number of Days to Update: 21

Source: Solano County Department of Environmental Management

Telephone: 707-784-6770 Last EDR Contact: 01/03/2012

Next Scheduled EDR Contact: 04/02/2012 Data Release Frequency: Quarterly

## Underground Storage Tanks

Underground storage tank sites located in Solano county.

Date of Government Version: 12/19/2011 Date Data Arrived at EDR: 01/17/2012 Date Made Active in Reports: 02/24/2012

Number of Days to Update: 38

Source: Solano County Department of Environmental Management

Telephone: 707-784-6770 Last EDR Contact: 01/03/2012

Next Scheduled EDR Contact: 04/02/2012 Data Release Frequency: Quarterly

## SONOMA COUNTY:

#### Leaking Underground Storage Tank Sites

A listing of leaking underground storage tank sites located in Sonoma county.

Date of Government Version: 04/05/2011 Date Data Arrived at EDR: 04/06/2011 Date Made Active in Reports: 05/12/2011

Number of Days to Update: 36

Source: Department of Health Services Telephone: 707-565-6565

Last EDR Contact: 12/27/2011

Next Scheduled EDR Contact: 04/16/2012 Data Release Frequency: Quarterly

#### SUTTER COUNTY:

#### **Underground Storage Tanks**

Underground storage tank sites located in Sutter county.

Date of Government Version: 12/12/2011 Date Data Arrived at EDR: 12/13/2011 Date Made Active in Reports: 01/17/2012

Number of Days to Update: 35

Source: Sutter County Department of Agriculture

Telephone: 530-822-7500 Last EDR Contact: 12/09/2011

Next Scheduled EDR Contact: 03/26/2012 Data Release Frequency: Semi-Annually

#### **VENTURA COUNTY:**

Business Plan, Hazardous Waste Producers, and Operating Underground Tanks

The BWT list indicates by site address whether the Environmental Health Division has Business Plan (B), Waste Producer (W), and/or Underground Tank (T) information.

Date of Government Version: 10/27/2011 Date Data Arrived at EDR: 11/23/2011 Date Made Active in Reports: 12/13/2011

Number of Days to Update: 20

Source: Ventura County Environmental Health Division

Telephone: 805-654-2813 Last EDR Contact: 02/20/2012

Next Scheduled EDR Contact: 06/04/2012 Data Release Frequency: Quarterly

#### Inventory of Illegal Abandoned and Inactive Sites

Ventura County Inventory of Closed, Illegal Abandoned, and Inactive Sites.

Date of Government Version: 12/01/2011 Date Data Arrived at EDR: 12/01/2011 Date Made Active in Reports: 01/19/2012

Number of Days to Update: 49

Source: Environmental Health Division Telephone: 805-654-2813 Last EDR Contact: 01/09/2012

Next Scheduled EDR Contact: 04/23/2012 Data Release Frequency: Annually

#### Listing of Underground Tank Cleanup Sites

Ventura County Underground Storage Tank Cleanup Sites (LUST).

Date of Government Version: 05/29/2008 Date Data Arrived at EDR: 06/24/2008 Date Made Active in Reports: 07/31/2008

Number of Days to Update: 37

Source: Environmental Health Division

Telephone: 805-654-2813 Last EDR Contact: 02/20/2012

Next Scheduled EDR Contact: 06/04/2012 Data Release Frequency: Quarterly

## Medical Waste Program List

To protect public health and safety and the environment from potential exposure to disease causing agents, the Environmental Health Division Medical Waste Program regulates the generation, handling, storage, treatment and disposal of medical waste throughout the County.

Date of Government Version: 12/27/2011 Date Data Arrived at EDR: 02/03/2012 Date Made Active in Reports: 02/21/2012

Number of Days to Update: 18

Source: Ventura County Resource Management Agency

Telephone: 805-654-2813 Last EDR Contact: 01/30/2012

Next Scheduled EDR Contact: 05/14/2012 Data Release Frequency: Quarterly

## Underground Tank Closed Sites List

Ventura County Operating Underground Storage Tank Sites (UST)/Underground Tank Closed Sites List.

Date of Government Version: 12/01/2011 Date Data Arrived at EDR: 12/19/2011 Date Made Active in Reports: 01/17/2012

Number of Days to Update: 29

Source: Environmental Health Division

Telephone: 805-654-2813 Last EDR Contact: 12/19/2011

Next Scheduled EDR Contact: 04/02/2012 Data Release Frequency: Quarterly

YOLO COUNTY:

Underground Storage Tank Comprehensive Facility Report
Underground storage tank sites located in Yolo county.

Date of Government Version: 12/28/2011 Date Data Arrived at EDR: 01/06/2012 Date Made Active in Reports: 01/17/2012

Number of Days to Update: 11

Source: Yolo County Department of Health

Telephone: 530-666-8646 Last EDR Contact: 12/21/2011

Next Scheduled EDR Contact: 04/09/2012 Data Release Frequency: Annually

#### OTHER DATABASE(S)

Depending on the geographic area covered by this report, the data provided in these specialty databases may or may not be complete. For example, the existence of wetlands information data in a specific report does not mean that all wetlands in the area covered by the report are included. Moreover, the absence of any reported wetlands information does not necessarily mean that wetlands do not exist in the area covered by the report.

CT MANIFEST: Hazardous Waste Manifest Data

Facility and manifest data. Manifest is a document that lists and tracks hazardous waste from the generator through transporters to a tsd facility.

Date of Government Version: 11/21/2011 Date Data Arrived at EDR: 11/22/2011 Date Made Active in Reports: 12/22/2011

Number of Days to Update: 30

Source: Department of Environmental Protection

Telephone: 860-424-3375 Last EDR Contact: 02/20/2012

Next Scheduled EDR Contact: 06/04/2012 Data Release Frequency: Annually

NJ MANIFEST: Manifest Information
Hazardous waste manifest information.

Date of Government Version: 12/31/2010 Date Data Arrived at EDR: 07/20/2011 Date Made Active in Reports: 08/11/2011

Number of Days to Update: 22

Source: Department of Environmental Protection

Telephone: N/A

Last EDR Contact: 01/20/2012

Next Scheduled EDR Contact: 04/30/2012 Data Release Frequency: Annually

NY MANIFEST: Facility and Manifest Data

Manifest is a document that lists and tracks hazardous waste from the generator through transporters to a TSD facility.

Date of Government Version: 11/01/2011 Date Data Arrived at EDR: 11/08/2011 Date Made Active in Reports: 12/22/2011

Number of Days to Update: 44

Source: Department of Environmental Conservation

Telephone: 518-402-8651 Last EDR Contact: 02/09/2012

Next Scheduled EDR Contact: 05/21/2012 Data Release Frequency: Annually

PA MANIFEST: Manifest Information
Hazardous waste manifest information.

Date of Government Version: 12/31/2008 Date Data Arrived at EDR: 12/01/2009 Date Made Active in Reports: 12/14/2009

Number of Days to Update: 13

Source: Department of Environmental Protection

Telephone: 717-783-8990 Last EDR Contact: 01/23/2012

Next Scheduled EDR Contact: 05/07/2012 Data Release Frequency: Annually

RI MANIFEST: Manifest information

Hazardous waste manifest information

Date of Government Version: 12/31/2010 Date Data Arrived at EDR: 06/24/2011 Date Made Active in Reports: 06/30/2011

Number of Days to Update: 6

Source: Department of Environmental Management

Telephone: 401-222-2797 Last EDR Contact: 02/27/2012

Next Scheduled EDR Contact: 06/11/2012 Data Release Frequency: Annually

WI MANIFEST: Manifest Information

Hazardous waste manifest information.

Date of Government Version: 12/31/2010 Date Data Arrived at EDR: 08/19/2011 Date Made Active in Reports: 09/15/2011

Number of Days to Update: 27

Source: Department of Natural Resources

Telephone: N/A

Last EDR Contact: 12/19/2011

Next Scheduled EDR Contact: 04/02/2012 Data Release Frequency: Annually

Oil/Gas Pipelines: This data was obtained by EDR from the USGS in 1994. It is referred to by USGS as GeoData Digital Line Graphs from 1:100,000-Scale Maps. It was extracted from the transportation category including some oil, but primarily gas pipelines.

Sensitive Receptors: There are individuals deemed sensitive receptors due to their fragile immune systems and special sensitivity to environmental discharges. These sensitive receptors typically include the elderly, the sick, and children. While the location of all sensitive receptors cannot be determined, EDR indicates those buildings and facilities - schools, daycares, hospitals, medical centers, and nursing homes - where individuals who are sensitive receptors are likely to be located.

#### AHA Hospitals:

Source: American Hospital Association, Inc.

Telephone: 312-280-5991

The database includes a listing of hospitals based on the American Hospital Association's annual survey of hospitals.

Medical Centers: Provider of Services Listing Source: Centers for Medicare & Medicaid Services

Telephone: 410-786-3000

A listing of hospitals with Medicare provider number, produced by Centers of Medicare & Medicaid Services,

a federal agency within the U.S. Department of Health and Human Services.

#### **Nursing Homes**

Source: National Institutes of Health

Telephone: 301-594-6248

Information on Medicare and Medicaid certified nursing homes in the United States.

## Public Schools

Source: National Center for Education Statistics

Telephone: 202-502-7300

The National Center for Education Statistics' primary database on elementary

and secondary public education in the United States. It is a comprehensive, annual, national statistical database of all public elementary and secondary schools and school districts, which contains data that are comparable across all states.

Private Schools

Source: National Center for Education Statistics

Telephone: 202-502-7300

The National Center for Education Statistics' primary database on private school locations in the United States.

Daycare Centers: Licensed Facilities Source: Department of Social Services

Telephone: 916-657-4041

Flood Zone Data: This data, available in select counties across the country, was obtained by EDR in 2003 & 2011 from the Federal Emergency Management Agency (FEMA). Data depicts 100-year and 500-year flood zones as defined by FEMA.

NWI: National Wetlands Inventory. This data, available in select counties across the country, was obtained by EDR in 2002 and 2005 from the U.S. Fish and Wildlife Service.

## STREET AND ADDRESS INFORMATION

© 2010 Tele Atlas North America, Inc. All rights reserved. This material is proprietary and the subject of copyright protection and other intellectual property rights owned by or licensed to Tele Atlas North America, Inc. The use of this material is subject to the terms of a license agreement. You will be held liable for any unauthorized copying or disclosure of this material.

## **SCE/West of Devers**

Riverside, CA Banning, CA 92220

Inquiry Number: 3614227.1s

May 22, 2013

# The EDR Radius Map™ Report



440 Wheelers Farms Road Milford, CT 06461 Toll Free: 800.352.0050 www.edrnet.com

FORM-NULL-ASH

## TABLE OF CONTENTS

SECTION	PAGE
Executive Summary	ES1
Overview Map.	2
Detail Map.	3
Map Findings Summary.	4
Map Findings.	. 8
Orphan Summary	. 14
Government Records Searched/Data Currency Tracking.	GR-1
GEOCHECK ADDENDUM	

**GeoCheck - Not Requested** 

Thank you for your business.

Please contact EDR at 1-800-352-0050 with any questions or comments.

#### **Disclaimer - Copyright and Trademark Notice**

This Report contains certain information obtained from a variety of public and other sources reasonably available to Environmental Data Resources, Inc. It cannot be concluded from this Report that coverage information for the target and surrounding properties does not exist from other sources. NO WARRANTY EXPRESSED OR IMPLIED, IS MADE WHATSOEVER IN CONNECTION WITH THIS REPORT. ENVIRONMENTAL DATA RESOURCES, INC. SPECIFICALLY DISCLAIMS THE MAKING OF ANY SUCH WARRANTIES, INCLUDING WITHOUT LIMITATION, MERCHANTABILITY OR FITNESS FOR A PARTICULAR USE OR PURPOSE. ALL RISK IS ASSUMED BY THE USER. IN NO EVENT SHALL ENVIRONMENTAL DATA RESOURCES, INC. BE LIABLE TO ANYONE, WHETHER ARISING OUT OF ERRORS OR OMISSIONS, NEGLIGENCE, ACCIDENT OR ANY OTHER CAUSE, FOR ANY LOSS OF DAMAGE, INCLUDING, WITHOUT LIMITATION, SPECIAL, INCIDENTAL, CONSEQUENTIAL, OR EXEMPLARY DAMAGES. ANY LIABILITY ON THE PART OF ENVIRONMENTAL DATA RESOURCES, INC. IS STRICTLY LIMITED TO A REFUND OF THE AMOUNT PAID FOR THIS REPORT. Purchaser accepts this Report "AS IS". Any analyses, estimates, ratings, environmental risk levels or risk codes provided in this Report are provided for illustrative purposes only, and are not intended to provide, nor should they be interpreted as providing any facts regarding, or prediction or forecast of, any environmental risk for any property. Only a Phase I Environmental Site Assessment performed by an environmental professional can provide information regarding the environmental risk for any property. Additionally, the information provided in this Report is not to be construed as legal advice.

Copyright 2013 by Environmental Data Resources, Inc. All rights reserved. Reproduction in any media or format, in whole or in part, of any report or map of Environmental Data Resources, Inc., or its affiliates, is prohibited without prior written permission.

EDR and its logos (including Sanborn and Sanborn Map) are trademarks of Environmental Data Resources, Inc. or its affiliates. All other trademarks used herein are the property of their respective owners.

A search of available environmental records was conducted by Environmental Data Resources, Inc (EDR). The report was designed to assist parties seeking to meet the search requirements of EPA's Standards and Practices for All Appropriate Inquiries (40 CFR Part 312), the ASTM Standard Practice for Environmental Site Assessments (E 1527-05) or custom requirements developed for the evaluation of environmental risk associated with a parcel of real estate.

#### TARGET PROPERTY INFORMATION

#### **ADDRESS**

RIVERSIDE, CA BANNING, CA 92220

## **COORDINATES**

Latitude (North): 33.9351000 - 33° 56' 6.36" Longitude (West): 116.8454000 - 116° 50' 43.44"

Universal Tranverse Mercator: Zone 11 UTM X (Meters): 514288.2 UTM Y (Meters): 3754776.5

Elevation: 2230 ft. above sea level

#### USGS TOPOGRAPHIC MAP ASSOCIATED WITH TARGET PROPERTY

Target Property Map: 33116-H7 CABAZON, CA

Most Recent Revision: 1988

## **AERIAL PHOTOGRAPHY IN THIS REPORT**

Photo Year: 2012 Source: USDA

## TARGET PROPERTY SEARCH RESULTS

The target property was not listed in any of the databases searched by EDR.

## **DATABASES WITH NO MAPPED SITES**

No mapped sites were found in EDR's search of available ("reasonably ascertainable ") government records either on the target property or within the search radius around the target property for the following databases:

## STANDARD ENVIRONMENTAL RECORDS

Federal NPL site list	
NPL	National Priority List

Federal CERCLIS list

CERCLIS\_\_\_\_\_\_Comprehensive Environmental Response, Compensation, and Liability Information System

FEDERAL FACILITY..... Federal Facility Site Information listing

Federal CERCLIS NFRAP site List

CERC-NFRAP...... CERCLIS No Further Remedial Action Planned

Federal RCRA CORRACTS facilities list

CORRACTS\_\_\_\_\_Corrective Action Report

Federal RCRA non-CORRACTS TSD facilities list

RCRA-TSDF..... RCRA - Treatment, Storage and Disposal

Federal RCRA generators list

RCRA-LQG..... RCRA - Large Quantity Generators

RCRA-CESQG...... RCRA - Conditionally Exempt Small Quantity Generator

Federal institutional controls / engineering controls registries

US ENG CONTROLS...... Engineering Controls Sites List
US INST CONTROL...... Sites with Institutional Controls
LUCIS....... Land Use Control Information System

Federal ERNS list

ERNS..... Emergency Response Notification System

State- and tribal - equivalent NPL

RESPONSE..... State Response Sites

State and tribal landfill and/or solid waste disposal site lists

SWF/LF..... Solid Waste Information System

State and tribal leaking storage tank lists

State and tribal registered storage tank lists

AST...... Aboveground Petroleum Storage Tank Facilities

#### State and tribal voluntary cleanup sites

#### ADDITIONAL ENVIRONMENTAL RECORDS

## Local Brownfield lists

US BROWNFIELDS..... A Listing of Brownfields Sites

#### Local Lists of Landfill / Solid Waste Disposal Sites

ODI..... Open Dump Inventory

DEBRIS REGION 9..... Torres Martinez Reservation Illegal Dump Site Locations

WMUDS/SWAT...... Waste Management Unit Database

SWRCY...... Recycler Database

HAULERS...... Registered Waste Tire Haulers Listing

INDIAN ODI...... Report on the Status of Open Dumps on Indian Lands

## Local Lists of Hazardous waste / Contaminated Sites

SCH..... School Property Evaluation Program

US HIST CDL..... National Clandestine Laboratory Register

## Local Lists of Registered Storage Tanks

CA FID UST..... Facility Inventory Database

HIST UST..... Hazardous Substance Storage Container Database

SWEEPS UST...... SWEEPS UST Listing

## Local Land Records

LIENS 2...... CERCLA Lien Information
LIENS..... Environmental Liens Listing
DEED..... Deed Restriction Listing

## Records of Emergency Release Reports

HMIRS...... Hazardous Materials Information Reporting System CHMIRS..... California Hazardous Material Incident Report System

LDS\_\_\_\_\_\_ Land Disposal Sites Listing
MCS\_\_\_\_\_ Military Cleanup Sites Listing
SPILLS 90\_\_\_\_\_ SPILLS 90 data from FirstSearch

#### Other Ascertainable Records

RCRA NonGen / NLR...... RCRA - Non Generators

DOT OPS..... Incident and Accident Data DOD...... Department of Defense Sites FUDS..... Formerly Used Defense Sites

CONSENT..... Superfund (CERCLA) Consent Decrees

ROD..... Records Of Decision UMTRA..... Uranium Mill Tailings Sites US MINES..... Mines Master Index File

TRIS...... Toxic Chemical Release Inventory System

TSCA..... Toxic Substances Control Act

Act)/TSCA (Toxic Substances Control Act)

HIST FTTS..... FIFRA/TSCA Tracking System Administrative Case Listing

SSTS..... Section 7 Tracking Systems

ICIS..... Integrated Compliance Information System

PADS...... PCB Activity Database System MLTS..... Material Licensing Tracking System RADINFO...... Radiation Information Database

RMP..... Risk Management Plans CA BOND EXP. PLAN..... Bond Expenditure Plan UIC Listing

NPDES Permits Listing

Cortese Waste & Substances Sites List

HIST CORTESE..... Hazardous Waste & Substance Site List

CUPA Listings..... CUPA Resources List DRYCLEANERS..... Cleaner Facilities

WIP..... Well Investigation Program Case List

ENF..... Enforcement Action Listing HAZNET..... Facility and Manifest Data EMI..... Emissions Inventory Data

SCRD DRYCLEANERS...... State Coalition for Remediation of Drycleaners Listing

COAL ASH DOE Steam-Electric Plant Operation Data
COAL ASH EPA Coal Combustion Residues Surface Impoundments List HWT...... Registered Hazardous Waste Transporter Database

HWP..... EnviroStor Permitted Facilities Listing Financial Assurance Information Listing

LEAD SMELTERS..... Lead Smelter Sites

2020 COR ACTION........... 2020 Corrective Action Program List

US AIRS...... Aerometric Information Retrieval System Facility Subsystem

PRP...... Potentially Responsible Parties WDS...... Waste Discharge System EPA WATCH LIST..... EPA WATCH LIST

US FIN ASSUR\_\_\_\_\_ Financial Assurance Information

PCB TRANSFORMER...... PCB Transformer Registration Database

PROC..... Certified Processors Database

MWMP..... Medical Waste Management Program Listing

#### **EDR HIGH RISK HISTORICAL RECORDS**

## **EDR Exclusive Records**

EDR MGP..... EDR Proprietary Manufactured Gas Plants EDR US Hist Cleaners..... EDR Exclusive Historic Dry Cleaners

## SURROUNDING SITES: SEARCH RESULTS

Surrounding sites were identified in the following databases.

Elevations have been determined from the USGS Digital Elevation Model and should be evaluated on a relative (not an absolute) basis. Relative elevation information between sites of close proximity should be field verified. Sites with an elevation equal to or higher than the target property have been differentiated below from sites with an elevation lower than the target property. Page numbers and map identification numbers refer to the EDR Radius Map report where detailed

data on individual sites can be reviewed.

Sites listed in **bold italics** are in multiple databases.

Unmappable (orphan) sites are not considered in the foregoing analysis.

## STANDARD ENVIRONMENTAL RECORDS

## Federal RCRA generators list

RCRA-SQG: RCRAInfo is EPA's comprehensive information system, providing access to data supporting the Resource Conservation and Recovery Act (RCRA) of 1976 and the Hazardous and Solid Waste Amendments (HSWA) of 1984. The database includes selective information on sites which generate, transport, store, treat and/or dispose of hazardous waste as defined by the Resource Conservation and Recovery Act (RCRA). Small quantity generators (SQGs) generate between 100 kg and 1,000 kg of hazardous waste per month.

A review of the RCRA-SQG list, as provided by EDR, and dated 02/12/2013 has revealed that there is 1 RCRA-SQG site within approximately 0.25 miles of the target property.

Lower Elevation	Address	Direction / Distance	Map ID	Page
CHEVRON STATION NO 207497	48320 SEMINOLE	E 0 - 1/8 (0.082 mi.)	A2	8

## State- and tribal - equivalent CERCLIS

ENVIROSTOR: The Department of Toxic Substances Control's (DTSC's) Site Mitigation and Brownfields Reuse Program's (SMBRP's) EnviroStor database identifies sites that have known contamination or sites for which there may be reasons to investigate further. The database includes the following site types: Federal Superfund sites (National Priorities List (NPL)); State Response, including Military Facilities and State Superfund; Voluntary Cleanup; and School sites. EnviroStor provides similar information to the information that was available in CalSites, and provides additional site information, including, but not limited to, identification of formerly-contaminated properties that have been released for reuse, properties where environmental deed restrictions have been recorded to prevent inappropriate land uses, and risk characterization information that is used to assess potential impacts to public health and the environment at contaminated sites.

A review of the ENVIROSTOR list, as provided by EDR, and dated 03/13/2013 has revealed that there is 1 ENVIROSTOR site within approximately 1 mile of the target property.

Equal/Higher Elevation	Address	Direction / Distance	Map ID	Page
BANNING AIRPORT	200 S HATHAWAY ST	SW 1/2 - 1 (0.844 mi.)	5	10
Status: Inactive - Needs Evaluation				

## State and tribal registered storage tank lists

UST: The Underground Storage Tank database contains registered USTs. USTs are regulated under Subtitle I of the Resource Conservation and Recovery Act (RCRA). The data come from the State Water Resources Control Board's Hazardous Substance Storage Container Database.

A review of the UST list, as provided by EDR, and dated 03/18/2013 has revealed that there is 1 UST site within approximately 0.25 miles of the target property.

Lower Elevation	Address	Direction / Distance	Map ID	Page
CHEVRON STATIONS #1886/207497	48320 SEMINOLE DR	E 0 - 1/8 (0.082 mi.)	A3	10

#### ADDITIONAL ENVIRONMENTAL RECORDS

#### Other Ascertainable Records

Notify 65: Listings of all Proposition 65 incidents reported to counties by the State Water Resources Control Board and the Regional Water Quality Control Board. This database is no longer updated by the reporting agency.

A review of the Notify 65 list, as provided by EDR, and dated 10/21/1993 has revealed that there is 1 Notify 65 site within approximately 1 mile of the target property.

Equal/Higher Elevation	Address	Direction / Distance	Map ID	Page
BANNING FACILITY	1990 N. HARGRAVE	WNW 1/2 - 1 (0.774 mi.)	4	10

INDIAN RESERV: This map layer portrays Indian administered lands of the United States that have any area equal to or greater than 640 acres.

A review of the INDIAN RESERV list, as provided by EDR, and dated 12/31/2005 has revealed that there is 1 INDIAN RESERV site within approximately 1 mile of the target property.

Equal/Higher Elevation	Address	Direction / Distance	Map ID	Page
MORONGO INDIAN RESERVATION		0 - 1/8 (0.000 mi.)	0	8

## **EDR HIGH RISK HISTORICAL RECORDS**

## **EDR Exclusive Records**

EDR US Hist Auto Stat: EDR has searched selected national collections of business directories and has collected listings of potential gas station/filling station/service station sites that were available to EDR researchers. EDR's review was limited to those categories of sources that might, in EDR's opinion, include gas station/filling station/service station establishments. The categories reviewed included, but were not limited to gas, gas station, gasoline station, filling station, auto, automobile repair, auto service station, service station, etc. This database falls within a category of information EDR classifies as "High Risk"

Historical Records", or HRHR. EDR's HRHR effort presents unique and sometimes proprietary data about past sites and operations that typically create environmental concerns, but may not show up in current government records searches.

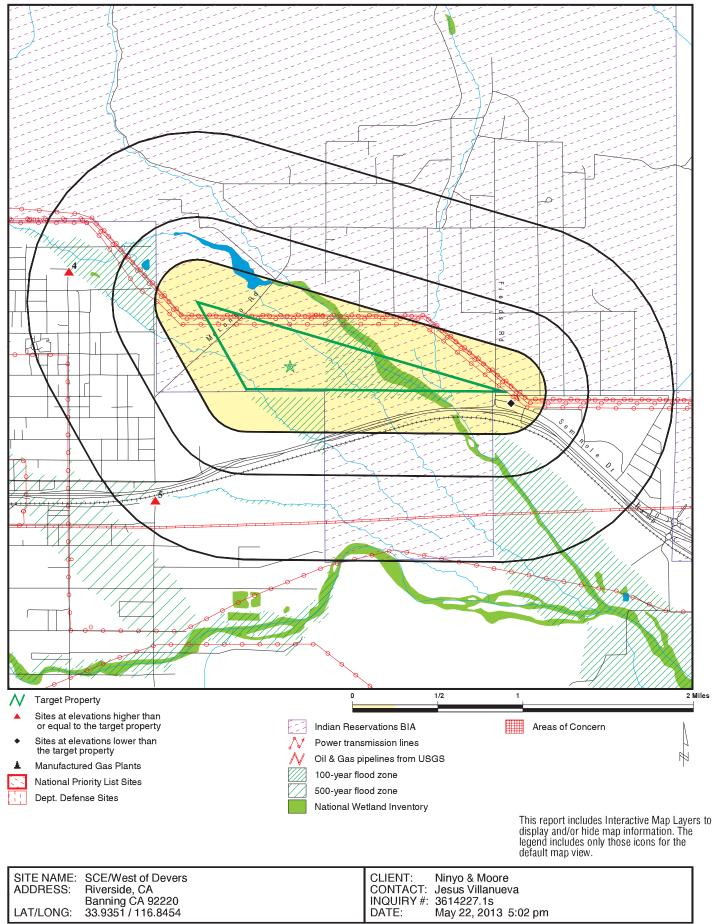
A review of the EDR US Hist Auto Stat list, as provided by EDR, has revealed that there is 1 EDR US Hist Auto Stat site within approximately 0.25 miles of the target property.

Lower Elevation	Address	<b>Direction / Distance</b>	Map ID	Page
Not reported	48320 SEMINOLE DR	E 0 - 1/8 (0.082 mi.)	A1	8

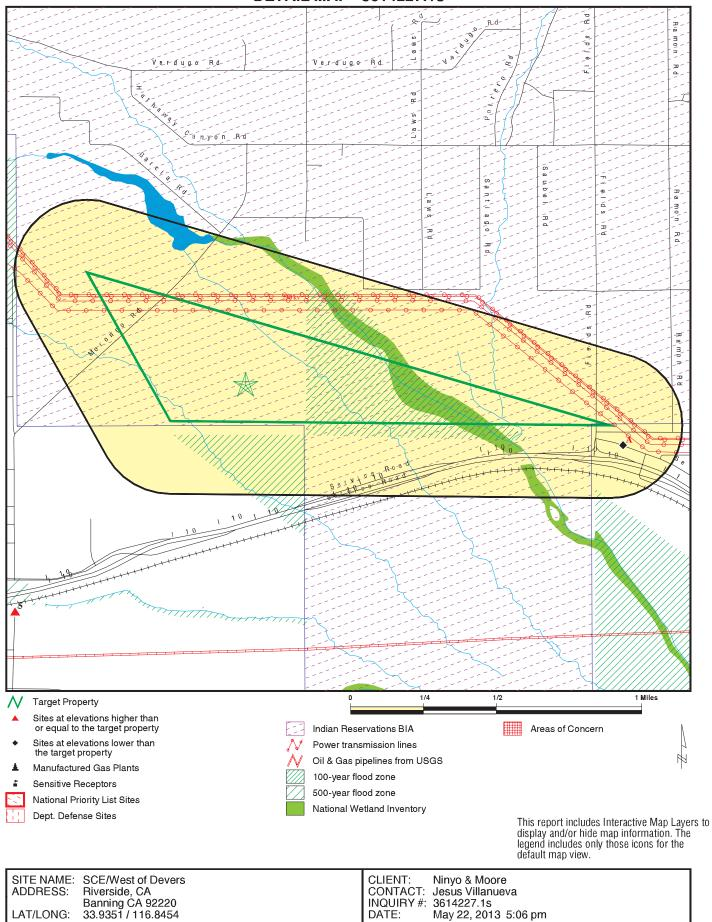
Due to poor or inadequate address information, the following sites were not mapped. Count: 7 records.

Site Name	Database(s)
DPV2 DCR DEVERS TO TOWER 2213	NPDES
DPV2 DV DEVERS TO TOWER 1092	NPDES
AT&T RANGER MICROWAVE STATION	SWEEPS UST
MORONGO LAB WASTE	CERC-NFRAP
CALTRANS BANNING MAINTENANCE STATI	SWF/LF
WEST COAST AGGREGATES, INC.	US MINES
HANSON AGGREGATES WEST, INC.	US MINES

## **OVERVIEW MAP - 3614227.1s**



## **DETAIL MAP - 3614227.1s**



Copyright © 2013 EDR, Inc. © 2010 Tele Atlas Rel. 07/2009.

# **MAP FINDINGS SUMMARY**

Database	Search Distance (Miles)	Target Property	< 1/8	1/8 - 1/4	1/4 - 1/2	1/2 - 1	> 1	Total Plotted
STANDARD ENVIRONMEN	TAL RECORDS							
Federal NPL site list								
NPL Proposed NPL NPL LIENS	1.000 1.000 TP		0 0 NR	0 0 NR	0 0 NR	0 0 NR	NR NR NR	0 0 0
Federal Delisted NPL si	te list							
Delisted NPL	1.000		0	0	0	0	NR	0
Federal CERCLIS list								
CERCLIS FEDERAL FACILITY	0.500 0.500		0 0	0 0	0 0	NR NR	NR NR	0 0
Federal CERCLIS NFRA	P site List							
CERC-NFRAP	0.500		0	0	0	NR	NR	0
Federal RCRA CORRAC	TS facilities li	st						
CORRACTS	1.000		0	0	0	0	NR	0
Federal RCRA non-COR	RACTS TSD f	acilities list						
RCRA-TSDF	0.500		0	0	0	NR	NR	0
Federal RCRA generato	rs list							
RCRA-LQG RCRA-SQG RCRA-CESQG	0.250 0.250 0.250		0 1 0	0 0 0	NR NR NR	NR NR NR	NR NR NR	0 1 0
Federal institutional cor engineering controls re								
US ENG CONTROLS US INST CONTROL LUCIS	0.500 0.500 0.500		0 0 0	0 0 0	0 0 0	NR NR NR	NR NR NR	0 0 0
Federal ERNS list								
ERNS	TP		NR	NR	NR	NR	NR	0
State- and tribal - equiva	alent NPL							
RESPONSE	1.000		0	0	0	0	NR	0
State- and tribal - equiva	alent CERCLIS	3						
ENVIROSTOR	1.000		0	0	0	1	NR	1
State and tribal landfill a solid waste disposal site								
SWF/LF	0.500		0	0	0	NR	NR	0
State and tribal leaking	storage tank l	ists						
LUST	0.500		0	0	0	NR	NR	0

# **MAP FINDINGS SUMMARY**

Database	Search Distance (Miles)	Target Property	< 1/8	1/8 - 1/4	1/4 - 1/2	1/2 - 1	> 1	Total Plotted
SLIC INDIAN LUST	0.500 0.500		0	0 0	0 0	NR NR	NR NR	0 0
State and tribal register	ed storage tal	nk lists						
UST AST INDIAN UST FEMA UST	0.250 0.250 0.250 0.250		1 0 0 0	0 0 0	NR NR NR NR	NR NR NR NR	NR NR NR NR	1 0 0 0
State and tribal volunta	ry cleanup sit	es						
VCP INDIAN VCP	0.500 0.500		0 0	0 0	0 0	NR NR	NR NR	0 0
ADDITIONAL ENVIRONME	NTAL RECORD	<u>s</u>						
Local Brownfield lists		_						
US BROWNFIELDS	0.500		0	0	0	NR	NR	0
Local Lists of Landfill / Waste Disposal Sites			-	-	·			-
ODI DEBRIS REGION 9 WMUDS/SWAT SWRCY HAULERS INDIAN ODI	0.500 0.500 0.500 0.500 TP 0.500		0 0 0 0 NR 0	0 0 0 0 NR 0	0 0 0 0 NR 0	NR NR NR NR NR	NR NR NR NR NR NR	0 0 0 0 0
Local Lists of Hazardou Contaminated Sites	ıs waste /							
US CDL HIST Cal-Sites SCH Toxic Pits CDL US HIST CDL	TP 1.000 0.250 1.000 TP TP		NR 0 0 0 NR NR	NR 0 0 0 NR NR	NR 0 NR 0 NR NR	NR 0 NR 0 NR NR	NR NR NR NR NR NR	0 0 0 0 0
Local Lists of Registere	ed Storage Tai	nks						
CA FID UST HIST UST SWEEPS UST	0.250 0.250 0.250		0 0 0	0 0 0	NR NR NR	NR NR NR	NR NR NR	0 0 0
Local Land Records								
LIENS 2 LIENS DEED	TP TP 0.500		NR NR 0	NR NR 0	NR NR 0	NR NR NR	NR NR NR	0 0 0
Records of Emergency	Release Repo	orts						
HMIRS CHMIRS LDS	TP TP TP		NR NR NR	NR NR NR	NR NR NR	NR NR NR	NR NR NR	0 0 0

# **MAP FINDINGS SUMMARY**

Database	Search Distance (Miles)	Target Property	< 1/8	1/8 - 1/4	1/4 - 1/2	1/2 - 1	<u>&gt; 1</u>	Total Plotted
MCS SPILLS 90	TP TP		NR NR	NR NR	NR NR	NR NR	NR NR	0 0
Other Ascertainable Rec	cords							
RCRA NonGen / NLR	0.250		0	0	NR	NR	NR	0
DOT OPS	TP		NR	NR	NR	NR	NR	0
DOD	1.000		0	0	0	0	NR	0
FUDS	1.000		0	0	0	0	NR	0
CONSENT ROD	1.000 1.000		0 0	0 0	0 0	0 0	NR NR	0 0
UMTRA	0.500		0	0	0	NR	NR	0
US MINES	0.250		0	ő	NŘ	NR	NR	0
TRIS	TP		NR	NR	NR	NR	NR	Ō
TSCA	TP		NR	NR	NR	NR	NR	0
FTTS	TP		NR	NR	NR	NR	NR	0
HIST FTTS	TP		NR	NR	NR	NR	NR	0
SSTS	TP		NR	NR	NR	NR	NR	0
ICIS	TP TP		NR	NR	NR	NR	NR	0
PADS MLTS	TP		NR NR	NR NR	NR NR	NR NR	NR NR	0 0
RADINFO	TP		NR	NR	NR	NR	NR	0
FINDS	TP		NR	NR	NR	NR	NR	0
RAATS	TP		NR	NR	NR	NR	NR	Ö
RMP	TP		NR	NR	NR	NR	NR	0
CA BOND EXP. PLAN	1.000		0	0	0	0	NR	0
UIC	TP		NR	NR	NR	NR	NR	0
NPDES	TP		NR	NR	NR	NR	NR	0
Cortese	0.500		0	0	0 0	NR	NR	0
HIST CORTESE CUPA Listings	0.500 0.250		0 0	0 0	NR	NR NR	NR NR	0 0
Notify 65	1.000		0	0	0	1	NR	1
DRYCLEANERS	0.250		0	Ö	NR	NR	NR	0
WIP	0.250		Ö	Ö	NR	NR	NR	Ō
ENF	TP		NR	NR	NR	NR	NR	0
HAZNET	TP		NR	NR	NR	NR	NR	0
EMI	TP		NR	NR	NR	NR	NR	0
INDIAN RESERV	1.000		1	0	0	0	NR	1
SCRD DRYCLEANERS	0.500		0	0 ND	0 ND	NR	NR	0
COAL ASH DOE COAL ASH EPA	TP 0.500		NR 0	NR 0	NR 0	NR NR	NR NR	0 0
HWT	0.250		0	0	NR	NR	NR	0
HWP	1.000		Ö	Ö	0	0	NR	Ö
Financial Assurance	TP		NR	NR	NR	NR	NR	0
LEAD SMELTERS	TP		NR	NR	NR	NR	NR	0
2020 COR ACTION	0.250		0	0	NR	NR	NR	0
US AIRS	TP		NR	NR	NR	NR	NR	0
PRP	TP		NR	NR	NR	NR	NR	0
WDS EPA WATCH LIST	TP TP		NR NR	NR NR	NR NR	NR NR	NR NR	0 0
US FIN ASSUR	TP		NR NR	NR NR	NR NR	NR NR	NR NR	0
PCB TRANSFORMER	TP		NR	NR	NR	NR	NR	0

# **MAP FINDINGS SUMMARY**

Database	Search Distance (Miles)	Target Property	< 1/8	1/8 - 1/4	1/4 - 1/2	1/2 - 1	> 1	Total Plotted
PROC	0.500		0	0	0	NR	NR	0
MWMP	0.250		0	0	NR	NR	NR	0
EDR HIGH RISK HISTORICAL	RECORDS							
EDR Exclusive Records								
EDR MGP	1.000		0	0	0	0	NR	0
EDR US Hist Auto Stat EDR US Hist Cleaners	0.250 0.250		1 0	0 0	NR NR	NR NR	NR NR	1 0

# NOTES:

TP = Target Property

NR = Not Requested at this Search Distance

Sites may be listed in more than one database

Direction

Distance **EDR ID Number** Elevation Site Database(s) **EPA ID Number** 

**IND RES** MORONGO INDIAN RESERVATION **INDIAN RESERV** CIND100397 Region N/A

MORONGO INDIAN RESERVATIO (County), CA

< 1/8 1 ft.

INDIAN RESERV:

Feature: Indian Reservation

Name: Morongo Indian Reservation

Agency: State: CA

Α1 EDR US Hist Auto Stat 1015515464

**East** 48320 SEMINOLE DR N/A

CABAZON, CA 92230 < 1/8

0.082 mi.

434 ft. Site 1 of 3 in cluster A

**EDR Historical Auto Stations:** Relative:

**CHEVRON** Name: Lower Year: 2007

Actual: Address: 48320 SEMINOLE DR

2071 ft.

**CHEVRON GAS STATION** Name: Year: 2009

Address: 48320 SEMINOLE DR

**A2 CHEVRON STATION NO 207497** RCRA-SQG 1006804927 **FINDS** CAR000118448

**East 48320 SEMINOLE** CABAZON, CA 92230 < 1/8

0.082 mi.

434 ft. Site 2 of 3 in cluster A

RCRA-SQG: Relative:

Date form received by agency: 05/16/2002 Lower

Facility name: **CHEVRON STATION NO 207497** Actual:

2071 ft.

Facility address: 48320 SEMINOLE CABAZON, CA 92230

EPA ID: CAR000118448 Mailing address: P O BOX 6004

SAN RAMON, CA 94583

Contact: KATHY NORRIS Contact address: P O BOX 6004

SAN RAMON, CA 94583

Contact country: US

Contact telephone: (925) 842-5931 Contact email: Not reported

EPA Region: 09

Classification: Small Small Quantity Generator

Description: Handler: generates more than 100 and less than 1000 kg of hazardous waste during any calendar month and accumulates less than 6000 kg of

hazardous waste at any time; or generates 100 kg or less of hazardous waste during any calendar month, and accumulates more than 1000 kg of

hazardous waste at any time

Owner/Operator Summary:

CHEVRON PRODUCTS CO Owner/operator name:

Owner/operator address: P O BOX 6004

Direction Distance

**EDR ID Number** Elevation Site Database(s) **EPA ID Number** 

### **CHEVRON STATION NO 207497 (Continued)**

1006804927

SAN RAMON, CA 94583

Not reported Owner/operator country: Owner/operator telephone: (925) 842-5931 Legal status: Private

Owner/Operator Type: Owner Owner/Op start date: Not reported Owner/Op end date: Not reported

Handler Activities Summary:

U.S. importer of hazardous waste: No Mixed waste (haz. and radioactive): No Recycler of hazardous waste: Nο Transporter of hazardous waste: No Treater, storer or disposer of HW: No Underground injection activity: Nο On-site burner exemption: No Furnace exemption: No Used oil fuel burner: No Used oil processor: Nο User oil refiner: No Used oil fuel marketer to burner: No Used oil Specification marketer: No Used oil transfer facility: No Used oil transporter: No

Hazardous Waste Summary:

Waste code: D001

Waste name: IGNITABLE HAZARDOUS WASTES ARE THOSE WASTES WHICH HAVE A FLASHPOINT OF

> LESS THAN 140 DEGREES FAHRENHEIT AS DETERMINED BY A PENSKY-MARTENS CLOSED CUP FLASH POINT TESTER. ANOTHER METHOD OF DETERMINING THE FLASH POINT OF A WASTE IS TO REVIEW THE MATERIAL SAFETY DATA SHEET, WHICH CAN BE OBTAINED FROM THE MANUFACTURER OR DISTRIBUTOR OF THE MATERIAL. LACQUER THINNER IS AN EXAMPLE OF A COMMONLY USED SOLVENT

WHICH WOULD BE CONSIDERED AS IGNITABLE HAZARDOUS WASTE.

Waste code: D018 Waste name: BENZENE

Violation Status: No violations found

FINDS:

Registry ID: 110013311451

Environmental Interest/Information System

California Hazardous Waste Tracking System - Datamart (HWTS-DATAMART) provides California with information on hazardous waste shipments for generators, transporters, and treatment, storage, and disposal facilities.

RCRAInfo is a national information system that supports the Resource Conservation and Recovery Act (RCRA) program through the tracking of events and activities related to facilities that generate, transport, and treat, store, or dispose of hazardous waste. RCRAInfo allows RCRA program staff to track the notification, permit, compliance, and corrective action activities required under RCRA.

Direction Distance

**EDR ID Number** Elevation Site Database(s) **EPA ID Number** 

**CHEVRON STATIONS #1886/207497** U003989481 А3 UST N/A

48320 SEMINOLE DR **East** CABAZON, CA 92230 < 1/8

0.082 mi.

434 ft. Site 3 of 3 in cluster A

UST: Relative:

Facility ID: 196 Lower Latitude: 33.93204 Actual: Longitude: -116.82278 2071 ft.

RIVERSIDE CO. UST:

Region: **RIVERSIDE** 

Total Tanks:

**BANNING FACILITY** Notify 65 S100179269

WNW 1990 N. HARGRAVE N/A

1/2-1 BANNING, CA 92220

0.774 mi. 4089 ft.

Notify 65: Relative:

Higher Date Reported: Not reported Staff Initials: Not reported Actual: Board File Number: Not reported 2530 ft. Facility Type: Not reported

Discharge Date: Not reported Incident Description: 92220-7000

**BANNING AIRPORT** NPDES S106104704 5

SW 200 S HATHAWAY ST **SWEEPS UST** N/A 1/2-1 BANNING, CA 92220 **ENVIROSTOR** 

CAS000001

0.844 mi. 4454 ft.

Higher

NPDES: Relative: Npdes Number:

Facility Status: Active Actual: 0 Agency Id: 2240 ft. Region: 7

Regulatory Measure Id: 205438 Order No: 97-03-DWQ

Enrollee Regulatory Measure Type: Place Id: Not reported 7 331001581 WDID: Program Type: Industrial Adoption Date Of Regulatory Measure: Not reported Effective Date Of Regulatory Measure: 03/27/1992 Expiration Date Of Regulatory Measure: Not reported Termination Date Of Regulatory Measure: Not reported Discharge Name: **Banning City** Discharge Address: PO Box 998

Discharge City: Banning California Discharge State: Discharge Zip: 92220

SWEEPS UST:

**WDS** 

Direction Distance Elevation

**EDR ID Number** Site Database(s) **EPA ID Number** 

# **BANNING AIRPORT (Continued)**

S106104704

Status: Active Comp Number: 22702

Number:

Board Of Equalization: 44-018100 Referral Date: 10-21-92 Action Date: 10-21-92 Created Date: 02-29-88 Tank Status: Owner Tank Id: 000172

33-000-022702-000001 Swrcb Tank Id:

Actv Date: 10-21-92 Capacity: 10000 Tank Use: M.V. FUEL

Stg:

Content: AVIA. GAS

Number Of Tanks:

Status: Active 22702 Comp Number: Number: Board Of Equalization: 44-018100

Referral Date: 10-21-92 10-21-92 Action Date: Created Date: 02-29-88 Tank Status: Α Owner Tank Id: 000172

33-000-022702-000002 Swrcb Tank Id:

10-21-92 Actv Date: Capacity: 6000 Tank Use: M.V. FUEL Stg: Content: AVIA. GAS

Not reported Number Of Tanks:

### **ENVIROSTOR:**

Site Code:

Military Evaluation Site Type: **FUDS** 

Site Type Detailed: Acres: Not reported NPL: NO Regulatory Agencies: **SMBRP** SMBRP Lead Agency: Program Manager: Not reported Supervisor: Douglas Bautista Division Branch: Cleanup Cypress 80000972 Facility ID:

Assembly: 42 Senate: 23

Special Program: Not reported

Status: Inactive - Needs Evaluation

Not reported

Status Date: 07/01/2005

Restricted Use: NO

NONE SPECIFIED Site Mgmt. Req.:

DERA Funding: Latitude: 33.92555 Longitude: -116.8502

NONE SPECIFIED APN:

Direction Distance Elevation

EDR ID Number
on Site Database(s) EPA ID Number

### **BANNING AIRPORT (Continued)**

S106104704

Past Use: NONE SPECIFIED Potential COC: NONE SPECIFIED Confirmed COC: NONE SPECIFIED Potential Description: NONE SPECIFIED Alias Name: CA99799FA35500 Alias Type: Federal Facility ID Alias Name: J09CA7326 Alias Type: **INPR** 

Alias Type: Envirostor ID Number

Completed Info:

Alias Name:

Completed Area Name: PROJECT WIDE Completed Sub Area Name: Not reported

Completed Document Type: Inventory Project Report (INPR)

80000972

Completed Date: 09/21/1999
Comments: Not reported

Future Area Name: Not reported Not reported Future Sub Area Name: Future Document Type: Not reported Future Due Date: Not reported Schedule Area Name: Not reported Not reported Schedule Sub Area Name: Schedule Document Type: Not reported Schedule Due Date: Not reported Schedule Revised Date: Not reported

CA WDS:

Facility ID: 7 33I001581

Facility Type: Industrial - Facility that treats and/or disposes of liquid or

semisolid wastes from any servicing, producing, manufacturing or processing operation of whatever nature, including mining, gravel washing, geothermal operations, air conditioning, ship building and repairing, oil production, storage and disposal operations, water

pumping.

Facility Status: Active - Any facility with a continuous or seasonal discharge that is

under Waste Discharge Requirements.

NPDES Number: CAS000001 The 1st 2 characters designate the state. The remaining 7

are assigned by the Regional Board

Subregion: 7

Facility Telephone: 9099223130 Facility Contact: **PAUL TOOR BANNINGCITY OF** Agency Name: Agency Address: PO Box 998 Agency City, St, Zip: Banning 922200007 Agency Contact: **BRIAN GUILLOT** Agency Telephone: 9099223130 Agency Type: State SIC Code:

SIC Code 2: Not reported Primary Waste: Not reported Primary Waste Type: Not reported Secondary Waste: Not reported Secondary Waste Type: Not reported

Design Flow: 0
Baseline Flow: 0

Map ID MAP FINDINGS Direction

Distance Elevation Site

Database(s)

EDR ID Number EPA ID Number

# **BANNING AIRPORT (Continued)**

S106104704

Reclamation: Not reported POTW: Not reported

Treat To Water: Minor Threat to Water Quality. A violation of a regional board order

should cause a relatively minor impairment of beneficial uses compared to a major or minor threat. Not: All nurds without a TTWQ will be considered a minor threat to water quality unless coded at a higher Level. A Zero (0) may be used to code those NURDS that are found to

represent no threat to water quality.

Complexity: Category C - Facilities having no waste treatment systems, such as

cooling water dischargers or thosewho must comply through best management practices, facilities with passive waste treatment and disposal systems, such as septic systems with subsurface disposal, or dischargers having waste storage systems with land disposal such as

dairy waste ponds.

Count: 7 records. ORPHAN SUMMARY

City	EDR ID	Site Name	Site Address	Zip	Database(s)
BANNING	S106922936	AT&T RANGER MICROWAVE STATION	RT 1 N/W VGRS	92220	SWEEPS UST
BANNING		MORONGO LAB WASTE	1 MILITARY N OF MORONGO ROAD A		CERC-NFRAP
BANNING	S111290834	CALTRANS BANNING MAINTENANCE STATI	2033 E RAMSEY SREET		SWF/LF
DESERT HOT SPRINGS	S111459537	DPV2 DCR DEVERS TO TOWER 2213	N I 10 BTWDESERTHOT SPRINGS	92230	NPDES
PALM SPRINGS	S111459542	DPV2 DV DEVERS TO TOWER 1092	S OF I10	92230	NPDES
RIVERSIDE COUNTY	M300003140	WEST COAST AGGREGATES, INC.	WEST COAST AGGREGATES INC		US MINES
RIVERSIDE COUNTY	M300006400	HANSON AGGREGATES WEST, INC.	EAGLE VALLEY QUARRY		US MINES

To maintain currency of the following federal and state databases, EDR contacts the appropriate governmental agency on a monthly or quarterly basis, as required.

Number of Days to Update: Provides confirmation that EDR is reporting records that have been updated within 90 days from the date the government agency made the information available to the public.

### STANDARD ENVIRONMENTAL RECORDS

### Federal NPL site list

NPL: National Priority List

National Priorities List (Superfund). The NPL is a subset of CERCLIS and identifies over 1,200 sites for priority cleanup under the Superfund Program. NPL sites may encompass relatively large areas. As such, EDR provides polygon coverage for over 1,000 NPL site boundaries produced by EPA's Environmental Photographic Interpretation Center (EPIC) and regional EPA offices.

Date of Government Version: 02/01/2013 Source: EPA Date Data Arrived at EDR: 03/01/2013 Telephone: N/A

Date Made Active in Reports: 03/13/2013 Last EDR Contact: 05/09/2013

Number of Days to Update: 12 Next Scheduled EDR Contact: 07/22/2013 Data Release Frequency: Quarterly

**NPL Site Boundaries** 

Sources:

EPA's Environmental Photographic Interpretation Center (EPIC)

Telephone: 202-564-7333

EPA Region 1 EPA Region 6

Telephone 617-918-1143 Telephone: 214-655-6659

EPA Region 7 EPA Region 3

Telephone 215-814-5418 Telephone: 913-551-7247

EPA Region 4 EPA Region 8

Telephone 404-562-8033 Telephone: 303-312-6774

EPA Region 9 EPA Region 5

Telephone 312-886-6686 Telephone: 415-947-4246

EPA Region 10

Telephone 206-553-8665

Proposed NPL: Proposed National Priority List Sites

A site that has been proposed for listing on the National Priorities List through the issuance of a proposed rule in the Federal Register. EPA then accepts public comments on the site, responds to the comments, and places on the NPL those sites that continue to meet the requirements for listing.

Date of Government Version: 02/01/2013 Date Data Arrived at EDR: 03/01/2013

Date Made Active in Reports: 03/13/2013

Number of Days to Update: 12

Source: EPA Telephone: N/A

Last EDR Contact: 05/09/2013

Next Scheduled EDR Contact: 07/22/2013 Data Release Frequency: Quarterly

NPL LIENS: Federal Superfund Liens

Federal Superfund Liens. Under the authority granted the USEPA by CERCLA of 1980, the USEPA has the authority to file liens against real property in order to recover remedial action expenditures or when the property owner received notification of potential liability. USEPA compiles a listing of filed notices of Superfund Liens.

Date of Government Version: 10/15/1991 Date Data Arrived at EDR: 02/02/1994 Date Made Active in Reports: 03/30/1994

Number of Days to Update: 56

Source: EPA

Telephone: 202-564-4267 Last EDR Contact: 08/15/2011

Next Scheduled EDR Contact: 11/28/2011 Data Release Frequency: No Update Planned

#### Federal Delisted NPL site list

**DELISTED NPL: National Priority List Deletions** 

The National Oil and Hazardous Substances Pollution Contingency Plan (NCP) establishes the criteria that the EPA uses to delete sites from the NPL. In accordance with 40 CFR 300.425.(e), sites may be deleted from the NPL where no further response is appropriate.

Date of Government Version: 02/01/2013 Date Data Arrived at EDR: 03/01/2013 Date Made Active in Reports: 03/13/2013

Number of Days to Update: 12

Source: EPA Telephone: N/A

Last EDR Contact: 05/09/2013

Next Scheduled EDR Contact: 07/22/2013 Data Release Frequency: Quarterly

#### Federal CERCLIS list

CERCLIS: Comprehensive Environmental Response, Compensation, and Liability Information System

CERCLIS contains data on potentially hazardous waste sites that have been reported to the USEPA by states, municipalities, private companies and private persons, pursuant to Section 103 of the Comprehensive Environmental Response, Compensation, and Liability Act (CERCLA). CERCLIS contains sites which are either proposed to or on the National Priorities List (NPL) and sites which are in the screening and assessment phase for possible inclusion on the NPL.

Date of Government Version: 02/04/2013 Date Data Arrived at EDR: 03/01/2013 Date Made Active in Reports: 03/13/2013

Number of Days to Update: 12

Source: EPA Telephone: 703-412-9810 Last EDR Contact: 04/05/2013

Next Scheduled EDR Contact: 06/10/2013 Data Release Frequency: Quarterly

FEDERAL FACILITY: Federal Facility Site Information listing

A listing of National Priority List (NPL) and Base Realignment and Closure (BRAC) sites found in the Comprehensive Environmental Response, Compensation and Liability Information System (CERCLIS) Database where EPA Federal Facilities Restoration and Reuse Office is involved in cleanup activities.

Date of Government Version: 07/31/2012 Date Data Arrived at EDR: 10/09/2012 Date Made Active in Reports: 12/20/2012

Number of Days to Update: 72

Source: Environmental Protection Agency

Telephone: 703-603-8704 Last EDR Contact: 04/10/2013

Next Scheduled EDR Contact: 07/22/2013 Data Release Frequency: Varies

### Federal CERCLIS NFRAP site List

CERCLIS-NFRAP: CERCLIS No Further Remedial Action Planned

Archived sites are sites that have been removed and archived from the inventory of CERCLIS sites. Archived status indicates that, to the best of EPA's knowledge, assessment at a site has been completed and that EPA has determined no further steps will be taken to list this site on the National Priorities List (NPL), unless information indicates this decision was not appropriate or other considerations require a recommendation for listing at a later time. This decision does not necessarily mean that there is no hazard associated with a given site; it only means that, based upon available information, the location is not judged to be a potential NPL site.

Date of Government Version: 02/05/2013 Date Data Arrived at EDR: 03/01/2013 Date Made Active in Reports: 03/13/2013

Number of Days to Update: 12

Source: EPA

Telephone: 703-412-9810 Last EDR Contact: 04/05/2013

Next Scheduled EDR Contact: 03/11/2013 Data Release Frequency: Quarterly

### Federal RCRA CORRACTS facilities list

CORRACTS: Corrective Action Report

CORRACTS identifies hazardous waste handlers with RCRA corrective action activity.

Date of Government Version: 02/12/2013 Date Data Arrived at EDR: 02/21/2013 Date Made Active in Reports: 02/27/2013

Number of Days to Update: 6

Source: EPA

Telephone: 800-424-9346 Last EDR Contact: 05/02/2013

Next Scheduled EDR Contact: 07/15/2013 Data Release Frequency: Quarterly

#### Federal RCRA non-CORRACTS TSD facilities list

RCRA-TSDF: RCRA - Treatment, Storage and Disposal

RCRAInfo is EPA's comprehensive information system, providing access to data supporting the Resource Conservation and Recovery Act (RCRA) of 1976 and the Hazardous and Solid Waste Amendments (HSWA) of 1984. The database includes selective information on sites which generate, transport, store, treat and/or dispose of hazardous waste as defined by the Resource Conservation and Recovery Act (RCRA). Transporters are individuals or entities that move hazardous waste from the generator offsite to a facility that can recycle, treat, store, or dispose of the waste.

Date of Government Version: 02/12/2013 Date Data Arrived at EDR: 02/15/2013 Date Made Active in Reports: 02/27/2013

Number of Days to Update: 12

Source: Environmental Protection Agency

Telephone: (415) 495-8895 Last EDR Contact: 05/02/2013

Next Scheduled EDR Contact: 07/15/2013 Data Release Frequency: Quarterly

#### Federal RCRA generators list

RCRA-LQG: RCRA - Large Quantity Generators

RCRAInfo is EPA's comprehensive information system, providing access to data supporting the Resource Conservation and Recovery Act (RCRA) of 1976 and the Hazardous and Solid Waste Amendments (HSWA) of 1984. The database includes selective information on sites which generate, transport, store, treat and/or dispose of hazardous waste as defined by the Resource Conservation and Recovery Act (RCRA). Large quantity generators (LQGs) generate over 1,000 kilograms (kg) of hazardous waste, or over 1 kg of acutely hazardous waste per month.

Date of Government Version: 02/12/2013 Date Data Arrived at EDR: 02/15/2013 Date Made Active in Reports: 02/27/2013

Number of Days to Update: 12

Source: Environmental Protection Agency Telephone: (415) 495-8895

Last EDR Contact: 05/02/2013

Next Scheduled EDR Contact: 07/15/2013 Data Release Frequency: Quarterly

### RCRA-SQG: RCRA - Small Quantity Generators

RCRAInfo is EPA's comprehensive information system, providing access to data supporting the Resource Conservation and Recovery Act (RCRA) of 1976 and the Hazardous and Solid Waste Amendments (HSWA) of 1984. The database includes selective information on sites which generate, transport, store, treat and/or dispose of hazardous waste as defined by the Resource Conservation and Recovery Act (RCRA). Small quantity generators (SQGs) generate between 100 kg and 1,000 kg of hazardous waste per month.

Date of Government Version: 02/12/2013 Date Data Arrived at EDR: 02/15/2013 Date Made Active in Reports: 02/27/2013

Number of Days to Update: 12

Source: Environmental Protection Agency

Telephone: (415) 495-8895 Last EDR Contact: 05/02/2013

Next Scheduled EDR Contact: 07/15/2013 Data Release Frequency: Quarterly

### RCRA-CESQG: RCRA - Conditionally Exempt Small Quantity Generators

RCRAInfo is EPA's comprehensive information system, providing access to data supporting the Resource Conservation and Recovery Act (RCRA) of 1976 and the Hazardous and Solid Waste Amendments (HSWA) of 1984. The database includes selective information on sites which generate, transport, store, treat and/or dispose of hazardous waste as defined by the Resource Conservation and Recovery Act (RCRA). Conditionally exempt small quantity generators (CESQGs) generate less than 100 kg of hazardous waste, or less than 1 kg of acutely hazardous waste per month.

Date of Government Version: 02/12/2013 Date Data Arrived at EDR: 02/15/2013 Date Made Active in Reports: 02/27/2013 Number of Days to Update: 12 Source: Environmental Protection Agency Telephone: (415) 495-8895 Last EDR Contact: 05/02/2013

Next Scheduled EDR Contact: 07/15/2013 Data Release Frequency: Varies

### Federal institutional controls / engineering controls registries

US ENG CONTROLS: Engineering Controls Sites List

A listing of sites with engineering controls in place. Engineering controls include various forms of caps, building foundations, liners, and treatment methods to create pathway elimination for regulated substances to enter environmental media or effect human health.

Date of Government Version: 03/14/2013 Date Data Arrived at EDR: 03/29/2013 Date Made Active in Reports: 05/10/2013

Number of Days to Update: 42

Source: Environmental Protection Agency

Telephone: 703-603-0695 Last EDR Contact: 03/11/2013

Next Scheduled EDR Contact: 06/24/2013 Data Release Frequency: Varies

### US INST CONTROL: Sites with Institutional Controls

A listing of sites with institutional controls in place. Institutional controls include administrative measures, such as groundwater use restrictions, construction restrictions, property use restrictions, and post remediation care requirements intended to prevent exposure to contaminants remaining on site. Deed restrictions are generally required as part of the institutional controls.

Date of Government Version: 03/14/2013 Date Data Arrived at EDR: 03/29/2013 Date Made Active in Reports: 05/10/2013

Number of Days to Update: 42

Source: Environmental Protection Agency

Telephone: 703-603-0695 Last EDR Contact: 03/11/2013

Next Scheduled EDR Contact: 06/24/2013 Data Release Frequency: Varies

### LUCIS: Land Use Control Information System

LUCIS contains records of land use control information pertaining to the former Navy Base Realignment and Closure properties.

Date of Government Version: 12/09/2005 Date Data Arrived at EDR: 12/11/2006 Date Made Active in Reports: 01/11/2007

Number of Days to Update: 31

Source: Department of the Navy Telephone: 843-820-7326 Last EDR Contact: 05/20/2013

Next Scheduled EDR Contact: 09/02/2013 Data Release Frequency: Varies

### Federal ERNS list

ERNS: Emergency Response Notification System

Emergency Response Notification System. ERNS records and stores information on reported releases of oil and hazardous substances.

Date of Government Version: 12/31/2012 Date Data Arrived at EDR: 01/17/2013 Date Made Active in Reports: 02/15/2013

Number of Days to Update: 29

Source: National Response Center, United States Coast Guard

Telephone: 202-267-2180 Last EDR Contact: 04/02/2013

Next Scheduled EDR Contact: 07/15/2013 Data Release Frequency: Annually

### State- and tribal - equivalent NPL

RESPONSE: State Response Sites

Identifies confirmed release sites where DTSC is involved in remediation, either in a lead or oversight capacity.

These confirmed release sites are generally high-priority and high potential risk.

Date of Government Version: 03/13/2013 Date Data Arrived at EDR: 03/14/2013 Date Made Active in Reports: 03/27/2013

Number of Days to Update: 13

Source: Department of Toxic Substances Control

Telephone: 916-323-3400 Last EDR Contact: 05/07/2013

Next Scheduled EDR Contact: 08/19/2013 Data Release Frequency: Quarterly

State- and tribal - equivalent CERCLIS

**ENVIROSTOR:** EnviroStor Database

The Department of Toxic Substances Control's (DTSC's) Site Mitigation and Brownfields Reuse Program's (SMBRP's) EnviroStor database identifies sites that have known contamination or sites for which there may be reasons to investigate further. The database includes the following site types: Federal Superfund sites (National Priorities List (NPL)); State Response, including Military Facilities and State Superfund; Voluntary Cleanup; and School sites. EnviroStor provides similar information to the information that was available in CalSites, and provides additional site information, including, but not limited to, identification of formerly-contaminated properties that have been released for reuse, properties where environmental deed restrictions have been recorded to prevent inappropriate land uses, and risk characterization information that is used to assess potential impacts to public health and the environment at contaminated sites.

Date of Government Version: 03/13/2013 Date Data Arrived at EDR: 03/14/2013 Date Made Active in Reports: 03/27/2013

Number of Days to Update: 13

Source: Department of Toxic Substances Control

Telephone: 916-323-3400 Last EDR Contact: 05/07/2013

Next Scheduled EDR Contact: 08/19/2013 Data Release Frequency: Quarterly

# State and tribal landfill and/or solid waste disposal site lists

SWF/LF (SWIS): Solid Waste Information System

Active, Closed and Inactive Landfills. SWF/LF records typically contain an inventory of solid waste disposal facilities or landfills. These may be active or inactive facilities or open dumps that failed to meet RCRA Section 4004 criteria for solid waste landfills or disposal sites.

Date of Government Version: 02/18/2013 Date Data Arrived at EDR: 02/18/2013 Date Made Active in Reports: 03/20/2013

Number of Days to Update: 30

Source: Department of Resources Recycling and Recovery

Telephone: 916-341-6320 Last EDR Contact: 05/21/2013

Next Scheduled EDR Contact: 09/02/2013 Data Release Frequency: Quarterly

### State and tribal leaking storage tank lists

LUST REG 8: Leaking Underground Storage Tanks

California Regional Water Quality Control Board Santa Ana Region (8). For more current information, please refer to the State Water Resources Control Board's LUST database.

Date of Government Version: 02/14/2005 Date Data Arrived at EDR: 02/15/2005 Date Made Active in Reports: 03/28/2005

Number of Days to Update: 41

Source: California Regional Water Quality Control Board Santa Ana Region (8)

Telephone: 909-782-4496 Last EDR Contact: 08/15/2011

Next Scheduled EDR Contact: 11/28/2011 Data Release Frequency: Varies

LUST REG 7: Leaking Underground Storage Tank Case Listing

Leaking Underground Storage Tank locations. Imperial, Riverside, San Diego, Santa Barbara counties.

Date of Government Version: 02/26/2004 Date Data Arrived at EDR: 02/26/2004 Date Made Active in Reports: 03/24/2004

Number of Days to Update: 27

Source: California Regional Water Quality Control Board Colorado River Basin Region (7)

Telephone: 760-776-8943 Last EDR Contact: 08/01/2011

Next Scheduled EDR Contact: 11/14/2011 Data Release Frequency: No Update Planned

LUST REG 6V: Leaking Underground Storage Tank Case Listing

Leaking Underground Storage Tank locations. Inyo, Kern, Los Angeles, Mono, San Bernardino counties.

Date of Government Version: 06/07/2005 Date Data Arrived at EDR: 06/07/2005 Date Made Active in Reports: 06/29/2005

Number of Days to Update: 22

Source: California Regional Water Quality Control Board Victorville Branch Office (6)

Telephone: 760-241-7365 Last EDR Contact: 09/12/2011

Next Scheduled EDR Contact: 12/26/2011 Data Release Frequency: No Update Planned

LUST REG 6L: Leaking Underground Storage Tank Case Listing

For more current information, please refer to the State Water Resources Control Board's LUST database.

Date of Government Version: 09/09/2003 Date Data Arrived at EDR: 09/10/2003 Date Made Active in Reports: 10/07/2003

Number of Days to Update: 27

Source: California Regional Water Quality Control Board Lahontan Region (6)

Telephone: 530-542-5572 Last EDR Contact: 09/12/2011

Next Scheduled EDR Contact: 12/26/2011 Data Release Frequency: No Update Planned

LUST REG 5: Leaking Underground Storage Tank Database

Leaking Underground Storage Tank locations. Alameda, Alpine, Amador, Butte, Colusa, Contra Costa, Calveras, El Dorado, Fresno, Glenn, Kern, Kings, Lake, Lassen, Madera, Mariposa, Merced, Modoc, Napa, Nevada, Placer, Plumas, Sacramento, San Joaquin, Shasta, Solano, Stanislaus, Sutter, Tehama, Tulare, Tuolumne, Yolo, Yuba counties.

Date of Government Version: 07/01/2008 Date Data Arrived at EDR: 07/22/2008 Date Made Active in Reports: 07/31/2008

Number of Days to Update: 9

Source: California Regional Water Quality Control Board Central Valley Region (5)

Telephone: 916-464-4834 Last EDR Contact: 07/01/2011

Next Scheduled EDR Contact: 10/17/2011
Data Release Frequency: No Update Planned

LUST REG 4: Underground Storage Tank Leak List

Los Angeles, Ventura counties. For more current information, please refer to the State Water Resources Control Board's LUST database.

Date of Government Version: 09/07/2004 Date Data Arrived at EDR: 09/07/2004 Date Made Active in Reports: 10/12/2004

Number of Days to Update: 35

Source: California Regional Water Quality Control Board Los Angeles Region (4)

Telephone: 213-576-6710 Last EDR Contact: 09/06/2011

Next Scheduled EDR Contact: 12/19/2011 Data Release Frequency: No Update Planned

LUST REG 3: Leaking Underground Storage Tank Database

Leaking Underground Storage Tank locations. Monterey, San Benito, San Luis Obispo, Santa Barbara, Santa Cruz counties.

Date of Government Version: 05/19/2003 Date Data Arrived at EDR: 05/19/2003 Date Made Active in Reports: 06/02/2003

Number of Days to Update: 14

Source: California Regional Water Quality Control Board Central Coast Region (3)

Telephone: 805-542-4786 Last EDR Contact: 07/18/2011

Next Scheduled EDR Contact: 10/31/2011 Data Release Frequency: No Update Planned

LUST REG 2: Fuel Leak List

Leaking Underground Storage Tank locations. Alameda, Contra Costa, Marin, Napa, San Francisco, San Mateo, Santa Clara, Solano, Sonoma counties.

Date of Government Version: 09/30/2004 Date Data Arrived at EDR: 10/20/2004 Date Made Active in Reports: 11/19/2004

Number of Days to Update: 30

Source: California Regional Water Quality Control Board San Francisco Bay Region (2)

Telephone: 510-622-2433 Last EDR Contact: 09/19/2011

Next Scheduled EDR Contact: 01/02/2012 Data Release Frequency: Quarterly

LUST REG 1: Active Toxic Site Investigation

Del Norte, Humboldt, Lake, Mendocino, Modoc, Siskiyou, Sonoma, Trinity counties. For more current information, please refer to the State Water Resources Control Board's LUST database.

Date of Government Version: 02/01/2001 Date Data Arrived at EDR: 02/28/2001 Date Made Active in Reports: 03/29/2001

Number of Days to Update: 29

Source: California Regional Water Quality Control Board North Coast (1)

Telephone: 707-570-3769 Last EDR Contact: 08/01/2011

Next Scheduled EDR Contact: 11/14/2011 Data Release Frequency: No Update Planned

### LUST: Geotracker's Leaking Underground Fuel Tank Report

Leaking Underground Storage Tank Incident Reports. LUST records contain an inventory of reported leaking underground storage tank incidents. Not all states maintain these records, and the information stored varies by state. For more information on a particular leaking underground storage tank sites, please contact the appropriate regulatory agency.

Date of Government Version: 03/18/2013 Date Data Arrived at EDR: 03/19/2013 Date Made Active in Reports: 03/27/2013

Number of Days to Update: 8

Source: State Water Resources Control Board

Telephone: see region list Last EDR Contact: 05/02/2013

Next Scheduled EDR Contact: 07/01/2013 Data Release Frequency: Quarterly

### LUST REG 9: Leaking Underground Storage Tank Report

Orange, Riverside, San Diego counties. For more current information, please refer to the State Water Resources Control Board's LUST database.

Date of Government Version: 03/01/2001 Date Data Arrived at EDR: 04/23/2001 Date Made Active in Reports: 05/21/2001

Number of Days to Update: 28

Source: California Regional Water Quality Control Board San Diego Region (9)

Telephone: 858-637-5595 Last EDR Contact: 09/26/2011

Next Scheduled EDR Contact: 01/09/2012 Data Release Frequency: No Update Planned

#### SLIC: Statewide SLIC Cases

The SLIC (Spills, Leaks, Investigations and Cleanup) program is designed to protect and restore water quality

from spills, leaks, and similar discharges.

Date of Government Version: 03/18/2013 Date Data Arrived at EDR: 03/19/2013 Date Made Active in Reports: 03/27/2013

Number of Days to Update: 8

Source: State Water Resources Control Board

Telephone: 866-480-1028 Last EDR Contact: 05/02/2013

Next Scheduled EDR Contact: 07/01/2013 Data Release Frequency: Varies

### SLIC REG 1: Active Toxic Site Investigations

The SLIC (Spills, Leaks, Investigations and Cleanup) program is designed to protect and restore water quality

from spills, leaks, and similar discharges.

Date of Government Version: 04/03/2003 Date Data Arrived at EDR: 04/07/2003 Date Made Active in Reports: 04/25/2003

Number of Days to Update: 18

Source: California Regional Water Quality Control Board, North Coast Region (1)

Telephone: 707-576-2220 Last EDR Contact: 08/01/2011

Next Scheduled EDR Contact: 11/14/2011 Data Release Frequency: No Update Planned

### SLIC REG 2: Spills, Leaks, Investigation & Cleanup Cost Recovery Listing

The SLIC (Spills, Leaks, Investigations and Cleanup) program is designed to protect and restore water quality

from spills, leaks, and similar discharges.

Date of Government Version: 09/30/2004 Date Data Arrived at EDR: 10/20/2004 Date Made Active in Reports: 11/19/2004

Number of Days to Update: 30

Source: Regional Water Quality Control Board San Francisco Bay Region (2)

Telephone: 510-286-0457 Last EDR Contact: 09/19/2011

Next Scheduled EDR Contact: 01/02/2012 Data Release Frequency: Quarterly

### SLIC REG 3: Spills, Leaks, Investigation & Cleanup Cost Recovery Listing

The SLIC (Spills, Leaks, Investigations and Cleanup) program is designed to protect and restore water quality from spills, leaks, and similar discharges.

Date of Government Version: 05/18/2006 Date Data Arrived at EDR: 05/18/2006 Date Made Active in Reports: 06/15/2006

Number of Days to Update: 28

Source: California Regional Water Quality Control Board Central Coast Region (3)

Telephone: 805-549-3147 Last EDR Contact: 07/18/2011

Next Scheduled EDR Contact: 10/31/2011 Data Release Frequency: Semi-Annually

SLIC REG 4: Spills, Leaks, Investigation & Cleanup Cost Recovery Listing

The SLIC (Spills, Leaks, Investigations and Cleanup) program is designed to protect and restore water quality

from spills, leaks, and similar discharges.

Date of Government Version: 11/17/2004 Date Data Arrived at EDR: 11/18/2004 Date Made Active in Reports: 01/04/2005

Number of Days to Update: 47

Source: Region Water Quality Control Board Los Angeles Region (4)

Telephone: 213-576-6600 Last EDR Contact: 07/01/2011

Next Scheduled EDR Contact: 10/17/2011 Data Release Frequency: Varies

SLIC REG 5: Spills, Leaks, Investigation & Cleanup Cost Recovery Listing

The SLIC (Spills, Leaks, Investigations and Cleanup) program is designed to protect and restore water quality

from spills, leaks, and similar discharges.

Date of Government Version: 04/01/2005 Date Data Arrived at EDR: 04/05/2005 Date Made Active in Reports: 04/21/2005

Number of Days to Update: 16

Source: Regional Water Quality Control Board Central Valley Region (5)

Telephone: 916-464-3291 Last EDR Contact: 09/12/2011

Next Scheduled EDR Contact: 12/26/2011 Data Release Frequency: Semi-Annually

SLIC REG 6V: Spills, Leaks, Investigation & Cleanup Cost Recovery Listing

The SLIC (Spills, Leaks, Investigations and Cleanup) program is designed to protect and restore water quality

from spills, leaks, and similar discharges.

Date of Government Version: 05/24/2005 Date Data Arrived at EDR: 05/25/2005 Date Made Active in Reports: 06/16/2005

Number of Days to Update: 22

Source: Regional Water Quality Control Board, Victorville Branch

Telephone: 619-241-6583

Last EDR Contact: 08/15/2011

Next Scheduled EDR Contact: 11/28/2011 Data Release Frequency: Semi-Annually

SLIC REG 6L: SLIC Sites

The SLIC (Spills, Leaks, Investigations and Cleanup) program is designed to protect and restore water quality

from spills, leaks, and similar discharges.

Date of Government Version: 09/07/2004 Date Data Arrived at EDR: 09/07/2004 Date Made Active in Reports: 10/12/2004

Number of Days to Update: 35

Source: California Regional Water Quality Control Board, Lahontan Region

Telephone: 530-542-5574 Last EDR Contact: 08/15/2011

Next Scheduled EDR Contact: 11/28/2011 Data Release Frequency: No Update Planned

SLIC REG 7: SLIC List

The SLIC (Spills, Leaks, Investigations and Cleanup) program is designed to protect and restore water quality

from spills, leaks, and similar discharges.

Date of Government Version: 11/24/2004 Date Data Arrived at EDR: 11/29/2004 Date Made Active in Reports: 01/04/2005

Number of Days to Update: 36

Source: California Regional Quality Control Board, Colorado River Basin Region

Telephone: 760-346-7491 Last EDR Contact: 08/01/2011

Next Scheduled EDR Contact: 11/14/2011 Data Release Frequency: No Update Planned

SLIC REG 8: Spills, Leaks, Investigation & Cleanup Cost Recovery Listing

The SLIC (Spills, Leaks, Investigations and Cleanup) program is designed to protect and restore water quality

from spills, leaks, and similar discharges.

Date of Government Version: 04/03/2008 Date Data Arrived at EDR: 04/03/2008 Date Made Active in Reports: 04/14/2008

Number of Days to Update: 11

Source: California Region Water Quality Control Board Santa Ana Region (8)

Telephone: 951-782-3298 Last EDR Contact: 09/12/2011

Next Scheduled EDR Contact: 12/26/2011 Data Release Frequency: Semi-Annually

SLIC REG 9: Spills, Leaks, Investigation & Cleanup Cost Recovery Listing

The SLIC (Spills, Leaks, Investigations and Cleanup) program is designed to protect and restore water quality

from spills, leaks, and similar discharges.

Date of Government Version: 09/10/2007 Date Data Arrived at EDR: 09/11/2007 Date Made Active in Reports: 09/28/2007

Number of Days to Update: 17

Source: California Regional Water Quality Control Board San Diego Region (9)

Telephone: 858-467-2980 Last EDR Contact: 08/08/2011

Next Scheduled EDR Contact: 11/21/2011 Data Release Frequency: Annually

INDIAN LUST R10: Leaking Underground Storage Tanks on Indian Land LUSTs on Indian land in Alaska, Idaho, Oregon and Washington.

Date of Government Version: 02/05/2013 Date Data Arrived at EDR: 02/06/2013 Date Made Active in Reports: 04/12/2013

Number of Days to Update: 65

Source: EPA Region 10 Telephone: 206-553-2857 Last EDR Contact: 04/29/2013

Next Scheduled EDR Contact: 08/12/2013 Data Release Frequency: Quarterly

INDIAN LUST R1: Leaking Underground Storage Tanks on Indian Land A listing of leaking underground storage tank locations on Indian Land.

Date of Government Version: 09/28/2012 Date Data Arrived at EDR: 11/01/2012 Date Made Active in Reports: 04/12/2013

Number of Days to Update: 162

Source: EPA Region 1 Telephone: 617-918-1313 Last EDR Contact: 05/01/2013

Next Scheduled EDR Contact: 08/12/2013 Data Release Frequency: Varies

INDIAN LUST R8: Leaking Underground Storage Tanks on Indian Land

LUSTs on Indian land in Colorado, Montana, North Dakota, South Dakota, Utah and Wyoming.

Date of Government Version: 08/27/2012 Date Data Arrived at EDR: 08/28/2012 Date Made Active in Reports: 10/16/2012

Number of Days to Update: 49

Source: EPA Region 8 Telephone: 303-312-6271 Last EDR Contact: 04/29/2013

Next Scheduled EDR Contact: 08/12/2013 Data Release Frequency: Quarterly

INDIAN LUST R6: Leaking Underground Storage Tanks on Indian Land LUSTs on Indian land in New Mexico and Oklahoma.

Date of Government Version: 09/12/2011 Date Data Arrived at EDR: 09/13/2011 Date Made Active in Reports: 11/11/2011

Number of Days to Update: 59

Source: EPA Region 6 Telephone: 214-665-6597 Last EDR Contact: 04/29/2013

Next Scheduled EDR Contact: 08/12/2013 Data Release Frequency: Varies

INDIAN LUST R4: Leaking Underground Storage Tanks on Indian Land LUSTs on Indian land in Florida, Mississippi and North Carolina.

Date of Government Version: 02/06/2013 Date Data Arrived at EDR: 02/08/2013 Date Made Active in Reports: 04/12/2013

Number of Days to Update: 63

Source: EPA Region 4 Telephone: 404-562-8677 Last EDR Contact: 04/29/2013

Next Scheduled EDR Contact: 08/12/2013 Data Release Frequency: Semi-Annually

INDIAN LUST R7: Leaking Underground Storage Tanks on Indian Land LUSTs on Indian land in Iowa, Kansas, and Nebraska

Date of Government Version: 12/31/2012 Date Data Arrived at EDR: 02/28/2013 Date Made Active in Reports: 04/12/2013

Number of Days to Update: 43

Source: EPA Region 7 Telephone: 913-551-7003 Last EDR Contact: 04/29/2013

Next Scheduled EDR Contact: 08/12/2013 Data Release Frequency: Varies

INDIAN LUST R9: Leaking Underground Storage Tanks on Indian Land LUSTs on Indian land in Arizona, California, New Mexico and Nevada

Date of Government Version: 03/01/2013 Date Data Arrived at EDR: 03/01/2013 Date Made Active in Reports: 04/12/2013

Number of Days to Update: 42

Source: Environmental Protection Agency

Telephone: 415-972-3372 Last EDR Contact: 04/29/2013

Next Scheduled EDR Contact: 08/12/2013
Data Release Frequency: Quarterly

### State and tribal registered storage tank lists

UST: Active UST Facilities

Active UST facilities gathered from the local regulatory agencies

Date of Government Version: 03/18/2013
Date Data Arrived at EDR: 03/19/2013
Date Made Active in Reports: 04/18/2013

Number of Days to Update: 30

Source: SWRCB Telephone: 916-341-5851 Last EDR Contact: 05/02/2013

Next Scheduled EDR Contact: 07/01/2013 Data Release Frequency: Semi-Annually

AST: Aboveground Petroleum Storage Tank Facilities

Registered Aboveground Storage Tanks.

Date of Government Version: 08/01/2009 Date Data Arrived at EDR: 09/10/2009 Date Made Active in Reports: 10/01/2009

Number of Days to Update: 21

Source: State Water Resources Control Board

Telephone: 916-327-5092 Last EDR Contact: 04/08/2013

Next Scheduled EDR Contact: 07/22/2013
Data Release Frequency: Quarterly

INDIAN UST R10: Underground Storage Tanks on Indian Land

The Indian Underground Storage Tank (UST) database provides information about underground storage tanks on Indian land in EPA Region 10 (Alaska, Idaho, Oregon, Washington, and Tribal Nations).

Date of Government Version: 02/05/2013 Date Data Arrived at EDR: 02/06/2013 Date Made Active in Reports: 04/12/2013

Number of Days to Update: 65

Source: EPA Region 10 Telephone: 206-553-2857 Last EDR Contact: 04/29/2013

Next Scheduled EDR Contact: 08/12/2013 Data Release Frequency: Quarterly

INDIAN UST R9: Underground Storage Tanks on Indian Land

The Indian Underground Storage Tank (UST) database provides information about underground storage tanks on Indian land in EPA Region 9 (Arizona, California, Hawaii, Nevada, the Pacific Islands, and Tribal Nations).

Date of Government Version: 02/21/2013 Date Data Arrived at EDR: 02/26/2013 Date Made Active in Reports: 04/12/2013

Number of Days to Update: 45

Source: EPA Region 9 Telephone: 415-972-3368 Last EDR Contact: 04/29/2013

Next Scheduled EDR Contact: 08/12/2013
Data Release Frequency: Quarterly

INDIAN UST R8: Underground Storage Tanks on Indian Land

The Indian Underground Storage Tank (UST) database provides information about underground storage tanks on Indian land in EPA Region 8 (Colorado, Montana, North Dakota, South Dakota, Utah, Wyoming and 27 Tribal Nations).

Date of Government Version: 08/27/2012 Date Data Arrived at EDR: 08/28/2012 Date Made Active in Reports: 10/16/2012

Number of Days to Update: 49

Source: EPA Region 8 Telephone: 303-312-6137 Last EDR Contact: 04/29/2013

Next Scheduled EDR Contact: 08/12/2013 Data Release Frequency: Quarterly

INDIAN UST R7: Underground Storage Tanks on Indian Land

The Indian Underground Storage Tank (UST) database provides information about underground storage tanks on Indian land in EPA Region 7 (Iowa, Kansas, Missouri, Nebraska, and 9 Tribal Nations).

Date of Government Version: 12/31/2012 Date Data Arrived at EDR: 02/28/2013 Date Made Active in Reports: 04/12/2013

Number of Days to Update: 43

Source: EPA Region 7 Telephone: 913-551-7003 Last EDR Contact: 04/29/2013

Next Scheduled EDR Contact: 08/12/2013 Data Release Frequency: Varies

INDIAN UST R6: Underground Storage Tanks on Indian Land

The Indian Underground Storage Tank (UST) database provides information about underground storage tanks on Indian land in EPA Region 6 (Louisiana, Arkansas, Oklahoma, New Mexico, Texas and 65 Tribes).

Date of Government Version: 05/10/2011 Date Data Arrived at EDR: 05/11/2011 Date Made Active in Reports: 06/14/2011

Number of Days to Update: 34

Source: EPA Region 6 Telephone: 214-665-7591 Last EDR Contact: 04/29/2013

Next Scheduled EDR Contact: 08/12/2013 Data Release Frequency: Semi-Annually

INDIAN UST R5: Underground Storage Tanks on Indian Land

The Indian Underground Storage Tank (UST) database provides information about underground storage tanks on Indian land in EPA Region 5 (Michigan, Minnesota and Wisconsin and Tribal Nations).

Date of Government Version: 08/02/2012 Date Data Arrived at EDR: 08/03/2012 Date Made Active in Reports: 11/05/2012

Number of Days to Update: 94

Source: EPA Region 5 Telephone: 312-886-6136 Last EDR Contact: 04/29/2013

Next Scheduled EDR Contact: 08/12/2013 Data Release Frequency: Varies

INDIAN UST R4: Underground Storage Tanks on Indian Land

The Indian Underground Storage Tank (UST) database provides information about underground storage tanks on Indian land in EPA Region 4 (Alabama, Florida, Georgia, Kentucky, Mississippi, North Carolina, South Carolina, Tennessee and Tribal Nations)

Date of Government Version: 02/06/2013 Date Data Arrived at EDR: 02/08/2013 Date Made Active in Reports: 04/12/2013

Number of Days to Update: 63

Source: EPA Region 4 Telephone: 404-562-9424 Last EDR Contact: 04/29/2013

Next Scheduled EDR Contact: 08/12/2013 Data Release Frequency: Semi-Annually

INDIAN UST R1: Underground Storage Tanks on Indian Land

The Indian Underground Storage Tank (UST) database provides information about underground storage tanks on Indian land in EPA Region 1 (Connecticut, Maine, Massachusetts, New Hampshire, Rhode Island, Vermont and ten Tribal Nations).

Date of Government Version: 09/28/2012 Date Data Arrived at EDR: 11/07/2012 Date Made Active in Reports: 04/12/2013

Number of Days to Update: 156

Source: EPA, Region 1 Telephone: 617-918-1313 Last EDR Contact: 04/29/2013

Next Scheduled EDR Contact: 08/12/2013 Data Release Frequency: Varies

FEMA UST: Underground Storage Tank Listing

A listing of all FEMA owned underground storage tanks.

Date of Government Version: 01/01/2010 Date Data Arrived at EDR: 02/16/2010 Date Made Active in Reports: 04/12/2010

Number of Days to Update: 55

Source: FEMA Telephone: 202-646-5797 Last EDR Contact: 04/18/2013

Next Scheduled EDR Contact: 07/29/2013 Data Release Frequency: Varies

### State and tribal voluntary cleanup sites

INDIAN VCP R7: Voluntary Cleanup Priority Lisitng

A listing of voluntary cleanup priority sites located on Indian Land located in Region 7.

Date of Government Version: 03/20/2008 Date Data Arrived at EDR: 04/22/2008 Date Made Active in Reports: 05/19/2008

Number of Days to Update: 27

Source: EPA, Region 7 Telephone: 913-551-7365 Last EDR Contact: 04/20/2009

Next Scheduled EDR Contact: 07/20/2009 Data Release Frequency: Varies

VCP: Voluntary Cleanup Program Properties

Contains low threat level properties with either confirmed or unconfirmed releases and the project proponents have request that DTSC oversee investigation and/or cleanup activities and have agreed to provide coverage for DTSC's costs.

Date of Government Version: 03/13/2013 Date Data Arrived at EDR: 03/14/2013 Date Made Active in Reports: 03/27/2013

Number of Days to Update: 13

Source: Department of Toxic Substances Control

Telephone: 916-323-3400 Last EDR Contact: 05/07/2013

Next Scheduled EDR Contact: 08/19/2013 Data Release Frequency: Quarterly

INDIAN VCP R1: Voluntary Cleanup Priority Listing

A listing of voluntary cleanup priority sites located on Indian Land located in Region 1.

Date of Government Version: 09/28/2012 Date Data Arrived at EDR: 10/02/2012 Date Made Active in Reports: 10/16/2012

Number of Days to Update: 14

Source: EPA, Region 1 Telephone: 617-918-1102 Last EDR Contact: 04/05/2013

Next Scheduled EDR Contact: 07/15/2013 Data Release Frequency: Varies

# ADDITIONAL ENVIRONMENTAL RECORDS

### Local Brownfield lists

US BROWNFIELDS: A Listing of Brownfields Sites

Brownfields are real property, the expansion, redevelopment, or reuse of which may be complicated by the presence or potential presence of a hazardous substance, pollutant, or contaminant. Cleaning up and reinvesting in these properties takes development pressures off of undeveloped, open land, and both improves and protects the environment. Assessment, Cleanup and Redevelopment Exchange System (ACRES) stores information reported by EPA Brownfields grant recipients on brownfields properties assessed or cleaned up with grant funding as well as information on Targeted Brownfields Assessments performed by EPA Regions. A listing of ACRES Brownfield sites is obtained from Cleanups in My Community. Cleanups in My Community provides information on Brownfields properties for which information is reported back to EPA, as well as areas served by Brownfields grant programs.

Date of Government Version: 12/10/2012 Date Data Arrived at EDR: 12/11/2012 Date Made Active in Reports: 12/20/2012 Number of Days to Update: 9

Source: Environmental Protection Agency Telephone: 202-566-2777 Last EDR Contact: 03/26/2013

Next Scheduled EDR Contact: 07/08/2013 Data Release Frequency: Semi-Annually

# Local Lists of Landfill / Solid Waste Disposal Sites

ODI: Open Dump Inventory

An open dump is defined as a disposal facility that does not comply with one or more of the Part 257 or Part 258 Subtitle D Criteria.

Date of Government Version: 06/30/1985 Date Data Arrived at EDR: 08/09/2004 Date Made Active in Reports: 09/17/2004

Number of Days to Update: 39

Source: Environmental Protection Agency Telephone: 800-424-9346

Last EDR Contact: 06/09/2004 Next Scheduled EDR Contact: N/A

Data Release Frequency: No Update Planned

DEBRIS REGION 9: Torres Martinez Reservation Illegal Dump Site Locations

A listing of illegal dump sites location on the Torres Martinez Indian Reservation located in eastern Riverside

County and northern Imperial County, California.

Date of Government Version: 01/12/2009 Date Data Arrived at EDR: 05/07/2009 Date Made Active in Reports: 09/21/2009

Number of Days to Update: 137

Source: EPA, Region 9 Telephone: 415-947-4219 Last EDR Contact: 04/29/2013

Next Scheduled EDR Contact: 08/12/2013 Data Release Frequency: No Update Planned

#### WMUDS/SWAT: Waste Management Unit Database

Waste Management Unit Database System. WMUDS is used by the State Water Resources Control Board staff and the Regional Water Quality Control Boards for program tracking and inventory of waste management units. WMUDS is composed of the following databases: Facility Information, Scheduled Inspections Information, Waste Management Unit Information, SWAT Program Information, SWAT Report Summary Information, SWAT Report Summary Data, Chapter 15 (formerly Subchapter 15) Information, Chapter 15 Monitoring Parameters, TPCA Program Information, RCRA Program Information, Closure Information, and Interested Parties Information.

Date of Government Version: 04/01/2000 Date Data Arrived at EDR: 04/10/2000 Date Made Active in Reports: 05/10/2000

Number of Days to Update: 30

Source: State Water Resources Control Board

Telephone: 916-227-4448 Last EDR Contact: 05/10/2013

Next Scheduled EDR Contact: 08/26/2013 Data Release Frequency: No Update Planned

SWRCY: Recycler Database

A listing of recycling facilities in California.

Date of Government Version: 03/18/2013 Date Data Arrived at EDR: 03/19/2013 Date Made Active in Reports: 03/27/2013

Number of Days to Update: 8

Source: Department of Conservation

Telephone: 916-323-3836 Last EDR Contact: 03/19/2013

Next Scheduled EDR Contact: 07/01/2013 Data Release Frequency: Quarterly

HAULERS: Registered Waste Tire Haulers Listing A listing of registered waste tire haulers.

> Date of Government Version: 04/26/2013 Date Data Arrived at EDR: 04/26/2013 Date Made Active in Reports: 05/16/2013

Number of Days to Update: 20

Source: Integrated Waste Management Board

Telephone: 916-341-6422 Last EDR Contact: 05/20/2013

Next Scheduled EDR Contact: 09/02/2013 Data Release Frequency: Varies

INDIAN ODI: Report on the Status of Open Dumps on Indian Lands

Location of open dumps on Indian land.

Date of Government Version: 12/31/1998 Date Data Arrived at EDR: 12/03/2007 Date Made Active in Reports: 01/24/2008

Number of Days to Update: 52

Source: Environmental Protection Agency

Telephone: 703-308-8245 Last EDR Contact: 05/03/2013

Next Scheduled EDR Contact: 08/19/2013 Data Release Frequency: Varies

### Local Lists of Hazardous waste / Contaminated Sites

#### US CDL: Clandestine Drug Labs

A listing of clandestine drug lab locations. The U.S. Department of Justice ("the Department") provides this web site as a public service. It contains addresses of some locations where law enforcement agencies reported they found chemicals or other items that indicated the presence of either clandestine drug laboratories or dumpsites. In most cases, the source of the entries is not the Department, and the Department has not verified the entry and does not guarantee its accuracy. Members of the public must verify the accuracy of all entries by, for example, contacting local law enforcement and local health departments.

Date of Government Version: 03/04/2013 Date Data Arrived at EDR: 03/12/2013 Date Made Active in Reports: 05/10/2013

Number of Days to Update: 59

Source: Drug Enforcement Administration

Telephone: 202-307-1000 Last EDR Contact: 03/04/2013

Next Scheduled EDR Contact: 06/17/2013 Data Release Frequency: Quarterly

HIST CAL-SITES: Calsites Database

The Calsites database contains potential or confirmed hazardous substance release properties. In 1996, California EPA reevaluated and significantly reduced the number of sites in the Calsites database. No longer updated by the state agency. It has been replaced by ENVIROSTOR.

Date of Government Version: 08/08/2005 Date Data Arrived at EDR: 08/03/2006 Date Made Active in Reports: 08/24/2006

Number of Days to Update: 21

Source: Department of Toxic Substance Control

Telephone: 916-323-3400 Last EDR Contact: 02/23/2009

Next Scheduled EDR Contact: 05/25/2009 Data Release Frequency: No Update Planned

SCH: School Property Evaluation Program

This category contains proposed and existing school sites that are being evaluated by DTSC for possible hazardous materials contamination. In some cases, these properties may be listed in the CalSites category depending on the level of threat to public health and safety or the environment they pose.

Date of Government Version: 03/13/2013 Date Data Arrived at EDR: 03/14/2013 Date Made Active in Reports: 03/27/2013

Number of Days to Update: 13

Source: Department of Toxic Substances Control

Telephone: 916-323-3400 Last EDR Contact: 05/07/2013

Next Scheduled EDR Contact: 08/19/2013 Data Release Frequency: Quarterly

TOXIC PITS: Toxic Pits Cleanup Act Sites

Toxic PITS Cleanup Act Sites. TOXIC PITS identifies sites suspected of containing hazardous substances where cleanup has not yet been completed.

Date of Government Version: 07/01/1995 Date Data Arrived at EDR: 08/30/1995 Date Made Active in Reports: 09/26/1995

Number of Days to Update: 27

Source: State Water Resources Control Board

Telephone: 916-227-4364 Last EDR Contact: 01/26/2009

Next Scheduled EDR Contact: 04/27/2009 Data Release Frequency: No Update Planned

CDL: Clandestine Drug Labs

A listing of drug lab locations. Listing of a location in this database does not indicate that any illegal drug lab materials were or were not present there, and does not constitute a determination that the location either requires or does not require additional cleanup work.

Date of Government Version: 12/31/2012 Date Data Arrived at EDR: 04/03/2013 Date Made Active in Reports: 05/14/2013

Number of Days to Update: 41

Source: Department of Toxic Substances Control

Telephone: 916-255-6504 Last EDR Contact: 04/01/2013

Next Scheduled EDR Contact: 07/15/2013 Data Release Frequency: Varies

US HIST CDL: National Clandestine Laboratory Register

A listing of clandestine drug lab locations. The U.S. Department of Justice ("the Department") provides this web site as a public service. It contains addresses of some locations where law enforcement agencies reported they found chemicals or other items that indicated the presence of either clandestine drug laboratories or dumpsites. In most cases, the source of the entries is not the Department, and the Department has not verified the entry and does not guarantee its accuracy. Members of the public must verify the accuracy of all entries by, for example, contacting local law enforcement and local health departments.

Date of Government Version: 09/01/2007 Date Data Arrived at EDR: 11/19/2008 Date Made Active in Reports: 03/30/2009

Number of Days to Update: 131

Source: Drug Enforcement Administration

Telephone: 202-307-1000 Last EDR Contact: 03/23/2009

Next Scheduled EDR Contact: 06/22/2009 Data Release Frequency: No Update Planned

### Local Lists of Registered Storage Tanks

CA FID UST: Facility Inventory Database

The Facility Inventory Database (FID) contains a historical listing of active and inactive underground storage tank locations from the State Water Resource Control Board. Refer to local/county source for current data.

Date of Government Version: 10/31/1994 Date Data Arrived at EDR: 09/05/1995 Date Made Active in Reports: 09/29/1995

Number of Days to Update: 24

Source: California Environmental Protection Agency

Telephone: 916-341-5851 Last EDR Contact: 12/28/1998 Next Scheduled EDR Contact: N/A

Data Release Frequency: No Update Planned

UST MENDOCINO: Mendocino County UST Database

A listing of underground storage tank locations in Mendocino County.

Date of Government Version: 09/23/2009 Date Data Arrived at EDR: 09/23/2009 Date Made Active in Reports: 10/01/2009

Number of Days to Update: 8

Source: Department of Public Health

Telephone: 707-463-4466 Last EDR Contact: 03/04/2013

Next Scheduled EDR Contact: 06/17/2013 Data Release Frequency: Annually

HIST UST: Hazardous Substance Storage Container Database

The Hazardous Substance Storage Container Database is a historical listing of UST sites. Refer to local/county source for current data.

Source for current data.

Date of Government Version: 10/15/1990 Date Data Arrived at EDR: 01/25/1991 Date Made Active in Reports: 02/12/1991

Number of Days to Update: 18

Source: State Water Resources Control Board

Telephone: 916-341-5851 Last EDR Contact: 07/26/2001 Next Scheduled EDR Contact: N/A

Data Release Frequency: No Update Planned

SWEEPS UST: SWEEPS UST Listing

Statewide Environmental Evaluation and Planning System. This underground storage tank listing was updated and maintained by a company contacted by the SWRCB in the early 1990's. The listing is no longer updated or maintained.

The local agency is the contact for more information on a site on the SWEEPS list.

Date of Government Version: 06/01/1994 Date Data Arrived at EDR: 07/07/2005 Date Made Active in Reports: 08/11/2005

Number of Days to Update: 35

Source: State Water Resources Control Board

Telephone: N/A

Last EDR Contact: 06/03/2005 Next Scheduled EDR Contact: N/A

Data Release Frequency: No Update Planned

### Local Land Records

LIENS 2: CERCLA Lien Information

A Federal CERCLA ('Superfund') lien can exist by operation of law at any site or property at which EPA has spent Superfund monies. These monies are spent to investigate and address releases and threatened releases of contamination. CERCLIS provides information as to the identity of these sites and properties.

Date of Government Version: 02/06/2013 Date Data Arrived at EDR: 04/25/2013 Date Made Active in Reports: 05/10/2013

Number of Days to Update: 15

Source: Environmental Protection Agency

Telephone: 202-564-6023 Last EDR Contact: 04/29/2013

Next Scheduled EDR Contact: 08/12/2013
Data Release Frequency: Varies

LIENS: Environmental Liens Listing

A listing of property locations with environmental liens for California where DTSC is a lien holder.

Date of Government Version: 03/15/2013 Date Data Arrived at EDR: 03/15/2013 Date Made Active in Reports: 03/27/2013

Number of Days to Update: 12

Source: Department of Toxic Substances Control

Telephone: 916-323-3400 Last EDR Contact: 03/11/2013

Next Scheduled EDR Contact: 06/24/2013 Data Release Frequency: Varies

#### **DEED: Deed Restriction Listing**

Site Mitigation and Brownfields Reuse Program Facility Sites with Deed Restrictions & Hazardous Waste Management Program Facility Sites with Deed / Land Use Restriction. The DTSC Site Mitigation and Brownfields Reuse Program (SMBRP) list includes sites cleaned up under the program's oversight and generally does not include current or former hazardous waste facilities that required a hazardous waste facility permit. The list represents deed restrictions that are active. Some sites have multiple deed restrictions. The DTSC Hazardous Waste Management Program (HWMP) has developed a list of current or former hazardous waste facilities that have a recorded land use restriction at the local county recorder's office. The land use restrictions on this list were required by the DTSC HWMP as a result of the presence of hazardous substances that remain on site after the facility (or part of the facility) has been closed or cleaned up. The types of land use restriction include deed notice, deed restriction, or a land use restriction that binds current and future owners.

Date of Government Version: 03/11/2013 Date Data Arrived at EDR: 03/12/2013 Date Made Active in Reports: 03/25/2013

Number of Days to Update: 13

Source: Department of Toxic Substances Control

Telephone: 916-323-3400 Last EDR Contact: 03/12/2013

Next Scheduled EDR Contact: 06/24/2013 Data Release Frequency: Semi-Annually

#### Records of Emergency Release Reports

HMIRS: Hazardous Materials Information Reporting System

Hazardous Materials Incident Report System. HMIRS contains hazardous material spill incidents reported to DOT.

Date of Government Version: 12/31/2012 Date Data Arrived at EDR: 01/03/2013 Date Made Active in Reports: 02/27/2013

Number of Days to Update: 55

Source: U.S. Department of Transportation

Telephone: 202-366-4555 Last EDR Contact: 04/02/2013

Next Scheduled EDR Contact: 07/15/2013 Data Release Frequency: Annually

CHMIRS: California Hazardous Material Incident Report System

California Hazardous Material Incident Reporting System. CHMIRS contains information on reported hazardous material incidents (accidental releases or spills).

Date of Government Version: 12/06/2012 Date Data Arrived at EDR: 01/29/2013 Date Made Active in Reports: 03/19/2013

Number of Days to Update: 49

Source: Office of Emergency Services

Telephone: 916-845-8400 Last EDR Contact: 05/01/2013

Next Scheduled EDR Contact: 08/12/2013
Data Release Frequency: Varies

LDS: Land Disposal Sites Listing

The Land Disposal program regulates of waste discharge to land for treatment, storage and disposal in waste management

Date of Government Version: 03/18/2013 Date Data Arrived at EDR: 03/19/2013 Date Made Active in Reports: 03/27/2013

Number of Days to Update: 8

Source: State Water Qualilty Control Board

Telephone: 866-480-1028 Last EDR Contact: 05/02/2013

Next Scheduled EDR Contact: 07/01/2013 Data Release Frequency: Quarterly

MCS: Military Cleanup Sites Listing

The State Water Resources Control Board and nine Regional Water Quality Control Boards partner with the Department of Defense (DoD) through the Defense and State Memorandum of Agreement (DSMOA) to oversee the investigation and remediation of water quality issues at military facilities.

Date of Government Version: 03/18/2013 Date Data Arrived at EDR: 03/19/2013 Date Made Active in Reports: 03/27/2013

Number of Days to Update: 8

Source: State Water Resources Control Board

Telephone: 866-480-1028 Last EDR Contact: 05/02/2013

Next Scheduled EDR Contact: 07/01/2013 Data Release Frequency: Quarterly

SPILLS 90: SPILLS90 data from FirstSearch

Spills 90 includes those spill and release records available exclusively from FirstSearch databases. Typically, they may include chemical, oil and/or hazardous substance spills recorded after 1990. Duplicate records that are already included in EDR incident and release records are not included in Spills 90.

Date of Government Version: 06/06/2012 Date Data Arrived at EDR: 01/03/2013 Date Made Active in Reports: 02/22/2013

Number of Days to Update: 50

Source: FirstSearch Telephone: N/A

Last EDR Contact: 01/03/2013 Next Scheduled EDR Contact: N/A

Data Release Frequency: No Update Planned

#### Other Ascertainable Records

RCRA NonGen / NLR: RCRA - Non Generators

RCRAInfo is EPA's comprehensive information system, providing access to data supporting the Resource Conservation and Recovery Act (RCRA) of 1976 and the Hazardous and Solid Waste Amendments (HSWA) of 1984. The database includes selective information on sites which generate, transport, store, treat and/or dispose of hazardous waste as defined by the Resource Conservation and Recovery Act (RCRA). Non-Generators do not presently generate hazardous

Date of Government Version: 02/12/2013 Date Data Arrived at EDR: 02/15/2013 Date Made Active in Reports: 02/27/2013

Number of Days to Update: 12

Source: Environmental Protection Agency

Telephone: (415) 495-8895 Last EDR Contact: 05/02/2013

Next Scheduled EDR Contact: 07/15/2013 Data Release Frequency: Varies

DOT OPS: Incident and Accident Data

Department of Transporation, Office of Pipeline Safety Incident and Accident data.

Date of Government Version: 07/31/2012 Date Data Arrived at EDR: 08/07/2012 Date Made Active in Reports: 09/18/2012

Number of Days to Update: 42

Source: Department of Transporation, Office of Pipeline Safety

Telephone: 202-366-4595 Last EDR Contact: 05/07/2013

Next Scheduled EDR Contact: 08/19/2013 Data Release Frequency: Varies

DOD: Department of Defense Sites

This data set consists of federally owned or administered lands, administered by the Department of Defense, that have any area equal to or greater than 640 acres of the United States, Puerto Rico, and the U.S. Virgin Islands.

Date of Government Version: 12/31/2005 Date Data Arrived at EDR: 11/10/2006 Date Made Active in Reports: 01/11/2007

Number of Days to Update: 62

Source: USGS Telephone: 888-275-8747 Last EDR Contact: 04/19/2013

Next Scheduled EDR Contact: 07/29/2013 Data Release Frequency: Semi-Annually

FUDS: Formerly Used Defense Sites

The listing includes locations of Formerly Used Defense Sites properties where the US Army Corps of Engineers is actively working or will take necessary cleanup actions.

Date of Government Version: 12/31/2011 Date Data Arrived at EDR: 02/26/2013 Date Made Active in Reports: 03/13/2013

Number of Days to Update: 15

Source: U.S. Army Corps of Engineers

Telephone: 202-528-4285 Last EDR Contact: 03/11/2013

Next Scheduled EDR Contact: 06/24/2013 Data Release Frequency: Varies

CONSENT: Superfund (CERCLA) Consent Decrees

Major legal settlements that establish responsibility and standards for cleanup at NPL (Superfund) sites. Released periodically by United States District Courts after settlement by parties to litigation matters.

Date of Government Version: 12/31/2011 Date Data Arrived at EDR: 01/15/2013

Date Made Active in Reports: 03/13/2013

Number of Days to Update: 57

Source: Department of Justice, Consent Decree Library

Telephone: Varies

Last EDR Contact: 04/01/2013

Next Scheduled EDR Contact: 07/15/2013 Data Release Frequency: Varies

ROD: Records Of Decision

Record of Decision. ROD documents mandate a permanent remedy at an NPL (Superfund) site containing technical

and health information to aid in the cleanup.

Date of Government Version: 12/18/2012 Date Data Arrived at EDR: 03/13/2013 Date Made Active in Reports: 04/12/2013

Number of Days to Update: 30

Source: EPA

Telephone: 703-416-0223 Last EDR Contact: 03/13/2013

Next Scheduled EDR Contact: 06/24/2013 Data Release Frequency: Annually

UMTRA: Uranium Mill Tailings Sites

Uranium ore was mined by private companies for federal government use in national defense programs. When the mills shut down, large piles of the sand-like material (mill tailings) remain after uranium has been extracted from the ore. Levels of human exposure to radioactive materials from the piles are low; however, in some cases tailings were used as construction materials before the potential health hazards of the tailings were recognized.

Date of Government Version: 09/14/2010 Date Data Arrived at EDR: 10/07/2011 Date Made Active in Reports: 03/01/2012

Number of Days to Update: 146

Source: Department of Energy Telephone: 505-845-0011 Last EDR Contact: 02/25/2013

Next Scheduled EDR Contact: 06/10/2013 Data Release Frequency: Varies

US MINES: Mines Master Index File

Contains all mine identification numbers issued for mines active or opened since 1971. The data also includes violation information.

Date of Government Version: 02/05/2013 Date Data Arrived at EDR: 04/18/2013

Date Made Active in Reports: 05/10/2013 Number of Days to Update: 22

Telephone: 303-231-5959

Last EDR Contact: 03/06/2013

Next Scheduled EDR Contact: 06/17/2013 Data Release Frequency: Semi-Annually

Source: Department of Labor, Mine Safety and Health Administration

TRIS: Toxic Chemical Release Inventory System

Toxic Release Inventory System. TRIS identifies facilities which release toxic chemicals to the air, water and land in reportable quantities under SARA Title III Section 313.

Date of Government Version: 12/31/2009 Date Data Arrived at EDR: 09/01/2011 Date Made Active in Reports: 01/10/2012

Number of Days to Update: 131

Source: FPA

Telephone: 202-566-0250 Last EDR Contact: 02/26/2013

Next Scheduled EDR Contact: 06/10/2013 Data Release Frequency: Annually

TSCA: Toxic Substances Control Act

Toxic Substances Control Act. TSCA identifies manufacturers and importers of chemical substances included on the TSCA Chemical Substance Inventory list. It includes data on the production volume of these substances by plant

Date of Government Version: 12/31/2006 Date Data Arrived at EDR: 09/29/2010 Date Made Active in Reports: 12/02/2010

Number of Days to Update: 64

Source: FPA

Telephone: 202-260-5521 Last EDR Contact: 03/28/2013

Next Scheduled EDR Contact: 07/08/2013 Data Release Frequency: Every 4 Years

FTTS: FIFRA/ TSCA Tracking System - FIFRA (Federal Insecticide, Fungicide, & Rodenticide Act)/TSCA (Toxic Substances Control Act) FTTS tracks administrative cases and pesticide enforcement actions and compliance activities related to FIFRA, TSCA and EPCRA (Emergency Planning and Community Right-to-Know Act). To maintain currency, EDR contacts the

Agency on a quarterly basis.

Date of Government Version: 04/09/2009 Date Data Arrived at EDR: 04/16/2009 Date Made Active in Reports: 05/11/2009

Number of Days to Update: 25

Source: EPA/Office of Prevention, Pesticides and Toxic Substances

Telephone: 202-566-1667 Last EDR Contact: 02/25/2013

Next Scheduled EDR Contact: 06/10/2013 Data Release Frequency: Quarterly

FTTS INSP: FIFRA/ TSCA Tracking System - FIFRA (Federal Insecticide, Fungicide, & Rodenticide Act)/TSCA (Toxic Substances Control Act) A listing of FIFRA/TSCA Tracking System (FTTS) inspections and enforcements.

Date of Government Version: 04/09/2009 Date Data Arrived at EDR: 04/16/2009 Date Made Active in Reports: 05/11/2009

Number of Days to Update: 25

Source: EPA Telephone: 202-566-1667 Last EDR Contact: 02/25/2013

Next Scheduled EDR Contact: 06/10/2013 Data Release Frequency: Quarterly

### HIST FTTS: FIFRA/TSCA Tracking System Administrative Case Listing

A complete administrative case listing from the FIFRA/TSCA Tracking System (FTTS) for all ten EPA regions. The information was obtained from the National Compliance Database (NCDB). NCDB supports the implementation of FIFRA (Federal Insecticide, Fungicide, and Rodenticide Act) and TSCA (Toxic Substances Control Act). Some EPA regions are now closing out records. Because of that, and the fact that some EPA regions are not providing EPA Headquarters with updated records, it was decided to create a HIST FTTS database. It included records that may not be included in the newer FTTS database updates. This database is no longer updated.

Date of Government Version: 10/19/2006 Date Data Arrived at EDR: 03/01/2007 Date Made Active in Reports: 04/10/2007

Number of Days to Update: 40

Source: Environmental Protection Agency

Telephone: 202-564-2501 Last EDR Contact: 12/17/2007

Next Scheduled EDR Contact: 03/17/2008 Data Release Frequency: No Update Planned

# HIST FTTS INSP: FIFRA/TSCA Tracking System Inspection & Enforcement Case Listing

A complete inspection and enforcement case listing from the FIFRA/TSCA Tracking System (FTTS) for all ten EPA regions. The information was obtained from the National Compliance Database (NCDB). NCDB supports the implementation of FIFRA (Federal Insecticide, Fungicide, and Rodenticide Act) and TSCA (Toxic Substances Control Act). Some EPA regions are now closing out records. Because of that, and the fact that some EPA regions are not providing EPA Headquarters with updated records, it was decided to create a HIST FTTS database. It included records that may not be included in the newer FTTS database updates. This database is no longer updated.

Date of Government Version: 10/19/2006 Date Data Arrived at EDR: 03/01/2007 Date Made Active in Reports: 04/10/2007

Number of Days to Update: 40

Source: Environmental Protection Agency

Telephone: 202-564-2501 Last EDR Contact: 12/17/2008

Next Scheduled EDR Contact: 03/17/2008 Data Release Frequency: No Update Planned

# SSTS: Section 7 Tracking Systems

Section 7 of the Federal Insecticide, Fungicide and Rodenticide Act, as amended (92 Stat. 829) requires all registered pesticide-producing establishments to submit a report to the Environmental Protection Agency by March 1st each year. Each establishment must report the types and amounts of pesticides, active ingredients and devices being produced, and those having been produced and sold or distributed in the past year.

Date of Government Version: 12/31/2009 Date Data Arrived at EDR: 12/10/2010 Date Made Active in Reports: 02/25/2011

Number of Days to Update: 77

Source: EPA

Telephone: 202-564-4203 Last EDR Contact: 04/29/2013

Next Scheduled EDR Contact: 08/12/2013 Data Release Frequency: Annually

### ICIS: Integrated Compliance Information System

The Integrated Compliance Information System (ICIS) supports the information needs of the national enforcement and compliance program as well as the unique needs of the National Pollutant Discharge Elimination System (NPDES) program.

Date of Government Version: 07/20/2011 Date Data Arrived at EDR: 11/10/2011 Date Made Active in Reports: 01/10/2012

Number of Days to Update: 61

Source: Environmental Protection Agency

Telephone: 202-564-5088 Last EDR Contact: 04/15/2013

Next Scheduled EDR Contact: 07/29/2013 Data Release Frequency: Quarterly

#### PADS: PCB Activity Database System

PCB Activity Database. PADS Identifies generators, transporters, commercial storers and/or brokers and disposers of PCB's who are required to notify the EPA of such activities.

Date of Government Version: 11/01/2012 Date Data Arrived at EDR: 01/16/2013 Date Made Active in Reports: 05/10/2013

Number of Days to Update: 114

Source: EPA

Telephone: 202-566-0500 Last EDR Contact: 04/19/2013

Next Scheduled EDR Contact: 07/29/2013 Data Release Frequency: Annually

### MLTS: Material Licensing Tracking System

MLTS is maintained by the Nuclear Regulatory Commission and contains a list of approximately 8,100 sites which possess or use radioactive materials and which are subject to NRC licensing requirements. To maintain currency, EDR contacts the Agency on a quarterly basis.

Date of Government Version: 06/21/2011 Date Data Arrived at EDR: 07/15/2011 Date Made Active in Reports: 09/13/2011

Number of Days to Update: 60

Source: Nuclear Regulatory Commission

Telephone: 301-415-7169 Last EDR Contact: 03/11/2013

Next Scheduled EDR Contact: 06/24/2013 Data Release Frequency: Quarterly

### RADINFO: Radiation Information Database

The Radiation Information Database (RADINFO) contains information about facilities that are regulated by U.S. Environmental Protection Agency (EPA) regulations for radiation and radioactivity.

Date of Government Version: 04/09/2013 Date Data Arrived at EDR: 04/11/2013 Date Made Active in Reports: 05/10/2013

Number of Days to Update: 29

Source: Environmental Protection Agency

Telephone: 202-343-9775 Last EDR Contact: 04/11/2013

Next Scheduled EDR Contact: 07/22/2013 Data Release Frequency: Quarterly

# FINDS: Facility Index System/Facility Registry System

Facility Index System. FINDS contains both facility information and 'pointers' to other sources that contain more detail. EDR includes the following FINDS databases in this report: PCS (Permit Compliance System), AIRS (Aerometric Information Retrieval System), DOCKET (Enforcement Docket used to manage and track information on civil judicial enforcement cases for all environmental statutes), FURS (Federal Underground Injection Control), C-DOCKET (Criminal Docket System used to track criminal enforcement actions for all environmental statutes), FFIS (Federal Facilities Information System), STATE (State Environmental Laws and Statutes), and PADS (PCB Activity Data System).

Date of Government Version: 10/23/2011 Date Data Arrived at EDR: 12/13/2011 Date Made Active in Reports: 03/01/2012

Number of Days to Update: 79

Source: EPA

Telephone: (415) 947-8000 Last EDR Contact: 03/12/2013

Next Scheduled EDR Contact: 06/24/2013 Data Release Frequency: Quarterly

# RAATS: RCRA Administrative Action Tracking System

RCRA Administration Action Tracking System. RAATS contains records based on enforcement actions issued under RCRA pertaining to major violators and includes administrative and civil actions brought by the EPA. For administration actions after September 30, 1995, data entry in the RAATS database was discontinued. EPA will retain a copy of the database for historical records. It was necessary to terminate RAATS because a decrease in agency resources made it impossible to continue to update the information contained in the database.

Date of Government Version: 04/17/1995 Date Data Arrived at EDR: 07/03/1995 Date Made Active in Reports: 08/07/1995

Number of Days to Update: 35

Source: EPA

Telephone: 202-564-4104 Last EDR Contact: 06/02/2008

Next Scheduled EDR Contact: 09/01/2008 Data Release Frequency: No Update Planned

### RMP: Risk Management Plans

When Congress passed the Clean Air Act Amendments of 1990, it required EPA to publish regulations and guidance for chemical accident prevention at facilities using extremely hazardous substances. The Risk Management Program Rule (RMP Rule) was written to implement Section 112(r) of these amendments. The rule, which built upon existing industry codes and standards, requires companies of all sizes that use certain flammable and toxic substances to develop a Risk Management Program, which includes a(n): Hazard assessment that details the potential effects of an accidental release, an accident history of the last five years, and an evaluation of worst-case and alternative accidental releases; Prevention program that includes safety precautions and maintenance, monitoring, and employee training measures; and Emergency response program that spells out emergency health care, employee training measures and procedures for informing the public and response agencies (e.g the fire department) should an accident occur.

Date of Government Version: 05/08/2012 Date Data Arrived at EDR: 05/25/2012 Date Made Active in Reports: 07/10/2012

Number of Days to Update: 46

Source: Environmental Protection Agency

Telephone: 202-564-8600 Last EDR Contact: 04/29/2013

Next Scheduled EDR Contact: 08/12/2013 Data Release Frequency: Varies

#### BRS: Biennial Reporting System

The Biennial Reporting System is a national system administered by the EPA that collects data on the generation and management of hazardous waste. BRS captures detailed data from two groups: Large Quantity Generators (LQG) and Treatment, Storage, and Disposal Facilities.

Date of Government Version: 12/31/2011 Date Data Arrived at EDR: 02/26/2013 Date Made Active in Reports: 04/19/2013

Number of Days to Update: 52

Source: EPA/NTIS Telephone: 800-424-9346 Last EDR Contact: 02/26/2013

Next Scheduled EDR Contact: 06/10/2013 Data Release Frequency: Biennially

#### CA BOND EXP. PLAN: Bond Expenditure Plan

Department of Health Services developed a site-specific expenditure plan as the basis for an appropriation of Hazardous Substance Cleanup Bond Act funds. It is not updated.

Date of Government Version: 01/01/1989 Date Data Arrived at EDR: 07/27/1994 Date Made Active in Reports: 08/02/1994

Number of Days to Update: 6

Source: Department of Health Services

Telephone: 916-255-2118 Last EDR Contact: 05/31/1994 Next Scheduled EDR Contact: N/A

Data Release Frequency: No Update Planned

### NPDES: NPDES Permits Listing

A listing of NPDES permits, including stormwater.

Date of Government Version: 02/18/2013 Date Data Arrived at EDR: 02/18/2013 Date Made Active in Reports: 03/20/2013

Number of Days to Update: 30

Source: State Water Resources Control Board

Telephone: 916-445-9379 Last EDR Contact: 05/21/2013

Next Scheduled EDR Contact: 09/02/2013 Data Release Frequency: Quarterly

### UIC: UIC Listing

A listing of underground control injection wells.

Date of Government Version: 03/05/2013 Date Data Arrived at EDR: 03/19/2013 Date Made Active in Reports: 03/27/2013

Number of Days to Update: 8

Source: Deaprtment of Conservation Telephone: 916-445-2408

Last EDR Contact: 03/19/2013

Next Scheduled EDR Contact: 12/31/2012 Data Release Frequency: Varies

CORTESE: "Cortese" Hazardous Waste & Substances Sites List

The sites for the list are designated by the State Water Resource Control Board (LUST), the Integrated Waste Board (SWF/LS), and the Department of Toxic Substances Control (Cal-Sites).

Date of Government Version: 04/01/2013 Date Data Arrived at EDR: 04/02/2013 Date Made Active in Reports: 05/14/2013

Number of Days to Update: 42

Source: CAL EPA/Office of Emergency Information

Telephone: 916-323-3400 Last EDR Contact: 04/02/2013

Next Scheduled EDR Contact: 07/15/2013 Data Release Frequency: Quarterly

HIST CORTESE: Hazardous Waste & Substance Site List

The sites for the list are designated by the State Water Resource Control Board [LUST], the Integrated Waste Board [SWF/LS], and the Department of Toxic Substances Control [CALSITES]. This listing is no longer updated by the state agency.

Date of Government Version: 04/01/2001 Date Data Arrived at EDR: 01/22/2009 Date Made Active in Reports: 04/08/2009

Number of Days to Update: 76

Source: Department of Toxic Substances Control

Telephone: 916-323-3400 Last EDR Contact: 01/22/2009 Next Scheduled EDR Contact: N/A

Data Release Frequency: No Update Planned

NOTIFY 65: Proposition 65 Records

Listings of all Proposition 65 incidents reported to counties by the State Water Resources Control Board and the Regional Water Quality Control Board. This database is no longer updated by the reporting agency.

Date of Government Version: 10/21/1993 Date Data Arrived at EDR: 11/01/1993 Date Made Active in Reports: 11/19/1993

Number of Days to Update: 18

Source: State Water Resources Control Board

Telephone: 916-445-3846 Last EDR Contact: 03/25/2013

Next Scheduled EDR Contact: 07/08/2013 Data Release Frequency: No Update Planned

**DRYCLEANERS: Cleaner Facilities** 

A list of drycleaner related facilities that have EPA ID numbers. These are facilities with certain SIC codes: power laundries, family and commercial; garment pressing and cleaner's agents; linen supply; coin-operated laundries and cleaning; drycleaning plants, except rugs; carpet and upholster cleaning; industrial launderers; laundry and garment services.

Date of Government Version: 12/11/2012 Date Data Arrived at EDR: 12/12/2012 Date Made Active in Reports: 01/04/2013

Number of Days to Update: 23

Source: Department of Toxic Substance Control

Telephone: 916-327-4498 Last EDR Contact: 03/11/2013

Next Scheduled EDR Contact: 12/24/2012 Data Release Frequency: Annually

WIP: Well Investigation Program Case List

Well Investigation Program case in the San Gabriel and San Fernando Valley area.

Date of Government Version: 07/03/2009 Date Data Arrived at EDR: 07/21/2009 Date Made Active in Reports: 08/03/2009

Number of Days to Update: 13

Source: Los Angeles Water Quality Control Board

Telephone: 213-576-6726 Last EDR Contact: 04/01/2013

Next Scheduled EDR Contact: 07/15/2013 Data Release Frequency: Varies

**ENF: Enforcement Action Listing** 

A listing of Water Board Enforcement Actions. Formal is everything except Oral/Verbal Communication, Notice of Violation, Expedited Payment Letter, and Staff Enforcement Letter.

Date of Government Version: 04/26/2013 Date Data Arrived at EDR: 04/29/2013 Date Made Active in Reports: 05/16/2013

Number of Days to Update: 17

Source: State Water Resoruces Control Board

Telephone: 916-445-9379 Last EDR Contact: 04/26/2013

Next Scheduled EDR Contact: 08/12/2013

Data Release Frequency: Varies

#### HAZNET: Facility and Manifest Data

Facility and Manifest Data. The data is extracted from the copies of hazardous waste manifests received each year by the DTSC. The annual volume of manifests is typically 700,000 - 1,000,000 annually, representing approximately 350,000 - 500,000 shipments. Data are from the manifests submitted without correction, and therefore many contain some invalid values for data elements such as generator ID, TSD ID, waste category, and disposal method.

Date of Government Version: 12/31/2011 Date Data Arrived at EDR: 06/22/2012 Date Made Active in Reports: 07/06/2012

Number of Days to Update: 14

Source: California Environmental Protection Agency

Telephone: 916-255-1136 Last EDR Contact: 04/19/2013

Next Scheduled EDR Contact: 07/29/2013 Data Release Frequency: Annually

#### EMI: Emissions Inventory Data

Toxics and criteria pollutant emissions data collected by the ARB and local air pollution agencies.

Date of Government Version: 12/31/2008 Date Data Arrived at EDR: 09/29/2010 Date Made Active in Reports: 10/18/2010

Number of Days to Update: 19

Source: California Air Resources Board

Telephone: 916-322-2990 Last EDR Contact: 03/29/2013

Next Scheduled EDR Contact: 07/08/2013 Data Release Frequency: Varies

#### INDIAN RESERV: Indian Reservations

This map layer portrays Indian administered lands of the United States that have any area equal to or greater than 640 acres.

Date of Government Version: 12/31/2005 Date Data Arrived at EDR: 12/08/2006 Date Made Active in Reports: 01/11/2007

Number of Days to Update: 34

Source: USGS Telephone: 202-208-3710

Last EDR Contact: 04/19/2013

Next Scheduled EDR Contact: 07/29/2013 Data Release Frequency: Semi-Annually

### SCRD DRYCLEANERS: State Coalition for Remediation of Drycleaners Listing

The State Coalition for Remediation of Drycleaners was established in 1998, with support from the U.S. EPA Office of Superfund Remediation and Technology Innovation. It is comprised of representatives of states with established drycleaner remediation programs. Currently the member states are Alabama, Connecticut, Florida, Illinois, Kansas, Minnesota, Missouri, North Carolina, Oregon, South Carolina, Tennessee, Texas, and Wisconsin.

Date of Government Version: 03/07/2011 Date Data Arrived at EDR: 03/09/2011 Date Made Active in Reports: 05/02/2011

Number of Days to Update: 54

Source: Environmental Protection Agency

Telephone: 615-532-8599 Last EDR Contact: 05/06/2013

Next Scheduled EDR Contact: 08/05/2013 Data Release Frequency: Varies

### US FIN ASSUR: Financial Assurance Information

All owners and operators of facilities that treat, store, or dispose of hazardous waste are required to provide proof that they will have sufficient funds to pay for the clean up, closure, and post-closure care of their facilities.

Date of Government Version: 03/04/2013 Date Data Arrived at EDR: 03/15/2013 Date Made Active in Reports: 05/10/2013

Number of Days to Update: 56

Source: Environmental Protection Agency

Telephone: 202-566-1917 Last EDR Contact: 05/20/2013

Next Scheduled EDR Contact: 09/02/2013 Data Release Frequency: Quarterly

# PCB TRANSFORMER: PCB Transformer Registration Database

The database of PCB transformer registrations that includes all PCB registration submittals.

Date of Government Version: 02/01/2011 Date Data Arrived at EDR: 10/19/2011 Date Made Active in Reports: 01/10/2012

Number of Days to Update: 83

Source: Environmental Protection Agency

Telephone: 202-566-0517 Last EDR Contact: 05/03/2013

Next Scheduled EDR Contact: 08/12/2013

Data Release Frequency: Varies

PROC: Certified Processors Database A listing of certified processors.

> Date of Government Version: 03/18/2013 Date Data Arrived at EDR: 03/19/2013 Date Made Active in Reports: 03/27/2013

Number of Days to Update: 8

Source: Department of Conservation

Telephone: 916-323-3836 Last EDR Contact: 03/19/2013

Next Scheduled EDR Contact: 07/01/2013
Data Release Frequency: Quarterly

MWMP: Medical Waste Management Program Listing

The Medical Waste Management Program (MWMP) ensures the proper handling and disposal of medical waste by permitting and inspecting medical waste Offsite Treatment Facilities (PDF) and Transfer Stations (PDF) throughout the state. MWMP also oversees all Medical Waste Transporters.

Date of Government Version: 03/06/2013 Date Data Arrived at EDR: 03/12/2013 Date Made Active in Reports: 03/25/2013

Number of Days to Update: 13

Source: Department of Public Health

Telephone: 916-558-1784 Last EDR Contact: 03/11/2013

Next Scheduled EDR Contact: 06/24/2013 Data Release Frequency: Varies

COAL ASH DOE: Sleam-Electric Plan Operation Data

A listing of power plants that store ash in surface ponds.

Date of Government Version: 12/31/2005 Date Data Arrived at EDR: 08/07/2009 Date Made Active in Reports: 10/22/2009

Number of Days to Update: 76

Source: Department of Energy Telephone: 202-586-8719 Last EDR Contact: 04/18/2013

Next Scheduled EDR Contact: 07/29/2013 Data Release Frequency: Varies

COAL ASH EPA: Coal Combustion Residues Surface Impoundments List

A listing of coal combustion residues surface impoundments with high hazard potential ratings.

Date of Government Version: 08/17/2010 Date Data Arrived at EDR: 01/03/2011 Date Made Active in Reports: 03/21/2011

Number of Days to Update: 77

Source: Environmental Protection Agency

Telephone: N/A

Last EDR Contact: 03/15/2013

Next Scheduled EDR Contact: 06/24/2013 Data Release Frequency: Varies

HWT: Registered Hazardous Waste Transporter Database

A listing of hazardous waste transporters. In California, unless specifically exempted, it is unlawful for any person to transport hazardous wastes unless the person holds a valid registration issued by DTSC. A hazardous waste transporter registration is valid for one year and is assigned a unique registration number.

Date of Government Version: 04/15/2013 Date Data Arrived at EDR: 04/16/2013 Date Made Active in Reports: 05/17/2013

Number of Days to Update: 31

Source: Department of Toxic Substances Control

Telephone: 916-440-7145 Last EDR Contact: 04/16/2013

Next Scheduled EDR Contact: 07/29/2013 Data Release Frequency: Quarterly

HWP: EnviroStor Permitted Facilities Listing

Detailed information on permitted hazardous waste facilities and corrective action ("cleanups") tracked in EnviroStor.

Date of Government Version: 02/25/2013 Date Data Arrived at EDR: 02/26/2013 Date Made Active in Reports: 03/25/2013

Number of Days to Update: 27

Source: Department of Toxic Substances Control

Telephone: 916-323-3400 Last EDR Contact: 02/26/2013

Next Scheduled EDR Contact: 06/10/2013 Data Release Frequency: Quarterly

Financial Assurance 2: Financial Assurance Information Listing

A listing of financial assurance information for solid waste facilities. Financial assurance is intended to ensure that resources are available to pay for the cost of closure, post-closure care, and corrective measures if the owner or operator of a regulated facility is unable or unwilling to pay.

Date of Government Version: 02/19/2013 Date Data Arrived at EDR: 02/20/2013 Date Made Active in Reports: 03/20/2013

Number of Days to Update: 28

Source: California Integrated Waste Management Board

Telephone: 916-341-6066 Last EDR Contact: 05/20/2013

Next Scheduled EDR Contact: 09/02/2013 Data Release Frequency: Varies

Financial Assurance 1: Financial Assurance Information Listing

Financial Assurance information

Date of Government Version: 03/01/2007 Date Data Arrived at EDR: 06/01/2007 Date Made Active in Reports: 06/29/2007

Number of Days to Update: 28

Source: Department of Toxic Substances Control

Telephone: 916-255-3628 Last EDR Contact: 05/03/2013

Next Scheduled EDR Contact: 08/12/2013 Data Release Frequency: Varies

LEAD SMELTER 1: Lead Smelter Sites

A listing of former lead smelter site locations.

Date of Government Version: 01/29/2013 Date Data Arrived at EDR: 02/14/2013 Date Made Active in Reports: 02/27/2013

Number of Days to Update: 13

Source: Environmental Protection Agency

Telephone: 703-603-8787 Last EDR Contact: 04/08/2013

Next Scheduled EDR Contact: 07/22/2013 Data Release Frequency: Varies

LEAD SMELTER 2: Lead Smelter Sites

A list of several hundred sites in the U.S. where secondary lead smelting was done from 1931and 1964. These sites may pose a threat to public health through ingestion or inhalation of contaminated soil or dust

Date of Government Version: 04/05/2001 Date Data Arrived at EDR: 10/27/2010 Date Made Active in Reports: 12/02/2010

Number of Days to Update: 36

Source: American Journal of Public Health

Telephone: 703-305-6451 Last EDR Contact: 12/02/2009 Next Scheduled EDR Contact: N/A

Data Release Frequency: No Update Planned

2020 COR ACTION: 2020 Corrective Action Program List

The EPA has set ambitious goals for the RCRA Corrective Action program by creating the 2020 Corrective Action Universe. This RCRA cleanup baseline includes facilities expected to need corrective action. The 2020 universe contains a wide variety of sites. Some properties are heavily contaminated while others were contaminated but have since been cleaned up. Still others have not been fully investigated yet, and may require little or no remediation. Inclusion in the 2020 Universe does not necessarily imply failure on the part of a facility to meet its RCRA obligations.

Date of Government Version: 11/11/2011 Date Data Arrived at EDR: 05/18/2012 Date Made Active in Reports: 05/25/2012

Number of Days to Update: 7

Source: Environmental Protection Agency

Telephone: 703-308-4044 Last EDR Contact: 05/17/2013

Next Scheduled EDR Contact: 08/26/2013 Data Release Frequency: Varies

FEDLAND: Federal and Indian Lands

Federally and Indian administrated lands of the United States. Lands included are administrated by: Army Corps of Engineers, Bureau of Reclamation, National Wild and Scenic River, National Wildlife Refuge, Public Domain Land, Wilderness, Wilderness Study Area, Wildlife Management Area, Bureau of Indian Affairs, Bureau of Land Management, Department of Justice, Forest Service, Fish and Wildlife Service, National Park Service.

Date of Government Version: 12/31/2005 Date Data Arrived at EDR: 02/06/2006 Date Made Active in Reports: 01/11/2007

Number of Days to Update: 339

Source: U.S. Geological Survey Telephone: 888-275-8747 Last EDR Contact: 04/19/2013

Next Scheduled EDR Contact: 07/29/2013

Data Release Frequency: N/A

PRP: Potentially Responsible Parties

A listing of verified Potentially Responsible Parties

Date of Government Version: 12/02/2012 Date Data Arrived at EDR: 01/03/2013 Date Made Active in Reports: 03/13/2013

Number of Days to Update: 69

Source: EPA

Telephone: 202-564-6023 Last EDR Contact: 04/04/2013

Next Scheduled EDR Contact: 07/15/2013
Data Release Frequency: Quarterly

WDS: Waste Discharge System

Sites which have been issued waste discharge requirements.

Date of Government Version: 06/19/2007 Date Data Arrived at EDR: 06/20/2007 Date Made Active in Reports: 06/29/2007

Number of Days to Update: 9

Source: State Water Resources Control Board

Telephone: 916-341-5227 Last EDR Contact: 02/25/2013

Next Scheduled EDR Contact: 06/10/2013 Data Release Frequency: Quarterly

US AIRS (AFS): Aerometric Information Retrieval System Facility Subsystem (AFS)

The database is a sub-system of Aerometric Information Retrieval System (AIRS). AFS contains compliance data on air pollution point sources regulated by the U.S. EPA and/or state and local air regulatory agencies. This information comes from source reports by various stationary sources of air pollution, such as electric power plants, steel mills, factories, and universities, and provides information about the air pollutants they produce. Action, air program, air program pollutant, and general level plant data. It is used to track emissions and compliance data from industrial plants.

Date of Government Version: 01/23/2013 Date Data Arrived at EDR: 01/30/2013 Date Made Active in Reports: 05/10/2013

Number of Days to Update: 100

Source: EPA

Telephone: 202-564-5962 Last EDR Contact: 04/01/2013

Next Scheduled EDR Contact: 07/15/2013 Data Release Frequency: Annually

US AIRS MINOR: Air Facility System Data A listing of minor source facilities.

Date of Government Version: 01/23/2013 Date Data Arrived at EDR: 01/30/2013 Date Made Active in Reports: 05/10/2013

Number of Days to Update: 100

Source: EPA

Telephone: 202-564-5962 Last EDR Contact: 04/01/2013

Next Scheduled EDR Contact: 07/15/2013
Data Release Frequency: Annually

EPA WATCH LIST: EPA WATCH LIST

EPA maintains a "Watch List" to facilitate dialogue between EPA, state and local environmental agencies on enforcement matters relating to facilities with alleged violations identified as either significant or high priority. Being on the Watch List does not mean that the facility has actually violated the law only that an investigation by EPA or a state or local environmental agency has led those organizations to allege that an unproven violation has in fact occurred. Being on the Watch List does not represent a higher level of concern regarding the alleged violations that were detected, but instead indicates cases requiring additional dialogue between EPA, state and local agencies - primarily because of the length of time the alleged violation has gone unaddressed or unresolved.

Date of Government Version: 12/31/2012 Date Data Arrived at EDR: 02/18/2013 Date Made Active in Reports: 05/10/2013

Number of Days to Update: 81

Source: Environmental Protection Agency

Telephone: 617-520-3000 Last EDR Contact: 05/10/2013

Next Scheduled EDR Contact: 08/26/2013 Data Release Frequency: Quarterly

### **EDR HIGH RISK HISTORICAL RECORDS**

**EDR Exclusive Records** 

#### EDR MGP: EDR Proprietary Manufactured Gas Plants

The EDR Proprietary Manufactured Gas Plant Database includes records of coal gas plants (manufactured gas plants) compiled by EDR's researchers. Manufactured gas sites were used in the United States from the 1800's to 1950's to produce a gas that could be distributed and used as fuel. These plants used whale oil, rosin, coal, or a mixture of coal, oil, and water that also produced a significant amount of waste. Many of the byproducts of the gas production, such as coal tar (oily waste containing volatile and non-volatile chemicals), sludges, oils and other compounds are potentially hazardous to human health and the environment. The byproduct from this process was frequently disposed of directly at the plant site and can remain or spread slowly, serving as a continuous source of soil and groundwater contamination.

Date of Government Version: N/A

Date Data Arrived at EDR: N/A

Date Made Active in Reports: N/A

Source: EDR, Inc.

Telephone: N/A

Last EDR Contact: N/A

Number of Days to Update: N/A Next Scheduled EDR Contact: N/A

Data Release Frequency: No Update Planned

### EDR US Hist Auto Stat: EDR Exclusive Historic Gas Stations

EDR has searched selected national collections of business directories and has collected listings of potential gas station/filling station/service station sites that were available to EDR researchers. EDR's review was limited to those categories of sources that might, in EDR's opinion, include gas station/filling station/service station establishments. The categories reviewed included, but were not limited to gas, gas station, gasoline station, filling station, auto, automobile repair, auto service station, service station, etc. This database falls within a category of information EDR classifies as "High Risk Historical Records", or HRHR. EDR's HRHR effort presents unique and sometimes proprietary data about past sites and operations that typically create environmental concerns, but may not show up in current government records searches.

Date of Government Version: N/A
Date Data Arrived at EDR: N/A
Date Made Active in Reports: N/A

Source: EDR, Inc.
Telephone: N/A
Last EDR Contact: N/A

Number of Days to Update: N/A Next Scheduled EDR Contact: N/A Data Release Frequency: Varies

## EDR US Hist Cleaners: EDR Exclusive Historic Dry Cleaners

EDR has searched selected national collections of business directories and has collected listings of potential dry cleaner sites that were available to EDR researchers. EDR's review was limited to those categories of sources that might, in EDR's opinion, include dry cleaning establishments. The categories reviewed included, but were not limited to dry cleaners, cleaners, laundry, laundromat, cleaning/laundry, wash & dry etc. This database falls within a category of information EDR classifies as "High Risk Historical Records", or HRHR. EDR's HRHR effort presents unique and sometimes proprietary data about past sites and operations that typically create environmental concerns, but may not show up in current government records searches.

Date of Government Version: N/A

Date Data Arrived at EDR: N/A

Date Made Active in Reports: N/A

Source: EDR, Inc.

Telephone: N/A

Last EDR Contact: N/A

Number of Days to Update: N/A Next Scheduled EDR Contact: N/A Data Release Frequency: Varies

EDR US Hist Cleaners: EDR Proprietary Historic Dry Cleaners - Cole

Date of Government Version: N/A

Date Data Arrived at EDR: N/A

Date Made Active in Reports: N/A

Source: N/A

Telephone: N/A

Last EDR Contact: N/A

Number of Days to Update: N/A Next Scheduled EDR Contact: N/A Data Release Frequency: Varies

EDR US Hist Auto Stat: EDR Proprietary Historic Gas Stations - Cole

Date of Government Version: N/A

Date Data Arrived at EDR: N/A

Date Made Active in Reports: N/A

Source: N/A

Telephone: N/A

Last EDR Contact: N/A

Number of Days to Update: N/A Next Scheduled EDR Contact: N/A Data Release Frequency: Varies

#### **COUNTY RECORDS**

#### ALAMEDA COUNTY:

#### **Contaminated Sites**

A listing of contaminated sites overseen by the Toxic Release Program (oil and groundwater contamination from chemical releases and spills) and the Leaking Underground Storage Tank Program (soil and ground water contamination from leaking petroleum USTs).

Date of Government Version: 04/15/2013 Date Data Arrived at EDR: 04/16/2013 Date Made Active in Reports: 05/16/2013

Number of Days to Update: 30

Source: Alameda County Environmental Health Services

Telephone: 510-567-6700 Last EDR Contact: 04/01/2013

Next Scheduled EDR Contact: 07/15/2013 Data Release Frequency: Semi-Annually

### **Underground Tanks**

Underground storage tank sites located in Alameda county.

Date of Government Version: 04/15/2013 Date Data Arrived at EDR: 04/16/2013 Date Made Active in Reports: 05/16/2013

Number of Days to Update: 30

Source: Alameda County Environmental Health Services

Telephone: 510-567-6700 Last EDR Contact: 04/01/2013

Next Scheduled EDR Contact: 07/15/2013 Data Release Frequency: Semi-Annually

### AMADOR COUNTY:

CUPA Facility List Cupa Facility List

> Date of Government Version: 03/13/2013 Date Data Arrived at EDR: 03/14/2013 Date Made Active in Reports: 04/04/2013

Number of Days to Update: 21

Source: Amador County Environmental Health

Telephone: 209-223-6439 Last EDR Contact: 03/11/2013

Next Scheduled EDR Contact: 06/24/2013 Data Release Frequency: Varies

# BUTTE COUNTY:

CUPA Facility Listing
Cupa facility list.

Date of Government Version: 10/16/2012 Date Data Arrived at EDR: 10/17/2012 Date Made Active in Reports: 11/13/2012

Number of Days to Update: 27

Source: Public Health Department Telephone: 530-538-7149 Last EDR Contact: 04/26/2013

Next Scheduled EDR Contact: 04/29/2013 Data Release Frequency: Varies

### CALVERAS COUNTY:

CUPA Facility Listing
Cupa Facility Listing

Date of Government Version: 04/16/2013 Date Data Arrived at EDR: 04/17/2013 Date Made Active in Reports: 05/16/2013

Number of Days to Update: 29

Source: Calveras County Environmental Health

Telephone: 209-754-6399 Last EDR Contact: 04/15/2013

Next Scheduled EDR Contact: 07/15/2013 Data Release Frequency: Quarterly

# COLUSA COUNTY:

**CUPA Facility List** 

Cupa facility list.

Date of Government Version: 01/04/2013 Date Data Arrived at EDR: 01/14/2013 Date Made Active in Reports: 03/01/2013

Number of Days to Update: 46

Source: Health & Human Services Telephone: 530-458-0396 Last EDR Contact: 05/13/2013

Next Scheduled EDR Contact: 08/26/2013 Data Release Frequency: Varies

#### CONTRA COSTA COUNTY:

Site List

List includes sites from the underground tank, hazardous waste generator and business plan/2185 programs.

Date of Government Version: 04/09/2013 Date Data Arrived at EDR: 04/10/2013 Date Made Active in Reports: 05/14/2013

Number of Days to Update: 34

Source: Contra Costa Health Services Department

Telephone: 925-646-2286 Last EDR Contact: 05/06/2013

Next Scheduled EDR Contact: 08/19/2013 Data Release Frequency: Semi-Annually

### **DEL NORTE COUNTY:**

CUPA Facility List Cupa Facility list

> Date of Government Version: 01/09/2013 Date Data Arrived at EDR: 01/10/2013 Date Made Active in Reports: 02/25/2013

Number of Days to Update: 46

Source: Del Norte County Environmental Health Division

Telephone: 707-465-0426 Last EDR Contact: 05/06/2013

Next Scheduled EDR Contact: 08/19/2013 Data Release Frequency: Varies

## EL DORADO COUNTY:

CUPA Facility List
CUPA facility list.

Date of Government Version: 02/27/2013 Date Data Arrived at EDR: 02/28/2013 Date Made Active in Reports: 03/25/2013

Number of Days to Update: 25

Source: El Dorado County Environmental Management Department

Telephone: 530-621-6623 Last EDR Contact: 05/06/2013

Next Scheduled EDR Contact: 08/19/2013 Data Release Frequency: Varies

### FRESNO COUNTY:

CUPA Resources List

Certified Unified Program Agency. CUPA's are responsible for implementing a unified hazardous materials and hazardous waste management regulatory program. The agency provides oversight of businesses that deal with hazardous materials, operate underground storage tanks or aboveground storage tanks.

Date of Government Version: 03/31/2013 Date Data Arrived at EDR: 04/16/2013 Date Made Active in Reports: 05/16/2013

Number of Days to Update: 30

Source: Dept. of Community Health Telephone: 559-445-3271 Last EDR Contact: 04/15/2013

Next Scheduled EDR Contact: 07/29/2013 Data Release Frequency: Semi-Annually

# HUMBOLDT COUNTY:

CUPA Facility List CUPA facility list.

> Date of Government Version: 03/15/2013 Date Data Arrived at EDR: 03/19/2013 Date Made Active in Reports: 03/27/2013

Number of Days to Update: 8

Source: Humboldt County Environmental Health

Telephone: N/A

Last EDR Contact: 02/25/2013

Next Scheduled EDR Contact: 06/10/2013 Data Release Frequency: Varies

#### IMPERIAL COUNTY:

CUPA Facility List Cupa facility list.

> Date of Government Version: 05/01/2012 Date Data Arrived at EDR: 05/02/2012 Date Made Active in Reports: 06/11/2012

Number of Days to Update: 40

Source: San Diego Border Field Office

Telephone: 760-339-2777 Last EDR Contact: 04/29/2013

Next Scheduled EDR Contact: 08/12/2013 Data Release Frequency: Varies

### INYO COUNTY:

CUPA Facility List Cupa facility list.

> Date of Government Version: 06/26/2012 Date Data Arrived at EDR: 06/27/2012 Date Made Active in Reports: 08/17/2012

Number of Days to Update: 51

Source: Inyo County Environmental Health Services

Telephone: 760-878-0238 Last EDR Contact: 02/25/2013

Next Scheduled EDR Contact: 06/10/2013 Data Release Frequency: Varies

#### KERN COUNTY:

Underground Storage Tank Sites & Tank Listing Kern County Sites and Tanks Listing.

Date of Government Version: 08/31/2010 Date Data Arrived at EDR: 09/01/2010 Date Made Active in Reports: 09/30/2010

Number of Days to Update: 29

Source: Kern County Environment Health Services Department

Telephone: 661-862-8700 Last EDR Contact: 05/10/2013

Next Scheduled EDR Contact: 08/26/2013 Data Release Frequency: Quarterly

### KINGS COUNTY:

#### **CUPA Facility List**

A listing of sites included in the county?s Certified Unified Program Agency database. California?s Secretary for Environmental Protection established the unified hazardous materials and hazardous waste regulatory program as required by chapter 6.11 of the California Health and Safety Code. The Unified Program consolidates the administration, permits, inspections, and enforcement activities.

Date of Government Version: 02/12/2013 Date Data Arrived at EDR: 02/13/2013 Date Made Active in Reports: 03/21/2013

Number of Days to Update: 36

Source: Kings County Department of Public Health

Telephone: 559-584-1411 Last EDR Contact: 02/12/2013

Next Scheduled EDR Contact: 06/10/2013 Data Release Frequency: Varies

LAKE COUNTY:

**CUPA Facility List** 

Cupa facility list

Date of Government Version: 01/23/2013 Date Data Arrived at EDR: 01/25/2013 Date Made Active in Reports: 02/27/2013

Number of Days to Update: 33

Source: Lake County Environmental Health

Telephone: 707-263-1164 Last EDR Contact: 04/19/2013

Next Scheduled EDR Contact: 08/05/2013 Data Release Frequency: Varies

## LOS ANGELES COUNTY:

San Gabriel Valley Areas of Concern

San Gabriel Valley areas where VOC contamination is at or above the MCL as designated by region 9 EPA office.

Date of Government Version: 03/30/2009 Date Data Arrived at EDR: 03/31/2009 Date Made Active in Reports: 10/23/2009

Number of Days to Update: 206

Source: EPA Region 9 Telephone: 415-972-3178 Last EDR Contact: 05/10/2013

Next Scheduled EDR Contact: 07/01/2013

Data Release Frequency: No Update Planned

HMS: Street Number List

Industrial Waste and Underground Storage Tank Sites.

Date of Government Version: 10/31/2012 Date Data Arrived at EDR: 12/28/2012 Date Made Active in Reports: 01/25/2013

Number of Days to Update: 28

Source: Department of Public Works Telephone: 626-458-3517 Last EDR Contact: 04/15/2013

Next Scheduled EDR Contact: 07/29/2013 Data Release Frequency: Semi-Annually

List of Solid Waste Facilities

Solid Waste Facilities in Los Angeles County.

Date of Government Version: 04/24/2013 Date Data Arrived at EDR: 04/24/2013 Date Made Active in Reports: 05/17/2013

Number of Days to Update: 23

Source: La County Department of Public Works

Telephone: 818-458-5185 Last EDR Contact: 04/24/2013

Next Scheduled EDR Contact: 08/05/2013 Data Release Frequency: Varies

City of Los Angeles Landfills

Landfills owned and maintained by the City of Los Angeles.

Date of Government Version: 03/05/2009 Date Data Arrived at EDR: 03/10/2009 Date Made Active in Reports: 04/08/2009

Number of Days to Update: 29

Source: Engineering & Construction Division

Telephone: 213-473-7869 Last EDR Contact: 05/20/2013

Next Scheduled EDR Contact: 09/02/2013 Data Release Frequency: Varies

Site Mitigation List

Industrial sites that have had some sort of spill or complaint.

Date of Government Version: 01/30/2013 Date Data Arrived at EDR: 02/21/2013 Date Made Active in Reports: 03/25/2013

Number of Days to Update: 32

Source: Community Health Services Telephone: 323-890-7806

Last EDR Contact: 04/19/2013

Next Scheduled EDR Contact: 08/05/2013 Data Release Frequency: Annually

City of El Segundo Underground Storage Tank

Underground storage tank sites located in El Segundo city.

Date of Government Version: 04/22/2013 Date Data Arrived at EDR: 04/29/2013 Date Made Active in Reports: 05/17/2013

Number of Days to Update: 18

Source: City of El Segundo Fire Department

Telephone: 310-524-2236 Last EDR Contact: 04/19/2013

Next Scheduled EDR Contact: 08/05/2013 Data Release Frequency: Semi-Annually

City of Long Beach Underground Storage Tank

Underground storage tank sites located in the city of Long Beach.

Date of Government Version: 03/28/2003 Date Data Arrived at EDR: 10/23/2003 Date Made Active in Reports: 11/26/2003

Number of Days to Update: 34

Source: City of Long Beach Fire Department

Telephone: 562-570-2563 Last EDR Contact: 04/26/2013

Next Scheduled EDR Contact: 08/12/2013 Data Release Frequency: Annually

City of Torrance Underground Storage Tank

Underground storage tank sites located in the city of Torrance.

Date of Government Version: 04/15/2013 Date Data Arrived at EDR: 04/16/2013 Date Made Active in Reports: 05/17/2013

Number of Days to Update: 31

Source: City of Torrance Fire Department

Telephone: 310-618-2973 Last EDR Contact: 04/15/2013

Next Scheduled EDR Contact: 07/29/2013

Data Release Frequency: Semi-Annually

# MADERA COUNTY:

#### **CUPA Facility List**

A listing of sites included in the county?s Certified Unified Program Agency database. California?s Secretary for Environmental Protection established the unified hazardous materials and hazardous waste regulatory program as required by chapter 6.11 of the California Health and Safety Code. The Unified Program consolidates the administration, permits, inspections, and enforcement activities.

Date of Government Version: 04/15/2013 Date Data Arrived at EDR: 04/16/2013 Date Made Active in Reports: 05/17/2013

Number of Days to Update: 31

Source: Madera County Environmental Health

Telephone: 559-675-7823 Last EDR Contact: 04/01/2013

Next Scheduled EDR Contact: 06/10/2013 Data Release Frequency: Varies

## MARIN COUNTY:

Underground Storage Tank Sites

Currently permitted USTs in Marin County.

Date of Government Version: 11/26/2012 Date Data Arrived at EDR: 11/28/2012 Date Made Active in Reports: 01/21/2013

Number of Days to Update: 54

Source: Public Works Department Waste Management

Telephone: 415-499-6647 Last EDR Contact: 04/08/2013

Next Scheduled EDR Contact: 07/22/2013 Data Release Frequency: Semi-Annually

# MERCED COUNTY:

CUPA Facility List CUPA facility list.

> Date of Government Version: 02/25/2013 Date Data Arrived at EDR: 02/26/2013 Date Made Active in Reports: 03/25/2013

Number of Days to Update: 27

Source: Merced County Environmental Health

Telephone: 209-381-1094 Last EDR Contact: 02/25/2013

Next Scheduled EDR Contact: 06/10/2013 Data Release Frequency: Varies

## MONO COUNTY:

CUPA Facility List

**CUPA Facility List** 

Date of Government Version: 03/04/2013 Date Data Arrived at EDR: 03/08/2013 Date Made Active in Reports: 03/25/2013

Number of Days to Update: 17

Source: Mono County Health Department

Telephone: 760-932-5580 Last EDR Contact: 03/04/2013

Next Scheduled EDR Contact: 06/17/2013 Data Release Frequency: Varies

#### MONTEREY COUNTY:

**CUPA Facility Listing** 

CUPA Program listing from the Environmental Health Division.

Date of Government Version: 03/14/2013 Date Data Arrived at EDR: 03/15/2013 Date Made Active in Reports: 03/27/2013

Number of Days to Update: 12

Source: Monterey County Health Department

Telephone: 831-796-1297 Last EDR Contact: 02/25/2013

Next Scheduled EDR Contact: 06/10/2013 Data Release Frequency: Varies

#### NAPA COUNTY:

Sites With Reported Contamination

A listing of leaking underground storage tank sites located in Napa county.

Date of Government Version: 12/05/2011 Date Data Arrived at EDR: 12/06/2011 Date Made Active in Reports: 02/07/2012

Number of Days to Update: 63

Source: Napa County Department of Environmental Management

Telephone: 707-253-4269 Last EDR Contact: 03/04/2013

Next Scheduled EDR Contact: 06/17/2013

Data Release Frequency: No Update Planned

Closed and Operating Underground Storage Tank Sites

Underground storage tank sites located in Napa county.

Date of Government Version: 01/15/2008 Date Data Arrived at EDR: 01/16/2008 Date Made Active in Reports: 02/08/2008

Number of Days to Update: 23

Source: Napa County Department of Environmental Management

Telephone: 707-253-4269 Last EDR Contact: 03/04/2013

Next Scheduled EDR Contact: 06/17/2013 Data Release Frequency: No Update Planned

# NEVADA COUNTY:

CUPA Facility List
CUPA facility list.

Date of Government Version: 03/08/2013 Date Data Arrived at EDR: 03/08/2013 Date Made Active in Reports: 03/25/2013

Number of Days to Update: 17

Source: Community Development Agency

Telephone: 530-265-1467 Last EDR Contact: 05/17/2013

Next Scheduled EDR Contact: 08/19/2013 Data Release Frequency: Varies

### **ORANGE COUNTY:**

List of Industrial Site Cleanups

Petroleum and non-petroleum spills.

Date of Government Version: 02/04/2013 Date Data Arrived at EDR: 02/26/2013 Date Made Active in Reports: 03/20/2013

Number of Days to Update: 22

Source: Health Care Agency Telephone: 714-834-3446 Last EDR Contact: 05/10/2013

Next Scheduled EDR Contact: 08/26/2013 Data Release Frequency: Annually

List of Underground Storage Tank Cleanups

Orange County Underground Storage Tank Cleanups (LUST).

Date of Government Version: 02/04/2013 Date Data Arrived at EDR: 02/19/2013 Date Made Active in Reports: 03/20/2013

Number of Days to Update: 29

Source: Health Care Agency Telephone: 714-834-3446 Last EDR Contact: 05/10/2013

Next Scheduled EDR Contact: 08/26/2013 Data Release Frequency: Quarterly

List of Underground Storage Tank Facilities

Orange County Underground Storage Tank Facilities (UST).

Date of Government Version: 02/04/2013 Date Data Arrived at EDR: 02/18/2013 Date Made Active in Reports: 03/27/2013

Number of Days to Update: 37

Source: Health Care Agency Telephone: 714-834-3446 Last EDR Contact: 05/10/2013

Next Scheduled EDR Contact: 08/26/2013 Data Release Frequency: Quarterly

#### PLACER COUNTY:

Master List of Facilities

List includes aboveground tanks, underground tanks and cleanup sites.

Date of Government Version: 03/12/2013 Date Data Arrived at EDR: 03/13/2013 Date Made Active in Reports: 03/27/2013

Number of Days to Update: 14

Source: Placer County Health and Human Services

Telephone: 530-745-2363 Last EDR Contact: 03/11/2013

Next Scheduled EDR Contact: 06/24/2013 Data Release Frequency: Semi-Annually

# RIVERSIDE COUNTY:

Listing of Underground Tank Cleanup Sites

Riverside County Underground Storage Tank Cleanup Sites (LUST).

Date of Government Version: 04/23/2013 Date Data Arrived at EDR: 04/24/2013 Date Made Active in Reports: 05/17/2013

Number of Days to Update: 23

Source: Department of Environmental Health

Telephone: 951-358-5055 Last EDR Contact: 03/25/2013

Next Scheduled EDR Contact: 07/08/2013 Data Release Frequency: Quarterly

Underground Storage Tank Tank List

Underground storage tank sites located in Riverside county.

Date of Government Version: 04/23/2013 Date Data Arrived at EDR: 04/24/2013 Date Made Active in Reports: 05/16/2013

Number of Days to Update: 22

Source: Department of Environmental Health

Telephone: 951-358-5055 Last EDR Contact: 03/25/2013

Next Scheduled EDR Contact: 07/08/2013 Data Release Frequency: Quarterly

SACRAMENTO COUNTY:

Toxic Site Clean-Up List

List of sites where unauthorized releases of potentially hazardous materials have occurred.

Date of Government Version: 02/04/2013 Date Data Arrived at EDR: 04/11/2013 Date Made Active in Reports: 05/14/2013 Number of Days to Update: 33

Telephone: 916-875-8406 Last EDR Contact: 04/08/2013

Next Scheduled EDR Contact: 07/22/2013
Data Release Frequency: Quarterly

Master Hazardous Materials Facility List

Any business that has hazardous materials on site - hazardous material storage sites, underground storage tanks, waste generators.

Date of Government Version: 02/04/2013 Date Data Arrived at EDR: 04/12/2013 Date Made Active in Reports: 05/16/2013

Source: Sacramento County Environmental Management

Source: Sacramento County Environmental Management

Telephone: 916-875-8406 Last EDR Contact: 04/08/2013

Number of Days to Update: 34 Next Sc

Next Scheduled EDR Contact: 07/22/2013 Data Release Frequency: Quarterly

### SAN BERNARDINO COUNTY:

#### Hazardous Material Permits

This listing includes underground storage tanks, medical waste handlers/generators, hazardous materials handlers, hazardous waste generators, and waste oil generators/handlers.

Date of Government Version: 03/04/2013 Date Data Arrived at EDR: 03/05/2013 Date Made Active in Reports: 03/25/2013 Number of Days to Update: 20

Source: San Bernardino County Fire Department Hazardous Materials Division

Telephone: 909-387-3041 Last EDR Contact: 05/13/2013

Next Scheduled EDR Contact: 08/26/2013 Data Release Frequency: Quarterly

## SAN DIEGO COUNTY:

## Hazardous Materials Management Division Database

The database includes: HE58 - This report contains the business name, site address, business phone number, establishment 'H' permit number, type of permit, and the business status. HE17 - In addition to providing the same information provided in the HE58 listing, HE17 provides inspection dates, violations received by the establishment, hazardous waste generated, the quantity, method of storage, treatment/disposal of waste and the hauler, and information on underground storage tanks. Unauthorized Release List - Includes a summary of environmental contamination cases in San Diego County (underground tank cases, non-tank cases, groundwater contamination, and soil contamination are included.)

Date of Government Version: 08/17/2012 Date Data Arrived at EDR: 08/20/2012 Date Made Active in Reports: 10/03/2012 Number of Days to Update: 44 Source: Hazardous Materials Management Division

Telephone: 619-338-2268 Last EDR Contact: 04/29/2013

Next Scheduled EDR Contact: 06/24/2013 Data Release Frequency: Quarterly

#### Solid Waste Facilities

San Diego County Solid Waste Facilities.

Date of Government Version: 10/31/2012 Date Data Arrived at EDR: 11/06/2012 Date Made Active in Reports: 11/30/2012

Number of Days to Update: 24

Source: Department of Health Services

Telephone: 619-338-2209 Last EDR Contact: 04/26/2013

Next Scheduled EDR Contact: 08/12/2013 Data Release Frequency: Varies

#### **Environmental Case Listing**

The listing contains all underground tank release cases and projects pertaining to properties contaminated with hazardous substances that are actively under review by the Site Assessment and Mitigation Program.

Date of Government Version: 03/23/2010 Date Data Arrived at EDR: 06/15/2010 Date Made Active in Reports: 07/09/2010

Number of Days to Update: 24

Source: San Diego County Department of Environmental Health

Telephone: 619-338-2371 Last EDR Contact: 03/12/2013

Next Scheduled EDR Contact: 06/24/2013 Data Release Frequency: No Update Planned

#### SAN FRANCISCO COUNTY:

### Local Oversite Facilities

A listing of leaking underground storage tank sites located in San Francisco county.

Date of Government Version: 09/19/2008 Date Data Arrived at EDR: 09/19/2008 Date Made Active in Reports: 09/29/2008

Number of Days to Update: 10

Source: Department Of Public Health San Francisco County

Telephone: 415-252-3920 Last EDR Contact: 05/10/2013

Next Scheduled EDR Contact: 08/26/2013 Data Release Frequency: Quarterly

### Underground Storage Tank Information

Underground storage tank sites located in San Francisco county.

Date of Government Version: 11/29/2010 Date Data Arrived at EDR: 03/10/2011 Date Made Active in Reports: 03/15/2011

Number of Days to Update: 5

Source: Department of Public Health Telephone: 415-252-3920 Last EDR Contact: 05/10/2013

Next Scheduled EDR Contact: 08/26/2013 Data Release Frequency: Quarterly

### SAN JOAQUIN COUNTY:

# San Joaquin Co. UST

A listing of underground storage tank locations in San Joaquin county.

Date of Government Version: 03/25/2013 Date Data Arrived at EDR: 03/25/2013

Date Made Active in Reports: 04/18/2013

Number of Days to Update: 24

Source: Environmental Health Department

Telephone: N/A

Last EDR Contact: 03/25/2013

Next Scheduled EDR Contact: 07/08/2013 Data Release Frequency: Semi-Annually

## SAN LUIS OBISPO COUNTY:

### CUPA Facility List

Cupa Facility List.

Date of Government Version: 02/26/2013 Date Data Arrived at EDR: 02/26/2013 Date Made Active in Reports: 03/25/2013

Number of Days to Update: 27

Source: San Luis Obispo County Public Health Department

Telephone: 805-781-5596 Last EDR Contact: 02/25/2013

Next Scheduled EDR Contact: 06/10/2013 Data Release Frequency: Varies

#### SAN MATEO COUNTY:

## **Business Inventory**

List includes Hazardous Materials Business Plan, hazardous waste generators, and underground storage tanks.

Date of Government Version: 04/09/2013 Date Data Arrived at EDR: 04/10/2013 Date Made Active in Reports: 05/14/2013

Number of Days to Update: 34

Source: San Mateo County Environmental Health Services Division

Telephone: 650-363-1921 Last EDR Contact: 03/18/2013

Next Scheduled EDR Contact: 07/01/2013 Data Release Frequency: Annually

#### Fuel Leak List

A listing of leaking underground storage tank sites located in San Mateo county.

Date of Government Version: 03/18/2013 Date Data Arrived at EDR: 03/19/2013 Date Made Active in Reports: 03/27/2013

Number of Days to Update: 8

Source: San Mateo County Environmental Health Services Division

Telephone: 650-363-1921 Last EDR Contact: 03/18/2013

Next Scheduled EDR Contact: 07/01/2013 Data Release Frequency: Semi-Annually

### SANTA BARBARA COUNTY:

### **CUPA Facility Listing**

CUPA Program Listing from the Environmental Health Services division.

Date of Government Version: 09/08/2011 Date Data Arrived at EDR: 09/09/2011 Date Made Active in Reports: 10/07/2011

Number of Days to Update: 28

Source: Santa Barbara County Public Health Department

Telephone: 805-686-8167 Last EDR Contact: 05/20/2013

Next Scheduled EDR Contact: 06/10/2013 Data Release Frequency: Varies

### SANTA CLARA COUNTY:

# Cupa Facility List

Cupa facility list

Date of Government Version: 03/04/2013 Date Data Arrived at EDR: 03/05/2013 Date Made Active in Reports: 03/25/2013

Number of Days to Update: 20

Source: Department of Environmental Health

Telephone: 408-918-1973 Last EDR Contact: 03/04/2013

Next Scheduled EDR Contact: 06/17/2013 Data Release Frequency: Varies

## HIST LUST - Fuel Leak Site Activity Report

A listing of open and closed leaking underground storage tanks. This listing is no longer updated by the county. Leaking underground storage tanks are now handled by the Department of Environmental Health.

Date of Government Version: 03/29/2005 Date Data Arrived at EDR: 03/30/2005 Date Made Active in Reports: 04/21/2005

Number of Days to Update: 22

Source: Santa Clara Valley Water District

Telephone: 408-265-2600 Last EDR Contact: 03/23/2009

Next Scheduled EDR Contact: 06/22/2009 Data Release Frequency: No Update Planned

### LOP Listing

A listing of leaking underground storage tanks located in Santa Clara county.

Date of Government Version: 03/04/2013 Date Data Arrived at EDR: 03/06/2013 Date Made Active in Reports: 03/25/2013

Number of Days to Update: 19

Source: Department of Environmental Health

Telephone: 408-918-3417 Last EDR Contact: 03/04/2013

Next Scheduled EDR Contact: 06/17/2013 Data Release Frequency: Annually

# Hazardous Material Facilities

Hazardous material facilities, including underground storage tank sites.

Date of Government Version: 02/12/2013 Date Data Arrived at EDR: 02/14/2013 Date Made Active in Reports: 03/20/2013

Number of Days to Update: 34

Source: City of San Jose Fire Department

Telephone: 408-535-7694 Last EDR Contact: 05/13/2013

Next Scheduled EDR Contact: 08/26/2013 Data Release Frequency: Annually

### SANTA CRUZ COUNTY:

**CUPA Facility List** 

CUPA facility listing.

Date of Government Version: 02/26/2013 Date Data Arrived at EDR: 02/26/2013 Date Made Active in Reports: 03/20/2013

Number of Days to Update: 22

Source: Santa Cruz County Environmental Health

Telephone: 831-464-2761 Last EDR Contact: 02/25/2013

Next Scheduled EDR Contact: 06/10/2013

Data Release Frequency: Varies

## SHASTA COUNTY:

**CUPA Facility List** 

Cupa Facility List.

Date of Government Version: 03/15/2013 Date Data Arrived at EDR: 03/15/2013 Date Made Active in Reports: 03/27/2013

Number of Days to Update: 12

Source: Shasta County Department of Resource Management

Telephone: 530-225-5789 Last EDR Contact: 02/25/2013

Next Scheduled EDR Contact: 06/10/2013 Data Release Frequency: Varies

### SOLANO COUNTY:

Leaking Underground Storage Tanks

A listing of leaking underground storage tank sites located in Solano county.

Date of Government Version: 03/20/2013 Date Data Arrived at EDR: 03/28/2013 Date Made Active in Reports: 05/14/2013

Number of Days to Update: 47

Source: Solano County Department of Environmental Management

Telephone: 707-784-6770 Last EDR Contact: 03/18/2013

Next Scheduled EDR Contact: 07/01/2013 Data Release Frequency: Quarterly

**Underground Storage Tanks** 

Underground storage tank sites located in Solano county.

Date of Government Version: 03/20/2013 Date Data Arrived at EDR: 03/28/2013 Date Made Active in Reports: 05/13/2013

Number of Days to Update: 46

Source: Solano County Department of Environmental Management

Telephone: 707-784-6770 Last EDR Contact: 03/18/2013

Next Scheduled EDR Contact: 07/01/2013 Data Release Frequency: Quarterly

# SONOMA COUNTY:

Cupa Facility List
Cupa Facility list

Date of Government Version: 04/01/2013 Date Data Arrived at EDR: 04/03/2013 Date Made Active in Reports: 05/14/2013

Number of Days to Update: 41

Source: County of Sonoma Fire & Emergency Services Department

Telephone: 707-565-1174 Last EDR Contact: 04/01/2013

Next Scheduled EDR Contact: 07/15/2013 Data Release Frequency: Varies

Leaking Underground Storage Tank Sites

A listing of leaking underground storage tank sites located in Sonoma county.

Date of Government Version: 04/02/2013 Date Data Arrived at EDR: 04/03/2013 Date Made Active in Reports: 05/14/2013

Number of Days to Update: 41

Source: Department of Health Services

Telephone: 707-565-6565 Last EDR Contact: 04/01/2013

Next Scheduled EDR Contact: 07/15/2013 Data Release Frequency: Quarterly

#### SUTTER COUNTY:

**Underground Storage Tanks** 

Underground storage tank sites located in Sutter county.

Date of Government Version: 03/13/2013 Date Data Arrived at EDR: 03/14/2013 Date Made Active in Reports: 03/27/2013

Number of Days to Update: 13

Source: Sutter County Department of Agriculture

Telephone: 530-822-7500 Last EDR Contact: 03/11/2013

Next Scheduled EDR Contact: 06/24/2013 Data Release Frequency: Semi-Annually

### TUOLUMNE COUNTY:

**CUPA Facility List** Cupa facility list

> Date of Government Version: 01/14/2013 Date Data Arrived at EDR: 01/16/2013 Date Made Active in Reports: 02/27/2013

Number of Days to Update: 42

Source: Divison of Environmental Health

Telephone: 209-533-5633 Last EDR Contact: 05/15/2013

Next Scheduled EDR Contact: 07/29/2013 Data Release Frequency: Varies

# VENTURA COUNTY:

Business Plan, Hazardous Waste Producers, and Operating Underground Tanks

The BWT list indicates by site address whether the Environmental Health Division has Business Plan (B), Waste Producer (W), and/or Underground Tank (T) information.

Date of Government Version: 03/30/2012 Date Data Arrived at EDR: 05/25/2012 Date Made Active in Reports: 07/06/2012

Number of Days to Update: 42

Source: Ventura County Environmental Health Division

Telephone: 805-654-2813 Last EDR Contact: 05/20/2013

Next Scheduled EDR Contact: 09/02/2013 Data Release Frequency: Quarterly

### Inventory of Illegal Abandoned and Inactive Sites

Ventura County Inventory of Closed, Illegal Abandoned, and Inactive Sites.

Date of Government Version: 12/01/2011 Date Data Arrived at EDR: 12/01/2011 Date Made Active in Reports: 01/19/2012

Number of Days to Update: 49

Source: Environmental Health Division Telephone: 805-654-2813

Last EDR Contact: 04/08/2013

Next Scheduled EDR Contact: 07/22/2013 Data Release Frequency: Annually

#### Listing of Underground Tank Cleanup Sites

Ventura County Underground Storage Tank Cleanup Sites (LUST).

Date of Government Version: 05/29/2008 Date Data Arrived at EDR: 06/24/2008 Date Made Active in Reports: 07/31/2008

Number of Days to Update: 37

Source: Environmental Health Division Telephone: 805-654-2813

Last EDR Contact: 02/18/2013

Next Scheduled EDR Contact: 06/03/2013 Data Release Frequency: Quarterly

#### Medical Waste Program List

To protect public health and safety and the environment from potential exposure to disease causing agents, the Environmental Health Division Medical Waste Program regulates the generation, handling, storage, treatment and disposal of medical waste throughout the County.

Date of Government Version: 01/28/2013 Date Data Arrived at EDR: 02/01/2013 Date Made Active in Reports: 03/20/2013

Number of Days to Update: 47

Source: Ventura County Resource Management Agency

Telephone: 805-654-2813 Last EDR Contact: 01/29/2013

Next Scheduled EDR Contact: 05/13/2013 Data Release Frequency: Quarterly

#### Underground Tank Closed Sites List

Ventura County Operating Underground Storage Tank Sites (UST)/Underground Tank Closed Sites List.

Date of Government Version: 03/01/2013 Date Data Arrived at EDR: 03/28/2013 Date Made Active in Reports: 05/13/2013

Number of Days to Update: 46

Source: Environmental Health Division Telephone: 805-654-2813

Last EDR Contact: 03/18/2013

Next Scheduled EDR Contact: 07/01/2013 Data Release Frequency: Quarterly

## YOLO COUNTY:

Underground Storage Tank Comprehensive Facility Report
Underground storage tank sites located in Yolo county.

Date of Government Version: 03/25/2013 Date Data Arrived at EDR: 03/29/2013 Date Made Active in Reports: 05/13/2013 Number of Days to Update: 45 Source: Yolo County Department of Health Telephone: 530-666-8646 Last EDR Contact: 03/25/2013

Next Scheduled EDR Contact: 07/08/2013 Data Release Frequency: Annually

## YUBA COUNTY:

**CUPA Facility List** 

CUPA facility listing for Yuba County.

Date of Government Version: 03/05/2013 Date Data Arrived at EDR: 03/06/2013 Date Made Active in Reports: 03/25/2013

Number of Days to Update: 19

Source: Yuba County Environmental Health Department

Telephone: 530-749-7523 Last EDR Contact: 05/20/2013

Next Scheduled EDR Contact: 08/19/2013 Data Release Frequency: Varies

# OTHER DATABASE(S)

Depending on the geographic area covered by this report, the data provided in these specialty databases may or may not be complete. For example, the existence of wetlands information data in a specific report does not mean that all wetlands in the area covered by the report are included. Moreover, the absence of any reported wetlands information does not necessarily mean that wetlands do not exist in the area covered by the report.

## CT MANIFEST: Hazardous Waste Manifest Data

Facility and manifest data. Manifest is a document that lists and tracks hazardous waste from the generator through transporters to a tsd facility.

Date of Government Version: 02/18/2013 Date Data Arrived at EDR: 02/18/2013 Date Made Active in Reports: 03/21/2013

Number of Days to Update: 31

Source: Department of Energy & Environmental Protection

Telephone: 860-424-3375 Last EDR Contact: 05/21/2013

Next Scheduled EDR Contact: 09/02/2013 Data Release Frequency: Annually

NJ MANIFEST: Manifest Information

Hazardous waste manifest information.

Date of Government Version: 12/31/2011 Date Data Arrived at EDR: 07/19/2012

Date Made Active in Reports: 08/28/2012

Number of Days to Update: 40

Source: Department of Environmental Protection

Telephone: N/A

Last EDR Contact: 04/19/2013

Next Scheduled EDR Contact: 07/29/2013
Data Release Frequency: Annually

NY MANIFEST: Facility and Manifest Data

Manifest is a document that lists and tracks hazardous waste from the generator through transporters to a TSD

facility.

Date of Government Version: 02/01/2013 Date Data Arrived at EDR: 02/07/2013 Date Made Active in Reports: 03/15/2013

Number of Days to Update: 36

Source: Department of Environmental Conservation

Telephone: 518-402-8651 Last EDR Contact: 05/09/2013

Next Scheduled EDR Contact: 08/19/2013 Data Release Frequency: Annually

PA MANIFEST: Manifest Information

Hazardous waste manifest information.

Date of Government Version: 12/31/2011 Date Data Arrived at EDR: 07/23/2012 Date Made Active in Reports: 09/18/2012

Number of Days to Update: 57

Source: Department of Environmental Protection

Telephone: 717-783-8990 Last EDR Contact: 04/23/2013

Next Scheduled EDR Contact: 08/05/2013 Data Release Frequency: Annually

RI MANIFEST: Manifest information

Hazardous waste manifest information

Date of Government Version: 12/31/2011 Date Data Arrived at EDR: 06/22/2012 Date Made Active in Reports: 07/31/2012

Number of Days to Update: 39

Source: Department of Environmental Management

Telephone: 401-222-2797 Last EDR Contact: 02/25/2013

Next Scheduled EDR Contact: 06/10/2013

Data Release Frequency: Annually

WI MANIFEST: Manifest Information

Hazardous waste manifest information.

Date of Government Version: 12/31/2011 Date Data Arrived at EDR: 07/19/2012 Date Made Active in Reports: 09/27/2012

Number of Days to Update: 70

Telephone: N/A Last EDR Contact: 03/18/2013

Next Scheduled EDR Contact: 07/01/2013

Source: Department of Natural Resources

Data Release Frequency: Annually

Oil/Gas Pipelines: This data was obtained by EDR from the USGS in 1994. It is referred to by USGS as GeoData Digital Line Graphs from 1:100,000-Scale Maps. It was extracted from the transportation category including some oil, but primarily gas pipelines.

Electric Power Transmission Line Data

Source: Rextag Strategies Corp. Telephone: (281) 769-2247

U.S. Electric Transmission and Power Plants Systems Digital GIS Data

Sensitive Receptors: There are individuals deemed sensitive receptors due to their fragile immune systems and special sensitivity to environmental discharges. These sensitive receptors typically include the elderly, the sick, and children. While the location of all sensitive receptors cannot be determined, EDR indicates those buildings and facilities - schools, daycares, hospitals, medical centers, and nursing homes - where individuals who are sensitive receptors are likely to be located.

AHA Hospitals:

Source: American Hospital Association, Inc.

Telephone: 312-280-5991

The database includes a listing of hospitals based on the American Hospital Association's annual survey of hospitals.

Medical Centers: Provider of Services Listing

Source: Centers for Medicare & Medicaid Services

Telephone: 410-786-3000

A listing of hospitals with Medicare provider number, produced by Centers of Medicare & Medicaid Services,

a federal agency within the U.S. Department of Health and Human Services.

Nursing Homes

Source: National Institutes of Health

Telephone: 301-594-6248

Information on Medicare and Medicaid certified nursing homes in the United States.

Public Schools

Source: National Center for Education Statistics

Telephone: 202-502-7300

The National Center for Education Statistics' primary database on elementary

and secondary public education in the United States. It is a comprehensive, annual, national statistical database of all public elementary and secondary schools and school districts, which contains data that are comparable across all states.

Private Schools

Source: National Center for Education Statistics

Telephone: 202-502-7300

The National Center for Education Statistics' primary database on private school locations in the United States.

Daycare Centers: Licensed Facilities Source: Department of Social Services

Telephone: 916-657-4041

Flood Zone Data: This data, available in select counties across the country, was obtained by EDR in 2003 & 2011 from the Federal Emergency Management Agency (FEMA). Data depicts 100-year and 500-year flood zones as defined by FEMA.

NWI: National Wetlands Inventory. This data, available in select counties across the country, was obtained by EDR in 2002 and 2005 from the U.S. Fish and Wildlife Service.

Scanned Digital USGS 7.5' Topographic Map (DRG)

Source: United States Geologic Survey

A digital raster graphic (DRG) is a scanned image of a U.S. Geological Survey topographic map. The map images are made by scanning published paper maps on high-resolution scanners. The raster image is georeferenced and fit to the Universal Transverse Mercator (UTM) projection.

# STREET AND ADDRESS INFORMATION

© 2010 Tele Atlas North America, Inc. All rights reserved. This material is proprietary and the subject of copyright protection and other intellectual property rights owned by or licensed to Tele Atlas North America, Inc. The use of this material is subject to the terms of a license agreement. You will be held liable for any unauthorized copying or disclosure of this material.

# **APPENDIX B**

# PHOTOGRAPHIC DOCUMENTATION



Photograph 1: Looking north at Segment 1.



**Photograph 2:** Looking south at Segment 1.



Photograph 3: Looking at the San Bernardino Substation.



Photograph 4: Looking southwest at Segment 2.



Photograph 5: Looking southwest at the Vista substation.



Photograph 6: Looking west at the Vista substation.



Photograph 7: Looking northwest at Segment 3.



Photograph 8: Looking west at Casco substation.



Photograph 9: Looking southwest at adjacent San Timoteo landfill.



Photograph 10: Looking west at petroleum pipeline adjacent to Segment 3.



Photograph 11: Looking east at Segment 4.



Photograph 12: Looking west at Segment 4.



Photograph 13: Looking south at adjacent water well located along Segment 4.



Photograph 14: Looking northwest at adjacent construction yard along Segment 4.



Photograph 15: Looking northwest at Segment 5.



Photograph 16: Looking west along access road Segment 5.



Photograph 17: Looking east at Devers substation.



Photograph 18: Looking west at Segment 6 along Devers substation.



Photograph 19: Water Well A along Segment 6.



Photograph 20: Water well B along Segment 6.