


Aspen
Environmental Group

Source: PG&E, 2012.

1

Figure 4-4

Typical Three Bank Substation



Source: PG&E, 2010.





1. Old Redwood Highway near Highway 101 offramp looking north



3. Old Redwood Highway near Bisacno Road looking south *



2. Old Redwood Highway near corner of site looking north



4. Herb Road near corner of site looking east



*Simulation view

Source: PG&E, 2011.

Figure 5.1-1
Windsor Substation
Site Photographs

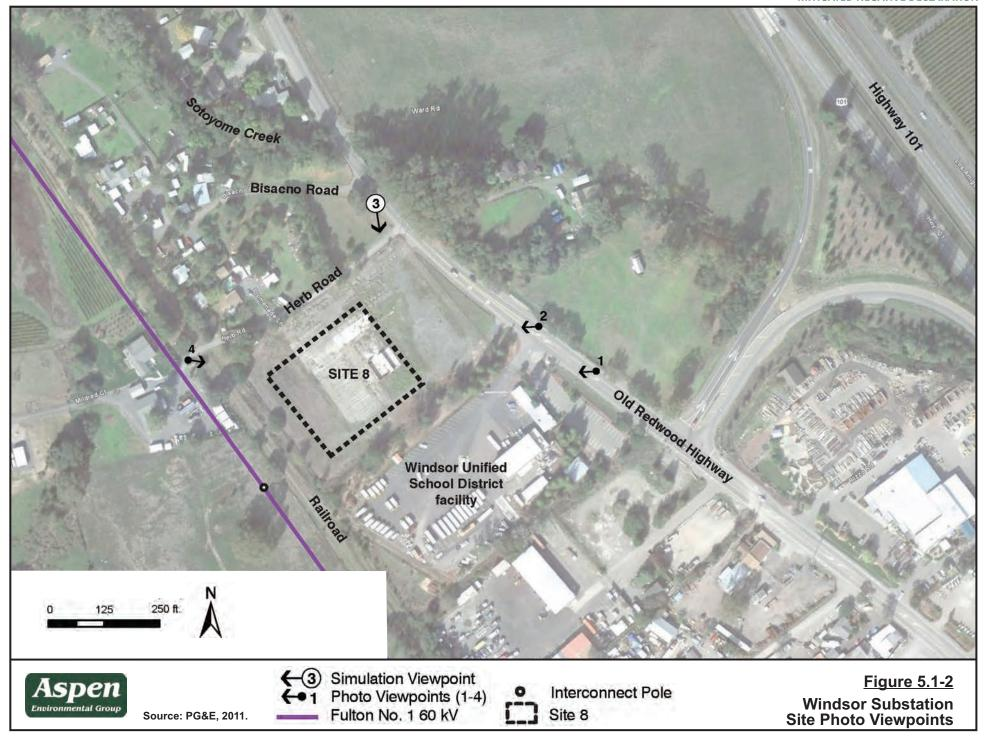






Figure 5.1-3

Windsor Substation Site Conceptual Landscape Plan



Existing view from Old Redwood Highway looking south



Figure 5.1-4A
Existing View of Windsor Substation Site



Visual simulation of proposed project without landscaping



Figure 5.1-4B
Visual Simulation
Without Landscaping

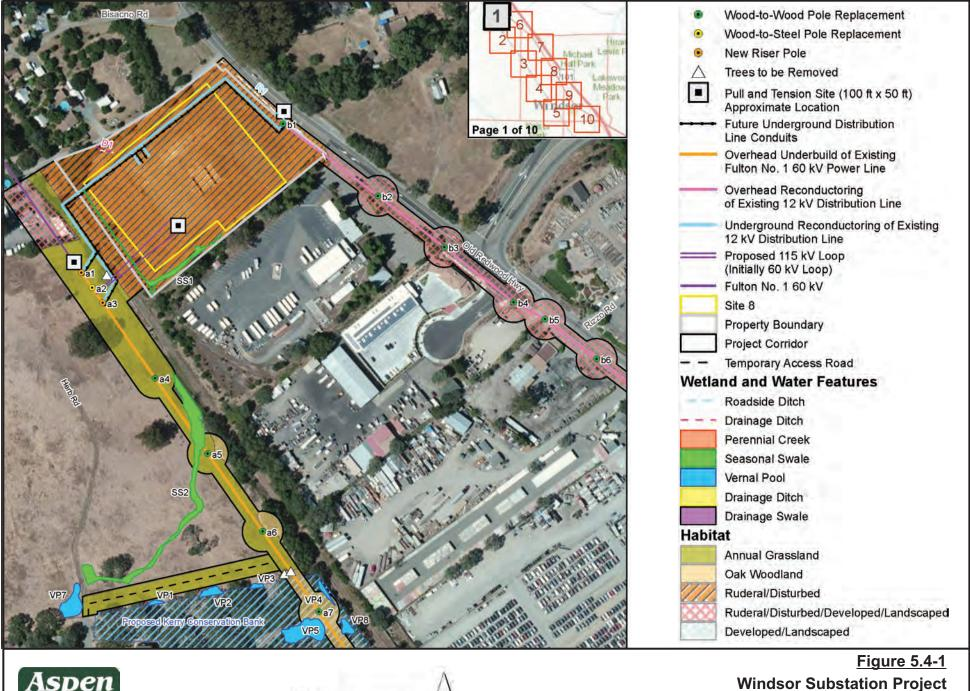


Visual simulation of proposed project with landscaping shown at 8 years maturity



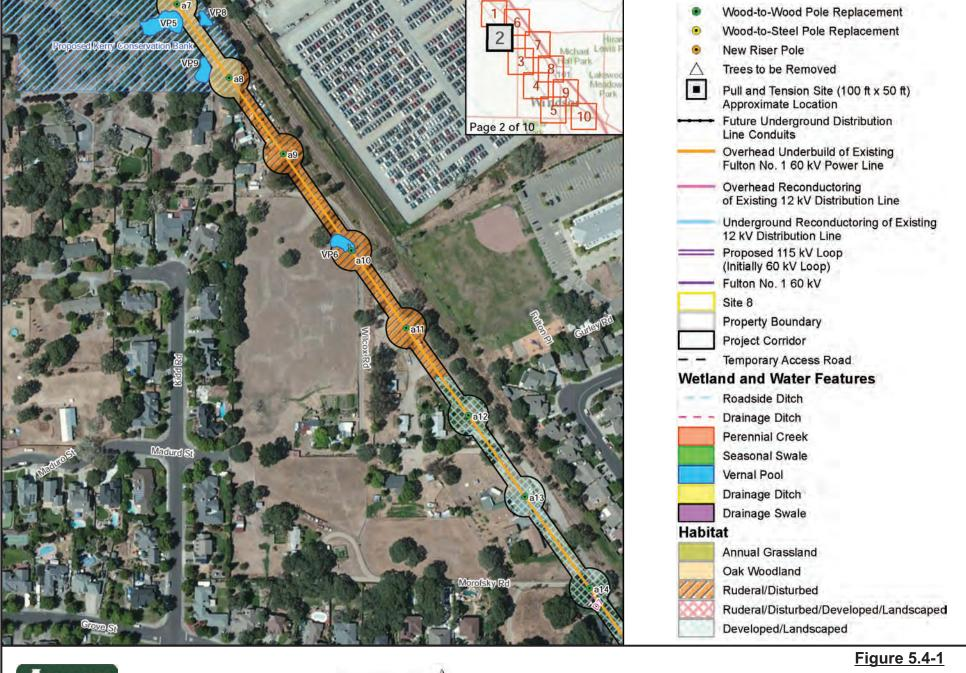
Figure 5.1-4C
Visual Simulation
With Landscaping

Map 1



Source: PG&E, 2012.

Biological Resources Mapset



Source: PG&E, 2012.

Environmental Group

52.5 125 250



Source: PG&E, 2012.



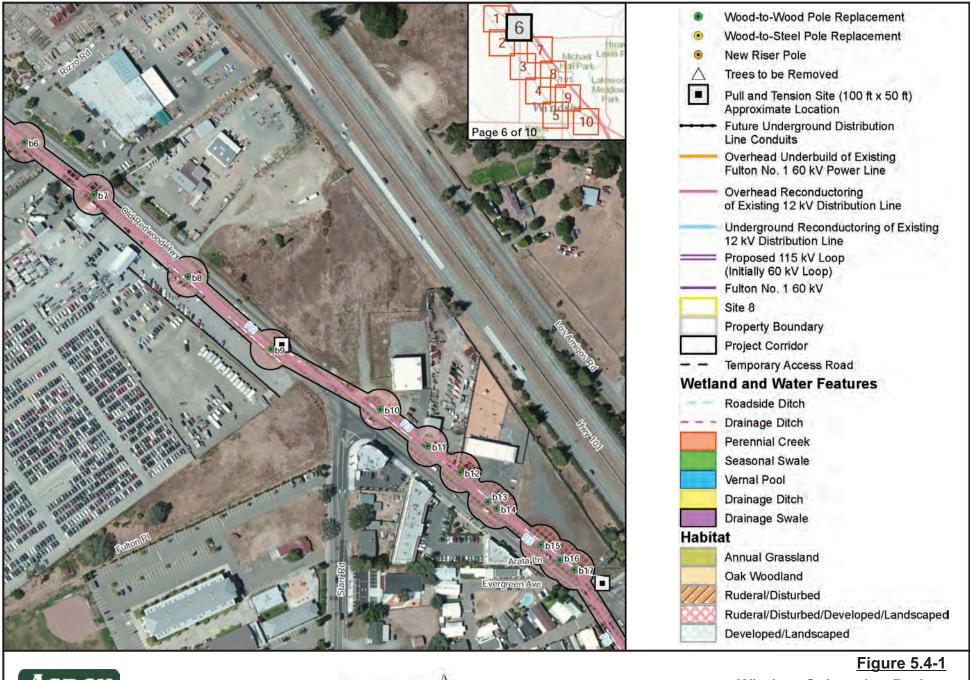
Source: PG&E, 2012.



Windsor Substation Project Biological Resources Mapset Map 5

Environmental Group

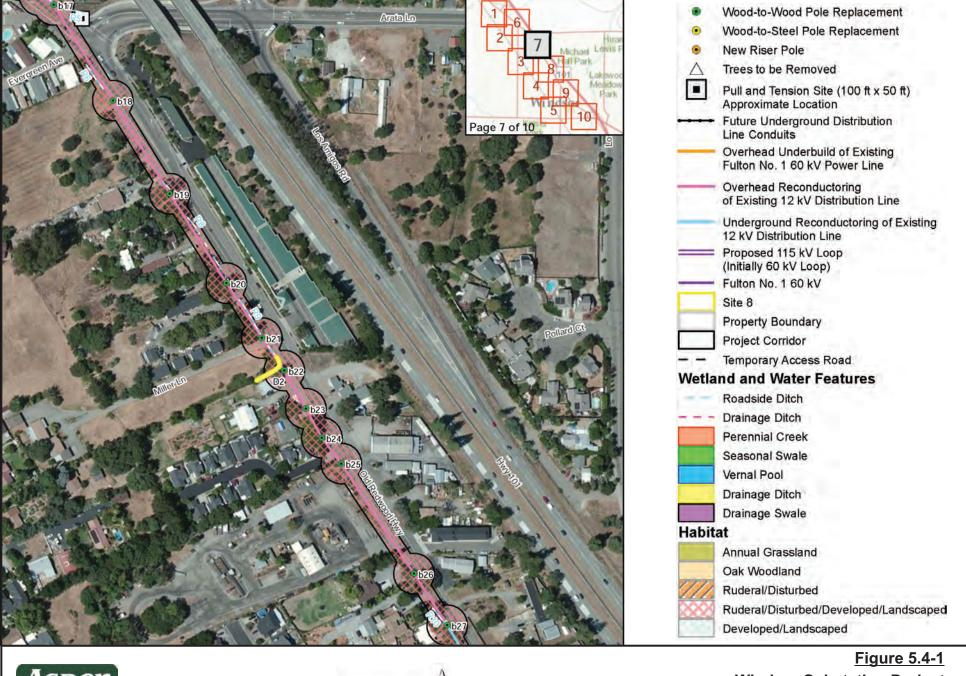
250



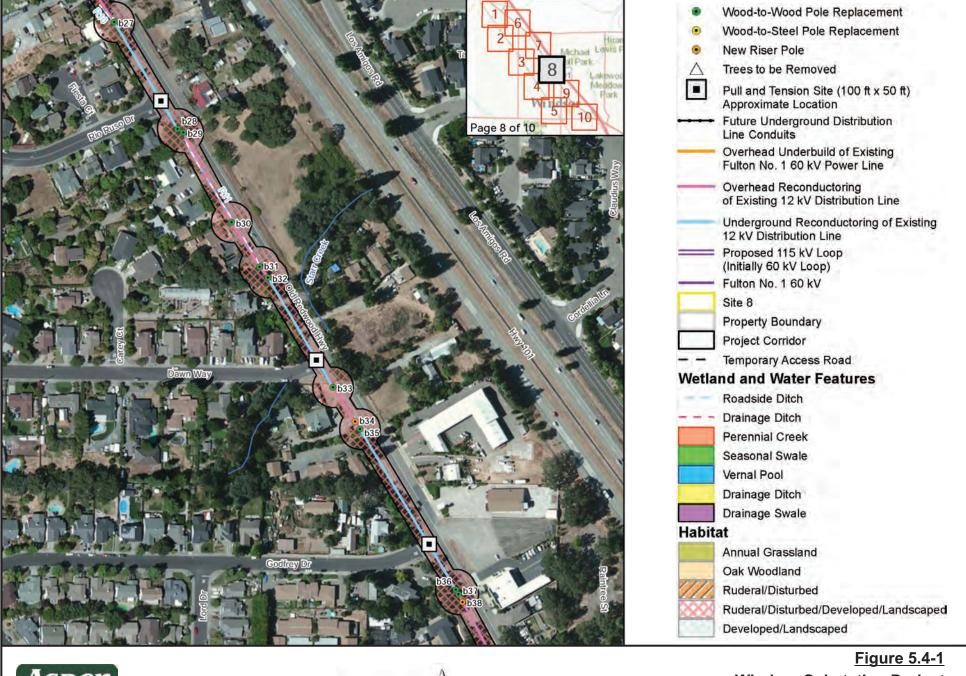
Windsor Substation Project Biological Resources Mapset Map 6

Source: PG&E, 2012.

62.5 125 250



Source: PG&E, 2012.



Source: PG&E, 2012.

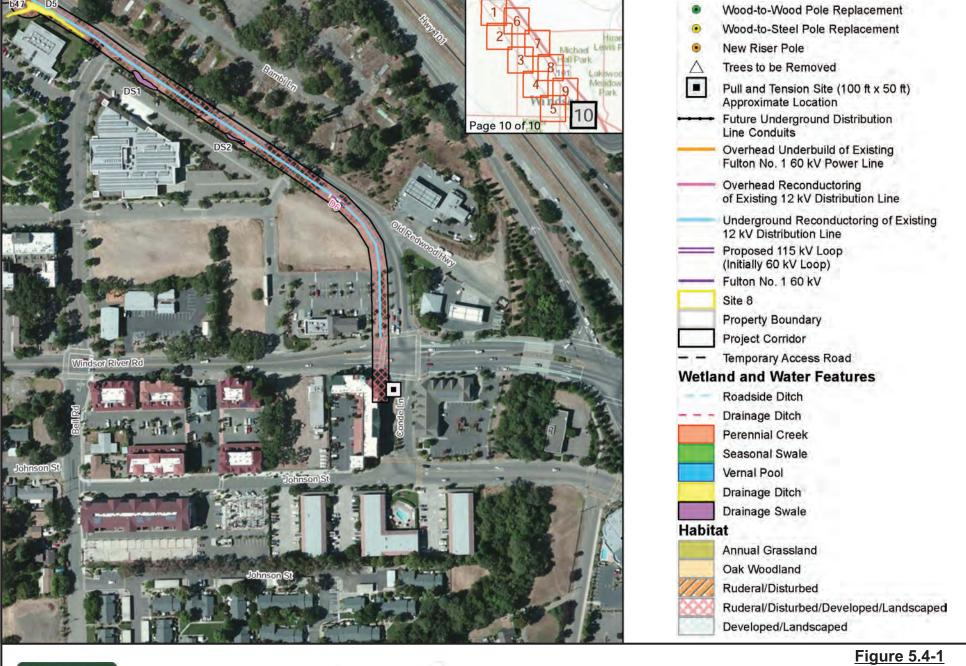


250

Environmental Group

Source: PG&E, 2012.

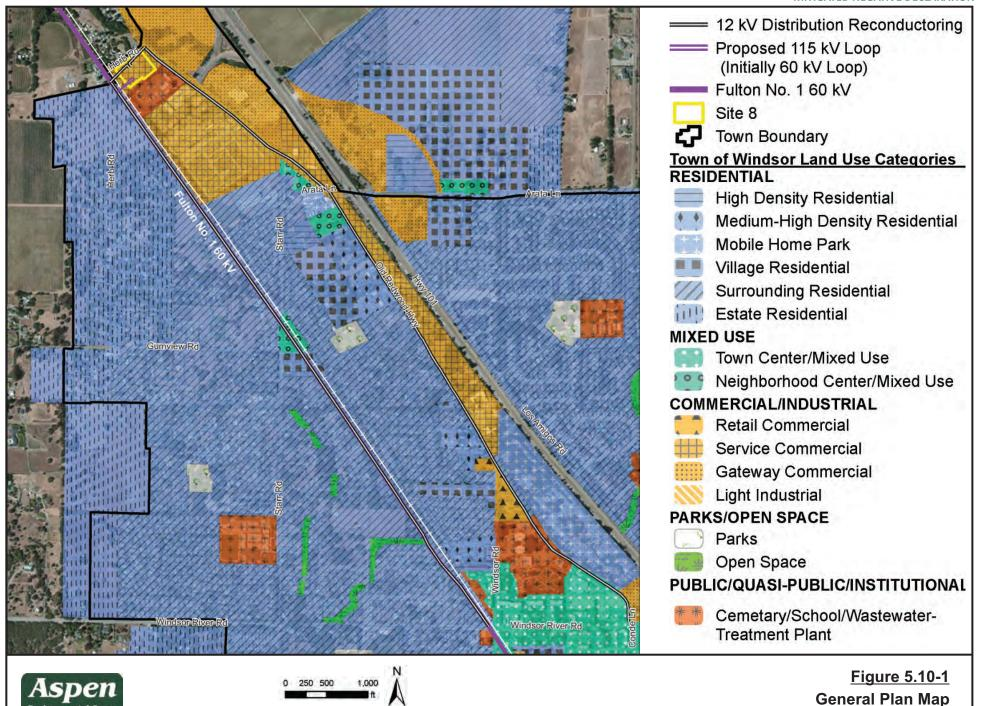
ation



Windsor Substation Project Biological Resources Mapset Map 10

Environmental Group

250



Source: PG&E, 2012.

