




1. K.C. Jones Playground looking west



2. Third Street and Carroll Avenue transit stop looking west



1. Emergency access road at Waterbend Apartments looking south



2. Emergency access road at Waterbend Apartments looking southwest



1. Egbert Avenue looking southeast towards project site



2. Switching Station site at Egbert Avenue looking southwest





Figure 1. Images of existing materials and texture






1. San Bruno Mountain State Park Saddle Loop Trail looking northeast



2. San Bruno Mountain State Park eastern Ridge Trail looking north



1. San Bruno Mountain State Park Saddle Loop Trail looking northeast



2. San Bruno Mountain State Park eastern Ridge Trail looking north















































