3

44

45

46 47

9.0 References

Aesthetics

4	BLM (Bureau of Land Management). 1986. Visual Resource Contrast Rating. BLM Manual Handbook
5	8431-1, Release 8-30. U.S. Department of the Interior, Washington, D.C.
6	http://www.blm.gov/pgdata/etc/medialib/blm/wo/Information_Resources_Management/
7	policy/blm_handbook.Par.79462.File.dat/8431.pdf. Accessed February 22, 2016.
8	
9	Caltrans (California Department of Transportation). 2012. State Scenic Highways Program Map
10	of Officially Designated Scenic Highways and Eligible State Scenic Highways in Los Angeles
11	County.
12	http://www.dot.ca.gov/hq/LandArch/16_livability/scenic_highways/langeles.htm. Accesse
13	d February 22, 2016.
14	
15	City of Bell Gardens. 1995. City of Bell Gardens General Plan. As provided by Debby Linn, Contract
16	Planner, City of Bell Gardens.
17	
18	City of Commerce. 2008. City of Commerce 2020 General Plan.
19	http://www.ci.commerce.ca.us/DocumentCenter/Home/View/152. Accessed June 25,
20	2015.
21	
22	City of Industry. 2014. City of Industry 2014 General Plan. http://www.cityofindustry.org/?p=city-
23	hall&s=general-plan. Accessed November 5, 2015.
24	
25	City of Montebello. 1975. City of Montebello General Plan.
26	http://www.cityofmontebello.com/depts/planning_n_community_development/planning_d
27	ivision/general_plan/default.asp. Accessed June 25, 2015.
28	
29	City of Monterey Park. 2001. City of Monterey Park General Plan. As provided by Samantha
30	Tewasart, Senior Planner, City of Monterey Park.
31	http://www.montereypark.ca.gov/253/General-Plan.
32	
33	City of Pasadena. Not dated. City of Pasadena General Plan Historical/Cultural Element.
34	http://cityofpasadena.net/Planning/CommunityPlanning/General_Plan_Historical_and_Cult
35	ural/. Accessed February 24, 2016.
36	
37	2004. City of Pasadena General Plan Land Use Element.
38	
39	2012. General Plan Open Space and Conservation Element. Land Use Element. January.
39	2012. defici ai Fian Open Space and Conservation Element. Land Ose Element. January.
40	
41	City of Rosemead. 2010. City of Rosemead General Plan.
42	http://www.cityofrosemead.org/index.aspx?page=88. Accessed June 25, 2015.
43	

http://www.codepublishing.com/CA/SantaClarita/html/SantaClaritaGP/SantaClaritaGP.ht

City of Santa Clarita. 2011. City of Santa Clarita General Plan.

ml. Accessed June 25, 2015.

1 2 3	City of South El Monte. 2000. City of South El Monte General Plan. http://www.ci.south-el-monte.ca.us/ABOUTUS/GeneralPlan.aspx. Accessed June 25, 2015.
4 5	County of Los Angeles. 2015. Los Angeles County 2035 General Plan, Safety Element. http://planning.lacounty.gov/generalplan. Accessed December 16, 2015.
6 7 8 9 10 11	FAA (Federal Aviation Administration). 2015. Advisory Circular 70/7460-IL, Obstruction Marking and Lighting. http://www.faa.gov/documentLibrary/media/Advisory_Circular/AC_70_7460-1Lpdf. Accessed April 8, 2016.
12 13 14 15	FHWA (Federal Highway Administration). 1988. Visual Impact Assessment for Highway Projects. Publication No. FHWA-HI-88-054. www.dot.ca.gov/ser/downloads/visual/FHWAVisualImpactAssmt.pdf. Accessed September 6, 2013.
16 17 18 19	2015. Guidelines for the Visual Impact Assessment of Highway Projects. Washington, D.C. https://www.environment.fhwa.dot.gov/guidebook/documents/VIA_Guidelines_for_Highway_Projects.pdf. Accessed January 22, 2016.
20 21 22 23 24	USFS (United States Forest Service). 1995. Landscape Aesthetics: A Handbook for Scenery Management. United States Department of Agriculture. Agricultural Handbook Number 701. www.fs.fed.us/cdt/carrying_capacity/landscape_aesthetics_handbook_701_no_append.pdf. Accessed February 22, 2016.
25	Air Quality
26 27	CARB (California Air Resources Board). 2014. California Ambient Air Quality Standards (CAAQS) http://www.arb.ca.gov/research/aaqs/caaqs/caaqs.htm. Accessed October 30, 2015.
28 29 30	2015. Area Designations Maps. http://www.arb.ca.gov/desig/adm/adm.htm. Accessed July 19, 2015.
31 32 33	City of Bell Gardens. 1995. City of Bell Gardens General Plan. As provided by Debby Linn, Contract Planner, City of Bell Gardens.
34 35 36 37 38	City of Commerce. 2008. City of Commerce 2020 General Plan. http://www.ci.commerce.ca.us/DocumentCenter/Home/View/152. Accessed June 25, 2015.
39 40 41	City of Industry. 2014. City of Industry 2014 General Plan. http://www.cityofindustry.org/?p=city-hall&s=general-plan. Accessed November 5, 2015.
42 43 44 45	City of Montebello. 1975. City of Montebello General Plan. http://www.cityofmontebello.com/depts/planning_n_community_development/planning_d ivision/general_plan/default.asp. Accessed June 25, 2015.
46 47 48 49	City of Monterey Park. 2001. City of Monterey Park General Plan. As provided by Samantha Tewasart, Senior Planner, City of Monterey Park. http://www.montereypark.ca.gov/253/General-Plan.

1 2	City of Pasadena. 2004. City of Pasadena General Plan Mobility Element. http://cityofpasadena.net/GeneralPlan/. Accessed June 25, 2015.
3 4 5	City of Rosemead. 2010. City of Rosemead General Plan. http://www.cityofrosemead.org/index.aspx?page=88. Accessed June 25, 2015.
6	nttp.//www.cityonosemead.org/mdex.aspx:page-oo. Accessed June 23, 2013.
7	City of Santa Clarita. 2011. City of Santa Clarita General Plan.
8 9	http://www.codepublishing.com/CA/SantaClarita/html/SantaClaritaGP/SantaClaritaGP.html. Accessed June 25, 2015.
10	
11 12	City of South El Monte. 2000. City of South El Monte General Plan. http://www.ci.south-el-monte.ca.us/ABOUTUS/GeneralPlan.aspx. Accessed June 25, 2015.
13	
14 15 16 17	Colucci, J. and Barnes, G. 1970. Abstract: Evaluation of Vehicle Exhaust Gas Odor Intensity Using Natural 42 Dilution. http://www.arb.ca.gov/research/aaqs/aaqs2.pdf. Accessed June 25, 2015.
18 19 20	County of Los Angeles. 2015. Los Angeles County 2035 General Plan, Safety Element. http://planning.lacounty.gov/generalplan. Accessed December 16, 2015.
21 22 23	EPA (Environmental Protection Agency). 2014. National Ambient Air Quality Standards (NAAQS).http://www3.epa.gov/ttn/naaqs/criteria.html. Accessed October 30, 2015.
242526	2015a. The Green Book Nonattainment Areas for Criteria Pollutants.http://www3.epa.gov/airquality/greenbook/anayo_ca.html. Accessed October 30, 2015.
27 28 29	2015b. Air Data. http://www.epa.gov/airdata/. Accessed November 4, 2015.
30 31 32	SCAQMD (South Coast Air Quality Management District). 1993. SCAQMD CEQA Air Quality Handbook.
33	2005. Guidance Document for Addressing Air Quality Issues in General Plans and Local
34 35	Planning. Available at http://www.aqmd.gov/home/library/documents-support-material/planning-guidance/guidance-document.
36 37 38	2008. SCAQMD Localized Significance Threshold Methodology. Revised July 2008.
39 40	2009. SCAQMD Localized Significance Threshold Methodology, Table C-1. Revised October 21, 2009.
41 42 43	2013. Final 2012 Air Quality Management Plan.
44 45	2014a. SCAQMD Annual Air Quality Monitoring Network Plan.
46 47 48	2014b. SCAQMD Historical Data. http://www.aqmd.gov/home/library/air-quality-data-studies/historical-data-by-year. Accessed October 30, 2015.

1 2 3	SCE (Southern California Edison). 2015. Proponent's Environmental Assessment, Mesa 500-kV Substation Project.
5 4 5 6	Wong, Jillian. 2015. South Coast Air Quality Management District Program Supervisor. Personal Conversation with Nick Czarnecki of Ecology and Environment, Inc., on March 26, 2015.
7	Alternatives
8 9 10	CAISO (California Independent System Operator). 2015. California ISO Planning Standardshttp://www.caiso.com/Documents/FinalISOPlanningStandards-April12015_v2.pdf. Accessed January 28, 2016.
11 12 13 14	NERC (North American Electric Reliability Corporation). 2016. Glossary of Terms Used in NERC Reliability Standards. http://www.nerc.com/files/glossary_of_terms.pdf. Accessed January 28, 2016.
15 16	SCE (Southern California Edison). 2015a. Response to CPUC Data Request #7.
17 18 19	2015b. Geographic Information Systems Data for the Mesa Substation Project.
20	Biological Resources
21 22 23	AMEC Earth & Environmental. 2007. Biological Technical Report for the Southern California Edison Tehachapi Renewable Transmission Project (TRTP) Segments 6, 7, 8, and 11, Volume 1 of 2.
24 25 26	2009a. Final: 2009 Burrowing Owl Focused Survey Report for Segments 6 and 11 of the Southern California Edison Tehachapi Renewable Transmission Project.
27 28	2009b. Final: 2009 Burrowing Owl Focused Survey Report for Segments 7 and 8 of the Southern California Edison Tehachapi Renewable Transmission Project.
29 30 31	2009c. Final: Special-Status Plant Species Survey Report for the Southern California Edison Tehachapi Renewable Transmission Project Segments 7 and 8.
32 33 34 35	APLIC (Avian Power Line Interaction Committee). 2006. Suggested Practices for Avian Protection on Power Lines: the State of the Art in 2006.
36 37	2012. Reducing Avian Collisions with Power Lines: the State of the Art in 2012.
38 39 40	APLIC and USFWS (Avian Power Line Interaction Committee and US Fish and Wildlife Service). 2005. Avian Protection Plan Guidelines.
41 42 43	Aspen Environmental Group. 2009a. Revised: Biological Resources Specialist Report Tehachapi Renewable Transmission Project, Volume 1.
44 45	2009b. Revised: Biological Resources Specialist Report Tehachapi Renewable Transmission Project, Volume 2: Appendices.
46 47	Calflora. 2015. Information on Wild California Plants for Conservation, Education, and Appreciation.

http://www.calflora.org. Accessed September 19, 2015.

1	
2 3	California Burrowing Owl Consortium. 1993. Burrowing Owl Survey Protocol and Mitigation Guidelines.
4	
5 6 7	CCBER (Cheadle Center for Biological Diversity). Not dated. Southern Tarplant, a Keystone Species. http://ccber.ucsb.edu/sites/default/files/San%20Clemente%20-%20Southern%20Tarplant.pdf. Accessed December 19, 2015.
8	
9 10	CDFG (California Department of Fish and Game). 1995. Staff Report on Burrowing Owl Mitigation.
11 12	2012. Staff Report on Burrowing Owl. State of California.
13 14 15	CDFW (California Department of Fish and Wildlife). 2009. Protocols for Surveying and Evaluating Impacts to Special Status Native Plant Populations and Natural Communities.
16 17 18 19	2010. California Natural Communities List. https://www.dfg.ca.gov/biogeodata/vegcamp/natural_comm_list.asp. Accessed April 20, 2015.
20 21 22 23	CNDDB (California Natural Diversity Database). 2015. California Natural Heritage Division, California Department of Fish and Wildlife. http://www.dfg.ca.gov/biogeodata/cnddb/. Accessed April 15, 2015.
24 25 26	County of Los Angeles. 2015. General Plan. http://planning.lacounty.gov/generalplan. Accessed January 20, 2016.
27 28 29	City of Bell Gardens. 1995. City of Bell Gardens General Plan. As provided by Debby Linn, Contract Planner, City of Bell Gardens.
30 31 32 33	City of Commerce. 2008. City of Commerce 2020 General Plan. http://www.ci.commerce.ca.us/DocumentCenter/Home/View/152. Accessed June 25, 2015.
34 35 36 37	City of Montebello. 1973. General Plan, Open Space Element. http://www.cityofmontebello.com/depts/planning_n_community_development/planning_civision/general_plan/default.asp. Accessed June 25, 2015.
38 39 40 41	City of Monterey Park. 2001. City of Monterey Park General Plan. As provided by Samantha Tewasart, Senior Planner, City of Monterey Park. http://www.montereypark.ca.gov/253/General-Plan.
42 43 44	City of Rosemead. 2010. City of Rosemead General Plan. http://www.cityofrosemead.org/index.aspx?page=88. Accessed June 25, 2015.
45 46 47	City of Pasadena. 2015. City of Pasadena General Plan. http://cityofpasadena.net/GeneralPlan/. Accessed June 25, 2015.
48 49	City of South El Monte. 2000. City of South El Monte General Plan. http://www.ci.south-el-monte.ca.us/ABOUTUS/GeneralPlan.aspx. Accessed June 25, 2015.

1 2 CNDDB (California Natural Diversity Database). 2015. CNDDB Data Query. 3 4 CNPS (California Native Plant Society). 2001. CNPS Botanical Survey Guidelines. 5 6 . 2015. CNPS Electronic Inventory of Rare and Endangered Plants. 7 8 eBird. 2015. eBird: An online database of bird distribution and abundance, http://www.ebird.org. 9 Accessed April 16, 2015. 10 Environmental Laboratory. 1987. Corps of Engineers Wetlands Delineation Manual. Technical 11 12 Report Y-87-1, U.S. Army Engineer Waterways Experimental Station, Vicksburg, MS. 117 pp. 13 14 Harris, Scott P. 2015. Personal Communication with Kristi Black, Planner, Ecology and 15 Environment, Inc. on August 28, 2015. 16 17 Holland, R. F. 1986. Preliminary Descriptions of the Terrestrial Natural Communities of California. 18 CDFW. Unpublished report. 19 20 ICF International. 2010a. Southern California Edison Tehachapi Renewable Transmission Project 21 Component: 2010 Focused Survey Report for Burrowing Owl Segments 7 and 8. 22 _____. 2010b. Southern California Edison Tehachapi Renewable Transmission Project Component: 23 24 2010 Focused Survey Report for Coastal California Gnatcatcher Segments 7 and 8. 25 _____. 2010c. Southern California Edison Tehachapi Renewable Transmission Project Component: 26 27 2010 Focused Survey Report for Burrowing Owl Segments 6 and 11. 28 29 _____. 2010d. Southern California Edison Tehachapi Renewable Transmission Project Component: 30 2010 Focused Survey Report Special-Status Plant Species Segments 7 and 8. 31 _____. 2011a. Preconstruction Biological Survey and Clearance Sweep Report for Southern California 32 Edison's WP3 Transmission Line Work Segment 7 Transmission Line (M40-T1, M42-T6, 33 WSS 7-7.62, WSS 7-7.63, WSS 7-7.64, WSS 7-7.75), and 66kV Relocation (4774404E to 34 35 4774410E, M7-T1) Los Angeles County, California. 36 _____. 2011b. Southern California Edison Tehachapi Renewable Transmission Project Component: 37 38 2011 Focused Survey Report for Coastal California Gnatcatcher Segments 7 and 8. 39 40 _____. 2011c. Tehachapi Renewable Transmission Project Segment 11A Goodrich to Mesa 41 Transmission Line Jurisdictional Delineation and Impact Analysis Report. Prepared for 42 Southern California Edison. 43 44 _____. 2012. Southern California Edison Tehachapi Renewable Transmission Project Component: 45 2011 Tree Inventory Report Segments 7 and 8. 46 47 ICF Jones & Stokes. 2010a. Jurisdictional Delineation Report for the Tehachapi Renewable Transmission Project: Segments 7 and 8. Prepared for Southern California Edison. 48

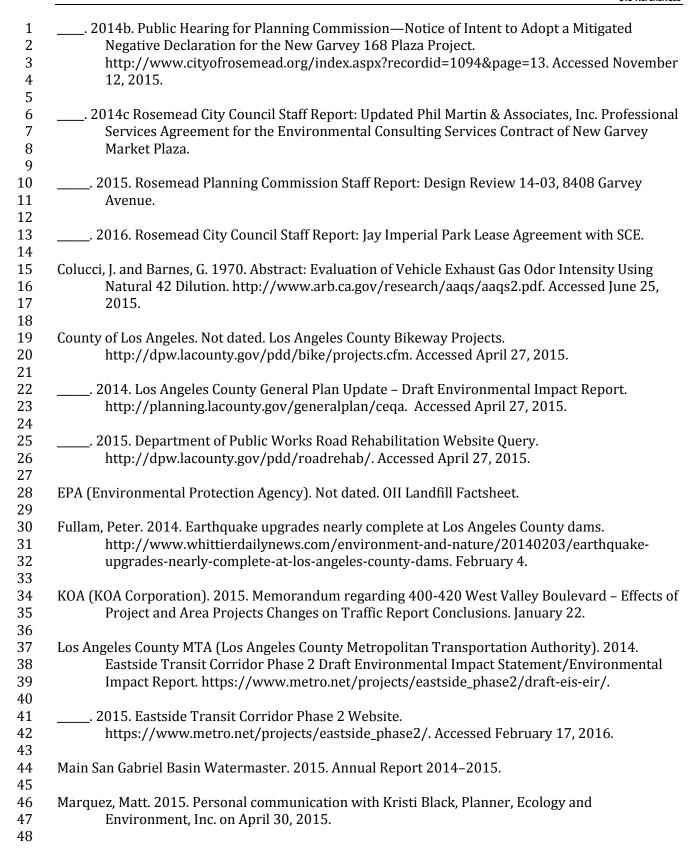
1	2010b. Jurisdictional Delineation Report for the Tehachapi Renewable Transmission Project:
2	Segments 6 and 11. Prepared for Southern California Edison.
3	
4	Insignia. 2015a. PEA Appendix D: Supplemental Jurisdictional Delineation Report for the Mesa 500-
5	kilovolt Substation Project.
6	
7	2015b. PEA Appendix C: Biological Resources Technical Report for the Mesa 500 kV
8	Substation Project. Prepared for Southern California Edison.
9	
10	Los Angeles Department of Regional Planning. 2014. Significant Ecological Areas Ordinance
11	Update Draft 6.
12	
13	LA County. 2015. GIS Data for Significant Ecological Areas.
14	MILLOLLU COAFR IO IO II WING IN THE I
15	Medak, Christine. 2015. Personal Communication with Kristi Black, Planner, Ecology and
16	Environment, Inc. on October 8, 2015.
17	NODEAC Fundamental Fundamental Colores 2015 Mars Cultatation Duringt Diant Commen
18	NOREAS Environmental Engineering and Science. 2015. Mesa Substation Project, Plant Survey
19 20	Report. Prepared for Southern California Edison.
21	RBC (Rocks Biological Consulting). 2015. 45-dat Report for Protocol Coastal California Gnatcatcher
22	Surveys for the Proposed Southern California Edison Mesa 500 kilovolt Substation Project,
23	Los Angeles County, California. Prepared for Insignia Environmental.
24	200 migeres dounty, damorma. I repared for mosgina birthonniental.
25	Shuford, W. D., and Giraldi, T. 2008. California Bird Species of Special Concern: A ranked assessment
26	of species, subspecies, and distinct populations of birds of immediate conservation concern
27	in California. Studies of Western Birds 1. Western Field Ornithologists, Camarillo, California,
28	and California Department of Fish and Game, Sacramento.
29	
30	SCE (Southern California Edison). 2015a. Additional Potential Staging Yards Biological Assessment.
31	
32	2015b. Response to Data Request Set A.15-03-003 ED-SCE-01. Prepared by Rey Gonzales.
33	
34	USACE (United States Army Corps of Engineers). 2008. Interim Regional Supplement to the Corps of
35	Engineers Wetland Delineation Manual: Arid West Region (Version 2.0). Ed. J. S. Wakely, R.
36	W. Lichvar, and C. V. Noble. Vicksburg, MS: U.S. Army Engineer Research and Development
37	Center.
38	
39	USFS and USACE (United States Department of Agriculture Forest Service and United States Army
40	Corps of Engineers). 2009. Tehachapi Renewable Transmission Project Biological
41	Assessment: Kern, Los Angeles, and San Bernardino Counties California. USDA Forest
42	Service and Army Corps of Engineers.
43	UCEWC (United States Fish and Wildlife Comies) 1007 Coastal California Coatastahan (Paliantila
44 45	USFWS (United States Fish and Wildlife Service). 1997. Coastal California Gnatcatcher (Polioptila californica californica) Presence/Absence Survey Guidelines. Unpublished report. Carlsbad,
45 46	
46 47	CA.
47	2001. Least Bell's Vireo Survey Guidelines. Unpublished report. Carlsbad, CA. Prepared for
49	USFWS.
	00101

1	
2	2013. Endangered Species Act Regulations and Policies Definition of "Harm." Federal Register: November 8, 1999 Last revised July 15, 2013. http://www.fws.gov/endangered/laws-
4 5	policies/definition-of-harm.html. Accessed February 5, 2016.
6	2014a. Critical Habitat Mapper. http://criticalhabitat.fws.gov/. Accessed April 13, 2015.
7 8	Comparison of Alternatives
9	CPUC (California Public Utilities Commission). 2013. South Bay Substation Relocation Project Final
10	Environmental Impact Report/Environmental Impact Statement.
11	Environmental impact report/ Environmental impact statement.
12	Siemens. 2013. Gas-insulated switchgear from 72.5 to 800 kv.
13	http://www.energy.siemens.com/hq/pool/hq/power-transmission/high-voltage-
14	substations/gas-insulated-switchgear/GIS_72_800_e.pdf. Accessed January 30, 2016.
15	
16	State of California. 2015. Governor Brown Establishes Most Ambitious Greenhouse Gas Reduction
17	Target in North America. https://www.gov.ca.gov/news.php?id=18938. Accessed January
18	30, 2016.
19	Cultural Decourage
20	Cultural Resources
21	BLM (Bureau of Land Management). 2007. Potential Fossil Yield Classification (PFYC) System for
22	Paleontological Resources on Public Lands. Instruction Memorandum No. 2008-
23	009.http://www.blm.gov/style/medialib/blm/ut/natural_resources/cultural/paleo/Paleo
24	ntology_Documents.Par.97864.File.dat/IM2008-009_att1%20-%20PFYC%20System.pdf.
25 26	Accessed February 17 2016.
27	CGS (California Geological Survey). 2007. Geologic Compilation of Quaternary Surficial Deposits in
28	Southern California.
29	http://conservation.ca.gov/cgs/rghm/rgm/Pages/preliminary_geologic_maps.aspx.
30	Accessed March 8, 2016.
31	
32	2015. Earthquake-induced landslide mapping data.
33	http://gmw.consrv.ca.gov/shmp/MapProcessor.asp?Action=Download&Location=SoCal.
34	Accessed February 17 2016.
35 36	Cannon, Amanda. 2016. Transmittal Letter for Previous Cultural Resource Survey of the San Gabriel
37	Laydown Yard.
38	Lay down Tara.
39	Chiang, Christina, and Tinsley Becker, Wendy. 2014a. Historical Resources Analysis Report/Historic
40	Property Report: Southern California Edison Company Laguna Bell and Lighthipe
41	Substation Properties. Prepared by Urbana Preservation and Planning, LLC, La Mesa,
42	California. Prepared for Southern California Edison.
43	
44 45	2014b. Historical Resource Analysis Report/Historic Property Survey Report: Southern
45 46	California Edison Company Eagle Rock Substation Property. Prepared by Urbana Preservation and Planning, LLC, La Mesa, California. Prepared for Southern California
40 47	Edison.

1	
2 3	City of Bell Gardens. 1995. City of Bell Gardens General Plan. As provided by Debby Linn, Contract Planner, City of Bell Gardens.
4	
5 6 7	City of Commerce. 2008. City of Commerce General Plan. 2008. http://www.ci.commerce.ca.us/DocumentCenter/Home/View/152. Accessed February 17, 2016.
8	
9 10 11	City of Santa Clarita. 2011. City of Santa Clarita General Plan. June, 2011. http://www.codepublishing.com/CA/SantaClarita/html/SantaClaritaGP/SantaClaritaGP.html. Accessed February 17, 2016.
12	
13 14	City of Industry. 2014. City of Industry 2014 General Plan. http://www.cityofindustry.org/?p=city-hall&s=general-plan. Accessed February 17, 2016.
15 16 17	City of Montebello. Not dated. History of Montebello. http://www.cityofmontebello.com/about/history_/. Accessed February 17, 2016.
18	
19 20 21	1975. City of Montebello General Plan. http://www.cityofmontebello.com/depts/planning_n_community_development/planning_d ivision/general_plan/default.asp. Accessed June 25, 2015.
22232425	City of Monterey Park. 2001. City of Monterey Park General Plan. As provided by Samantha Tewasart, Senior Planner, City of Monterey Park. http://www.montereypark.ca.gov/253/General-Plan.
26	nttp.//www.montereypark.ca.gov/233/deneral-rian.
27 28 29	City of Pasadena. Not dated. City of Pasadena General Plan Historical/Cultural Element. http://cityofpasadena.net/Planning/CommunityPlanning/General_Plan_Historical_and_Cult ural/. Accessed February 24, 2016.
30	uraly. Accessed rebruary 24, 2010.
31 32 33	County of Los Angeles. 2015. Los Angeles County General Plan, Conservation and Natural Resources Element. http://planning.lacounty.gov/assets/upl/project/gp_final-general-plan.pdf. Accessed February 17, 2016.
34	
35 36	DeBiase, Katie and Tinsley Becker, Wendy. 2015. Historical Resources Analysis Report/Historic Property Report: Southern California Edison Company Repetto and San Gabriel Substation
37 38	Properties. Prepared by Urbana Preservation and Planning, LLC, La Mesa, California. Prepared for Southern California Edison.
39	Mills David California Caral A Circus Carallina I Assa 2015 Delayate in David
40	Miller, Dane M., Colin Lawson, Sarah A. Sirens, Geraldine L. Aron. 2015. Paleontological Resource
41	Survey Report: Southern California Edison Mesa 500 Kilovolt Substation Project, Los
42	Angeles County, California.
43	Davidia I and an 2007 Caltural Davidson Laurantana of the Cauthana California Editor Communi
44 45	Pacific Legacy. 2007. Cultural Resources Inventory of the Southern California Edison Company
45 46	Tehachapi Renewable Transmission Project, Kern, Los Angeles and San Bernardino Counties, California.
46 47	Counces, Camornia.
47	SVP (Society of Vertebrate Paleontology). 2010. Standard Procedures for the Assessment and
40 49	Mitigation of Adverse Impacts to Paleontological Resources.

1 2 3 4	http://www.co.monterey.ca.us/planning/major/Pebble%20Beach%20Company/Pebble_Beach_DEIR_Nov_2011/Pebble_Beach_DEIR_Admin_Records_Nov_2011/SVP/SVP_2010_Pale o.pdf. Accessed February 17, 2016.
5 6 7	SCE (Southern California Edison). 2015. Proponent's Environmental Assessment Mesa 500 kV Substation Project.
8 9 10 11 12 13	Tinsley Becker, Wendy L., Alisyn Stuebner Cochran, Katie DeBise, and Christina Chiang. 2015. Historical Resources Analysis Report/Historic Property Report: Southern California Edison Company Anita, Fairfax, Garfield, La Fresa, and Newmark Substation Properties. Prepared by Urbana Preservation and Planning, LLC, La Mesa, California. Prepared for Southern California Edison.
14 15 16	USGS (United States Geological Survey). 2005. California Geology Map. http://mrdata.usgs.gov/geology/us/. Accessed July 23, 2015.
17 18 19 20	Williams, Audry. 2014. Historical Resource Analysis Report/Historic Property Survey Report Southern California Edison Company Mesa 500kV Substation Project. Prepared by Southern California Edison.
21 22 23 24 25	Williams, Brian, Sherri Andrews, and Shannon Davis. 2014. Cultural Resources Inventory the Southern California Edison Company Mesa Substation 500 Kilovolt Project. Los Angeles County, California. Prepared by ASM Affiliates, Inc., Carlsbad, California. Prepared for Southern California Edison.
26 27 28 29 30	Williams, Brian, 2015a. Cultural Resources Inventory of Five Proposed Modifications to the Southern California Edison Company Mesa Substation 500 Kilovolt Project, Los Angeles County, California. Prepared by ASM Affiliates, Inc., Carlsbad, California. Prepared for Southern California Edison.
31 32 33 34	2015b. Archaeological Survey and Review for the Southern California Edison Company's Proposed Santa Anita South and Laguna Bell Staging Yards for the Mesa Substation Project. Prepared by ASM Affiliates, Inc., Carlsbad, California. Prepared for Southern California Edison.
35	Cumulative
36 37 38	Bermejo, Sheri. 2015. Personal communication with Kristi Black, Planner, Ecology and Environment, Inc. on April 30, 2015.
39 40 41 42	CARB (California Air Resources Board. 2008. AB 52 Scoping Plan. http://www.arb.ca.gov/cc/scopingplan/document/adopted_scoping_plan.pdf. Accessed February 5, 2015.
43 44 45	2014. California Air Basin Map. http://www.arb.ca.gov/ei/maps/statemap/abmap.htm. Accessed February 5, 2015.
46 47 48 49	California Department of Finance. 2015. E-5 Population and Housing Estimates for Cities, Counties, and the State, 2011-2015. http://www.dof.ca.gov/research/demographic/reports/estimates/e-5/2011-20/view.php. Accessed May 28, 2015.

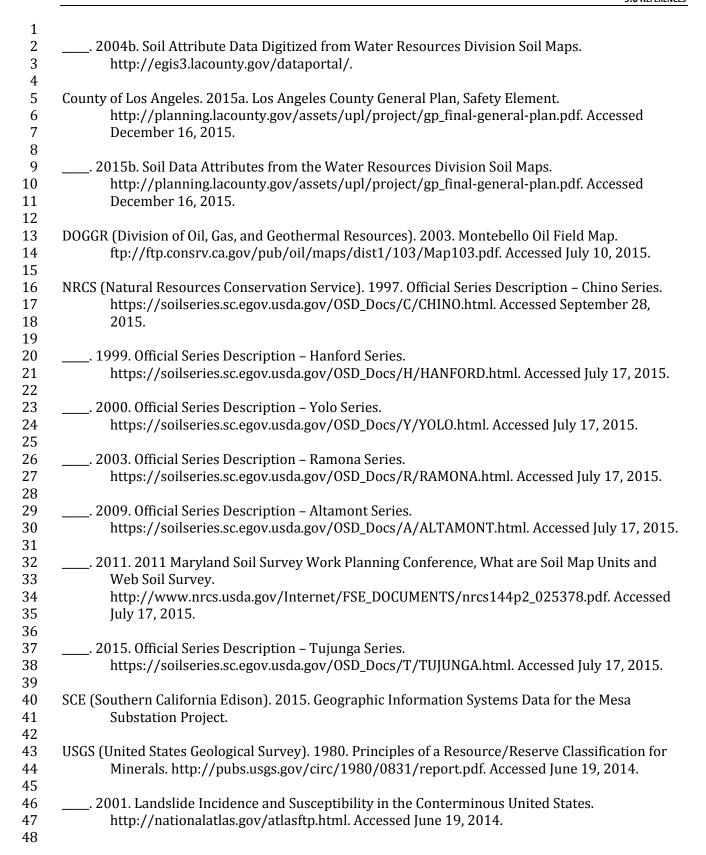
1	California High Coasad Bail Anglessites 2015 Balondala ta Bookanla Consultant antal Altaurations
2 3 4	California High Speed Rail Authority. 2015. Palmdale to Burbank—Supplemental Alternatives Analysis Report.
5 6 7	City of Commerce. 2012. Notice of Intent to Adopt a Mitigated Negative Declaration for Cal-Royal Products Building Expansion.
8 9 10	City of Montebello. 2014. Recirculated Draft Environmental Impact Report for the Montebello Hills Specific Plan.
11 12 13 14	2015. Notice of Public Hearing, City of Montebello Planning Commission: Environmental Impact Report, General Plan Amendment, Specific Plan, Zone Change, Vesting Tentative Tract Map, and Development Agreement.
15 16 17 18	City of Monterey Park. Not dated. Monterey Park Towne Center Precise Plan. http://www.montereypark.ca.gov/535/Whats-Developing-in-Monterey-Park. Accessed February 5, 2016.
19 20 21 22	2010. Monterey Park Market Place Supplement to the Monterey Park Towne Plaza EIR Initial Study. http://www.montereypark.ca.gov/DocumentCenter/View/1165. Accessed February 17, 2016.
23 24 25 26	2011. Monterey Park Market Place Supplemental EIR. http://www.montereypark.ca.gov/535/Whats-Developing-in-Monterey-Park. Accessed February 5, 2016.
27 28 29	2013. Ordinance No. 2101—An Ordinance Certifying a Mitigated Negative Declaration and Adopting the 500 East Markland Specific Plan (SP-13-01).
30 31 32 33	2014a. Ordinance No. 2104—An Ordinance Certifying a Mitigated Negative Declaration and Adopting General Plan Amendment (GPA-13-02) and 2015 Potrero Grande Drive Specific Plan (SP-13-02).
34 35 36	2014b. City of Monterey Park Public Works Department 5-Year \$12.8 million Sewer System Capital Improvement Program.
37	2015. South Garfield Village Specific Plan Administrative Draft.
38 39 40 41	City of Pasadena. 2012. Eastside Well Collector and Centralized Disinfection Facility Project Initial Study.
42 43 44	City of Rosemead. 2009. Rosemead Planning Commission Staff Report: Design Review 00-86 (Modification)—888 Montebello Boulevard.
44 45 46 47 48 49	2014a. Public Hearing for Planning Commission—Notice of Intent to Adopt a Mitigated Negative Declaration for the Garvey Del Mar Mixed Use Project. http://www.cityofrosemead.org/index.aspx?recordid=1279&page=13. Accessed April 23, 2015.



1 2 3	RMC (San Gabriel Rivers and Lower Los Angeles Rivers and Mountains Conservancy). 2015. Item 12: Consideration of a resolution approving a grant amendment to extend the timeline for the Rosemead San Gabriel Pocket Parks in the City of Rosemead (RMC10002).
4 5 6	SCE (Southern California Edison). 2015. Mesa Substation Proponent's Environmental Assessment and subsequent Responses to CPUC Data Requests.
7 8 9	SCE (Southern California Edison). 2015. Geographic Information Systems Data for the Mesa Substation Project.
10 11 12 13	SoCalGas (Southern California Gas Company). 2015. California Energy Hub. http://www.socalgas.com/for-your-business/ceh.shtml. Accessed April 24, 2015.
14 15 16	South Coast Air Quality Management District (SCAQMD). 2015. SCAQMD Air Quality Significance Thresholds.
17 18 19 20	Sprague, Mike. 2015. Controversial Montebello hills housing project wins approval. http://www.whittierdailynews.com/government-and-politics/20150611/controversial-montebello-hills-housing-project-wins-approval. Accessed June 12, 2015.
21 22 23	Tewesart, Samantha. 2015. Personal communication with Kristi Black, Planner, Ecology and Environment, Inc. on May 12, 2015.
24 25 26	Ventura, Elisa. 2015. Personal communication with Kristi Black, Planner, Ecology and Environment, Inc. on April 27, 2015.
27 28 29	Yargeau, Tedd. 2015. Personal communication with Kristi Black, Planner, Ecology and Environment Inc. on April 22, 2015.
30	Executive Summary
31 32	APLIC (Avian Power Line Interaction Committee). 2012. Reducing Avian Collisions with Power Lines: The State of the Art in 2012.
33 34 35	APLIC and USFWS (Avian Power Line Interaction Committee and US Fish and Wildlife Service). 2005. Avian Protection Plan Guidelines.
36 37	California Inter-utility Coordinating Committee. 2010. Joint Utility Traffic Control Manual.
38 39 40 41	CDFG (California Department of Fish and Game). 2012. Staff Report on Burrowing Owl. State of California.
42 43 44	CPUC (California Public Utilities Commission). 1995. General Order No. 131-D. http://docs.cpuc.ca.gov/PUBLISHED/Graphics/589.PDF. Accessed January 12, 2015.
45 46	Edison Electric Institute. 2005. Glossary of Electric Industry Terms.
46 47 48 49	LACDPW (Los Angeles County Department of Public Works). 2006. Los Angeles County Department of Public Works Hydrology Manual.

1 2	2014. Los Angeles County Department of Public Works Low Impact Development Standards Manual.
3 4 5	SCE (Southern California Edison). 2015a. Proponent's Environmental Assessment, Mesa 500-kV Substation Project.
6 7	2015b. Response to CPUC Data Request #7.
8 9 10 11 12	USFWS (United States Fish and Wildlife Service). 1997. Coastal California Gnatcatcher (<i>Polioptila californica californica</i>) Presence/Absence Survey Guidelines. Unpublished report. Carlsbad, CA.
13 14 15	USFWS (United States Fish and Wildlife Service). 2001. Least Bell's Vireo Survey Guidelines. Unpublished report. Carlsbad, CA. Prepared for USFWS.
16	Geology, Soils, and Mineral Resources
17 18 19 20 21	CA DOC (California Department of Conservation). 2014. Oil and Gas Wells and Field Data from the Division of Oil, Gas, and Geothermal Resources. http://www.conservation.ca.gov/dog/maps/Pages/GISMapping2.aspx. Accessed July 7, 2015.
22 23 24 25	CGS (California Geological Survey). 1999. Peak Ground Acceleration, 10% Probability of Being Exceeded in 50 Years, Map Sheet 48. http://www.consrv.ca.gov/cgs/rghm/psha/Pages/pga.aspx. Accessed July 23, 2015.
26 27 28	2003a. Seismic Hazard Zone Report for the Pacifico Mountain 7.5-minute Quadrangle. http://gmw.consrv.ca.gov/shmp/download/quad/PACIFICO_MOUNTAIN/reports/pacim_e val.pdf. Accessed September 29, 2015.
29 30 31 32	2003b. Seismic Hazard Zone Report for the Whitaker Peak 7.5-minute Quadrangle. http://gmw.consrv.ca.gov/shmp/download/quad/WHITAKER_PEAK/reports/whitp_eval.p df. Accessed September 29, 2015.
33 34 35 36	2007a. Geologic Compilation of Quaternary Surficial Deposits in Southern California. http://conservation.ca.gov/cgs/rghm/rgm/Pages/preliminary_geologic_maps.aspx. Accessed March 8, 2016.
37 38 39 40	2007b. Fault Rupture Hazard Zones in California, Special Publication 42. Interim Revision 2007. ftp://ftp.consrv.ca.gov/pub/dmg/pubs/sp/Sp42.pdf. Accessed July 17, 2015.
41 42 43	2010a. Update to Mineral Land Classification for Portland Cement Concrete-Grade Aggregate in the San Gabriel Valley P-C Region, Los Angeles County, Special Report 209, Plate 1. ftp://ftp.consrv.ca.gov/pub/dmg/pubs/sr/SR_209/Plate%201.pdf. Accessed July 8, 2014.
44 45 46 47	2010b. Update to Mineral Land Classification for Portland Cement Concrete-Grade Aggregate in the San Gabriel Valley P-C Region, Los Angeles County, Special Report 209, Plate 3. ftp://ftp.consrv.ca.gov/pub/dmg/pubs/sr/SR_209/Plate%203.pdf. Accessed July 8, 2014.

1	2012. California Geomorphic Provinces, Note 36. Last revised December 2012.
2	http://www.conservation.ca.gov/cgs/information/publications/cgs_notes/note_36/Documents/note_36.pdf. Accessed June 24, 2015.
4	,, <u>-</u> , , , , ,
5	2015. Earthquake-induced landslide mapping data.
6 7	http://gmw.consrv.ca.gov/shmp/MapProcessor.asp?Action=Download&Location=SoCal. Accessed June 24, 2015.
8	
9	Cao, Tianging, William A. Bryant, Badie Rowshandel, David Branum, and Christopher J. Wills. 2003.
10	The Revised 2002 California Probabilistic Seismic Hazard Maps.
11	http://www.consrv.ca.gov/cgs/rghm/psha/fault_parameters/pdf/Documents/2002_CA_Ha
12	zard_Maps.pdf. Accessed July 17, 2015.
13	
14 15	City of Bell Gardens. 1995. City of Bell Gardens General Plan. As provided by Debby Linn, Contract Planner, City of Bell Gardens.
16	C'1 - (C
17	City of Commerce. 2008. City of Commerce General Plan. 2008. http://www.ci.commerce.ca.us/DocumentCenter/Home/View/152. Accessed June 25,
18 19	2015.
20	2013.
21	City of Industry. 2014. City of Industry Housing Element 2014-2021. June
22 23	http://www.cityofindustry.org/?p=city-hall&s=general-plan. Accessed November 5, 2015.
24	City of Montebello. 1975. City of Montebello General Plan.
25	http://www.cityofmontebello.com/depts/planning_n_community_development/planning_d
26	ivision/general_plan/default.asp. Accessed June 25, 2015.
27	
28	City of Monterey Park. 2001. City of Monterey Park General Plan. As provided by Samantha
29	Tewasart, Senior Planner, City of Monterey Park.
30	http://www.montereypark.ca.gov/253/General-Plan.
31 32	City of Pasadena. 2002. City of Pasadena General Plan Safety Element.
33	Gity of Fasaucha. 2002. Gity of Fasaucha deficial Flair Safety Element.
34	City of Rosemead. 2010. City of Rosemead General Plan.
35	http://www.cityofrosemead.org/index.aspx?page=88. Accessed June 25, 2015.
36	
37	City of Santa Clarita. 2011. City of Santa Clarita General Plan.
38	http://www.codepublishing.com/CA/SantaClarita/html/SantaClaritaGP/SantaClaritaGP.ht
39	ml. Accessed June 25, 2015.
10	
41 42	City of South El Monte. 2000. City of South El Monte General Plan, Public Safety Element.
1 2	http://www.ci.south-el-
43 14	monte.ca.us/Portals/0/General%20Plan/planning_%20general%20plan%20_%20public%
14 15	20safety%20element.pdf. Accessed June 25, 2015.
46	CLADPW (County of Los Angeles Department of Public Works). 2004a. Dominguez Watershed
47	Management Master Plan.
17 18	http://ladpw.org/wmd/watershed/dc/DCMP/docs/Section%202%20Background%20Info
19	rmation%20Report.pdf.

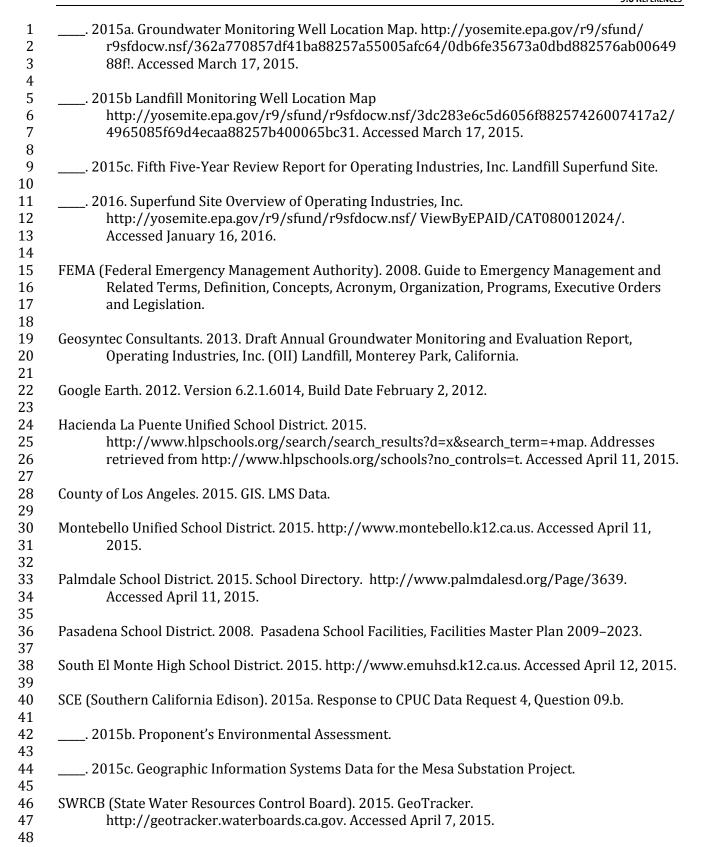


1	2003. Active Mines and Mineral Processing Plants in the United States.
2	http://mrdata.usgs.gov/mineplant/. Accessed June 19, 2014.
3	
4 5	2005. California Geology Map. http://mrdata.usgs.gov/geology/us/. Accessed July 23, 2015.
6	2006. Quaternary Fault and Fold Database for the United States.
7	http://earthquakes.usgs.gov/regional/qfaults/. Accessed June 19, 2014.
8	
9	2012. Mineral Resource Data System 2012 Edition. http://mrdata.usgs.gov/mrds/. Accessed
10	June 19, 2014.
11	2015 - Online Teneroushie Mension Dete
12	2015a. Online Topographic Mapping Data.
13 14	http://store.usgs.gov/b2c_usgs/usgs/maplocator/(ctype=areaDetails&xcm=r3standardpitrex_prd&carea=%24R00T&layout=6_1_61_48&uiarea=2)/.do. Accessed June 24, 2015.
15 16	2015b. Advanced National Seismic System Earthquake Catalog.
17	http://earthquake.usgs.gov/earthquakes/search/. Accessed April 15, 2015.
18	
19	2015c. Frequently Asked Questions. Earthquake Hazards Program.
20	http://www.usgs.gov/faq/categories/9843/3412. Accessed January 6, 2016.
21 22	Greenhouse Gases
23	CARB (California Air Resources Board). 2012. Executive Order G-12-039: Southern California
24	Association of Governments (SCAG) Sustainable Communities Strategy (SCS) ARB
25 26	Acceptance of GHG Quantification Determination.
27 28	2014. First Update to the Climate Change Scoping Plan.
29 30	2015a. California Greenhouse Gas Emission Inventory – 2015 Edition.
31 32	2015b. California Greenhouse Gas Emissions Inventory: 2000–2013.
33	2015c. Greenhouse Gas Inventory – 2020 Emissions Forecast. Last revised May 6, 2015.
34	http://www.arb.ca.gov/cc/inventory/data/bau.htm. Accessed August 5, 2015.
35	
36	CEC (California Energy Commission). 2006. Inventory Greenhouse Gas Emissions and Sinks: 1990
37	to 2004. Staff Final Report (CEC-600-2006-013-SF).
38	
39	City of Bell Gardens. 1995. General Plan 2010. As provided by Debby Linn, Contract Planner, City of
40 41	Bell Gardens.
41	City of Commerce. 2008. 2020 General Plan.
43	http://www.ci.commerce.ca.us/DocumentCenter/Home/View/152. Accessed March 25,
44	2015.
45	
46	City of Industry. 2014. 2014 General Plan. http://www.cityofindustry.org/?p=city-hall&s=general-
47	plan. Accessed December 2, 2015.
48	

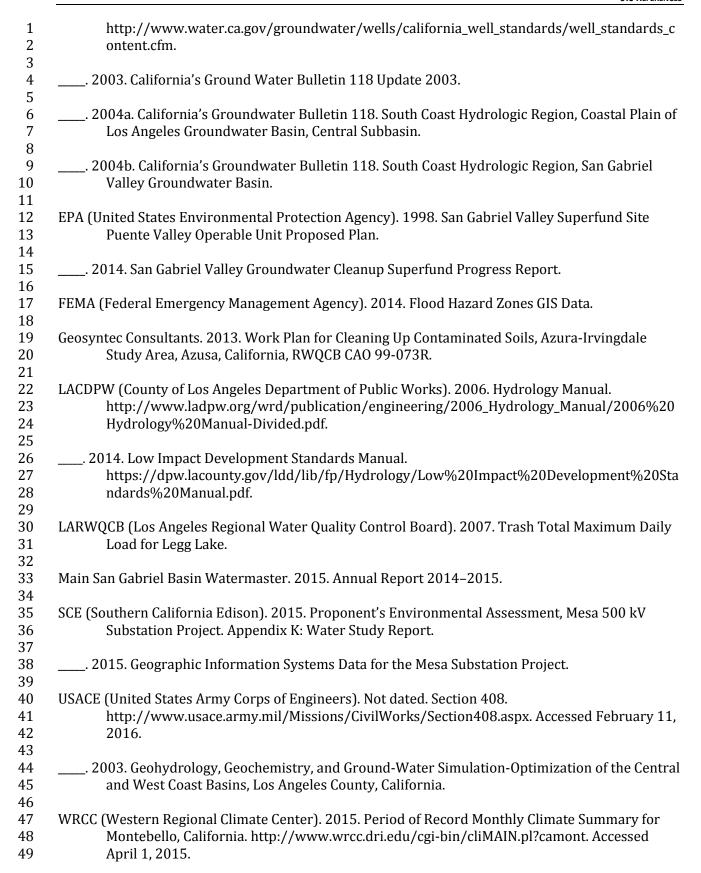
1	City of Montebello. 1973. General Plan.
2	http://cityofmontebello.com/depts/planning_n_community_development/planning_divisio
3	n/general_plan/default.asp. Accessed March 25, 2015.
4	
5	City of Monterey Park. 2001. City of Monterey Park General Plan. As provided by Samantha
6	Tewasart, Senior Planner, City of Monterey Park. Also available at:
7	http://www.montereypark.ca.gov/253/General-Plan.
8	neepi, j. www.monterey.parmea.gov, 2007 donorar riam
9	City of Pasadena. 2012. General Plan Open Space and Conservation Element. Land Use Element.
10	only of I asadena. 2012. deneral I fan Open Space and conservation Element. Land ose Element.
11	City of Rosemead. 2010. General Plan Update.
12	http://www.cityofrosemead.org/Modules/ShowDocument.aspx?documentid=1100.
13	Accessed March 25, 2015.
14	
15	City of South El Monte. 2000. General Plan. http://www.ci.south-el-
16	monte.ca.us/ABOUTUS/GeneralPlan.aspx. Accessed March 25, 2015.
17	
18	CNRA (California Natural Resources Agency). 2009. California Climate Adaptation Strategy.
19	
20	County of Los Angeles. 2015. The Los Angeles County 2035 General Plan.
21	http://planning.lacounty.gov/generalplan. Accessed March 25, 2015.
22	
23	EPA (U.S. Environmental Protection Agency). 2015a. Climate Change Science. Last revised July 21,
24	2015. http://www.epa.gov/climatechange/science/index.html. Accessed August 5, 2015.
25	
26	2015b. Inventory of U.S. Greenhouse Gas Emissions and Sinks: 1990 – 2013. Accessed April
27	15, 2015.
28	- ,
29	IPCC (Intergovernmental Panel on Climate Change). 2014. Climate Change 2014: Synthesis Report.
30	Contribution of Working Groups I, II, and III to the Fifth Assessment Report of the
31	Intergovernmental Panel on Climate Change. Geneva, Switzerland.
32	intergovernmental raneron diminate difange. deneva, owitzenana.
33	Karl, T.R., Melillo, J.M., & Peterson, T.C. (Eds). 2009. Global Climate Change Impacts in the United
34	States: A state of knowledge report from the U.S. Global Climate Change Research Program.
35	New York, NY. Cambridge University Press.
	New Tork, Nr. Cambridge offiversity Fress.
36	SCAC (Southern California Association of Covernments) 2000 Final 2000 Regional Comprehensive
37	SCAG (Southern California Association of Governments). 2008. Final 2008 Regional Comprehensive
38	Plan.
39	
40	SCAQMD (South Coast Air Quality Management District). 2008. Interim CEQA GHG Significance
41	Threshold for Stationary Sources, Rules and Plans.
42	
43	SCE (Southern California Edison Company). 2015. Proponent's Environmental Assessment
44	Mesa 500-kV Substation Project.
45	
46	Hazards and Hazardous Materials
47	Powtoleon Cowy 2015 CA Downoonal governmentation with House J. Educard a d. E 1 1
47	Bertelsen, Cory. 2015. CA. Personal communication with Howard Edwards of Ecology and
48	Environment, Inc. on April 22, September 3, September 9, and September 23, 2015.

1	Caltrans (California Department of Transportation). 2015. California Airport Map.
2	http://www.dot.ca.gov/hq/planning/aeronaut/documents/maps/
3	PublicseAirports_MilitaryAirfields_2015Map.pdf. Accessed April 12, 2015.
4	
5	California Department of Conservation. 2014. Division of Oil, Gas, and Geothermal Resources
6	database. http://maps.conservation.ca.gov/doggr/index.html. Accessed November 17,
7	2015.
8	2013.
9	CAL FIRE (California Department of Forestry and Fire Protection). 2013a. County of Los Angeles
	Fire Department 2013 Strategic Plan.
10	1
11	http://cdfdata.fire.ca.gov/pub/fireplan/fpupload/fpppdf1488.pdf. Accessed January 27,
12	2016.
13	
14	2013b. Fire Hazard Severity Zones, GIS data.
15	http://egis3.lacounty.gov/dataportal/2013/05/28/fire-hazard-severity-zones/. Accessed
16	January 27, 2016.
17	
18	CalRecycle (California Department of Resources Recycling and Recovery). 2016.
19	http://www.calrecycle.ca.gov/SWFacilities/Directory. Accessed January 27, 2016.
20	
21	City of Bell Gardens. 1995. General Plan 2010. As provided by Debby Linn, Contract Planner, City of
22	Bell Gardens.
23	
24	City of Commerce. 2008. City of Commerce General Plan.
25	http://www.ci.commerce.ca.us/DocumentCenter/Home/View/152. Accessed February 24,
26	2016.
	2010.
27	
28	City of Industry. 2014. City of Industry General Plan. http://www.cityofindustry.org/?p=city-
29	hall&s=general-plan. Accessed February 24, 2016.
30	
31	City of Montebello. 1973. City of Montebello General Plan.
32	http://www.cityofmontebello.com/depts/planning_n_community_development/planning_d
33	ivision/general_plan/default.asp. Accessed February 24, 2016.
34	
35	City of Monterey Park. 2001. City of Monterey Park General Plan. As provided by Samantha
36	Tewasart, Senior Planner, City of Monterey Park.
37	http://www.montereypark.ca.gov/253/General-Plan. Accessed February 24, 2016.
38	
39	City of Pasadena. 2002. City of Pasadena General Plan, Safety Element.
40	http://cityofpasadena.net/GeneralPlan/. Accessed February 24, 2016.
41	nttp.//tityorpasaucha.net/deneral lan/.necessed rebraary 21, 2010.
42	2011. City of Pasadena Emergency Operations Plan.
	2011. City of Pasadena Efficigency Operations Plan.
43	C'1
44	City of Rosemead. 2010. City of Rosemead General Plan.
45	http://www.cityofrosemead.org/index.aspx?page=88. Accessed February 24, 2016.
46	
47	City of Santa Clarita. 2011. City of Santa Clarita General Plan.
48	http://www.codepublishing.com/CA/SantaClarita/html/SantaClaritaGP/SantaClaritaGP.ht
49	ml. Accessed February 24, 2016.

1	
2	2013. City of Santa Clarita Fire Zones. http://www.santa-clarita.com/index.aspx?page=25.
3	Accessed February 24, 2016.
4	
5	City of South El Monte. 2000. City of South El Monte General Plan. http://www.ci.south-el-
6	monte.ca.us/ABOUTUS/GeneralPlan.aspx. Accessed February 24, 2016.
7	monte.ea.us/11000105/denerali lan.aspx. necessed rebruary 21, 2010.
	Country of Los Angeles 2012 Los Angeles Country Operational Area Emergency Degrange Plan
8 9	County of Los Angeles. 2012. Los Angeles County Operational Area Emergency Response Plan.
10	2014. County of Los Angeles All-Hazard Mitigation Plan.
11	
12	2015. County of Los Angeles General Plan. http://planning.lacounty.gov/generalplan.
13	Accessed February 24, 2016.
14	
15	DTSC (Department of Toxic Substance Control). 2015. Envirostor Database.
16	http://www.envirostor.dtsc.ca.gov/public. Accessed April 9, 2015.
17	
18	EDR (Environmental Data Resources, Inc.). 2014a. Mesa Substation EDR Radius Map Report with
19	GeoCheck.
20	
21	2014b. Mesa Substation Telecommunications Lines EDR DataMap Corridor Study.
22	
23	2014c. Goodrich Substation EDR Radius Map Report with GeoCheck.
24	201 fc. doodrien substation LDR Radius Map Report with deconcer.
25	2014d. 220 KV Tower Replacement EDR Radius Map Report with GeoCheck.
26	2014u. 220 KV Tower Replacement EDR Radius Map Report with deocheck.
	2014 o Lavreland Chroatlight Undergrounding The EDD Dadius Man Depart with Coocheals
27	2014e. Loveland Streetlight Undergrounding The EDR Radius Map Report with GeoCheck.
28	
29	EPA (United States Environmental Protection Agency). 1995. First Five-Year Review Report for
30	Operating Industries, Inc. Landfill Superfund Site.
31	
32	1996. Superfund Record of Decision: Operating Industries, Inc. Landfill Superfund Site.
33	
34	2000. Second Five-Year Review Report for Operating Industries, Inc. Landfill Superfund Site.
35	
36	2005a. Third Five-Year Review Report for Operating Industries, Inc. Landfill Superfund Site.
37	
38	2005b. PCB Site Revitalization Guidance under the Toxic Substances Control Act (TSCA).
39	
40	2010. Fourth Five-Year Review Report for Operating Industries, Inc. Landfill Superfund Site.
41	2010.1 out til 11ve Tear Neview Report for Operating maustries, me. Bandim Superfund Site.
	2011a Five Veer Deview Deport Can Cabriel Valley Area 1 Superfund Site
42	2011a. Five-Year Review Report, San Gabriel Valley Area 1 Superfund Site.
43	2011b Plancia Carpal allocated Picker L(PCP) Cartein Picker Paleir
44	2011b. Planning for Polychlorinated Biphenyl (PCB)-Containing Disaster Debris.
45	
46	2013. First Five-Year Review Report for San Gabriel Valley Area 1 Superfund Site.
47	

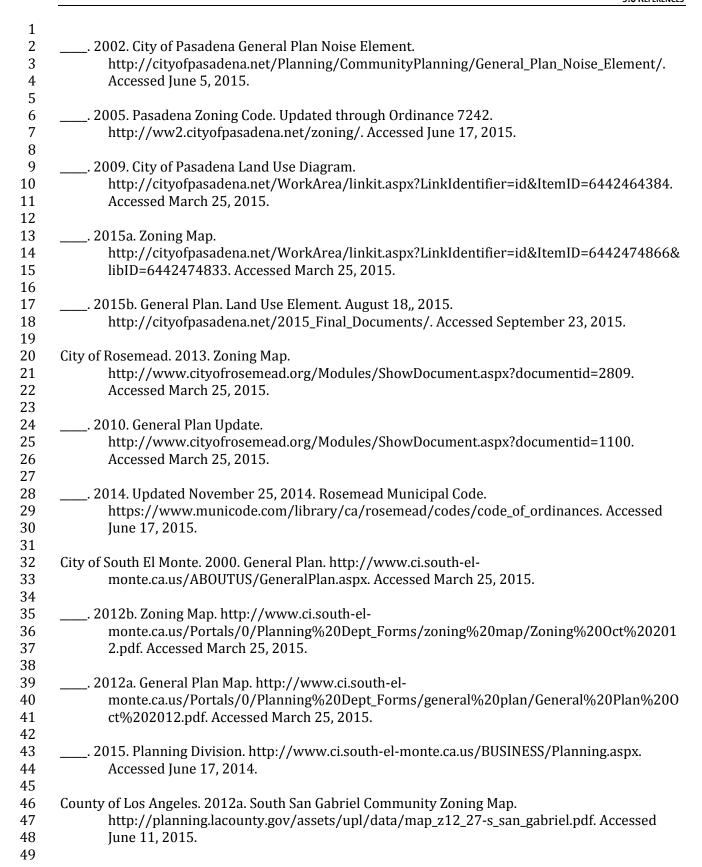


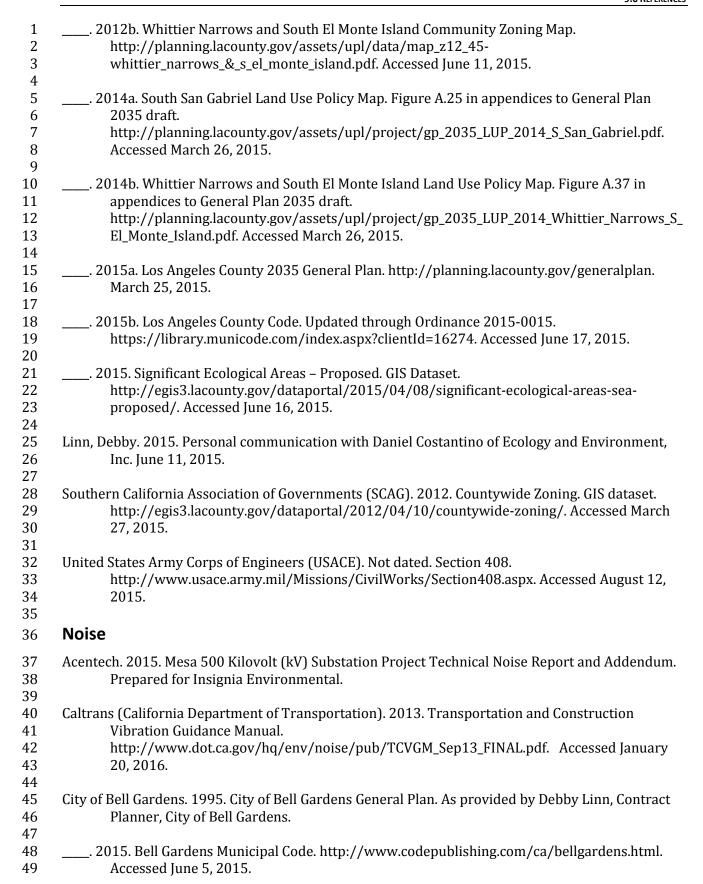
1 2 3	TollFreeAirline.com. 2015. Los Angeles County Public and Private Airports, California. http://www.tollfreeairline.com/california/losangeles.htm. Accessed April 12, 2015.
4	Hydrology and Water Quality
5 6 7 8 9 10 11	CDC (California Department of Conservation). 2009a. Tsunami Inundation Map for Emergency Planning. State of California, County of Los Angeles, Torrance/San Pedro Quadrangle. March 1, 2009. http://www.conservation.ca.gov/cgs/geologic_hazards/Tsunami/Inundation_Maps/LosAngeles/Documents/Tsunami_Inundation_TorranceSanPedro_Quads_LosAngeles.pdf. Accessed May 5, 2015.
12 13 14 15 16 17	2009b. Tsunami Inundation Map for Emergency Planning. State of California, County of Los Angeles, Long Beach Quadrangle. March 1, 2009. http://www.conservation.ca.gov/cgs/geologic_hazards/Tsunami/Inundation_Maps/LosAngeles/Documents/Tsunami_Inundation_LongBeach_Quad_LosAngeles.pdf. Accessed May 5, 2015.
18 19 20 21	California Regional Water Quality Control Board, Los Angeles Region. 1994. Water Quality Control Plan, Los Angeles Region, Basin Plan for the Coastal Watersheds of Los Angeles and Ventura Counties. Adopted June 13, 1994.
22 23 24	City of Bell Gardens. 1995. General Plan Safety Element. As provided by Debby Linn, Contract Planner, City of Bell Gardens.
25 26 27 28	City of Commerce. 2008. City of Commerce 2020 General Plan. http://www.ci.commerce.ca.us/DocumentCenter/Home/View/152. Accessed February 11, 2016.
29 30 31	City of Industry. 2014. 2014 General Plan. http://www.cityofindustry.org/?p=city-hall&s=general-plan. Accessed February 11, 2016.
32 33 34 35	City of Monterey Park. 2001. General Plan – Safety and Community Services Element. Flood and Dam Inundations Hazards. http://www.montereypark.ca.gov/475/Flood-Dam-Inundation-Hazards. Accessed February 11, 2016.
36 37 38	City of Pasadena. 2002. General Plan Safety Element. http://cityofpasadena.net/GeneralPlan/. Accessed February 11, 2016.
39 40 41	City of Rosemead. 2010. City of Rosemead General Plan Update. http://www.cityofrosemead.org/index.aspx?page=88. Accessed February 11, 2016.
42 43 44 45	City of South El Monte. 2000. City of South El Monte General Plan. http://www.ci.south-el-monte.ca.us/ABOUTUS/GeneralPlan.aspx. Accessed June 25, 2015. County of Los Angeles. 2015. The Los Angeles County 2035 General Plan. http://planning.lacounty.gov/generalplan. Accessed March 25, 2015.
46 47 48	DWR (California Department of Water Resources). 1991. California Well Standards (Bulletins 74-81 and 74-90 combined).



1	
2 3	WRD (Water Replenishment District of Southern California). 2004. An Introduction to the Central and West Coast Groundwater Basins, Volume 1.
4 5 6 7 8 9	2014. Water Replenishment District Hosts 2014 State of the District, Installs Director Sergio Calderon as Board President. http://www.wrd.org/news/pdf/140717%20State%20of%20the%20District%20Press%20 Release%20FINAL%202pics.pdf. Accessed February 10, 2016.
10	Introduction
11 12 13 14	CAISO (California Independent System Operator). 2013. Company Information and Facts. https://www.caiso.com/Documents/CompanyInformation_Facts.pdf. Accessed January 12, 2015.
15 16 17	2014. 2013-2014 Transmission Plan. http://www.caiso.com/Documents/Board-Approved2013-2014TransmissionPlan_July162014.pdf. Accessed January 12, 2015.
18 19 20 21	2015. California ISO Planning Standards. http://www.caiso.com/Documents/FinalISOPlanningStandards-April12015_v2.pdf. Accessed January 28, 2016.
22 23 24 25	CEC (California Energy Commission). Staff Report: The Role of Aging and Once-Through-Cooled Power Plants in California—An Update. http://www.energy.ca.gov/2009publications/CEC-200-2009-018/CEC-200-2009-018.PDF. February.
26 27 28	CPUC (California Public Utilities Commission). 1995. General Order No. 131-D. http://docs.cpuc.ca.gov/PUBLISHED/Graphics/589.PDF. Accessed January 12, 2015.
29 30 31 32	CPUC, CEC, and CAISO. 2013. Draft Preliminary Reliability Plan for LA Basin and San Diego. http://www.energy.ca.gov/2013_energypolicy/documents/2013-09-09_workshop/2013-08-30_prelim_plan.pdf. Accessed January 12, 2015.
33 34 35 36 37	NERC (North American Electric Reliability Corporation). 2015. Standard TPL-001-4—Transmission System Planning Performance Requirements. http://www.nerc.com/_layouts/PrintStandard.aspx?standardnumber=TPL-001-4&title=Transmission%20System%20Planning%20Performance%20Requirements&jurisdiction=United%20States. Accessed January 28, 2016.
39 40 41	2016. Glossary of Terms Used in NERC Reliability Standards. Last revised: January 25, 2016. http://www.nerc.com/files/glossary_of_terms.pdf. Accessed January 28, 2016.
42 43	SCE (Southern California Edison). 2015. Response to Data Request 5, Question 07.a.
44 45	WECC (Western Electricity Coordinating Council). 2014. Reliability Standards Development Procedures.
46 47 48	https://www.wecc.biz/Reliability/Reliability%20Standards%20Development%20Procedures%20-%20FERC%20Approved%20Dec%2023%202014.pdf. Accessed January 28, 2015.

1 2 3 4	2011. System Performance: TPL-001-WECC-RBP-2 Regional Business Practice. https://www.wecc.biz/Reliability/TPL-001-WECC-RBP-2.1.pdf. Accessed February 17, 2015.
5	Land Use and Planning
6 7 8	City of Bell Gardens. 1995. General Plan 2010. As provided by Debby Linn, Contract Planner, City of Bell Gardens.
9 10 11	2015. Bell Gardens Municipal Code. http://www.codepublishing.com/ca/bellgardens.html. Accessed June 17, 2015.
12 13 14 15	City of Commerce. 2008. 2020 General Plan. http://www.ci.commerce.ca.us/DocumentCenter/Home/View/152. Accessed March 25, 2015.
16 17 18	2009a. Land Use Map. http://www.ci.commerce.ca.us/DocumentView.aspx?DID=349. Accessed March 25, 2015.
19 20 21	2009b. Zoning Map. https://ca-commerce.civicplus.com/DocumentCenter/Home/View/347. Accessed June 11, 2015.
22 23 24 25	2015. City of Commerce Municipal Code. Updated May 27, 2015. https://www.municode.com/library/ca/commerce/codes/code_of_ordinances. Accessed June 17, 2015.
26 27 28 29	City of Montebello. 1975. General Plan. http://cityofmontebello.com/depts/planning_n_community_development/planning_division/general_plan/default.asp. Accessed March 25, 2015.
30 31 32 33	2015. Montebello Municipal Code. Updated March 27, 2015. https://www.municode.com/library/ca/montebello/codes/code_of_ordinances. Accessed June 17, 2015.
34 35 36	City of Monterey Park. 2001. City of Monterey Park General Plan. As provided by Samantha Tewasart, Senior Planner, City of Monterey Park. http://www.montereypark.ca.gov/253/General-Plan. Accessed June 17, 2015.
37 38 39 40	2007a. Land Use Policy Map. http://www.montereypark.ca.gov/DocumentCenter/View/673. Accessed June 3, 2015.
41 42 43	2007b. Zoning Map. http://www.montereypark.ca.gov/DocumentCenter/View/4280. Accessed May 26, 2015.
44 45 46	2014. Monterey Park Municipal Code. Updated November 2014. http://qcode.us/codes/montereypark/. Accessed June 17, 2015.
47 48 49	City of Pasadena. 2000. East Pasadena Specific Plan. October 23, 2000. http://www.ci.pasadena.ca.us/Planning/CommunityPlanning/East_Pasadena_Specific_Plan/. Accessed March 25, 2015.





1	
2 3	City of Commerce. 2008. City of Commerce 2020 General Plan. http://www.ci.commerce.ca.us/DocumentCenter/Home/View/152. Accessed June 5, 2015.
4	
5 6 7	2015. Commerce, California Code of Ordinances. https://www.municode.com/library/ca/commerce/codes/code_of_ordinances. Accessed June 5, 2015.
8	
9 10	City of Industry. 2014. City of Industry 2014 General Plan. http://www.cityofindustry.org/?p=city-hall&s=general-plan. Accessed November 5, 2015.
11	
12 13	City of Montebello. 1975. City of Montebello General Plan. http://www.cityofmontebello.com/depts/planning_n_community_development/planning_d
14	ivision/general_plan/default.asp. Accessed June 5, 2015.
15	
16 17	2015. Montebello, California Code of Ordinances. https://www.municode.com/library/ca/montebello/codes/code_of_ordinances. Accessed
18	June 5, 2015.
19	
20	City of Monterey Park. 2000. City of Monterey Park General Plan. As provided by Samantha
21	Tewasart, Senior Planner, City of Monterey Park.
22	http://www.montereypark.ca.gov/253/General-Plan.
23	
2425	2014. Monterey Park Municipal Code. http://qcode.us/codes/montereypark/. Accessed June 4, 2015.
26	City of Daniel 2002 City of Daniel Coursel Dlaw Nation Flowers
27	City of Pasadena. 2002. City of Pasadena General Plan Noise Element.
28	http://cityofpasadena.net/Planning/CommunityPlanning/General_Plan_Noise_Element/.
29	Accessed June 5, 2015.
30 31	2015. Pasadena Municipal Code. https://library.municode.com/index.aspx?clientId=16551.
32	Accessed June 5, 2015.
33	City of Dogomand 2010 City of Dogomand Congred Plan Undata
34	City of Rosemead. 2010. City of Rosemead General Plan Update.
35	http://www.cityofrosemead.org/index.aspx?page=88. Accessed June 5, 2015.
36	2014 December California Municipal Cada
37	2014. Rosemead, California Municipal Code.
38	https://www.municode.com/library/ca/rosemead/codes/code_of_ordinances. Accessed
39	February 1, 2016.
40	
41	City of Santa Clarita. 2011. City of Santa Clarita General Plan.
42	http://www.codepublishing.com/CA/SantaClarita/html/SantaClaritaGP/SantaClaritaGP.ht
43	ml. Accessed January 25, 2016.
44	
45	City of South El Monte. 2000. City of South El Monte General Plan. http://www.ci.south-el-
46	monte.ca.us/ABOUTUS/GeneralPlan.aspx. Accessed June 5, 2015.
47	

1 2	2015. El Monte, California – Code of Ordinances. https://www.municode.com/library/ca/el_monte/codes/code_of_ordinances. Accessed
3 4	June 5, 2015.
5 6 7	Federal Highway Administration. 2006. Construction Noise Handbook. https://www.fhwa.dot.gov/environment/noise/construction_noise/handbook/. Accessed January 20, 2016.
8 9 10 11	FRA (Federal Railroad Administration). Not dated. Horn Noise FAQ. https://www.fra.dot.gov/Page/P0599. Accessed January 26, 2015.
12 13 14 15	FTA (Federal Transit Administration). 2006. Transit Noise and Vibration Impact Assessment. http://www.fta.dot.gov/documents/FTA_Noise_and_Vibration_Manual.pdf. Accessed June 5 2015.
16 17 18	Los Angeles County. 2015. The Los Angeles County 2035 General Plan. http://planning.lacounty.gov/generalplan. Accessed March 25, 2015.
19 20 21 22	2016. Los Angeles County Code. https://www.municode.com/library/ca/los_angeles_county/codes/code_of_ordinances. Accessed February 1, 2016.
23 24 25	NEMA (National Electrical Manufacturers Association). 2014. Standards Publication No. TR 1-2013 Rosslyn, VA.
26 27 28 29 30	NYSDEC (New York State Department of Environmental Conservation). 2001. Assessing and Mitigating Noise Impacts. http://www.dec.ny.gov/docs/permits_ej_operations_pdf/noise2000.pdf. Accessed February 1, 2016.
31 32 33 34	NBWRA (North Bay Water Reuse Authority). 2009. North San Pablo Bay Restoration and Reuse Project Draft EIR/EIS. May 2009. http://www.nbwra.org/docs/EIR-EIS/3.9-Noise.pdf. Accessed February 1, 2016.
35 36 37	PSU (Pennsylvania State University). 2016. NoiseQuest: Noise Basics. http://www.noisequest.psu.edu/noisebasics-basics.html. Accessed January 26, 2016.
38 39 40 41	State of California. 2015. Government Code Section 65302(f). http://leginfo.legislature.ca.gov/faces/codes_displaySection.xhtml?lawCode=GOV§ion Num=65302. Accessed June 5, 2015.
42 43 44 45	SCE (Southern California Edison). 2013. Proponent's Environmental Assessment: West of Devers Upgrade Project Noise Section. http://www.cpuc.ca.gov/environment/info/aspen/westofdevers/pea/4.12_noise.pdf. Accessed January 26, 2016.
46 47	U.S. Department of Labor. 1970. Occupational Safety and Health Act of 1970.

Population and Housing

2	California Department of Finance. 2014. P-1 State and County Population Projections July 1, 2010-
3 4	2060. http://www.dof.ca.gov/research/demographic/projections/. Accessed June 16, 2015.
5 6 7	2015a. E-5 Population and Housing Estimates for Cities, Counties, and the State, 2011-2015. http://www.dof.ca.gov/research/demographic/reports/estimates/e-5/2011-20/view.php. Accessed May 28, 2015.
8 9	2015b. P-4 Projected Households, Household Population, Group Quarters and Persons per
10	Household for the Counties and State of California.
11 12	http://www.dof.ca.gov/research/demographic/projections/. Accessed June 16, 2015.
13 14	California Economic Development Department. 2015. California Labor Market Info, The Economy, Los Angeles County Profile. Accessed October 20, 2015.
15 16 17	http://www.labormarketinfo.edd.ca.gov/cgi/dataBrowsing/localAreaProfileQSResults.asp?menuChoice=&state=true&geogArea=0604000037&selectedArea=Los%20Angeles%20County. Accessed October 20, 2015.
18 19 20 21 22 23	City of Bell Gardens. 2013. City of Bell Gardens General Plan 2013-2021 Housing Element Update. http://www.hcd.ca.gov/housing-policy-development/housing-resource-center/plan/he/housing-element-documents/bell_gardens_5th_adopted012114.pdf Accessed November 5, 2015.
24 25	City of Commerce. 2013. City of Commerce General Plan 2014-2021 Housing Element.
26 27 28	City of Industry. 2014. City of Industry Housing Element 2014-2021. http://www.cityofindustry.org/?p=city-hall&s=general-plan. Accessed November 5, 2015.
29 30	City of Montebello. 2014. City of Montebello 2014-2021 Housing Element.
31 32 33 34	City of Monterey Park. 2013. Monterey Park General Plan. Housing Element 2014-2021. http://www.montereypark.ca.gov/DocumentCenter/View/1118 Accessed November 5, 2015.
35 36 37 38	City of Pasadena. 2014. City of Pasadena Housing Element 2014-2021. http://www.cityofpasadena.net/Planning/CommunityPlanning/General_Plan/ Accessed November 5, 2015.
39 40 41	City of Rosemead. 2013. City of Rosemead General Plan 2014-2021 Housing Element. http://www.cityofrosemead.org/index.aspx?page=88 Accessed November 5, 2015.
42 43 44	City of South El Monte. 2000. General Plan Housing Element Update. http://www.ci.south-el-monte.ca.us/ABOUTUS/GeneralPlan.aspx. Accessed March 25, 2015.
45 46 47 48	Los Angeles County. 2014. Los Angeles County General Plan Housing Element 2014-2021. http://planning.lacounty.gov/assets/upl/project/housing_element.pdf. Accessed November 5, 2015.

1 2 3	Los Angeles Tourism and Convention Board. 2015. Los Angeles Tourism by Numbers 2014 Quick Facts. http://www.discoverlosangeles.com/tourism/research. Accessed May 28, 2015.
4 5 6 7	United States Census Bureau. 2013. QuickFacts. http://www.census.gov/quickfacts/table/PST045214/00,0644000,06037. Accessed October 30, 2015.
8	Project Description
9 10 11 12 13	APLIC (Avian Power Line Interaction Committee). 2006. Suggested Practices for Avian Protection on Power Lines: The State of the Art in 2006. http://www.dodpif.org/downloads/APLIC_2006_SuggestedPractices.pdf. Accessed January 12, 2015
14 15 16 17	2012. Reducing Avian Collisions with Power Lines: The State of the Art in 2012. http://www.aplic.org/uploads/files/11218/Reducing_Avian_Collisions_2012watermarkLR. pdf. Accessed January 12, 2015
18 19 20	CPUC (California Public Utilities Commission). 1995. General Order No. 131-D. http://docs.cpuc.ca.gov/PUBLISHED/Graphics/589.PDF. Accessed January 12, 2015.
21 22	Edison Electric Institute. 2005. Glossary of Electric Industry Terms.
23 24	Grigsby, L. L., et al. 2001. The Electric Power Engineering Handbook. USA: CRC Press.
25 26 27	MWD (Metropolitan Water District of Southern California). 2015. Scoping Comment on the Mesa Substation Project. July 1.
28 29 30	SCE (Southern California Edison). 2015. Geographic Information Systems Data for the Mesa Substation Project.
31	Public Services and Utilities
32 33 34 35	California Office of the Governor. 2014a. Governor Brown Declares State of Emergency. https://www.gov.ca.gov/news.php?id=18368. January 17, 2014. Accessed January 25, 2016.
36 37 38	2014b. Executive Order B-18-12. https://www.gov.ca.gov/news.php?id=17508. April 25, 2012. Accessed January 25, 2016.
39 40 41 42 43	CalRecycle (California Department of Resources Recycling and Recovery). 2015a. Facility/Site Summary Details: Azusa Land Reclamation Co. Landfill (19-AA-0013). http://www.calrecycle.ca.gov/SWFacilities/Directory/19-AA-0013/Detail/. Accessed November 6, 2015.
44 45 46	2015b. Facility/Site Summary Details: Savage Canyon Landfill (19-AH-0001). http://www.calrecycle.ca.gov/SWFacilities/Directory/19-AH-0001/Detail/. Accessed November 6, 2015.

1	2015c. Facility/Site Summary Details: Scholl Canyon Landfill (19-AA-0012).
2	http://www.calrecycle.ca.gov/SWFacilities/Directory/19-AA-0012/Detail/. Accessed
3	November 6, 2015.
4	
5 6	City of Bell Gardens. 1995. General Plan 2010. As provided by Debby Linn, Contract Planner, City of Bell Gardens
7	City of Commerce. 2008. 2020 General Plan.
8	http://www.ci.commerce.ca.us/DocumentCenter/Home/View/152. March 25, 2015
9	neep., , www.encommerce.ca.as, bocamencoencer, nome, view, 152. March 25, 2015
10	City of Industry. 2014. City of Industry 2014 General Plan. http://www.cityofindustry.org/?p=city-
11	hall&s=general-plan. Accessed November 5, 2015.
12	namas general plant necessea tvovember 5, 2015.
13	City of Montebello. Not dated. About Montebello Fire Department.
14	http://www.cityofmontebello.com/depts/fire/admin.asp. Accessed July 10, 2015.
15	ntep., / www.ertyonnoncebeno.com/ depts/ in e/ damm.dsp. necessed july 10, 2015.
16	1975. City of Montebello General Plan Conservation Element.
17	http://www.cityofmontebello.com/depts/planning_n_community_development/planning_d
18	ivision/general_plan/default.asp. Accessed July 14, 2015.
19	TVISION general_plan / deladicasp. Necessed July 11, 2015.
20	1993. City of Montebello General Plan Parks and Recreation Element.
21	http://www.cityofmontebello.com/depts/planning_n_community_development/planning_d
22	ivision/general_plan/default.asp. Accessed July 14, 2015.
23	Trision, general_plan, deladicasp. Necessed July 11, 2015.
24	2015. About Montebello Police Department.
25	http://www.cityofmontebello.com/depts/police/. Accessed November 12, 2015.
26	ntep., 7 www.ortyonnontebeno.com/ depts/ ponce/. necessed november 12, 2010.
27	City of Monterey Park. Not dated. About City of Monterey Park Storm Drain.
28	http://www.montereypark.ca.gov/876/GoMPK-Online-Service-
29	Request?goparms=cid%3D22612. Accessed July 20, 2015.
30	Request. goparins eta 7,00000011. Necessea jary 20, 2015.
31	2000. City of Monterey Park General Plan. As provided by Samantha Tewasart, Senior Planner,
32	City of Monterey Park. http://www.montereypark.ca.gov/253/General-Plan.
33	diej of Fronterey Furth heepijj www.montereypurmoutgovj 2007 denoral Furth
34	2005. Urban Water Management Plan. http://www.montereypark.ca.gov/612/2005-Urban-
35	Water-Management-Plan. Accessed July 14, 2015.
36	
37	2012. Water Management Plan.
38	
39	2014. Monterey Park Welcomes Scott Haberle as New Fire Chief. City of Monterey Park News
40	Release.http://www.montereypark.ca.gov/ArchiveCenter/ViewFile/Item/217. Accessed
41	November 12, 2015.
42	110101110111111111111111111111111111111
43	2015a. About City of Monterey Park Police Department.
44	http://www.montereypark.ca.gov/393/Police. Accessed November 12, 2015.
45	ncepi, i www.moneerey.par.med.gov, 550/1 oneer neeessed wevenber 12, 2010.
46	2015b. An Ordinance Enacting Water Conservation Measures and Requirements in
47	Accordance with Emergency Regulations Promulgated by the California State Water
48	Resources Control Board. http://www.montereypark.ca.gov/DocumentCenter/View/4415.
49	Accessed July 14, 2015.

1	
2	2015c. Stage 2 Drought Emergency Restrictions.
3	http://www.montereypark.ca.gov/614/Conservation-Education. Accessed April 20, 2016.
4	
5	City of Pasadena. Not dated. General Plan Public Facilities Element.
6	http://cityofpasadena.net/Planning/CommunityPlanning/General_Plan_Public_Facilities_E
7	ement/. Accessed March 25, 2015.
8	
9	City of Rosemead. 2010. City of Rosemead General Plan Update.
10	http://www.cityofrosemead.org/Modules/ShowDocument.aspx?documentid=1100.
11	Accessed March 25, 2015.
12	
13	City of South El Monte. 2000. General Plan. http://www.ci.south-el-
14	monte.ca.us/ABOUTUS/GeneralPlan.aspx. Accessed March 25, 2015.
15	a
16	County of Los Angeles. 1987. Code of Ordinances.
17	https://library.municode.com/index.aspx?clientId=16274. Accessed July 14, 2015.
18	2010 Water Wasting Onlinens
19 20	2010. Water Wasting Ordinance. http://www.centralbasin.org/assets/board_agendas/226/LA%20County%20Water%20W
21	asting%200rdinance%20final.pdf. Accessed July 14, 2015.
22	asting 702001 diliance 7020111ai.pdf. Accessed July 14, 2013.
23	2015. Los Angeles County 2035 General Plan. 2015.
24	http://planning.lacounty.gov/generalplan. Accessed March 25, 2015.
25	neepi, / prammignacounty 180 / general pram riceessea Pratein 20, 2010
26	LACDPW (County of Los Angeles Department of Public Works). 2015. Los Angeles River Watershed
27	http://dpw.lacounty.gov/wmd/watershed/la/. Accessed November 12, 2015.
28	
29	LACoFD (County of Los Angeles Fire Department). Undated. Fires Station Listings.
30	http://www.fire.lacounty.gov/fire-station-listings/. Accessed July 10, 2015.
31	
32	LA Times (Los Angeles Times). 2015. Mapping L.A.: Whittier Narrows, police jurisdictions.
33	http://maps.latimes.com/neighborhoods/neighborhood/whittier-narrows/crime/.
34	Accessed October 20, 2015.
35	
36	Main San Gabriel Basin Watermaster. 2011. Annual Report.
37	http://media.wix.com/ugd/af1ff8_402999fa2299439c862cb82fbbd28caa.pdf. Accessed
38	December 30, 2015.
39	
40	2012. Annual Report.
41	http://media.wix.com/ugd/af1ff8_9fa152a189a24ca1be9b1ea9657ed132.pdf. Accessed
42	December 30, 2015.
43	2012 Annual Donort
44 45	2013. Annual Report.
45 46	http://media.wix.com/ugd/af1ff8_4623a728722845c9ad168952d108d971.pdf. Accessed
46 47	December 30, 2015.
47	

1	2014. Annual Report.
2	http://media.wix.com/ugd/af1ff8_3e352ab4ce674782821ffb60a37ada4e.pdf. Accessed
3	December 30, 2015.
4	
5	2015a. Resolution No. 05-15-272: Determining Operation Safe Yield for Said basin for Fiscal
6	Year 2015-16 through 2019-20.
7	http://media.wix.com/ugd/af1ff8_cbc8e8a3ee6449ff9acdaf1dad0dfe93.pdf. Accessed
8	February 22, 2016.
9	
10	2015b. Annual Report.
11	http://media.wix.com/ugd/af1ff8_1d30b7f8d78e4e74878789c229b343e9.pdf. Accessed
12	December 30, 2015.
13	
14	MWD (Metropolitan Water District of Southern California). 2015. Scoping Comment Letter from
15	Deborah Drezner in the Office of the General Manager. July 1, 2015.
16	
17	Phoenix Civil Engineering Inc. 2014. City of Monterey Park Wastewater Collection System Master
18	Plan Update. http://www.montereypark.ca.gov/DocumentCenter/Home/View/2586.
19	Accessed July 10, 2015.
20	
21	Talbot, Paul, Ron Bow, Michael Huntley, and Samantha Tewasart. 2015. Personal Communication
22	with Kristi Black and Silvia Yanez, Ecology and Environment, Inc. on July 24, 2015.
23	
24	Sanitation Districts of Los Angeles County. Not dated.
25	http://www.lacsd.org/wastewater/wastewater_services/proposition_218/facilities.asp.
26	Accessed July 10, 2015.
27	
28	SCE (Southern California Edison). 2015. Response to Data Request #1, Question 11.
29	
30	SWRCB (State Water Resources Control Board). 2014. State Water Resources Control Board
31	Resolution No. 2011-0038 to Adopt an Emergency Regulation for Statewide Urban Water
32	Conservation.
33	http://www.waterboards.ca.gov/board_decisions/adopted_orders/resolutions/2014/rs20
34	14_0038_regs.pdf. Accessed July 15, 2014.
35	
36	Recreation
37	City of Bell Gardens. 1995. City of Bell Gardens General Plan Land Use Element. As provided by
38	Debby Linn, Contract Planner, City of Bell Gardens.
39	2000, 2, 00
40	City of Commerce. 2008. City of Commerce 2020 General Plan.
41	http://www.ci.commerce.ca.us/DocumentCenter/Home/View/152. Accessed March 25,
42	2015.
43	
44	City of Industry. 2014. City of Industry General Plan. http://www.cityofindustry.org/?p=city-
45	hall&s=general-plan. Accessed November 6, 2015.
46	
47	City of Montebello. 1993. City of Montebello General Plan Amended Parks and Recreation Element.
48	http://www.cityofmontebello.com/depts/planning_n_community_development/planning_d
49	ivision/general plan/default ash Accessed November 6, 2015

2 3	City of Monterey Park. 2001. City of Monterey Park General Plan. http://www.montereypark.ca.gov/253/General-Plan. Accessed November 6, 2015.
4 5 6 7	City of Pasadena. 2007. City of Pasadena General Plan Green Space, Recreation and Parks Element. Accessed November 5, 2015.
8 9 10	City of Rosemead. 2010. City of Rosemead General Plan Update. http://www.cityofrosemead.org/index.aspx?page=88. Accessed November 6, 2015.
11 12 13	City of South El Monte. 2000. City of South El Monte General Plan Resources Element. http://www.ci.south-el-monte.ca.us/ABOUTUS/GeneralPlan.aspx. Accessed November 6, 2015.
15 16 17	County of Los Angeles. 2015a. County of Los Angles General Plan. http://planning.lacounty.gov/generalplan/generalplan. Accessed November 6, 2015.
18 19 20 21	2015b. Los Angeles County GIS Data Portal. GIS Data for LA County. LA County Land Types. http://egis3.lacounty.gov/dataportal/2015/01/08/la-county-land-types/. August. Accessed August 15, 2015.
22 23 24 25	2015c. Los Angeles County GIS Data Portal. GIS Data for LA County. Department of Parks and Recreation Trails. http://egis3.lacounty.gov/dataportal/2011/01/25/existing-county-trails-2010/. Accessed December 30, 2015.
26 27	ESRI (Environmental Systems Research Institute). 2010. CD Data. Accessed June 25, 2015.
28 29	Google Earth Pro. 2015. Version 7.1.2.2041. Accessed November 5, 2015.
30 31 32	Los Angeles County Department of Public Works. 2015. Bikeways Map. http://dpw.lacounty.gov/pdd/bike/map.cfm. Accessed February 22, 2016.
33 34 35	SCE (Southern California Edison). 2015a. Proponents Environmental Assessment Mesa 500-kV Substation Project.
36 37	2015b. Geographic Information Systems Data for the Mesa Substation Project.
38	Traffic and Transportation
39 40	AECOM. 2014. Recirculated Draft Environmental Impact Report For the Montebello Hills Specific Plan.
41 42 43	http://www.cityofmontebello.com/depts/planning_n_community_development/planning_division/montebello_hills_specific_plan.asp. Accessed December 28, 2015.
14 15 16	California Inter-Utility Coordination Committee. 2010. California Joint Utility Traffic Control Manual. 5^{th} edition. April 2010.
47 48 49	California Law. 2015. Vehicle Code Section 35100-35111, Section 35250-35252, 35400-35414, 35550-35558; and Streets and Highway Code Section 670-695. http://www.leginfo.ca.gov/calaw.html. Accessed December 8, 2015.

1	
2 3	Caltrans (California Department of Transportation). 2002. Guide for the Preparation of Traffic Impact Studies.
4 5 6	2008. California State Rail Plan. 2008. http://californiastaterailplan.dot.ca.gov/docs/SRP07 _FINAL_Apprvd.pdf. Accessed July 20, 2015.
7 8 9	2015a. Encroachment Permits. http://www.dot.ca.gov/hq/traffops/developserv/permits/. Accessed June 23, 2015.
10 11 12	2015b. Transportation Permits. http://www.dot.ca.gov/hq/traffops/permits. Accessed July 6, 2015.
13 14 15	City of Commerce. Not dated. City of Commerce Municipal Bus Lines. http://ca-commerce.civicplus.com/DocumentCenter/View/2383. Accessed July 16, 2015.
16 17 18	City of Montebello. Not dated. Montebello Bus Lines. http://www.ridembl.com/. Accessed July 16, 2015.
19 20 21 22	1975. City of Montebello General Plan, Circulation Element. http://www.cityofmontebello.com/depts/planning_n_community_development/planning_division/general_plan/default.asp. Accessed April 8, 2015.
232425	City of Monterey Park. Not dated. Spirit Bus Map. http://www.montereypark.ca.gov/549/Spirit-Bus. Accessed July 16, 2015.
26 27 28 29	2001. City of Monterey Park General Plan, Circulation Element. http://www.montereypark.ca.gov/330/Circulation-Element. Accessed April 8, 2015.
30 31 32	2006. City of Monterey Park Traffic Impact Study Guidelines. Prepared by the City of Monterey Park Engineering Division.
33 34 35	City of Pasadena. 2004. City of Pasadena General Plan Mobility Element. http://cityofpasadena.net/GeneralPlan/. Accessed April 8, 2015.
36 37 38	City of Rosemead. 2010. City of Rosemead General Plan Update. http://www.cityofrosemead.org/index.aspx?page=88. Accessed December 8, 2015
39 40 41 42 43	Federal Aviation Administration. 2015. Flight Standards Information Management System, Volume 3 General Technical Administration, Chapter 51 Part 133 External Load Operations, Section 6 Evaluate a Part 133 Congested Area Plan. http://fsims.faa.gov/wdocs/8900.1/v03%20tech%20admin/chapter%2051/03_051_006.htm. Accessed September 4, 2015.
44 45 46 47 48	Los Angeles County. 2015. Los Angeles County General Plan. http://planning.lacounty.gov/assets/upl/project/gp_final-general-plan.pdf. Accessed December 28, 2015.

1 2	Los Angeles County Metropolitan Transportation Authority. 2010. Congestion Management Program. http://media.metro.net/docs/cmp_final_2010.pdf Accessed December 8, 2016.
3 4	2015. Bus and Rail System Map.
5	
6 7	Municode. 2015a. Montebello, California Code of Ordinances Title 10 Vehicles and Traffic, Chapter 40.01 Excess weight/size permit; Title 12 Street, Sidewalks, and Public Places, Chapter 4.05
8 9	Street work Permit Required, Chapter 4.06 Excavations and obstructions Permit Required.
10	https://www.municode.com/library/ca/montebello/codes/code_of_ordinances?nodeId=TI T12STSIPUPL. Accessed September 4, 2015.
11 12	2015b. Rosemead, California Code of Ordinances, Title 10 Vehicles and Traffic, Chapter 10.08
13 14	Weight Limits and Truck Routes. https://www.municode.com/library/ca/rosemead/codes/code_of_ordinances?nodeId=CD_
15 16	ORD_TIT10VETR Accessed December 8, 2015.
17 18	2015c. Pasadena, California Code of Ordinances, Title 10 Vehicles and Traffic, Chapter 10.52 Truck Routes.
19	https://www.municode.com/library/ca/pasadena/codes/code_of_ordinances?nodeId=TIT
20 21	10VETR Accessed December 8, 2015.
22 23	2015d. Commerce, California Code of Ordinances, Title 10 Vehicles and Traffic, Chapter 10.52 Truck Traffic.
242526	https://www.municode.com/library/ca/commerce/codes/code_of_ordinances?nodeId=TIT 10VETR Accessed December 8, 2015.
27	2015e. El Monte, California Code of Ordinances, Title 10 Vehicles and Traffic, Chapter 10.12
28	Truck Routes.
29 30 31	https://www.municode.com/library/ca/el_monte/codes/code_of_ordinances?nodeId=TIT1 0VETR Accessed December 8, 2015.
32 33 34	Southern California Association of Governments. 2012. Regional Transportation Plan 2012-2035. http://rtpscs.scag.ca.gov/Documents/2012/final/f2012RTPSCS.pdf. Accessed December 8, 2015.
35 36	Qcode. 2015. Monterey Park Municipal Code, Title 10 Vehicles and Traffic, Chapter 10.46 Oversize,
37 38	Overweight and Overloaded Vehicles; Title 13 Public Property, Chapter 13.16 Excavations; Title 21 Zoning, Chapter 21.22.180 Access Driveways.
39	http://qcode.us/codes/montereypark/?view=desktop&topic=0. Accessed September 4,
40 41	2015.
42 43 44	Transpo Group. 2015. Revised Draft Traffic Impact Analysis: Mesa 500-kV Substation. Newport Beach, CA.
45 46 47	Transportation Research Board. 2010. Highway Capacity Manual 2010. Volumes 1-3. Washington, DC.
47 48 49	United States Government Printing Office. 2015. Title 14 Aeronautics and Space, Part 77 Safe

Alteration Requiring Notice. http://www.ecfr.gov/cgi-bin/retrieveECFR?gp=1&SID=33283aace99a25abcd7c8a7e7ec583ce&ty=HTML&h=L&mc=true&n=pt14.2.77&r=PART#se14.2.77_19. Accessed December 8, 2015.