APPENDIX E. CLASS III CULTURAL RESOURCES SURVEY REPORT AND CULTURAL RESOURCES CORRESPONDENCE



A Class III Cultural Resource Survey for a Proposed Buried Telecommunications Fiber-Optic Line in Happy Valley, Shasta County, California

Prepared by:
Joseph Howell, M.A.
Chance Copperstone, M.A.

A Class III Cultural Resource Survey for a Proposed Buried Telecommunications Fiber-Optic Line in Happy Valley, Shasta County, California

Prepared by:
Joseph Howell, M.A.
Chance Copperstone, M.A.

Principal Investigator: Barbara K. Montgomery, Ph.D.

Prepared for:
Nate Stanislawski
TDS Telecommunications Corporation
525 Junction Road
Madison, Wisconsin 53717

Submitted by: Tierra Right of Way Services, Ltd. 1575 East River Road, Suite 201 Tucson, Arizona 85718

Tierra Archaeological Report No. 2015-021 March 26, 2015

TABLE OF CONTENTS

Abstract	iv
Introduction	1
The Project Area	1
Culture History	3
Historic Era (A.D. 1848–1940)	3
Previous Research	8
Survey Expectations	11
Survey Methods	11
Survey Results	23
Isolated Occurrences	24
Happy Valley Ditch	
Igo Inn (Independent Order of Odd Fellows Welcome Lodge No. 209)	
Cloverdale Cemetery	
Conclusion and Recommendations	32
References	34
LIST OF FIGURES	
Figure 1. Location of the project area	2
Figure 2.A. Index map of GLO maps showing location of the project area	
Figure 2.B. GLO map (1876) showing location of the project area	
Figure 2.C. GLO maps (1876 and 1857) showing location of the project area	
Figure 2.D. GLO maps (1857 and 1870) showing location of the project area	
Figure 2.E. GLO map (1870) showing location of the project area.	
Figure 2.F. GLO map (1857 and 1870) showing location of the project area	
Figure 2.G. GLO map (1870) showing location of the project area.	18
Figure 2.H. GLO map (1870) showing location of the project area.	19
Figure 2.I. GLO map (1870) showing location of the project area	20
Figure 2.J. GLO maps (1870) showing location of the project area.	
LIST OF PHOTOS	
Photo 1. Cloverdale Road (with Happy Valley Ditch). View is to the northwest	4
Photo 2. Oak Street, from Hawthorn Avenue. View is to the north	
Photo 3. Laverne Lane. View is to the east	
Photo 4. Scout Avenue. View is to the west	5
Photo 5. View to the north along Olive Street, from Palm Avenue	6
Photo 6. Palm Avenue, from Monte Vista Road. View is to the west	6
Photo 7. View to the north along Happy Valley Road, from Coyote Lane (southernmost end	
of project area).	7
Photo 8. Treat Avenue. View is to the west.	
Photo 9. View towards site CA-SHA-3373H. View is to the south	24
Photo 10. IO 1. Aggregate concrete/metal culvert.	25
Photo 11. IO 3. Concrete "box."	25
Photo 12. IO 4. Concrete pipe with 1942 inscription.	
Photo 13. IO 9. 1949 survey benchmark.	
Photo 14. IO 10. Concrete structure.	27

Photo 15. Happy Valley Ditch, along Cloverdale Road. View is to the northwest	28
Photo 16. Happy Valley Ditch, crossing Cloverdale Road. View is to the north	28
Photo 17. Happy Valley Ditch, crossing Cloverdale Road. View is to the south.	29
Photo 18. Concrete-lined portion of Happy Valley Ditch.	29
Photo 19. Concrete-lined portion of Happy Valley Ditch.	
Photo 20. Igo Inn, front. View is to the southwest.	
Photo 21. Igo Inn, southeastern side. View is to the north-northwest	31
Photo 22. Igo Inn, detail of northeast foundation corner.	
LIST OF TABLES Table 1. Previous Surveys within a 0.8-km (0.5-Mile) Radius of the Project Area	
Table 2. Previously Recorded Sites within a 0.8-km (0.5-Mile) Radius of the Project Area Table 3. Management Recommendations	
LIST OF APPENDICES	
Appendix A Class I Research	A.1
Appendix B California Office of Historic Preservation Forms	B.1
Appendix C Results	C.1

ABSTRACT

PROJECT TITLE: A Class III Cultural Resource Survey for a Proposed Buried

Telecommunications Fiber-Optic Line in Happy Valley, Shasta

County, California

LAND STATUS: Shasta County

AGENCY: California Public Utilities Commission (CPUC)

PROJECT

DESCRIPTION: A Class III cultural resource survey of approximately 24.6 linear km

(15.3 linear miles) was conducted in anticipation of a proposed buried

fiber-optic telecommunications line installation.

TIERRA PROJECT NO.: 14T0-133

TIERRA REPORT NO.: 2015-021

DATES OF FIELDWORK: February 24–26, 2015

PROJECT LOCATION: The project area is located in Sections 27, 34, and 35 of Township 31

North, Range 6 West; Sections 1 and 2 of Township 30 North, Range 6 West; and Sections 5–11, 14–17, 19–24, 26, and 27 of Township 30 North, Range 5 West, Mount Diablo Meridian, on the Igo (1979), Ono (1981), and Olinda (1964, photoinspected 1976) 7.5-minute U.S.

Geological Survey quadrangles, in Shasta County, California.

AREA SURVEYED: Approximately 182.3 acres (73.8 ha)

NO. OF SITES
RECOMMENDED

AS NRHP ELIGIBLE: 0

NO. OF SITES RECOMMENDED

AS NRHP INELIGIBLE: 1

NO. OF ISOLATED

OCCURRENCES: 10

MANAGEMENT

RECOMMENDATIONS: One previously recorded site, 1 historic building, 10 isolated

occurrences, and 1 historic cemetery were encountered during the current survey. The site consists of a historic ditch, the Happy Valley Ditch (CA-SHA-3382H). The historic building consists of the Igo

Inn. The fiber line will be rerouted from its originally planned route to the opposite side of the road across from the Igo Inn. It is anticipated that the ditch and structure will remain unaffected by the proposed construction activities and therefore there will be No Adverse Effect to these resources. Tierra recommends that the proposed undertaking be allowed to proceed; however, a reroute of the buried fiber-optic line is recommended in the vicinity of the Cloverdale Cemetery. TDS Telecommunications Corporation has agreed to reroute the line to the opposite side of the road across from the cemetery. However, if a reroute is not possible, monitoring by a qualified archaeologist is recommended during construction work in the vicinity of the cemetery.

The clients and all subcontractors are reminded that if human remains or funerary objects are uncovered during future ground-disturbing activities, California Environmental Quality Act Statute 15064.5(e) requires that all work must be stopped in the area of discovery and that the coroner of the County in which the remains are discovered be contacted to determine that no investigation into the cause of death is required. If the coroner determines the remains to be Native American, notification will be sent to the Native American Heritage Commission, which will identify the person or persons it believes to be the most likely descendents of the deceased Native American. The most likely descendent may make recommendations to the landowner or the person responsible for the excavation work as to the means of treating or disposing of the human remains and any associated grave goods with appropriate dignity, as provided in Public Resources Code Section 5097.98.

INTRODUCTION

At the request of Nate Stanislawski of TDS Telecommunications Corporation (TDS), Tierra Right of Way Services, Ltd. (Tierra), performed a Class III cultural resource survey of approximately 24.6 linear km (15.3 linear miles) in anticipation of the installation of buried fiber-optic telecommunications lines and seven nodes between the towns of Igo and Olinda, in Shasta County, California. TDS is proposing to upgrade their existing network using California Advanced Services Fund funds. Because the project is a public utility, it falls under the regulation of the California Public Utilities Commission (CPUC). Because the fiber-optic project is being permitted through the CPUC, the survey was conducted according to the environmental permitting guidelines for cultural resources mandated by the California Environmental Quality Act (CEQA) (California Public Resources Code 21000–21177).

The survey was conducted by Ben Curry (field director) and Chance Copperstone, M.A. (field technician), on February 24–26, 2015. A total of approximately 4.75 person-field-days was required to complete the survey. Barbara K. Montgomery, Ph.D., was principal investigator for the project. Tom Euler served as project manager.

THE PROJECT AREA

The project area consists of approximately 24.6 linear km (15.3 linear miles) of proposed buried utility corridors. Previously installed utilities, in the form of copper telephone cable and other utilities, already exist within the corridors. However, fiber-optic line has not been previously installed in any of the surveyed corridors, and all trenches excavated within the project area will be new. About 7.8 linear km (4.8 linear miles) of the project area already contains buried fiber-optic line and will not be subjected to trenching; except for the locations of two nodes, this portion of the project area was not surveyed. The plow insertion of the fiber-optic lines requires trenches measuring between 0.3 and 0.6 m (1 and 2 feet) in width and approximately 1.2 m (4 feet) in depth. The width of the project area, which corresponds to the surveyed area, was 30 m (98 feet). In total, the project area is approximately 73.8 ha (182.3 acres). The project area is located in Sections 27, 34, and 35 of Township 31 North, Range 6 West; Sections 1 and 2 of Township 30 North, Range 6 West; and Sections 5–11, 14–17, 19–24, 26, and 27 of Township 30 North, Range 5 West, Mount Diablo Meridian, on the Igo (1979), Ono (1981), and Olinda (1964, photoinspected 1976) 7.5-minute U.S. Geological Survey (USGS) quadrangles, in Shasta County, California (Figure 1). The project area is located entirely within Shasta County jurisdiction.

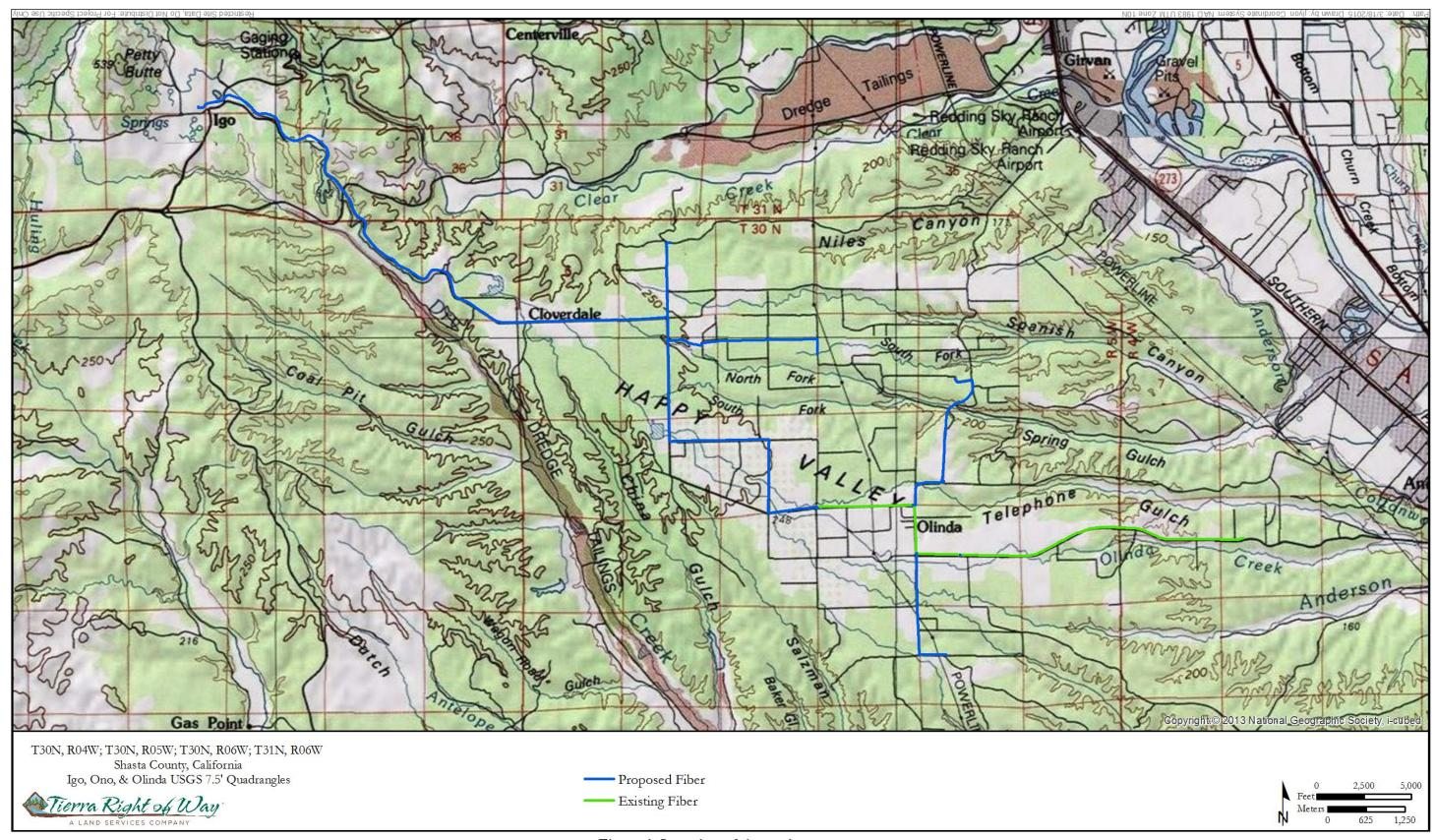


Figure 1. Location of the project area.

Tierra Archaeological Report No. 2015-021

The project area is located in Shasta County, in north-central California within the northern portion of the Sacramento valley where the valley meets the Cascade Range. The utility corridors follow existing roads, and most are located between road shoulders and open fields. The major roads paralleled by the project corridor/project area include South Fork Road, Cloverdale Road (Photo 1), Oak Street (Photo 2), China Gulch Drive, Craig Lane, Laverne Lane (Photo 3), Serendipity Lane, Scout Avenue (Photo 4), Olive Street (Photo 5), Palm Avenue (Photo 6), Happy Valley Road (Photo 7), and Treat Avenue (Photo 8). Most of the surface area of the 30-m-wide (98-foot-wide) corridor is covered by asphalt, extends onto private or otherwise fenced-off land, and has been leveled and graded during road construction.

CULTURE HISTORY

Because no prehistoric remains or historic Native American remains were found during the survey, an account of the prehistoric and protohistoric periods of the project area will not be provided here.

Historic Era (A.D. 1848–1940)

The Igo and Ono mining districts are two adjacent districts named after their respective towns (Igo is about 6.4 km (4 miles) east of Ono) in southwestern Shasta County, about 24 km (15 miles) southwest of Redding. Placer mining in the area began soon after the California Gold Rush, which commenced in earnest following the discovery of gold at Sutter's Mill in 1848 and had ended by 1855. From the 1860s through the 1880s, hydraulic and drift mining was highly productive, particularly at the Hardscrabble and Russell mines near Igo. Many Chinese miners were here during this period, and one local tradition has it that the names "Igo" and "Ono" derive from the pidgin expressions "I go?" and "oh no!" spoken by the Chinese when they were told to move on (Vaughan 2002b:6).

Reading's Bar, a sand bar landform at the mouth of the canyon of Clear Creek associated with Major Pierson B. Reading (not to be confused with Benjamin B. Redding, a railroad man after whom the town of Redding was named), was the location of the first gold discovery in Shasta County. The settlement that grew up at the location eventually became known as Horsetown (Southwest Shasta Historical Group 2011). It was claimed that as many as 52 ounces of gold were recovered per day (Amy Huberland, personal communication December 18, 2014). Large-scale mining operations in the region began in 1851. Although a number of Chinese were present in Shasta County in the 1850s, the influx of Chinese laborers increased in the area around Igo in the 1860s as hydraulic mining and the need for water control grew. Most of the ditches in the area were constructed by Chinese labor. During the 1860s, many Chinese persons accumulated their own capital and started their own mining operations (Ritter 1986:7–8).

The town of Piety Hill, originally established in 1849, was a precursor to the town of Igo. By around 1860, the town had approximately 1,500 residents, roughly 600 of whom were Chinese (Vaughan 2002b:7). As the Hardscrabble Mine steadily increased its operations, Piety Hill was found to be situated in the way of the expanding mine. It was proposed that the town be moved across Conger Gulch, which—in terms of mineral resources—was an unproductive location. The town was relocated in 1866, becoming known as Igo (perhaps named according to the account related above). Some of the houses and buildings, including the structure that is now the Igo Inn (see the Results section, below), were moved to the new location. Many of the Chinese residents stayed behind when the Euro-American population relocated, and by 1888 Piety Hill had become a predominately Chinese settlement (Ritter 1986:9).



Photo 1. Cloverdale Road (with Happy Valley Ditch). View is to the northwest.



Photo 2. Oak Street, from Hawthorn Avenue. View is to the north.



Photo 3. Laverne Lane. View is to the east.



Photo 4. Scout Avenue. View is to the west.



Photo 5. View to the north along Olive Street, from Palm Avenue.



Photo 6. Palm Avenue, from Monte Vista Road. View is to the west.



Photo 7. View to the north along Happy Valley Road, from Coyote Lane (southernmost end of project area).



Photo 8. Treat Avenue. View is to the west.

Elsewhere in the region, the old California Oregon Road near Anderson is a historic landmark. Elias Anderson was one of Shasta County's first non-Native settlers. In 1856, Elias purchased the American Ranch, and the town of Anderson, a stopping place on the Oregon to California Trail, developed around it (Amy Huberland, personal communication December 18, 2014; Clark 1970).

Mining continued to be the predominant industry in Shasta County until about 1900, by which time the region's placer deposits had been largely depleted. Settlers and miners turned increasingly to farming and ranching, and many mining settlements were depopulated as people relocated to the Redding area. During the 1930s, there was a resurgence in mining, with power shovels and dragline dredges being the primary technology by which gold was extracted. The dredging produced large amounts of waste material in the form of rocks and sand, which was collected into tailings that visible in the area today (Vaughan 2002b:8).

PREVIOUS RESEARCH

Prior to fieldwork, a Class I records search was performed. The Class I search examined all previously conducted surveys and previously recorded sites and historic properties within a 0.8-km (0.5-mile) buffer zone extending from the project footprint. The Class I research was completed through consultation with the California Historical Resources Information System via the Northeast Information Center (NEIC). The NEIC request was received on December 18, 2014. In addition, a Sacred Lands File request was filed with the California Native American Heritage Commission (NAHC) on December 2, 2014. The NAHC indicated that no known sacred sites or Traditional Cultural Properties are located in the project area. To ensure the protection of archaeological sites and historic properties, previous project and site locations depicted on maps are placed as a detachable appendix at the end of this report (Appendix A). Appendix A has been removed from the client copy of this report, but all agency copies are intact. The results of the Class I search are discussed below.

The Class I search found that 32 surveys have been previously conducted, and 19 sites have been previously recorded within the 0.8-km (0.5-mile) buffer (Tables 1 and 2; see Appendix A, Figures A.1–A.10). Of the 19 sites, 17 are historic, 1 is prehistoric, and 1 has both historic and prehistoric components. In addition, the project area is located in the historic Igo-Ono Gold District (see Culture History section above). Portions of the project area intersect with the Happy Valley Ditch (site CA-SHA-3382H), a historic water conveyance system that parallels Cloverdale Road. Although previously recorded, the ditch will be described in greater detail in the Results section.

During a survey conducted by Coyote & Fox Enterprises (CFE) in 2002, Cloverdale Road served as the eastern boundary of a newly recorded historic mining site, CA-SHA-3373H (Vaughan 2002a: 10). The purpose of CFE's survey was a cultural resource assessment of a property owned by Shasta County for a proposed landfill (Vaughan 2002a:1). The newly recorded site was named the Landfill Mining Complex; it incorporated several previously recorded mining sites, as well as new features. The eastern boundary of the site was defined by the limits of the property rather than by the extent of historic mining features (Vaughan 2002a:12). According to the report map (Vaughan 2002a:3, Figure 2), the easternmost boundary of the project area (and therefore the site) is Cloverdale Road. As such, it incorporates the Happy Valley Ditch, although this segment of the ditch was recorded as a separate site and not incorporated into the Landfill Mining Complex. Although not discussed directly in CFE's report, the Landfill Mining Complex presumably was associated with the Piety Hill townsite, which was located along Cloverdale Road in the immediate vicinity.

Table 1. Previous Surveys within a 0.8-km (0.5-Mile) Radius of the Project Area

Project No. (NEIC-Report Detail)	Performing Institution	titution Report Reference	
001743	Jensen & Associates	Jensen 1996	
004107	unknown	Burcell 1996	
004897	Coyote & Fox Enterprises	Vaughan 2002a	
004916	unknown	Barnes 2001	
005011	Coyote & Fox Enterprises	Vaughan 2003	
005021	unknown	Ritter 2003	
005066	Coyote & Fox Enterprises	Vaughan 2002b	
005117	Bureau of Land Management	Ritter 2000	
005449	Jensen & Associates	Jensen 2003	
006232	Coyote & Fox Enterprises	Vaughan 2005a	
006313	Coyote & Fox Enterprises	Vaughan 2005b	
006314	Genesis Society	S. Jensen 2005	
006537	Coyote & Fox Enterprises	Vaughan 2006a	
006624	North State Resources	North State Resources 2005	
007018	ENPLAN	Dalu 2006	
007071	ENPLAN	Wiant and Tuttle 2006	
007072	Genesis Society	S. Jensen 2006	
008484	Cultural Research Associates	Harrington 2007	
008485	Coyote & Fox Enterprises	Vaughan 2006b	
008697	Jensen & Associates	Jensen 1993a	
009165	Jensen & Associates	Jensen 1990	
009167	Jensen & Associates	Jensen 1993b	
009170	Jensen & Associates	Jensen 1991	
009182	ARK II; Jensen & Associates	Dotta 1980; Jensen 1982	
009654	EarthTouch	Billat 2008	
010215	Genesis Society	S. Jensen 2007	
010891	Coyote & Fox Enterprises	Vaughan 2008	
010961	Coyote & Fox Enterprises	Vaughan 2010	
011271	Coyote & Fox Enterprises	Vaughan 2011	
011699	North State Resources	Crawford 2012	
012045	ENPLAN	Brown 2011	
012349a	Far Western Anthropological Research Group	Meyer 2013	

^a This survey was indicated as being present within the Class I buffer but was not depicted on any maps or in any shapefiles provided by the NEIC.

Table 2. Previously Recorded Sites within a 0.8-km (0.5-Mile) Radius of the Project Area

Site No. (Smithsonian or Primary Trinomial)	Site Name or Description	Temporal Placement	Register Status/Whose Opinion
CA-SHA-1194	structural remains and stage road alignment	ca. 1910	not recorded
CA-SHA-1197	mining ditch and associated mine tailings	ca. 1860s–1880s	not recorded
CA-SHA-3373H	Landfill Mining Complex	ca. 1850s–1940s	not eligible/recorder
CA-SHA-3382H	Happy Valley Ditch	possibly 1853–1880	ineligible contributing segment/recorder
CA-SHA-4221H	Ditch Fragment 2 (mining ditch segment)	Historic (unspecified)	not recorded
CA-SHA-4231H	Phillip Martin Home Site and similar properties; ACID-NFR Canal (segment); NFR Dredge Mining; flaked stone scatters (one with ground stone)	Home Site component (1894–1912+); Irrigation period (ca. 1917–1920); Mining component (1938– 1942); recent (1945– present); Prehistoric period to ca. 2000 years B.P.	not eligible, except segment of ACID canal is a contributor to the canal as a whole under Criteria A and C/recorder
CA-SHA-4232H	NFR Olive Tree Home Site	late 1890s	not eligible/recorder
CA-SHA-4239H	Pair Mining and Dining	1914–1945; post-1945	not eligible/recorder
CA-SHA-4304H	Oak Street (wagon road alignment)	before 1869-present	not eligible/recorder
CA-SHA-3477	Horsetown-Piety Hill Road Segment	1850s-1870s+	not recorded
CA-SHA-3779	Grandell Old House	1930s	not recorded (inferred not eligible)
CA-SHA-4222	schoolhouse scatter	Historic (unspecified)	not recorded (inferred not eligible)
CA-SHA-4412	isolated bottle fragment	Historic (unspecified)	not available
CA-SHA-4416	pumphouse, walnut trees, refuse deposit	Historic (unspecified)	not available
CA-SHA-4580	Cloverdale Cabin	late 19th century	not recorded
CA-SHA-4581	Canyon Rim Midden	late Prehistoric	not recorded
CA-SHA-4583	reroute cabin	Historic (unspecified)	not recorded
CA-SHA-4602	NW Section 5 ditches	ca. 1850s–1860s	not recorded
CA-SHA-4629	shack and refuse deposit	Historic (unspecified)	not available

As discussed in the Culture History section above, Piety Hill had become a predominately Chinese settlement by the late 1880s. Today, the Piety Hill townsite has the status of Point of Historical Interest, one of four classifications of historic properties recognized by the California Office of Historic Preservation (OHP); the other classifications are National Register of Historic Places (NRHP) properties, California Historical Landmarks, and California Register properties. For descriptions of these designations and the status of Piety Hill and other historic properties, see the OHP website (OHP 2015). Apparently, the exact extent of Piety Hill has not been defined, although

it is depicted on the north side of what would become Cloverdale Road on a General Land Office (GLO) map from 1876 (see Figure 2.B). It is unknown how much, if any, of Piety Hill was incorporated within the Landfill Mining Complex. Although Cloverdale Road passes by or through the townsite (a historical marker is present at its location), no indication of the townsite was observed in or near the project area, and it was probably located well south of the project area. Because the Piety Hill townsite was not encountered during the survey and may not have existed at all within the project area, no recordings or assessments were made during the current project.

In addition to the Class I records search, three other sources of information were used to locate possible historic properties within the project area and the Class I buffer. First, archival material at the Shasta Historical Society (SHS) in Redding was checked. Tierra archaeologists visited the SHS on February 26, 2015. Relevant information obtained at the SHS is presented in the Results section, below.

The second source of information was the NRHP online database, which lists individual historic properties and historic districts included on the NRHP. No listed properties or districts are present in the project area or within the Class I buffer.

Finally, GLO maps were checked for historic properties that were once—and may still be—present in the project area (Figures 2.A–2.J). Maps for Township 31 North, Range 6 West, dated June 16, 1876; Township 30 North, Range 6 West, dated June 5, 1857; Township 30 North, Range 5 West, dated January 19, 1870; and Township 30 North, Range 4 West, dated January 19, 1870, were reviewed. A few properties are indicated as being present within the 0.8-km (0.5-mile) Class I buffer, most of which are discussed elsewhere in this report (e.g., the Piety Hill townsite). According to the maps, the project area itself does not encroach on any historic properties other than roads.

SURVEY EXPECTATIONS

Because the project area was known to follow road shoulders, and because previously existing buried utilities (particularly copper telephone cable) were known to be present in the road rights-of-way, surface indications of archaeological sites were not expected. The presence of isolated occurrences (IOs) and historic structures such as waterways and possibly buildings was thought to be more likely.

SURVEY METHODS

The survey was conducted in accordance with standards established by the BLM for pedestrian surveys. According to these standards, 100 percent coverage of an area can be claimed if the entire area is surveyed by crews walking transects spaced no more than 15 m (50 feet) apart. The current project corridors were a width of 29.9 m (98 feet) and therefore could be surveyed in compliance with these standards by having an archaeologist walk a transect down and back along the length of each corridor segment offset 7.5 m (25 feet) from the center line. Trimble and Garmin handheld global positioning system (GPS) units were used for spatial control, and the project area was photodocumented.

Cultural properties identified during any survey are evaluated in accordance with standards established by the California Office of Historic Preservation (OHP) (OHP 1995), which in turn follow the NRHP standards defined by the National Park Service (National Park Service 1990).

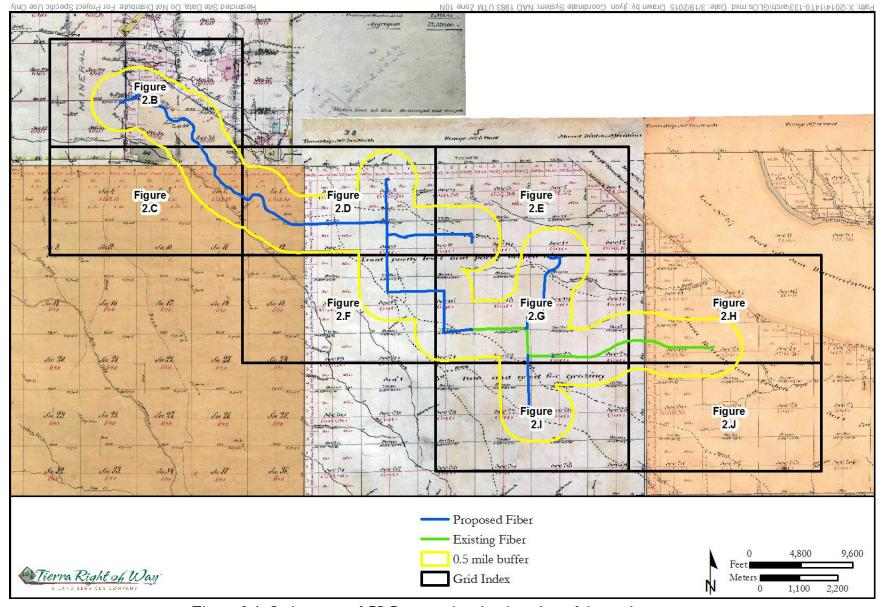


Figure 2.A. Index map of GLO maps showing location of the project area.

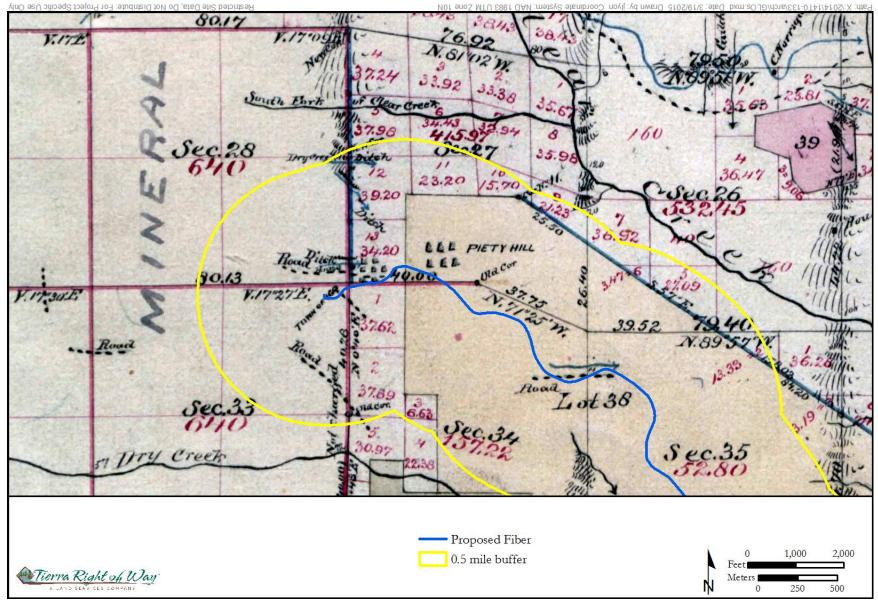


Figure 2.B. GLO map (1876) showing location of the project area.

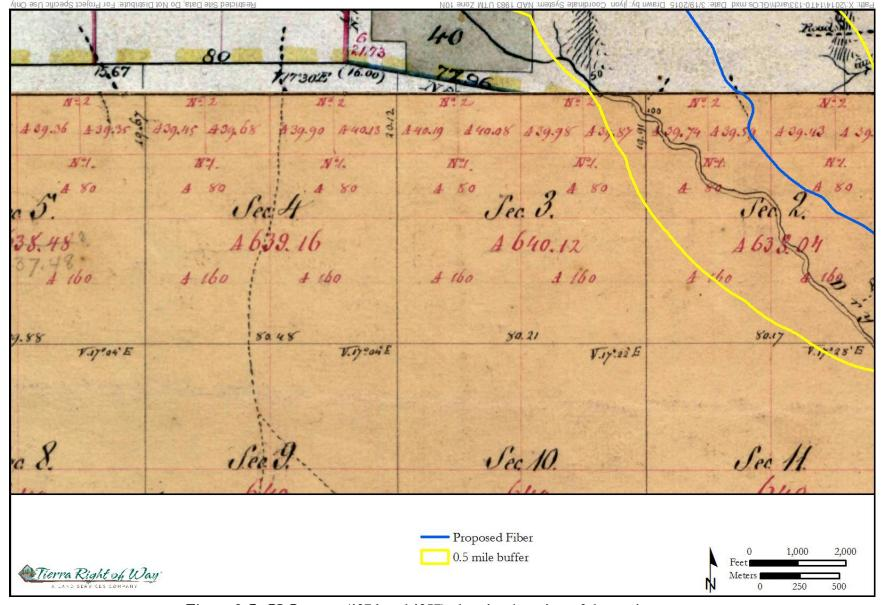


Figure 2.C. GLO maps (1876 and 1857) showing location of the project area.

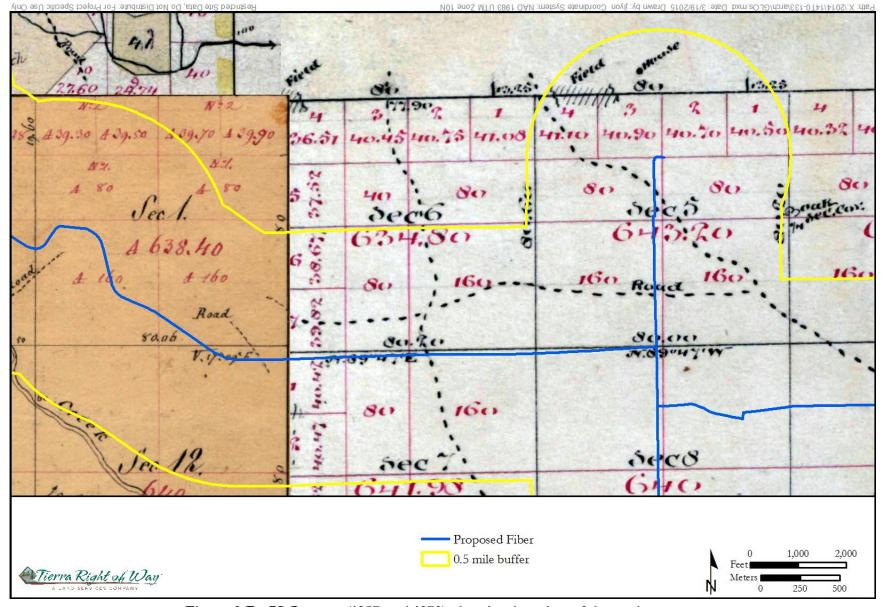


Figure 2.D. GLO maps (1857 and 1870) showing location of the project area.

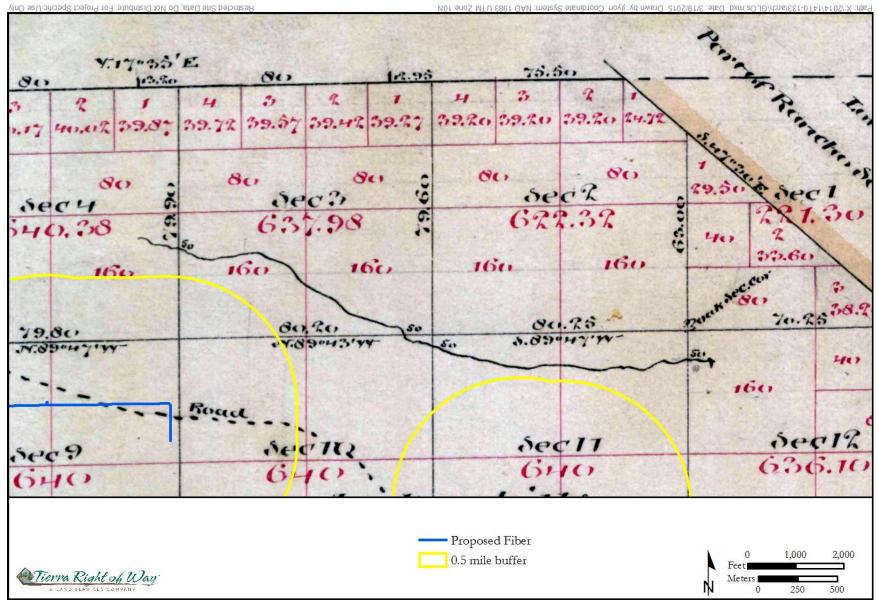


Figure 2.E. GLO map (1870) showing location of the project area.

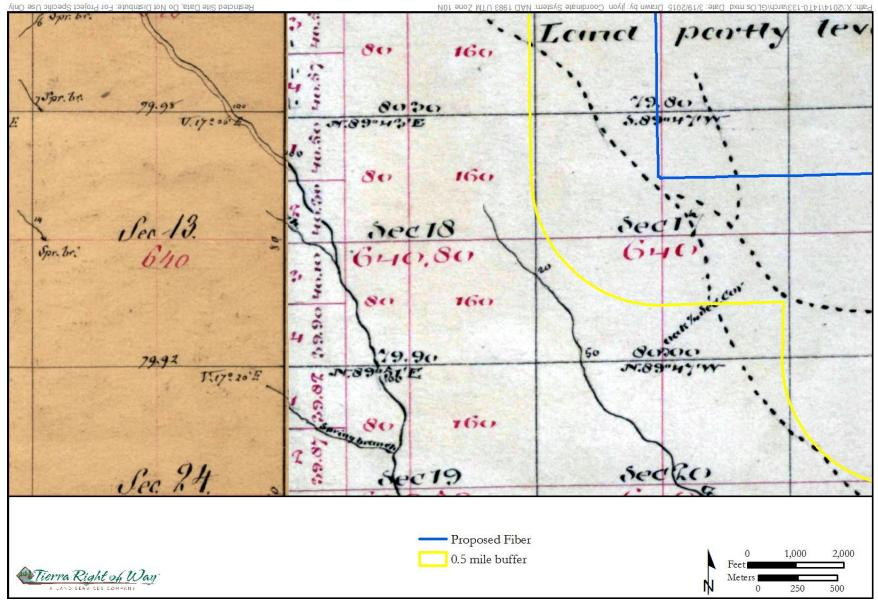


Figure 2.F. GLO map (1857 and 1870) showing location of the project area.

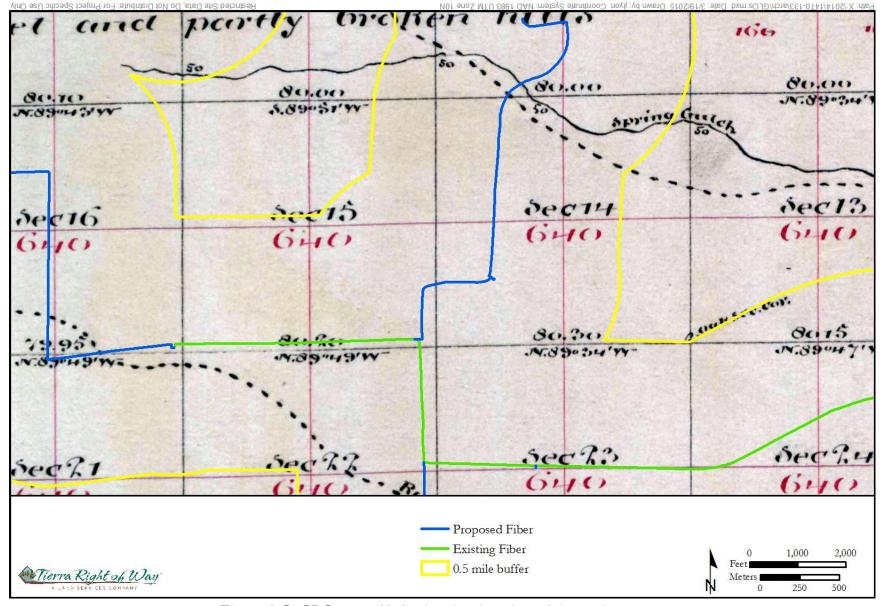


Figure 2.G. GLO map (1870) showing location of the project area.

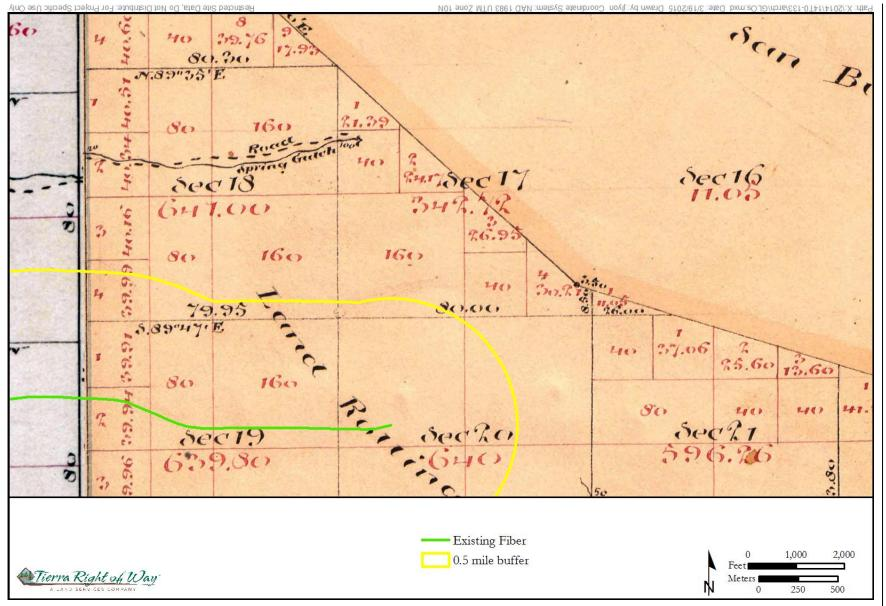


Figure 2.H. GLO map (1870) showing location of the project area.

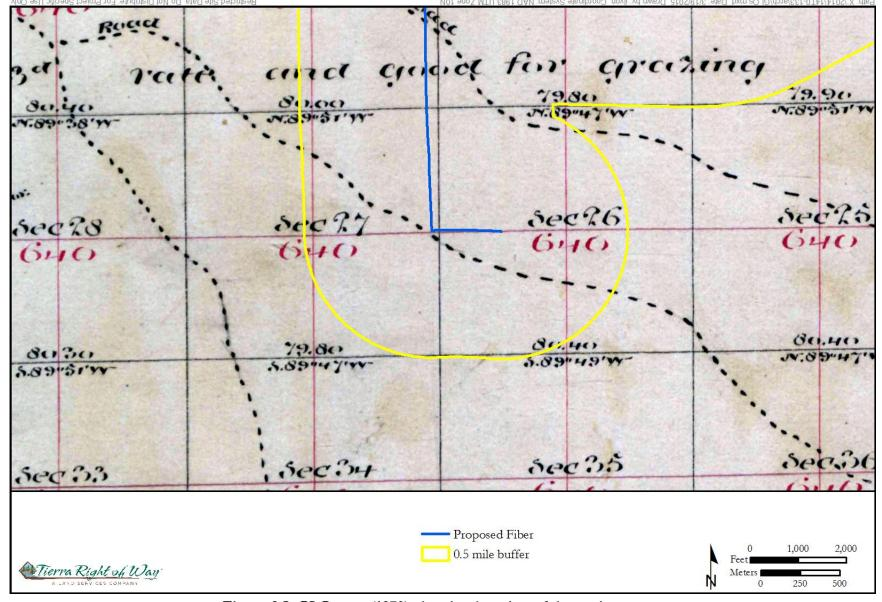


Figure 2.I. GLO map (1870) showing location of the project area.

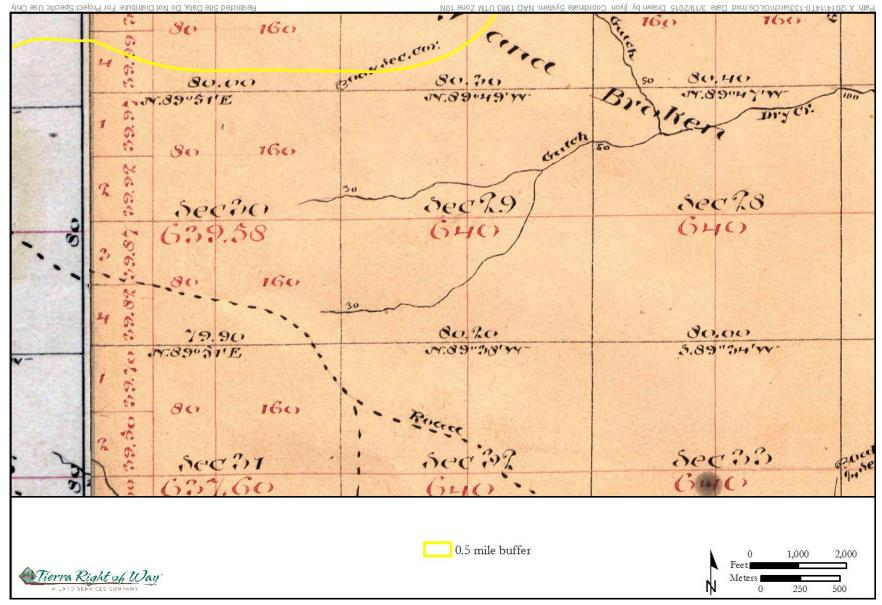


Figure 2.J. GLO maps (1870) showing location of the project area.

These standards generally require a property to be at least 45 years old. The 45-year criterion accounts for a typical 5-year lag between the recording of a resource and the implementation of planning decisions (OHP 1995:2). In some circumstances, a property less than 45 years old may be recorded. For a property to be recorded as a historical resource, it must conform to one of the following resource categories:

Building: A building, such as a house, barn, church, hotel, or similar construction, is created principally to shelter any form of human activity. "Building" may also be used to refer to a historically and functionally related unit, such as a courthouse and jail or a house and barn.

Structure: The term "structure" is used to distinguish from buildings those functional constructions made usually for purposes other than creating human shelter.

Object: The term "object" is used to distinguish from buildings and structures those constructions that are primarily artistic in nature or are relatively small in scale and simply constructed. Although it may be, by nature or design, movable, an object is associated with a specific setting or environment.

Site: A site is the location of a significant event, a prehistoric or historic occupation or activity, or a building or structure, whether standing, ruined, or vanished, where the location itself possesses historic, cultural, or archaeological value regardless of the value of any existing structure.

District: A district possesses a significant concentration, linkage, or continuity of sites, buildings, structures, or objects united historically or aesthetically by plan or physical development.

A property that cannot be readily classified as one of the five NRHP types defined above may be recorded as a "minor resource" (OHP 1995:3). These resources will be referred to herein as *isolated occurrences (IOs)*. However, if such a property is considered to be of particular interest for some other reason, it may also be recorded as a site. Examples of such IOs would include rare types of projectile points or isolated but significant historic features.

Cultural properties are further evaluated with regard to significance, which is assessed largely in terms of a property's eligibility for inclusion on the NRHP. As defined by Code of Federal Regulations Title 36, Part 60.2 (36 CFR 60.2), the NRHP is "an authoritative guide to be used by Federal, State, and local governments, private groups and citizens to identify the Nation's cultural resources and to indicate what properties should be considered for protection from destruction or impairment" (36 CFR 60.2).

Pursuant to 36 CFR 60.4, these are the criteria by which properties are evaluated:

The quality of significance in American history, architecture, archeology, engineering, and culture is present in districts, sites, buildings, structures, and objects that possess integrity of location, design, setting, materials, workmanship, feeling, and association, and

- **A.** That are associated with events that have made a significant contribution to the broad patterns of our history; or
- **B.** That are associated with the lives of persons significant in our past; or
- **C.** That embody the distinctive characteristics of a type, period, or method of construction, or that represent the work of a master, or that possess high artistic values, or that represent a significant and distinguishable entity whose components may lack individual distinction; or
- **D.** That have yielded or may be likely to yield, information important in prehistory or history (National Park Service 2004).

The definition and evaluation of prehistoric and historic properties was furthermore guided by the 2014 CEQA guidelines and statutes (California Association of Environmental Professionals 2014). According to §21083.2:

- **(g)** [a] "unique archaeological resource" means an archaeological artifact, object, or site about which it can be clearly demonstrated that, without merely adding to the current body of knowledge, there is a high probability that it meets any of the following criteria:
 - (1) Contains information needed to answer important scientific research questions and that there is a demonstrable public interest in that information.
 - (2) Has a special and particular quality such as being the oldest of its type or the best available example of its type.
 - (3) Is directly associated with a scientifically recognized important prehistoric or historic event or person.
- **(h)** As used in this section, "nonunique archaeological resource" means an archaeological artifact, object, or site which does not meet the criteria in subdivision (g). A nonunique archaeological resource need be given no further consideration, other than the simple recording of its existence by the lead agency if it so elects.

SURVEY RESULTS

The entire project area was inspected for cultural remains. No prehistoric archaeological sites or IOs were observed during the survey. A portion of a historic waterway, the Happy Valley Ditch (previously recorded site CA-SHA-3382H), was recorded (see Appendix B; Appendix B has been removed from the client copy of this report, but all agency copies are intact). The Primary Record and Linear Feature Record forms for the Happy Valley Ditch were updated. The project area passes by the Igo Inn, a historic structure that originally housed fraternal groups (see Appendix B). Building Structure Record and Object Record forms were completed for the building. Locations of sites and isolated occurrences can be seen in Appendix C, Figures C.1–C.9.

The project area also passes along the northeastern edge of CA-SHA-3373H, the Landfill Mining Complex site. The majority of this site is located on the other side of Dry Creek, but the site boundary was apparently extended to include the Happy Valley Ditch, which is a site in its own right, during a 2002 survey (Vaughan 2002b). No other indications of CA-SHA-3373H were observed within the project area (Photo 9).

Cloverdale Cemetery was also noted as an important cultural landmark in proximity to the project area. The project area footprint lies outside the cemetery; however, the cemetery is close to the utility corridor, and its presence suggests a potential for buried remains.

In addition to the ditch, building, and cemetery, several IOs dating to the historic era were recorded. Except for site CA-SHA-3373H, which is adjacent to but not within the project corridor, each of the foregoing properties are described below, beginning with the IOs.

Isolated Occurrences

Ten IOs were observed (Table C.1; Figure C.1). Each is historic in age. More than half (n=6) of the IOs consist of isolated features. These include a culvert (IO 1; Photo 10); a concrete "box" (IO 3; Photo 11); concrete pipes (IOs 4 and 5), one of which is inscribed "1942" (IO 4; Photo 12); a historic benchmark (IO 9; Photo 13); and a concrete structure the function of which is unknown but probably related to water management (IO 10; Photo 14). Isolated artifacts include a glass and white earthenware scatter (IO 2) and several metal cans (IOs 6–8).



Photo 9. View towards site CA-SHA-3373H. View is to the south.



Photo 10. IO 1. Aggregate concrete/metal culvert.



Photo 11. IO 3. Concrete "box."



Photo 12. IO 4. Concrete pipe with 1942 inscription.



Photo 13. IO 9. 1949 survey benchmark.



Photo 14. IO 10. Concrete structure.

Happy Valley Ditch

The Happy Valley Ditch (CA-SHA-3382H) begins in Igo and extends to the community of Olinda, Shasta County, California (see Figures C.2–C.4). The feature was inspected within Shasta County right-of-way along Cloverdale, Palm, Olive and Happy Valley Roads (Photos 15–17). The portion of the ditch within the project area is earthen, except at one location where the ditch passes under Cloverdale Road via a culvert (Photos 18 and 19).

The Happy Valley Ditch, also known as the Happy Valley Irrigation Canal, runs parallel to and crosses Cloverdale Road. It extends from Igo to Olinda and includes concrete culverts at each of the locations where it crosses roads. Near Cloverdale, the ditch branches off into a number of arterials located primarily on private lands. The ditch is generally U-shaped, with a depth of approximately 0.9–1.2 m (3–4 feet), measured from the top of the earthen embankments that are located to either side of the ditch, and a width of 0.6–0.9 (2–3 feet). The ditch is probably part of and extending from the Dry Creek Tunnel and Fluming Company's Hardscrabble Mine ditch which also served the mining community of Piety Hill from 1853 to 1880 (Moravec 1997).

To date, an official NRHP designation for the Happy Valley Ditch as a whole does not appear to have been made. However, records obtained from the California OHP for the Class I records check indicated that a portion of the ditch has been previously recommended as an ineligible contributing segment. Although the Primary Site Record was not available, this assessment presumably was made during a survey for a proposed fuel break on Bureau of Land Management lands (Ritter 2000). Tierra similarly recommends that the portion examined as part of this survey is an ineligible contributing segment.



Photo 15. Happy Valley Ditch, along Cloverdale Road. View is to the northwest.



Photo 16. Happy Valley Ditch, crossing Cloverdale Road. View is to the north.



Photo 17. Happy Valley Ditch, crossing Cloverdale Road. View is to the south.



Photo 18. Concrete-lined portion of Happy Valley Ditch.



Photo 19. Concrete-lined portion of Happy Valley Ditch.

Igo Inn (Independent Order of Odd Fellows Welcome Lodge No. 209)

This building, now known as the Igo Inn, was formerly the Independent Order of Odd Fellows (I.O.O.F.) Welcome Lodge No. 209, located in Igo, California. The building consists of a two-story meeting hall constructed, or possibly moved from Piety Hill, in 1885, with a single-story dance hall addition at the rear of the building. The addition was constructed in the 1920s, while the building was still in use as a fraternal meeting hall. The building was restored beginning in 1992, and a front porch was added to the structure sometime after 2002 (Photos 20 and 21), based on photos found at the Shasta Historical Society. The building was additionally constructed as a meeting hall for both the I.O.O.F. and a Masonic body, presumably Clinton Lodge No. 119, which is known to have operated in Piety Hill in 1871 and earlier (Grand Lodge of California 1871:722), although another source (Southwest Shasta Historical Group 2010) gives a conflicting date of 1877, when the lodge was moved to Piety Hill from Horsetown. Clinton Lodge is listed in the 1910 edition of the Proceedings of the Grand Lodge of California as located in Igo, indicating it had moved by that time (Grand Lodge of California 1910:264), although it is unclear if the building itself was moved (in 1885) from Piety Hill or if just the lodge as an organization moved. The Masons left the building in 1935 and the building was eventually deemed unsafe for public use until remodeling efforts in the 1990s (Walsh 1999). The building consists of wooden, horizontal sidings on top of a coursed stone foundation (Photo 22).



Photo 20. Igo Inn, front. View is to the southwest.



Photo 21. Igo Inn, southeastern side. View is to the north-northwest.



Photo 22. Igo Inn, detail of northeast foundation corner.

Cloverdale Cemetery

It was noted that the project area passes near the Cloverdale Cemetery, located along the west side of Oak Street. The project area does not encroach directly upon the cemetery; however, the proposed fiber-optic line footprint passes very close to its boundary. Land for the cemetery (three acres for \$40.00 in gold coin) was purchased in 1887, and became an "official" cemetery in 1892 (Morevec 1997). The cemetery remains in use today. Because it is possible that buried remains could extend beyond the present-day boundaries of the cemetery, it has been noted here to recommend the implementation of either a reroute of the project area or monitoring in the vicinity during the construction work (see Conclusions and Recommendations below).

CONCLUSION AND RECOMMENDATIONS

Tierra's Class III survey of 24.6 linear km (15.3 linear miles) of buried fiber-optic telecommunications line corridor recorded 10 IOs dating to the historic period. No new or previously recorded prehistoric sites or IOs were encountered. A portion of one previously recorded historic site, the Happy Valley Ditch (CA-SHA-3382H), was re-recorded. Tierra recommends that the portion of the ditch examined as part of this survey is an NRHP-ineligible contributing segment of the site. The historic Cloverdale Cemetery and the Igo Inn building are located close to the proposed fiber-optic line footprint, but not directly impinged upon by it. It is assumed that if the proposed line crosses the Happy Valley Ditch at any point, the line will be routed beneath the ditch via directional boring. For the Igo Inn and the Cloverdale Cemetery, TDS has concurred that rerouting the line to the opposite side of the road, thereby avoiding these properties, is the most effective management strategy. All three of these properties have been in continuous service or

occupation since their inception and are regularly maintained. The proposed project is not expected to adversely impact any of the properties (see Table 3).

The IOs are considered to be "nonunique" archaeological resources as defined by CEQA §15064.5(c)(4) and §21083.2(h). According to these statutes, a "nonunique archaeological resource need be given no further consideration" and "the effects of the project on those resources shall not be considered a significant effect on the environment. It shall be sufficient that both the resource and the effect on it are noted in the Initial Study or Environmental Impact Report, if one is prepared to address impacts on other resources, but they need not be considered further in the CEQA process" (California Association of Environmental Professionals 2014:35, 134). As such, the documentation of the IOs is considered complete.

Because the Happy Valley Ditch and the Igo Inn are not expected to be impacted by construction assuming that the line will be rerouted at these locations, and because it is unlikely that the IOs can yield any additional information beyond that recorded during the survey, Tierra recommends that the proposed undertaking be allowed to proceed. There will be No Adverse Effect to these 12 cultural resources as a result of project activity (see Table 8 for a summary of management recommendations). However, it is recommended that the proposed fiber-optic line be rerouted to the southeast side of South Fork Road, with a 50 feet buffer on either side of the building, to allow for adequate avoidance of the Igo Inn. In addition, a reroute of the proposed buried fiber-optic line to the eastern side of Oak Street, also with a 50 feet buffer on either side of the cemetery, is recommended during construction work in the vicinity of the Cloverdale Cemetery. If rerouting is not possible, monitoring by a qualified archaeologist is recommended. Although human remains may not be present outside the cemetery boundary, monitoring will ensure proper treatment of these remains if they exist.

Table 3. Management Recommendations

Property/Site Designation	Eligible	Criteri a	Recommended Treatment	Effect
Happy Valley Ditch (CA-SHA-3382H)	no	n/a	avoidance, if necessary, by subsurface boring	no adverse effect
Cloverdale Cemetery	not assessed	n/a	avoidance by reroute	no adverse effect
Igo Inn	not assessed	n/a	avoidance by reroute	no adverse effect

The clients and all subcontractors are reminded that if human remains or funerary objects are uncovered during future ground-disturbing activities, California Environmental Quality Act (CEQA) Statute 15064.5(e) requires that all work must be stopped in the area of discovery and that the coroner of the County in which the remains are discovered be contacted to determine that no investigation into the cause of death is required. If the coroner determines the remains to be Native American, notification will be sent to the Native American Heritage Commission, which will identify the person or persons it believes to be the most likely descendents of the deceased Native American. The most likely descendent may make recommendations to the landowner or the person responsible for the excavation work as to the means of treating or disposing of the human remains and any associated grave goods with appropriate dignity, as provided in Public Resources Code Section 5097.98.

REFERENCES

Barnes, James

2001 Archaeological Reconnaissance Report for the Clear Creek Switchback Bypass Construction,

Shasta County, California. Publishing information not available.

Billat, Lorna

2008 New Tower Submission Packet for the Metro PCS Happy Valley Cell Tower Project, Shasta

County, California. Earth Touch, Inc., Layton, Utah.

Brown, Melissa

2011 Cultural Resources Study for Hawthorne Avenue Widening Project 02-SHA-0-RH.

ENPLAN, Redding, California.

Burcell, Julie

1996 Cultural Resource Reconnaissance for the Clear Creek Pasture West Project, Shasta County,

California. Publishing information not available.

Clark, William B.

1970 Gold Districts of California. Bulletin 193. California Division of Mines & Geology,

Sacramento.

Crawford, Kristina

2012 Culvert Repair and Replacement Project: Historical Resources Investigation, Shasta County,

California. North State Resources, Redding, California.

Dalu, Chris

2006 Cultural Resources Inventory Survey, Historical Overview, and Evaluation For Proposed

North Fork Ranch Development Project, 3,645 Acres East of Happy Valley and West of

Anderson, Shasta County California. ENPLAN, Redding, California.

Dotta, James

1980 Cultural Reconnaissance of the Proposed Happy Valley Road Extension, Shasta County,

California. ARK II Anthropological Resource Management, Redding, California.

Grand Lodge of California

1871 Proceedings of the M.W. Grand Lodge of Free and Accepted Masons of the State of

California. Frank Eastman, Printer, San Francisco.

1910 Proceedings of the M.W. Grand Lodge of Free and Accepted Masons of the State of

California. Conmy Printing Company, San Francisco.

Harrington, Lori

2007 An Archaeological Evaluation of the Property Located at 15800 Cloverdale Rd (Best

Property), Anderson, California. Cultural Research Associates, Chico.

Jensen, Peter M. 1982 Archaeological Reconnaissance of the Proposed Happy Valley Road Improvement Project, Shasta County, California. Jensen & Associates, LLC, Chico. 1990 Archaeological Inventory Survey of the Proposed HarlenPetrie Subdivision Project Involving Approximately 28 acres near Anderson, Shasta County, California. Jensen & Associates, LLC, Chico. 1991 Archaeological Inventory Survey of the Proposed Clement Ranchetts Subdivision, 37.70ac., Near Olinda, Shasta County, California. Jensen & Associates, LLC, Chico. 1993a Archaeological Inventory Survey: Proposed Magaldi Subdivision, c. 25 Acres at Olinda Adjacent to the North Side of Palm Avenue, Shasta County, California. Jensen & Associates, LLC, Chico. 1993b Archaeological Inventory Survey of the Braund Subdivision, c.13.98 acres Near Olinda and Happy Valley, Shasta County, California. Jensen & Associates, LLC, Chico. 1996 Archaeological Inventory Survey: Clear Creek Community Services Constructed Features, near Anderson, Shasta County, California. Jensen & Associates, LLC, Chico. 2003 Archaeological Survey of the Wilson 10-Acre Development Site, Shasta County, California.

Jensen, Sean M.

2005 Archaeological Survey, ca. 200-Acre Kennitt Development Project, Happy Valley, Shasta County, California. Genesis Society, Paradise, California.

Jensen & Associates, LLC, Chico.

2006 Archaeological Survey, ca. 80-Acre Ritchie Parcel Split Project, Shasta County, California. Genesis Society, Paradise, California.

2007 Archaeological Survey, ca. 105-Acre Manly Residential Development Project, Shasta County, California. Genesis Society, Paradise, California.

Meyer, Jack

A Geoarchaeological Overview and Assessment of Northeast California; Cultural Resources Inventory of Caltrans District 2 Rural Conventional Highways: Lassen, Modoc, Plumas, Shasta, Siskiyou, Tehama, and Trinity Counties. Far Western Anthropological Research Group, Davis, California.

Moravec, F.W. "Bud"

1997 A Place Called Happy Valley. *The Covered Wagon* 1997:62–63.

North State Resources

2005 Archaeological Reconnaissance Report for the Cloverdale Road Project, Shasta County, California. North State Resources, Redding, California.

Office of Historic Preservation

2015 California Historical Resources. Available at:

http://ohp.parks.ca.gov/ListedResources/?view=county&criteria=45. Accessed March 1, 2015.

Ritter, Eric

1986 The Historic Archaeology of a Chinese Mining Venture near Igo, in Northern California.

Bureau of Land Management, Ukiah District, Redding Resource Area, Redding,

California.

2000 Re: Archaeological Reconnaissance of the Bridge to Bridge Fuel Break, Shasta County,

California. Letter report to Bob Simmons, dated December 12, 2000. Bureau of

Land Management, Redding Resource Area, Redding, California.

2003 Archaeological Inventory of the Proposed Park Apiaries Location near Igo, California.

Publishing information not available.

Southwest Shasta Historical Group

2010 History & Happenings: Clinton Lodge Free & Accepted Masons #119. Available

at: http://historyandhappenings.squarespace.com/s-w-shasta-historical/.

Accessed March 18, 2015.

2011 History & Happenings: Horsetown. Available at:

http://historyandhappenings.squarespace.com/s-w-shasta-

historical/?currentPage=2. Accessed March 18, 2015.

Vaughan, Trudy

2002a Archaeological Reconnaissance for the Proposed Gutierrez Parcel Split (APN 206-120-035),

16391 Scout Avenue, Anderson, Shasta County, California. Coyote & Fox Enterprises,

Redding, California.

2002b Archaeological Reconnaissance of Shasta County's West Central Landfill on Clear Creek

Road, Near Igo, Shasta County, California. Coyote & Fox Enterprises, Redding,

California.

2003 Archaeological Reconnaissance for the Happy Valley Safe Routes to School Project, in the

Olinda Area of Anderson, Shasta County, California. Coyote & Fox Enterprises,

Redding, California.

2005a Archaeological Reconnaissance for the Proposed Workman Parcel Split at 5370 Hopekay

Lane (Parcel Map 04-058), Anderson, Shasta County, California. Coyote & Fox

Enterprises, Redding, California.

2005b Archaeological Reconnaissance for the Proposed Grandell Parcel Split at 5300 Happy Valley

Road (APN 206-220-003; Parcel Map 04-054), Anderson, Shasta County, California.

Coyote & Fox Enterprises, Redding, California.

- 2006a Archaeological Reconnaissance for the Proposed Ray Parcel Split (APN 205-190-035) In the Happy Valley Area, Shasta County, California. Coyote & Fox Enterprises, Redding, California.
- 2006b Archaeological Reconnaissance for the Proposed Pair Parcel Split (APN 205-510-017) in the Happy Valley Area, Shasta County, California. Coyote & Fox Enterprises, Redding, California.
- 2008 Archaeological Reconnaissance for Proposed Additional Annexation of Lands By Clear Creek Community Services District Northeast of Happy Valley Road and Gas Point Road, Shasta County, California. Coyote & Fox Enterprises, Redding, California.
- 2010 Archaeological Reconnaissance for the Proposed Pair Parcel Split at 16002 Setting Sun Drive, north of Cloverdale in the Happy Valley Area, Shasta County, California. Coyote & Fox Enterprises, Redding, California.
- 2011 Archaeological Reconnaissance for a Parcel Split by Duprey Investments (APN 206-280-027), in Olinda, Shasta County, California. Coyote & Fox Enterprises, Redding, California.

Walsh, Madge Richardson

1999 A Tour of Some Historic Sites in Shasta County. *The Covered Wagon* 1999:74–91.

Wiant, Wayne, and Tiffany Tuttle

2006 Cultural Resources Inventory Survey for Igo/Ono School Proposed Waterline Project, 1.15 Linear Miles South of Igo, Shasta County, California. ENPLAN, Redding, California.

APPENDIX A

Class I Research

CONFIDENTIAL

This appendix contains information on the locations of cultural properties discussed in the report:

A Class III Cultural Resource Survey for a Proposed Buried Telecommunications Fiber-Optic Line in Happy Valley, Shasta County, California

APPENDIX B

California Office of Historic Preservation Forms

CONFIDENTIAL

This appendix contains information on the locations of cultural properties discussed in the report:

A Class III Cultural Resource Survey for a Proposed Buried Telecommunications Fiber-Optic Line in Happy Valley, Shasta County, California

APPENDIX C

Results

CONFIDENTIAL

This appendix contains information on the locations of cultural properties discussed in the report:

A Class III Cultural Resource Survey for a Proposed Buried Telecommunications Fiber-Optic Line in Happy Valley, Shasta County, California

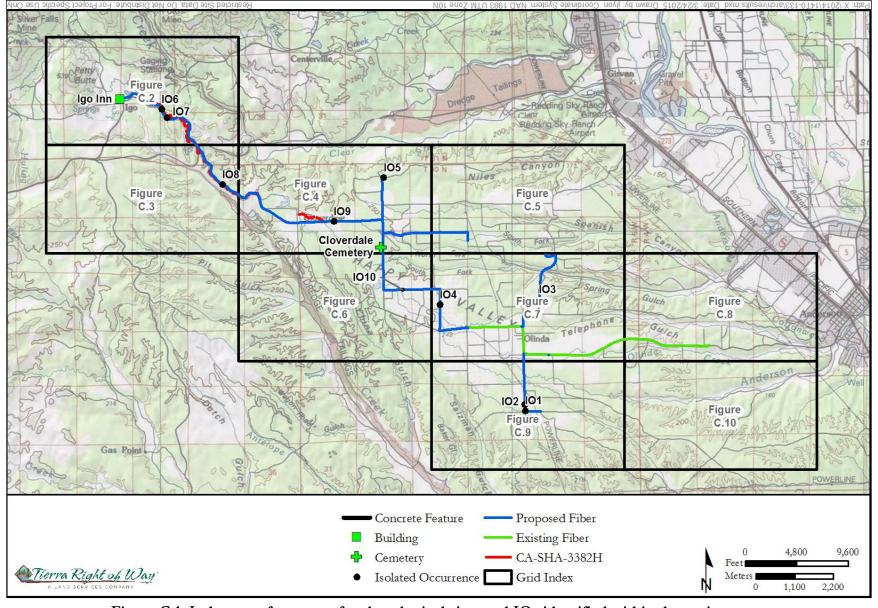


Figure C.1. Index map for maps of archaeological sites and IOs identified within the project area.

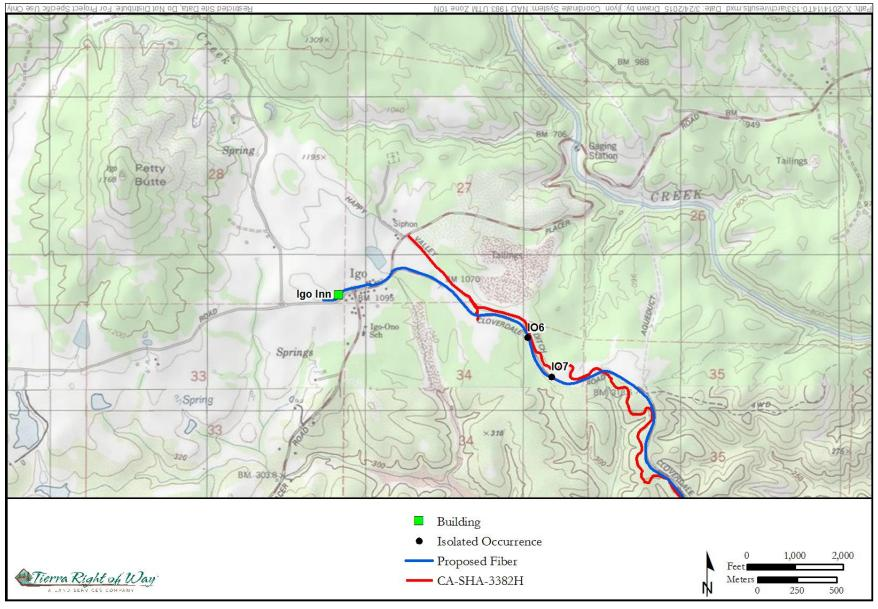


Figure C.2. Location of archaeological sites and IOs identified within the project area.

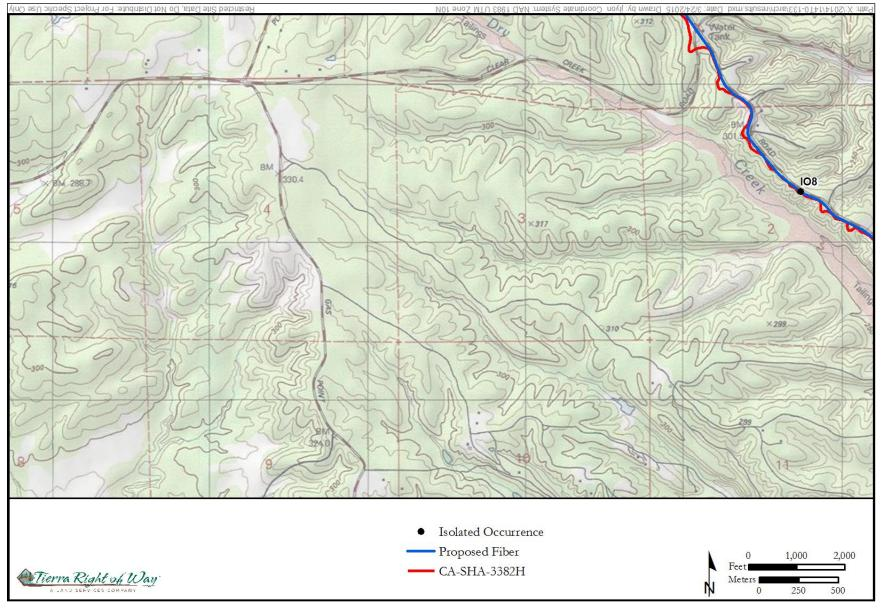


Figure C.3. Location of archaeological sites and IOs identified within the project area.

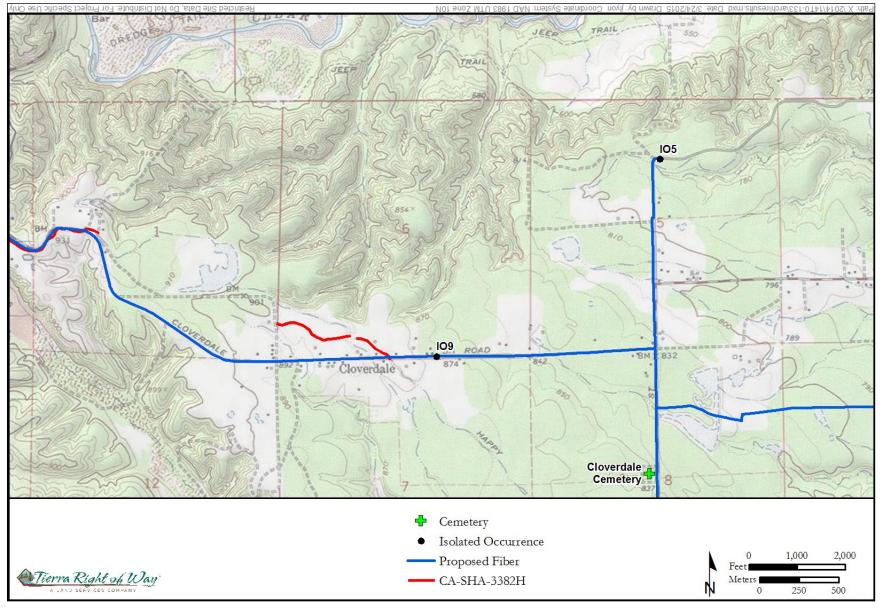


Figure C.4. Location of archaeological sites and IOs identified within the project area.

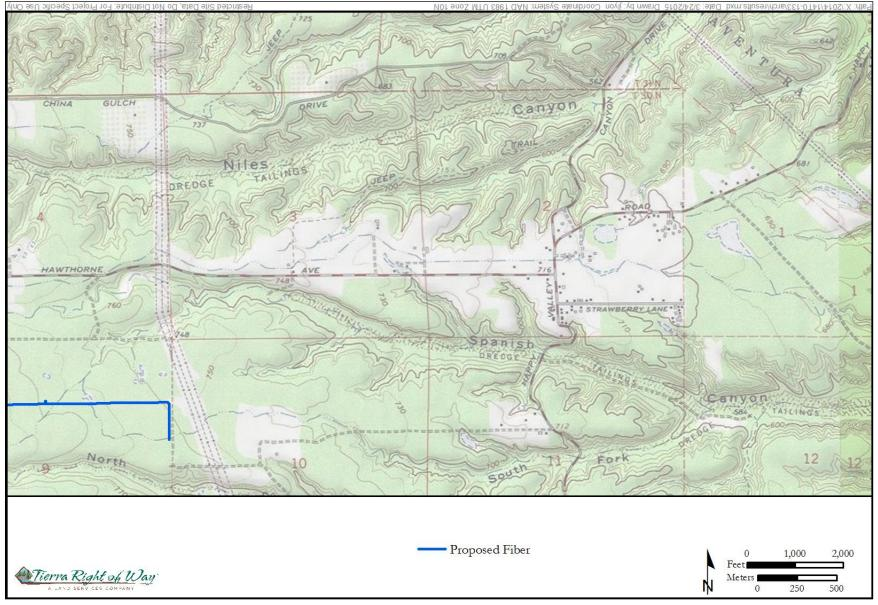


Figure C.5. Location of archaeological sites and IOs identified within the project area.

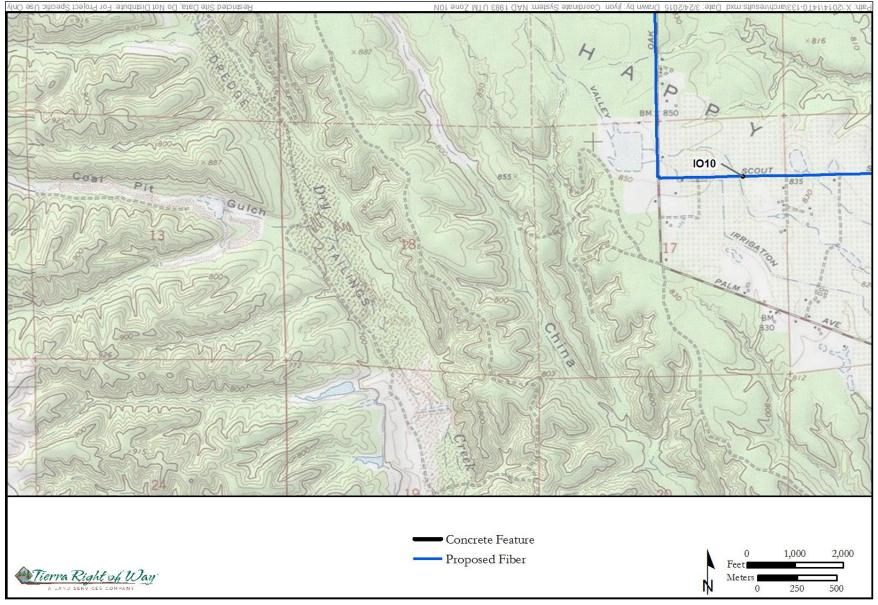


Figure C.6. Location of archaeological sites and IOs identified within the project area.

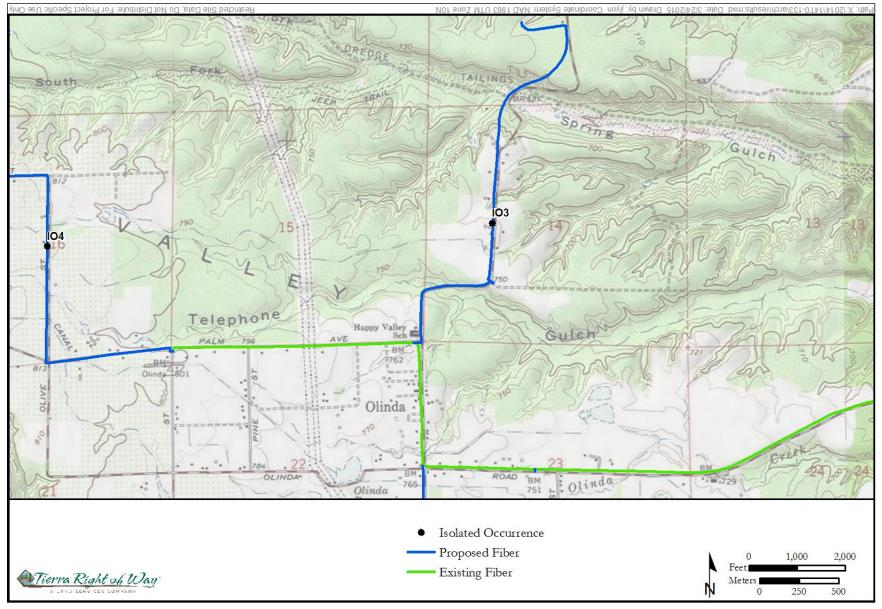


Figure C.7. Location of archaeological sites and IOs identified within the project area.

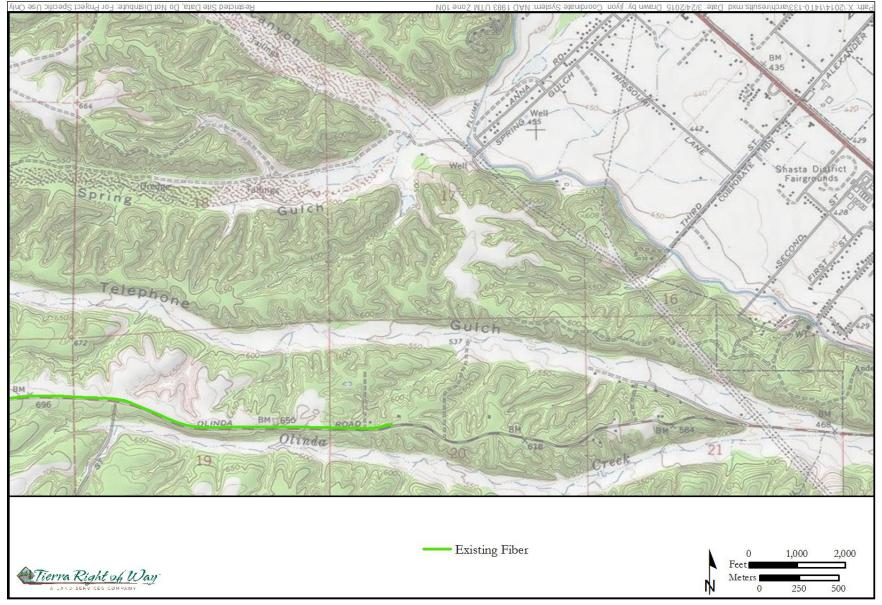


Figure C.8. Location of archaeological sites and IOs identified within the project area.

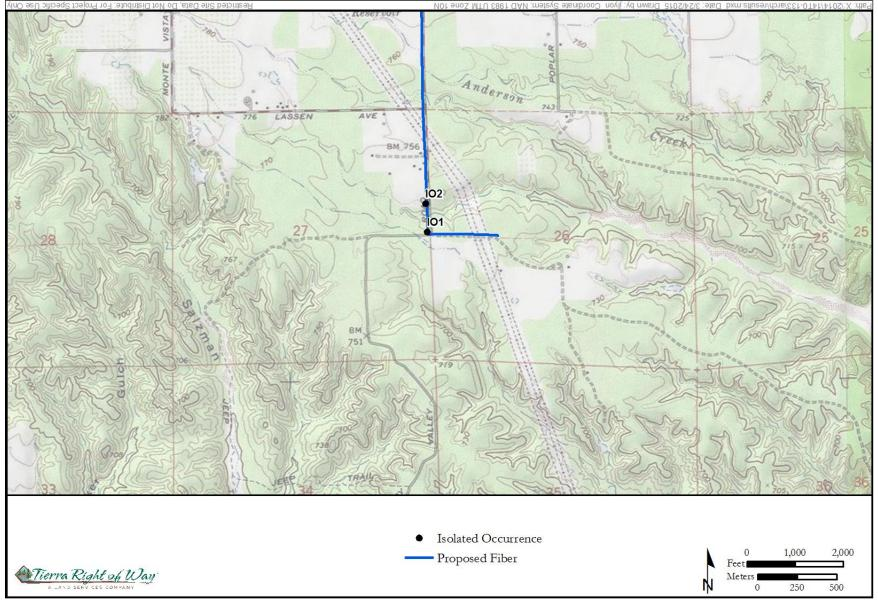


Figure C.9. Location of archaeological sites and IOs identified within the project area.

Table C.1. Description and Location of IO:
--

IO	UTM (Zone 11; NAD 83)		Description	Dam order	
No.	Northing	Easting	Description	Remarks	
1	4475094	550277	metal and aggregate concrete culvert	possibly part of an old irrigation system; not in situ	
2	4475273	550267	white earthenware/glass scatter	on west side of Happy Valley Road	
3	4478249	550677	concrete box, 4 feet \times 4 feet \times 9 inches	on south side of Palm Avenue	
4	4478102	547855	concrete pipe with 1942 date, 3 feet high/30 inches diameter	-	
5	4481720	546254	concrete pipe, 32 inches high/27 inches diameter	on east side of China Gulch Drive	
6	4483661	539941	2 beverage cans with locked seams	on south side of Cloverdale Road	
7	4483411	540094	hole-in-top can, $3^{3}/_{4} \times 2^{7}/_{8}$ inches	on south side of Cloverdale Road	
8	4481517	541663	2 beverage cans, $4\frac{3}{4} \times 2\frac{1}{2}$ inches	on south side of Cloverdale Road	
9	4480468	544837	U.S. Coast and Geodetic Survey benchmark, dated 1949	-	
10	4478529	546793	concrete structure, possibly related to an irrigation ditch; only a small portion in situ	located along Scout Street	

STATE OF CALIFORNIA

Edmund G. Brown, Jr., Governor

NATIVE AMERICAN HERITAGE COMMISSION

1550 Harbor Blvd., ROOM 100 West SACRAMENTO, CA 95691 (916) 373-3710 Fax (916) 373-5471



December 11, 2014

Joseph Howell, Barbara Montgomery Tierra Right of Way Service, Ltd. 1575 E. River Road, Suite 201 Tucson, Arizona 85718

Sent by Fax: (520) 323-3326

Number of Pages: 3

Re: TDS CASF Happy Valley Project, Shasta County.

Dear Mr. Howell, and Ms. Montgomery,

A record search of the sacred land file has failed to indicate the presence of Native American cultural resources in the immediate project area. The absence of specific site information in the sacred lands file does not indicate the absence of cultural resources in any project area. Other sources of cultural resources should also be contacted for information regarding known and recorded sites.

Enclosed is a list of Native Americans individuals/organizations who may have knowledge of cultural resources in the project area. The Commission makes no recommendation or preference of a single individual, or group over another. This list should provide a starting place in locating areas of potential adverse impact within the proposed project area. I suggest you contact all of those indicated, if they cannot supply information, they might recommend others with specific knowledge. By contacting all those listed, your organization will be better able to respond to claims of failure to consult with the appropriate tribe or group. If a response has not been received within two weeks of notification, the Commission requests that you follow-up with a telephone call to ensure that the project information has been received.

If you receive notification of change of addresses and phone numbers from any of these individuals or groups, please notify me. With your assistance we are able to assure that our lists contain current information. If you have any questions or need additional information, please contact me at (916) 373-3712.

Sincerely.

Katy Sanchez

Caty Janchez

Associate Government Program Analyst

Native American Contacts **Shasta County** December 10, 2014

Pit River Tribe of California Dolores Raglin, Chairperson

36970 Park Ave

Pit River

- CA 96013 Burney

Ajumawi - Atsugewi

(530) 335-5421

Wintun

Wintu Educational and Cultural Council

Robert Burns

P.O. Box 483

Wintu

Havfork

, CA 96041

(530) 628-5930

Redding Rancheria

(530) 335-3140 Fax

Tracy Edwards, Chief Executive Officer 2000 Redding Rancheria Wintu

CA 96001 Reddina tracye@redding-rancherla. Pit River Yana

(530) 225-8979 (530) 241-1879 Fax Pit River Tribe Historical Preservation Office

Morning Star Gali

36970 Park Ave

Pit River Wintun

, CA 96013 Burney

THPO@pitrivertribe.org (530) 335-5421x-1205

Wintu Tribe of Northern California Kelli Hayward

P.O. Box 995

Wintu

Shasta Lake , CA 96019

Winnemem Wintu Tribe Caleen Sisk-Franco, Tribal Chair 14840 Bear Mountain Road Wintu Redding , CA 96003

winnememwintutribe@gmail.

Nor-Rel-Muk Nation Marilyn Delgado, Chairperson

P.O. Box 1967

Wintu

Weaverville , CA 96093 norermuk@com-pair.net

(530) 623-4940 (877) 534-3109 Fax Redding Rancheria Jason Hart, Chairperson

2000 Redding Rancheria , CA 96001 Redding

Wintu Pit River Yana

(530) 225-8979

(530) 241-1879 Fax

This list is current only as of the date of this document.

Distribution of this list does not relieve any person of the statutory responsibility as defined in Section 7050.5 of the Health and Sefety Code, Section 5097.94 of the Public Resources Code and Section 5097.98 of the Public Resources Code.

This list is only applicable for contacting locative Americans with regard to cultural resources for the proposed TDS CASE Happy Valley Project, Shasta County.

Native American Contacts Shasta County **December 10, 2014**

Pit River Tribe of California

Alexis Barry, Tribal Administrator

36970 Park Ave

Pit River

Matthew Root 16117 North St.

Wintu

Burney:

. CA 96013

Achumawi - Atsugewi

Keswick

(530) 335-5421

Wintun

530-247-7351

(530) 335-3140 Fax

United Tribe of Northern Calif., Inc., Wintu, Wintun, Wintoon

Gloria Gomes, Chairperson

20059 Parocast

Reddina

, CA 96003

Wintu Wintun Wintoon

shastapinenut@yahoo.com

(530) 275-1915

Loretta Root

Redding

5620 Kofford Lane

, CA 96001

. CA 96001

Wintu

United Tribe of Northern Calif., Inc., Wintu, Wintun, Wintoon

John Castro, Cultural Lialson

20059 Parocast

Wintu

- CA 96003 Redding shastapinenut@yahoo.com

Wintun Wintoon

(530) 275-1915

Redding Rancheria Cultural Resources James Hayward Sr., Cultural Resources Program

2000 Redding Rancheria

Wintu

Redding , CA 96001

Pit River

jamesh@redding-rancherla.com Yana

(530) 242-4543

(530) 410-2873 Cell

(530) 241-1879 Fax

This list is current only as of the date of this document.

Distribution of this list does not relieve any person of the statutory responsibility as defined in Section 7050.5 of the Health and Sefety Code, Section 5097.94 of the Public Resources Code and Section 5097.98 of the Public Resources Code.

This list is only applicable for contacting locative Americans with regard to cultural resources for the proposed TDS CASE Happy Valley Project, Sheeta County.