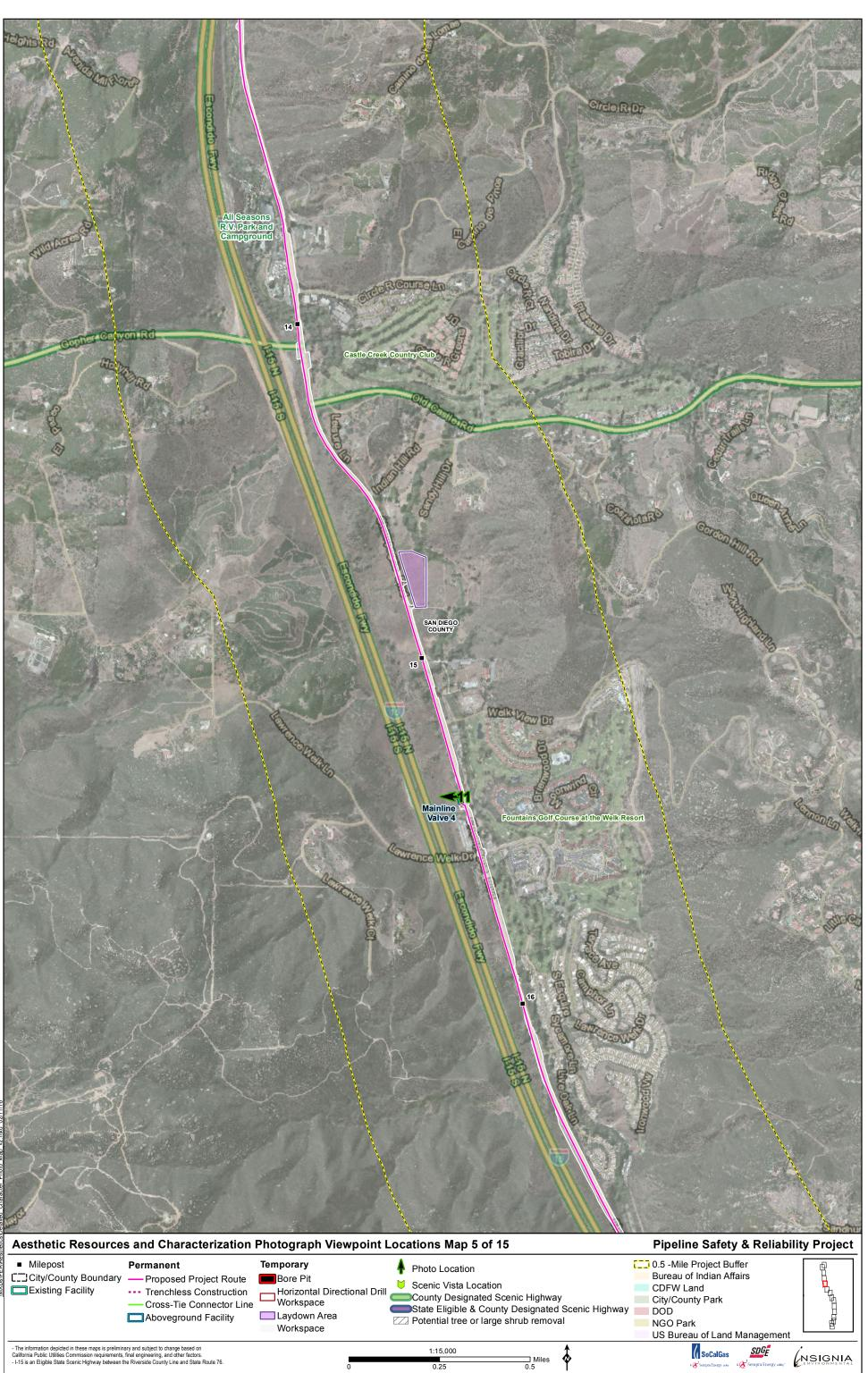
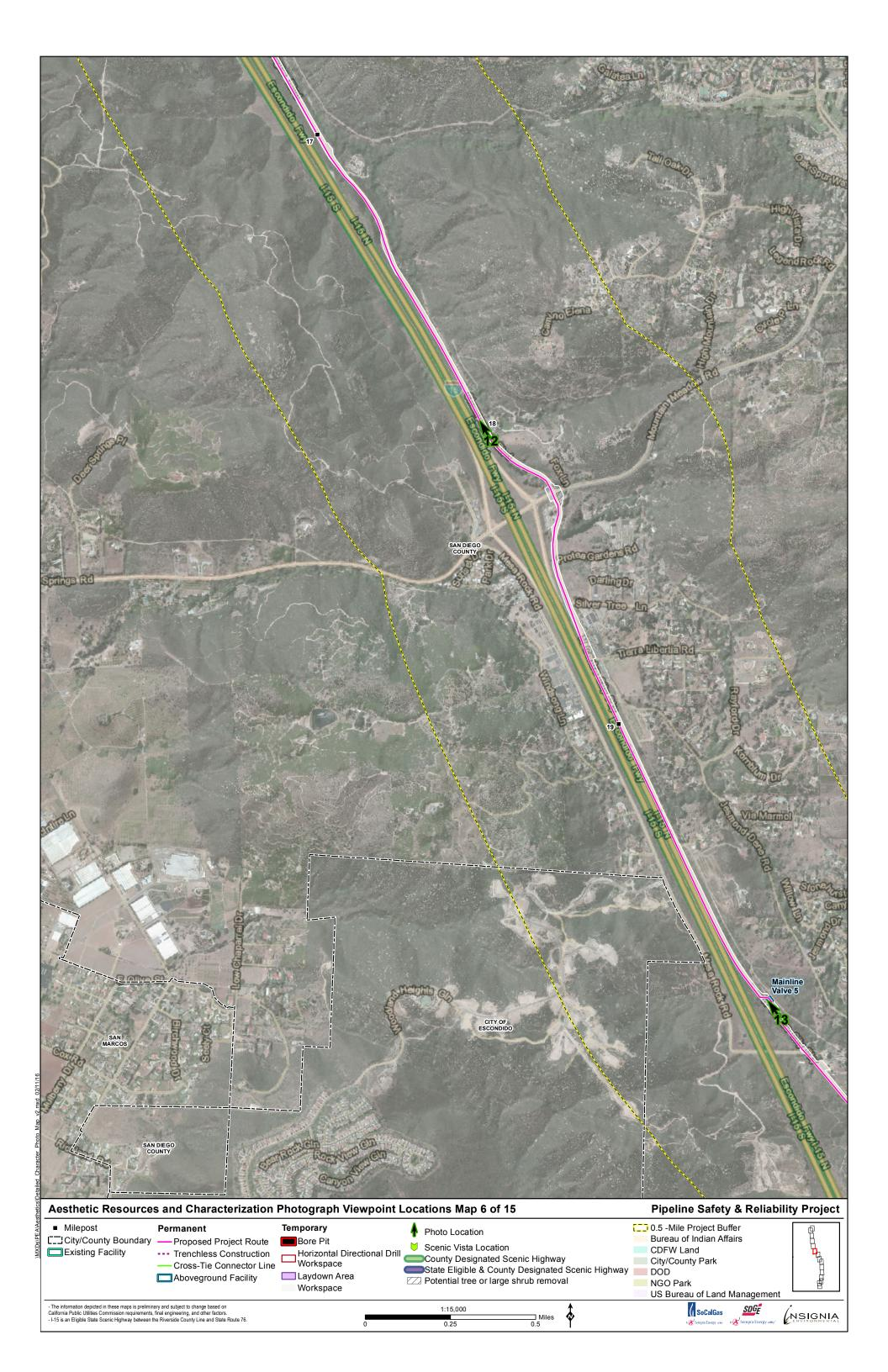
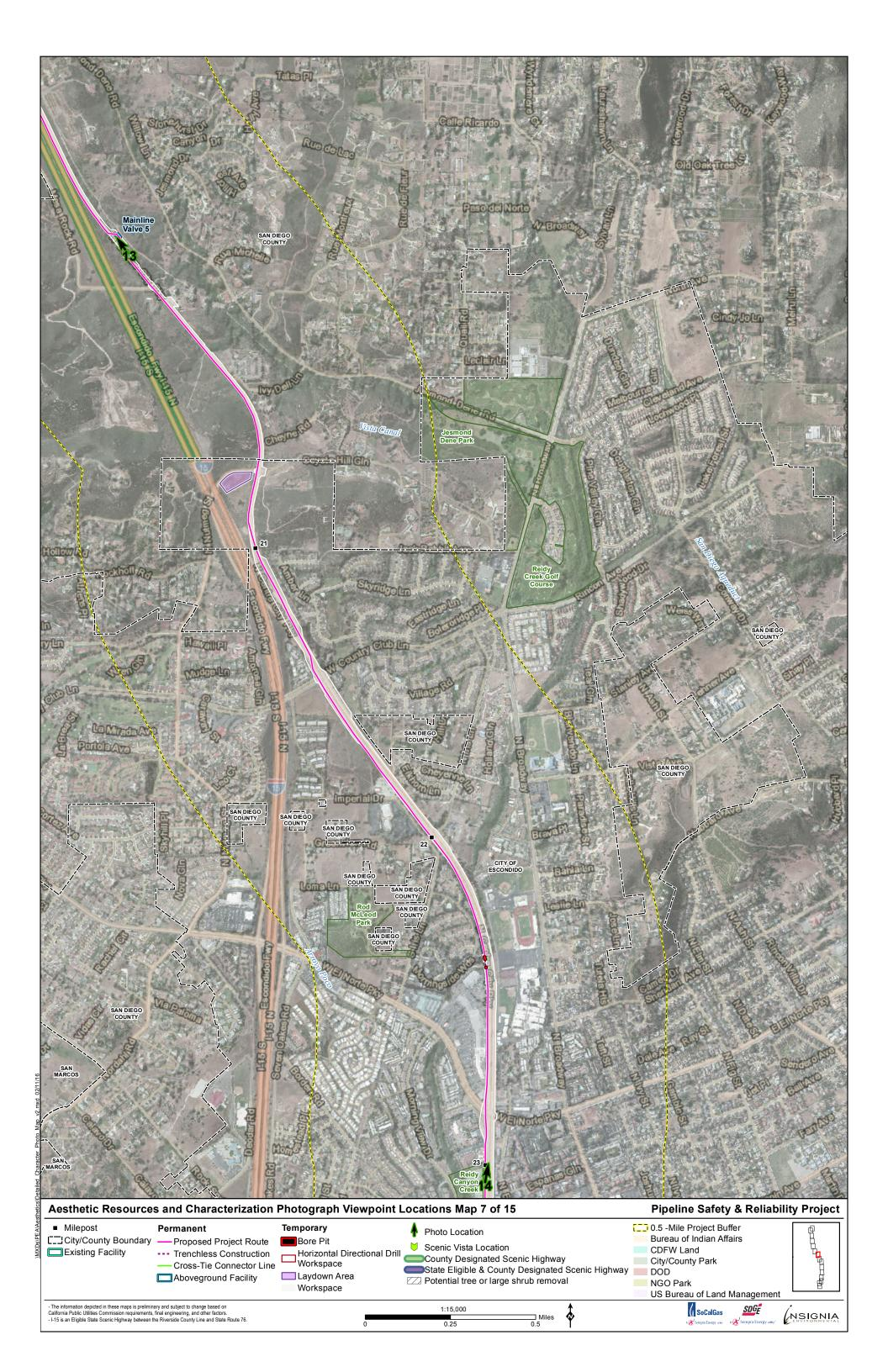
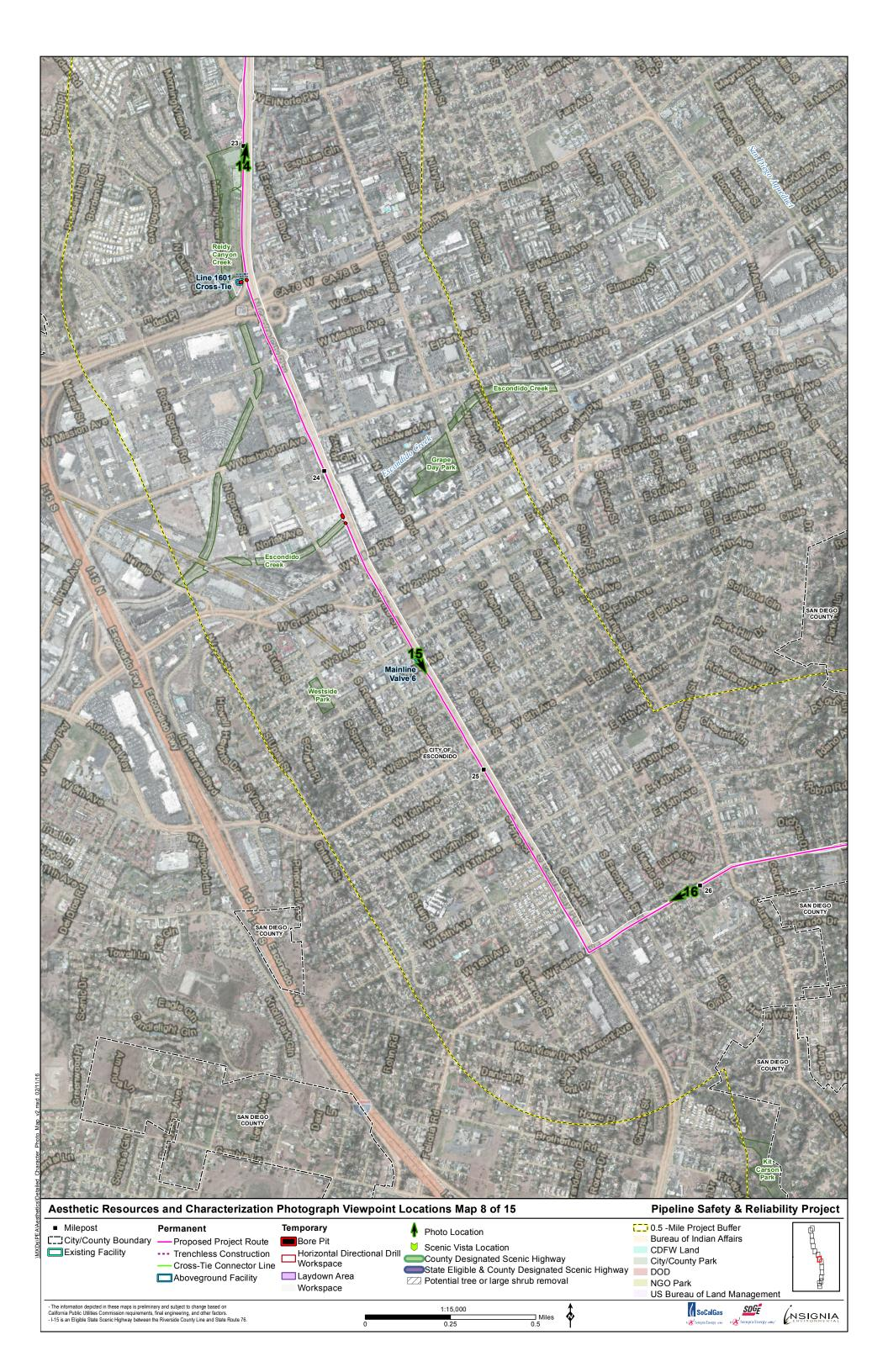


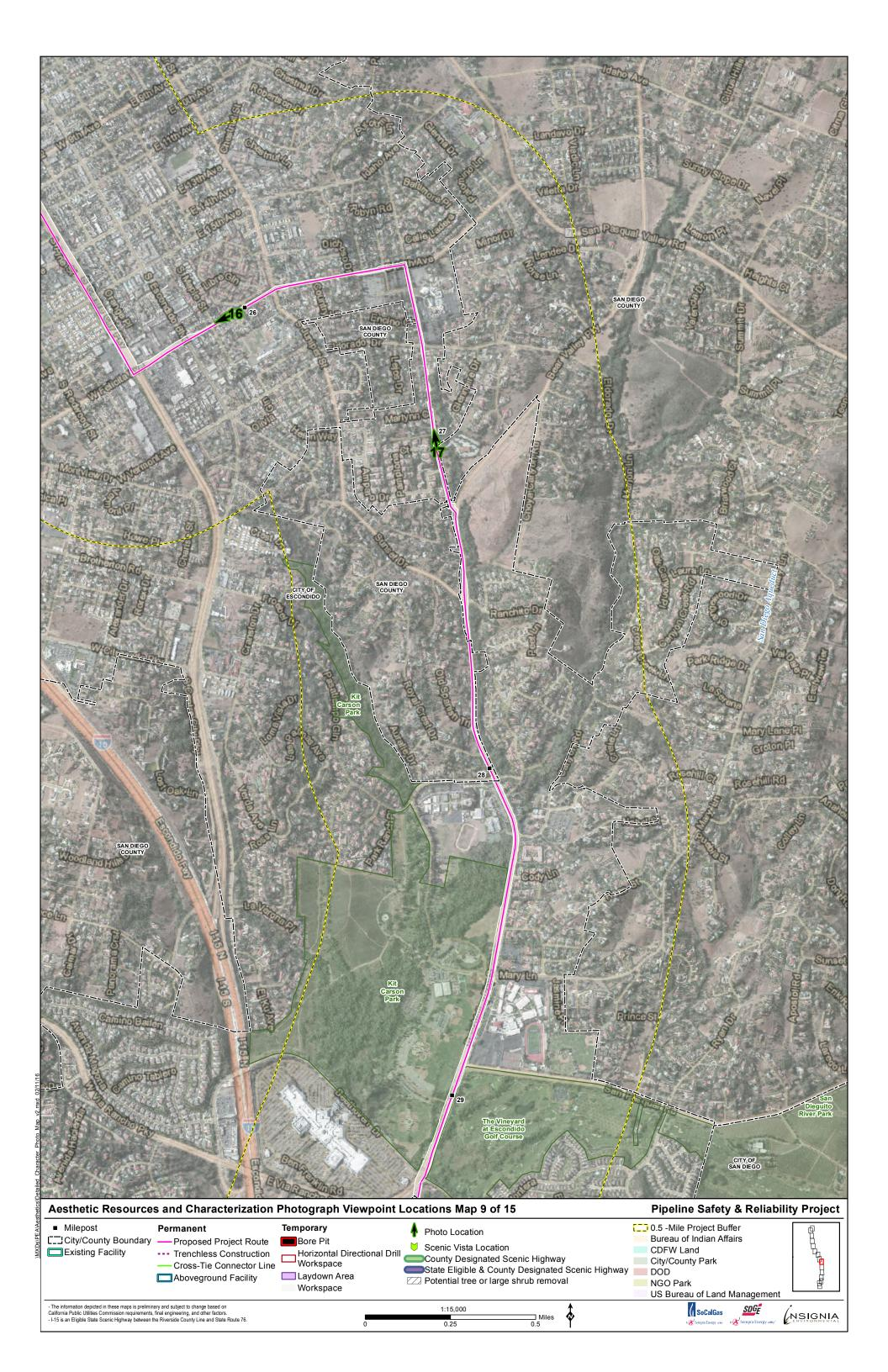
letiled Character Photo Map v2.mxd 02/11/16			3				
Aesthetic Resources and Characterization Photograph Viewpoint Locations Map 4				15 Pipeline Safety & Reliability Project			
Milepost City/County Boundary Existing Facility	Permanent — Proposed Project Route Trenchless Construction — Cross-Tie Connector Line [] Aboveground Facility	Temporary Bore Pit Horizontal Directional Drill Workspace Laydown Area Workspace	 Photo Location Scenic Vista Location County Designated Sceni State Eligible & County D Potential tree or large shr 	ic Highway esignated Scenic Highway	 O.5 -Mile Project Buffer Bureau of Indian Affairs CDFW Land City/County Park DOD NGO Park US Bureau of Land Management 		
The information depicted in these maps is prelimin California Public Utilities Commission requirements, - I-15 is an Eligible State Scenic Highway between t	final engineering, and other factors.	0	1:15,000 0.25	Miles	Sempra Energy any		



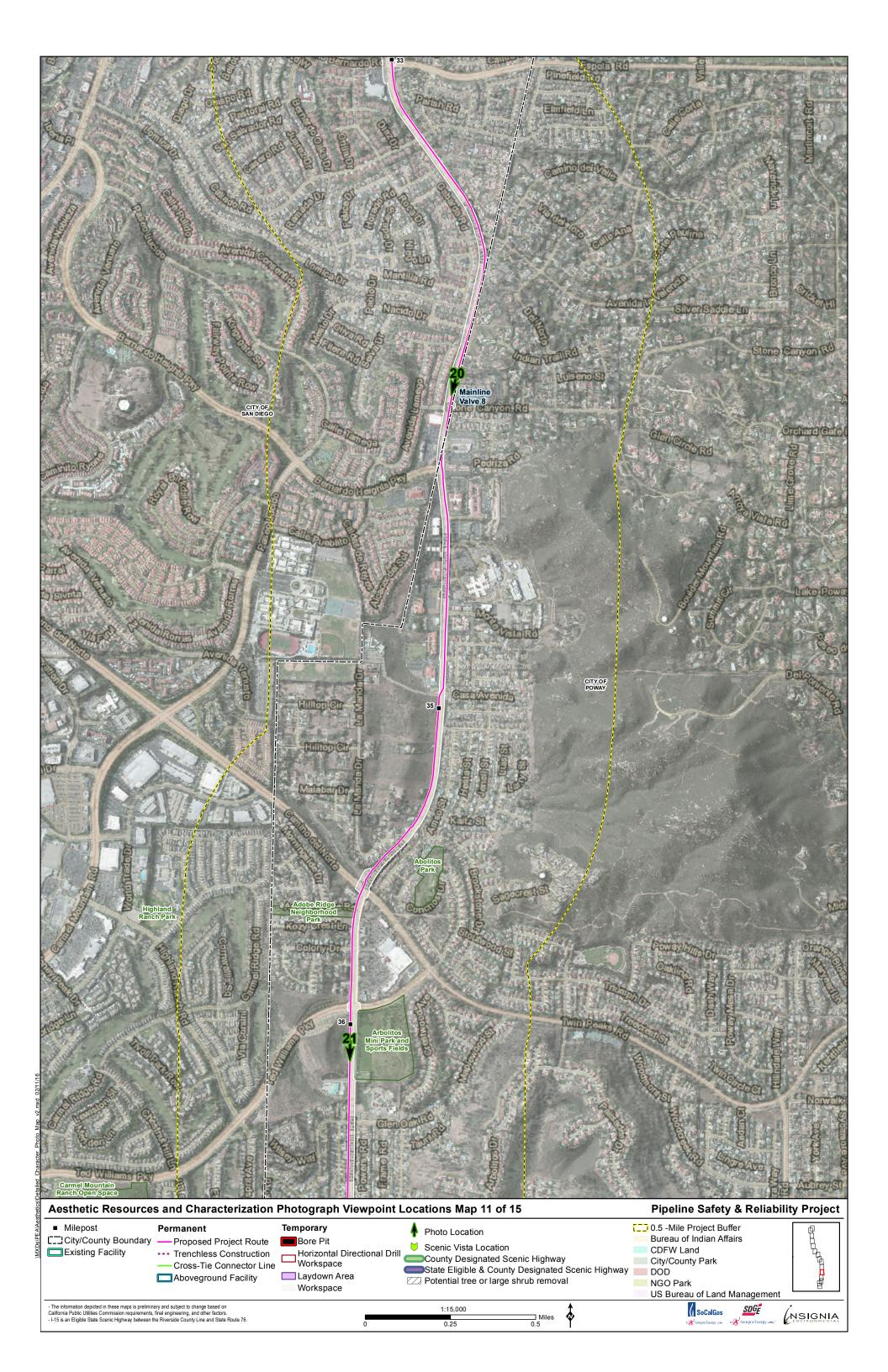


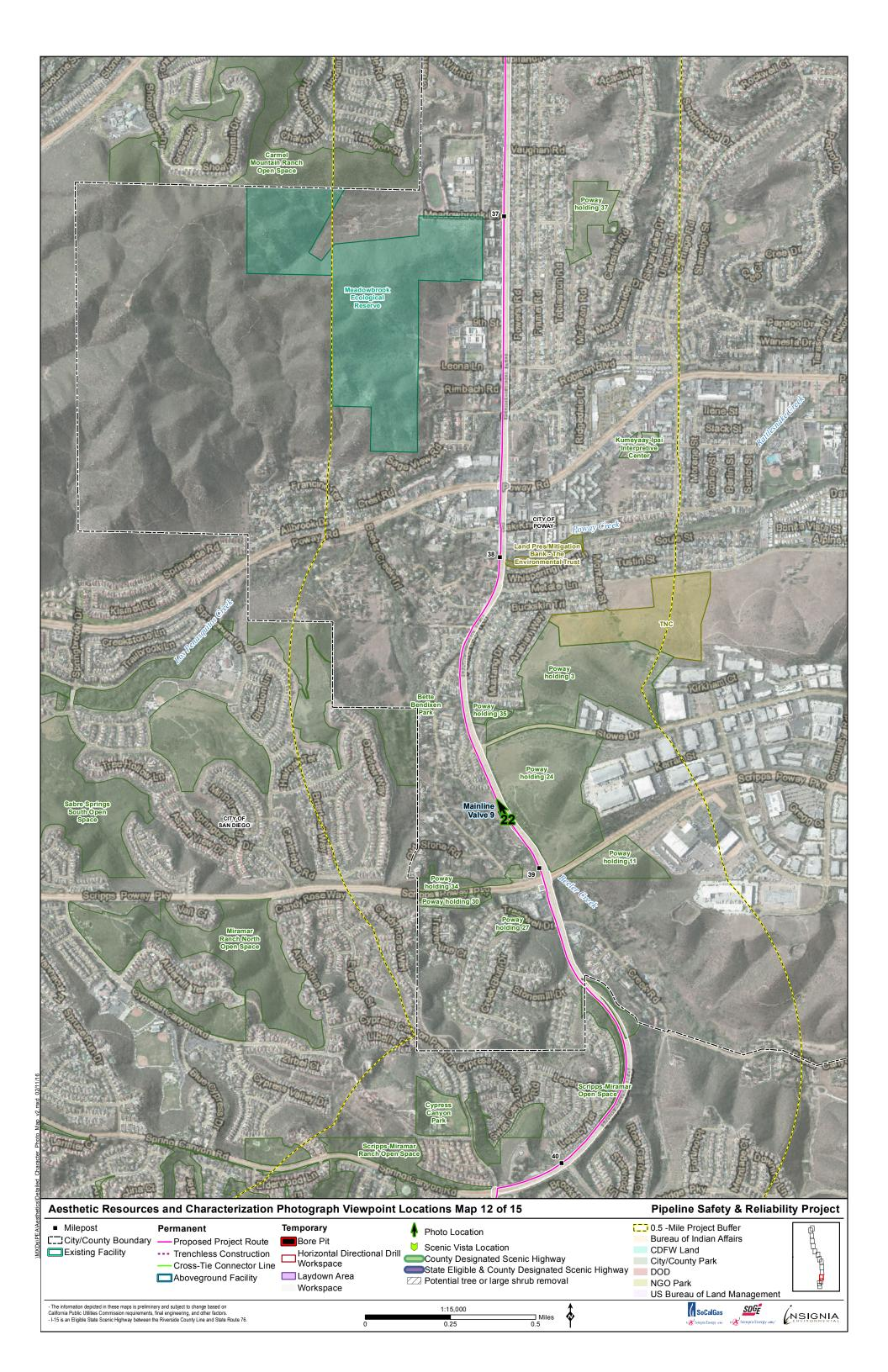


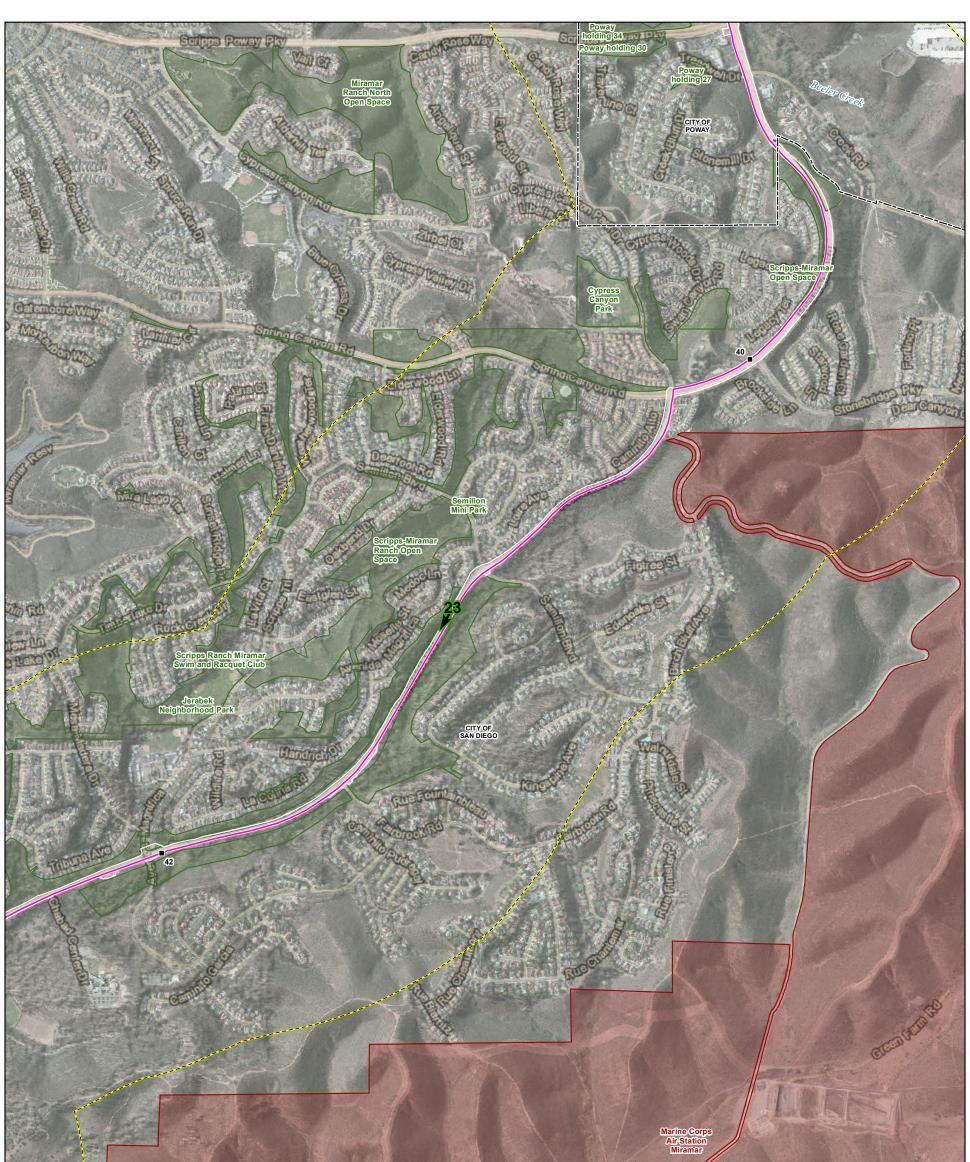




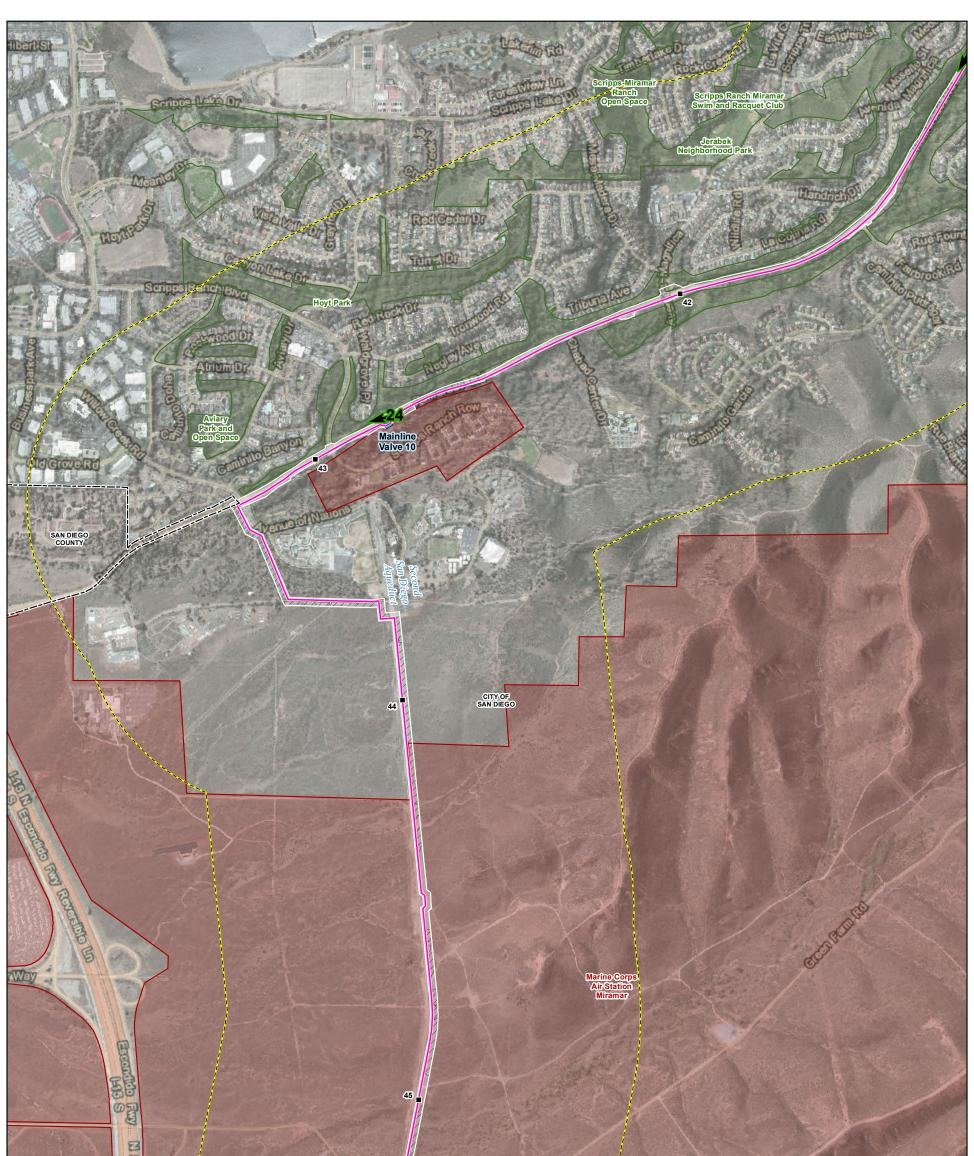








				Miramar		
Aesthetic Resource	es and Characterization	Photograph Viewpoint L	ocations Map 13 of 15		Pipeline Safety & Reliabil	ity Project
 Milepost C::City/County Boundary Existing Facility 	Permanent Proposed Project Route Trenchless Construction Cross-Tie Connector Line Aboveground Facility	Temporary Bore Pit Horizontal Directional Drill Workspace Laydown Area Workspace	 Photo Location Scenic Vista Location County Designated Scenic F State Eligible & County Desi Potential tree or large shrub 	Highway ignated Scenic Highway	0.5 - Mile Project Buffer Bureau of Indian Affairs CDFW Land City/County Park DOD NGO Park US Bureau of Land Management	
The information depicted in these maps is prelimi California Public Utilities Commission requirements -I-15 is an Eligible State Scenic Highway between	s, final engineering, and other factors.	0] Miles		NSIGNIA ENVIRONMENTAL



Detailed Character Photo Map v2.mxd 02/11/16					
sthetics	Aesthetic Resource	s and Characterization	Pipeline Safety & Reliability Project		
\MXDs\PEA\Aes	 Milepost City/County Boundary Existing Facility 	Permanent Proposed Project Route Trenchless Construction Cross-Tie Connector Line Aboveground Facility	Temporary Bore Pit Horizontal Directiona Workspace Laydown Area Workspace	 Photo Location Scenic Vista Location I Drill County Designated Scenic Highway State Eligible & County Designated Scenic Potential tree or large shrub removal 	nic Highway DOD NGO Park US Bureau of Land Management
	The information depicted in these maps is prelimin California Public Utilities Commission requirements, - I-15 is an Eligible State Scenic Highway between t	final engineering, and other factors.	0	1:15,000 0.25 0.5 Miles	

