RECORDS SEARCH AND REVIEW



Proposed Mascot Substation Transmission Line Right-of-Way Hanford, California

May 7, 2010

Prepared by: CEH&S Environmental Engineering

Ms. Alisa Krizek Land Service Agent, Real Properties Department

Subject: Records Search and Review

Proposed Mascot Substation Transmission Line Right-of-Way

S/O Grangeville Blvd. and N/O Hanford-Armona Road, Along 7-1/2th Avenue

Hanford, CA 93230

As you requested on April 7, 2010, Corporate Environment, Heath and Safety, Environmental Engineering (CEH&S Environmental Engineering) has conducted this Records Search and Review for the subject property (Site) for Real Properties Department (RPD). SCE plans to obtain an easement for the Site of the proposed Mascot Substation transmission line right-of-way. This work was limited to a database search and review without site reconnaissance. The following records were reviewed and evaluated:

- Environmental FirstSearch Area Report
- Online Solid Waste Information System (SWIS) Facility Database
- Historical Topographic Maps
- Historical Aerial Photos
- LandVision Full Property Report
- EnviroStor & GeoTracker online databases from the California Department of Toxic Substances Control (DTSC) and the State Water Resources Control Board (SWRCB) website, respectively.
- Oil and gas well map from the California Department of Oil, Gas & Geothermal Resources (DOGGR) online mapping system
- Flood document Flood Insurance Rate Map (FIRM) from online Federal Emergency Management Agency (FEMA) Service Center
- Interviews with local agency personnel and facility operator

Based on the review of FirstSearch and other public records, CEH&S Environmental Engineering did not find evidence of recognized environment conditions (RECs) in connection with the Site. However, two issues need to be addressed to assure project plans are not impacted by Site conditions. Should the decision be made to proceed with further project planning activities, CEH&S Environmental Engineering recommends the following:

1) There is an information conflict between the database search and the interview with local agency personnel. Based on the database search result, the Hanford Sanitary Landfill and three

MS. ALISA KRIZEK REAL PROPERTIES DEPARTMENT May 7, 2010

other landfills are located at the southeast corner of Highway-43 and Hanford-Armona Road, within 0.5 miles south of the Site. Based on the interview with the local agency personnel, only one landfill, Hanford Sanitary Landfill, is located there. Although this landfill is not expected to have significant environmental impact on the Site, due to its location and groundwater flow direction, CEH&S Environmental Engineering recommends further investigation, including a site-visit, to better clarify the number and location of landfills in the area of the Site.

2) A data gap from 1954 to 1989 was identified during the review of historical topographic maps and aerial photos. Additional historical aerial and topographic maps should be obtained from another vendor or academic library to fill the data gap.

Specific findings of this Records Search and Review are described below.

Site Description

The Site is a rectangular-shaped strip covering approximate 7.3 acres, with the length of 2 miles and width of 30 feet. It is located at south of Grangeville Blvd, north of Hanford-Armona Road, along 7-1/2th Avenue, in Hanford, Kings County, California. The Site comprises small portions of five large parcels with the APN numbers of 014-260-001, 014-260-078, 016-070-038, 016-070-015, and 016-070-013. The location of the Site is shown on the Vicinity Map (see Figure 1). An aerial photo, general site layout, and surrounding land uses of the Site are shown in Figure 2.

Findings

Standard Environmental Records Sources Search-FirstSearch Records

CEH&S Environmental Engineering utilized the services of FirstSearch to conduct the Records Search. Federal, state, and tribal records were reviewed. Records were searched in accordance with ASTM STANDARDSInternational E 1527-05 database and search distance standards (i.e. search National Priority List (NPL) or Resource Conservation and Recovery Act (RCRA) databases up to 1.0 mile radius distance). The search found nineteen (19) records for the area of the Site. The Site itself was not listed in any databases.

The complete filtered records from FirstSearch are summarized in Table 1. The detailed information of each database searched is included in the Appendix.

Table 1: Database Search Result Summary

Database	Required Search	Number of
	Distance (miles)	Records
Federal Records		
National Priority List (NPL)	1.00	0
NPL Delisted	0.50	0
CERCLIS	0.50	0
NFRAP	0.50	0
RCRA COR ACT	1.00	0
RCRA TSD	0.50	0
RCRA GEN	0.25	2
RCRA NLR	0.12	0
Federal Brownfield	0.25	0
ERNS	Property only (0.12)	2
Federal IC/EC	0.50	0
Tribal Lands	1.00	1
Floodplains	0.50	0
State & Tribal Records		
State/Tribal Sites	1.00	2
State Spills 90	0.12	1
State/Tribal SWL	0.50	5
State/Tribal LUST	0.50	0
State/Tribal UST/AST	0.25	5
State/Tribal EC	0.25	0
State/Tribal IC	0.25	0
State/Tribal VCP	0.50	0
State/Tribal Brownfields	0.50	0
State Permits	0.25	0
State Other	0.25	1
Oil & Gas Wells	0.50	0
Local and Other Records		
FI Map Coverage	0.12	0
Total records found:		19

Among the nineteen (19) search-identified records, six (6) are geo-coded and have adequate address information that can be automatically mapped by FirstSearch software. The remaining thirteen (13) records are non-geocoded (orphan sites), which were not mapped because of inadequate address information. However, CEH&S Environmental Engineering attempted to determine the approximate locations of these non-geocoded sites by using online Google Maps,

MS. ALISA KRIZEK REAL PROPERTIES DEPARTMENT May 7, 2010

Google Earth, and/or LandVision software. Then, CEH&S Environmental Engineering assessed distances to the Site and determined whether or not those records are within the search distances established by ASTM Standards, as shown in Table 1.

The findings for all 19 search-identified records are discussed below:

- RCRA GEN (2 records): For the two (2) records identified in the database, one is geocoded and the other is non-geocoded. The closer one is located more than 4 miles from the Site, more than the required search distance established by ASTM. Thus, both of them are not considered environmental concerns with respect to the Site.
- Emergency Response Notification System (ERNS) Database (2 records): Both records shown in the database are non-geocoded. CEH&S Environmental Engineering determined the approximate locations of the sites by using online Google Maps and found that both facilities are located more than 1 mile from the Site, which is beyond the required search distance established by ASTM Standards. Hence, both of them are not considered environmental concerns with respect to the Site.
- Tribal Lands: Indian Lands of the United States (1 record): One (1) record with unknown address (non-geocoded) was found in this database. The record indicated there is Bureau of Indian Affairs reservation land in the general area. However, by checking LandVision software, CEH&S Environmental Engineering was able to determine that there are no tribal lands in the vicinity of the Site. Therefore, this record is not considered an environmental concern.
- State/Tribal Sites (2 records): For the two (2) facilities shown in this database, one record is geocoded, and the other is non-geocoded. The closer facility is located more than 4 miles from the Site, beyond the required search distance established by ASTM Standards for this database. Therefore, both of them are not considered environmental concerns with respect to the Site.
- State Spills 90 (1 record): One (1) record is identified in this database, but has the current status of "Completed-Case Closed." Therefore, this record is not considered an environmental concern with respect to the Site.
- State/Tribal Solid Waste Landfill (SWL) (5 records): The California Integrated Waste Management Board maintains a database on solid waste facilities, operations, and disposal sites throughout the state of California. The types of facilities found in this database include landfills, transfer stations, material recovery facilities, composting sites, transformation facilities, waste tire sites, and closed disposal sites. Among five (5) facilities found in this database, one facility, Arnold Private DS/AKA Hanford Recycling, with the Map ID of 2, has the current status of "Clean Closed", so it is not considered an

environmental concern with respect to the Site. The information of the other four (4) facilities is shown in Table 2.

No. **Landfill Names** Address Status Harold James Inc. HWY 43 at Hanford-Armona RD. SWIS 16-AA-0001 1. Closed Tire Disposal Site Hanford, CA 93212 2. **Hanford Sanitary** SE Corner HWY 43 and Hanford-Closed SWIS 16-AA-0009 Landfill Armona RD, Hanford, CA 93230 8th Ave., and Hanford-Armona Hanford Municipal 3. Active WMUD5D160303 **SWDS** Road, Hanford, CA 93212 001 Hanford-Armona RD and 7th 4. Weaver S Tree WMUD5D160306 Active Services Avenue, Hanford, CA 93230 001

Table 2: Landfill Information From SWL Database of FirstSearch

The first two facilities have "Closed" operational status, and the last two have "Active" operational status. CEH&S Environmental Engineering tried to search the detailed information of these four landfills from online SWIS Facility Database, but only found the information of Hanford Sanitary Landfill (see Appendix). The waste types of this landfill included agricultural, asbestos, construction/demolition, industrial, mixed municipal, tires, wood waste, other designated, and dead animals.

CEH&S Environmental Engineering interviewed Mr. Troy Hommerding, Environmental Health Officer of Environmental Health Services of County Health Department, County of Kings, via telephone and email on May 3, 2010, and was told that some remediation activities, including groundwater monitoring and gas collection & flaring activities, have been conducted on this landfill since early 2000's. Then, based on Mr. Hommerding's recommendation, CEH&S Environmental Engineering contacted Mr. Jeff Monaco, the facility operator of Kings Waste Recycling Authority, the owner of Hanford Sanitary Landfill. Mr. Monaco indicated that there is only one Hanford Sanitary Landfill on this location; he did not know the other three landfills.

Based on the information provided, the groundwater flow direction under this Landfill is from northeast to southwest away from the Site. There is a contaminant plume emanating from the landfill. The plume of the Landfill is limited on the facility, traveling mostly from west to southwest.

In addition, CEH&S Environmental Engineering obtained and reviewed the most recent groundwater monitoring report of the Hanford Landfill provided by Mr. Monaco, and confirmed the groundwater and plume information he provided. The depth of groundwater under the Landfill is generally more than 100 feet below the ground surface. Therefore, CEH&S Environmental Engineering does not believe that this landfill is expected to have any environmental impact on the Site.

However, should the decision be made to pursue the project further, based on the conflicting information obtained from the interview and database search, CEH&S Environmental Engineering recommends further investigation, including a site-visit, to better clarify the number and location of the landfills in the area of the Site.

- State/Tribal UST (5 records): All five (5) records identified in this database are non-geocoded. CEH&S Environmental Engineering determined the approximate locations of these facilities by using online Google Maps. Four of five facilities are located more than 1 mile from the Site, beyond the required search distance established by ASTM Standards, so they are not considered environmental concerns with respect to the Site. The remaining one is located at 7954 E. Lacey Blvd., approximately 0.2 miles from the Site; however, it is not located on the adjoining properties of the Site and also did not appear in any of the other databases indicating environmental violation or UST leakage or any violations of the permits. So, it is not considered to have significant environmental impact on the Site.
- State Other (1 record): The California DTSC has developed an electronic database system with information about sites that are known to be contaminated with hazardous substances, as well as information on uncharacterized properties where further studies may reveal problems. The Site Mitigation and Brownfields Reuse Program Database (SMBRPD), also known as CalSites, is used primarily by DTSC's staff as an informational tool to evaluate and track activities at properties that may have been affected by the release of hazardous substances. Only one (1) non-geocoded record appeared in this database. Based on the address information provided for this record, CEH&S Environmental Engineering determined that this facility is located more than 5 miles from the Site, beyond the required search distance established by ASTM Standards for this database. Therefore, it is not considered an environmental concern with respect to the Site.

In addition, FirstSearch also searched for historical Fire Insurance Map coverage of the Site and surrounding area, but confirmed that there are no maps available. The summary of the search is included in the Appendix.

Historical Topographic Maps and Aerial Photos

Four (4) historical United States Geological Survey (USGS) topographic quadrangles of the Site and surrounding region and three (3) historical aerial photographs were reviewed. Historical topographic maps are of years 1924, 1927, 1947, and 1954. Historical aerial photographs are of years 1989, 1994, and 2002. The referenced historical topographic maps and historical aerial photographs can be found in the Appendix of this report.

MS. ALISA KRIZEK REAL PROPERTIES DEPARTMENT May 7, 2010

Historical Topographic Maps:

- 1924: The Site and adjoining properties are undeveloped. The Southern Pacific Railroad is shown on the map, north of Lacey Blvd., running across the Site. Several ditches are shown on the map: One is Settlers Ditch, located at the east of the Site, and another is Lakeside Ditch, running across the south part of the Site. Major streets around the Site, including Hanford-Armona Road, Lacey Blvd., Grangeville Blvd. and 7th Avenue, are also shown on the map.
- 1927: Similar to 1924, no significant changes.
- 1947: The 1947 topographic map shows no significant changes from the 1924 and 1927 topographic maps.
- 1954: The Site and adjoining properties are still vacant and undeveloped, with no significant changes from all previous topographic maps. Kit Carson School is shown about 0.5 miles east of the Site, and a number of building structures are also shown west of the Site.

Historical Aerial Photos:

- 1989: Most areas of the Site and surrounding areas appear to be in agricultural use (farmland or pasture). A large residential area is shown on the northeastern corner of Lacey Blvd. and 7-1/2th Avenue. The area on the southeastern corner of the intersection of Lacey Blvd. and Highway-43 appears to be in industrial use and residential use. The adjoining property on the southeastern part of the Site, across the 7-1/2th Avenue, appears to be in industrial use, probably food processing. There are some structures shown on the southern adjoining properties, across Hanford-Armona Road, probably related to landfill activities.
- 1994: Similar to 1989 aerial photo, no significant changes, except that the structures on the southern adjoining properties have more development. A developed area that could be a storage yard associated with the landfill activities is shown on the northwestern corner, and the structure on the south part has more development.
- 2002: No significant changes from 1994, except that structures on the southern adjoining properties have some changes. The structure on the south part is no longer shown.

The combined aerial photos and topographic maps provide historical data for almost every decade starting from the 1920's. In connection with depicted information of historical aerial photos and topographic maps, a data gap from 1954 to 1989 is identified. The 1960's and 1970's historical information are missing. Although CEH&S Environmental Engineering does not

MS. ALISA KRIZEK REAL PROPERTIES DEPARTMENT May 7, 2010

believe that this data gap will significantly affect the findings of this report, CEH&S Environmental Engineering recommends conducting further database search, including additional historical aerial photos and topographic maps from another vendor or academic library to fill the data gap.

LandVision Database

CEH&S Environmental Engineering reviewed the Site record in LandVision. The record indicates that the Site is not in Fault Zone Hazard area, not in 100-year FEMA Flood Zone, not in Wildland Fire Hazard area, and not in Severe Fire Hazard area. The Site is located in a Dam Inundation Hazard area, and within one mile of an Industrial Commercial Zone (see Appendix).

California DTSC EnviroStor and SWRCB's GeoTraker Databases

CEH&S Environmental Engineering also conducted the online search in California DTSC's EnviroStor Database, which displays records from the State Water Resources Control Board's (SWRCB's) GeoTracker database. The subject Site was not listed in the EnviroStor or GeoTracker databases.

In the EnviroStor online database, five (5) records with the same zip code in the same city appeared. However, by checking Google Online map, CEH&S Environmental Engineering determined that the closest facility among these five is located more than 3 miles from the Site. So, none of the five facilities is considered an environmental concern with respect to the Site.

The EnviroStor database also displays records from the SWRCB's GeoTracker database. There are several GeoTracker LUFT and SLIC records that appeared on the EnviroStor database. Two facilities are located within the required search distance established by ASTM Standards (0.5 miles), which are Souza's Enterprises, Inc., located at 8148 E. Lacey Blvd., and Hanford Meat Packing, located at 10431 8-3/4th Avenue. Both facilities have the "Case Closed" cleanup status; therefore, they are not considered environmental concerns with respect to the Site.

In addition, CEH&S Environmental Engineering also checked the GeoTracker online database, and searched for records located within 0.5 miles radius of the Site, which is the required search distance established by ASTM. Three (3) records appeared. The first one is Souza's Enterprises, Inc. with "Completed-Case Closed" cleanup status; therefore, it is not an environmental concern with respect to the Site. The second record, Lacey Travel Center, is the permitted underground storage tank (UST) facility. However, it is not located on the adjoining properties of the Site and also did not appear in any of the other databases indicating environmental violation or UST leakage or any violations of the permits. Therefore, it is not considered to have significant environmental impact on the Site. The last one, Hanford Sanitary Landfill, located at 7803 Hanford-Armona Road, has the "Open-Inactive As of /20/2010" cleanup status, but with the "Closed" operational status. This record was also identified in the State/Tribal SWL database of FirstSearch, which required further investigation, as discussed above.

DOGGR Online Mapping

By searching "Online Mapping System" from DOGGR Home Page, two oil wells were found within 1 mile of the Site. One is located on the north of Grangeville Blvd, and the other is located south of Hanford-Armona Avenue. However, both wells are plugged and abandoned (i.e. dry hole) based on the DOGGR legend; therefore, they are not expected to have had significant environmental impact on the Site. The print-out map of the "Online Mapping System," showing the Site and the wells, as well as the DOGGR map legend, can be found in the Appendix of this report.

FEMA Flood Document

CEH&S Environmental Engineering utilized the online FEMA Map Service Center to determine whether the Site is located in 100-year or 500-year flood zones. Based on the Site location, by selecting the State, County, and Community under the tab of "Product Catalog" of FEMA website, CEH&S Environmental Engineering determined that the Site is situated in FEMA map panel 06031C0205C, which is not printed by FEMA (see Appendix). This is because there is no special flood hazard areas identified for the whole panel, which means that the Site is located in Zone X, areas determined to be outside of the 0.2 percent annual chance floodplain, i.e. the Site is not in a 500-year flood zone.

If you have any questions regarding this Records Search and Reivew, please call Jian Liu at PAX 21473.

Jian Liu, P.E.

Environmental Engineer

The following are attached and complete this report:

References

Figures

Appendix

Environmental FirstSearch Report

SWIS Facility Database Search Result

Historical Aerial Photos

Historical Topographic Maps

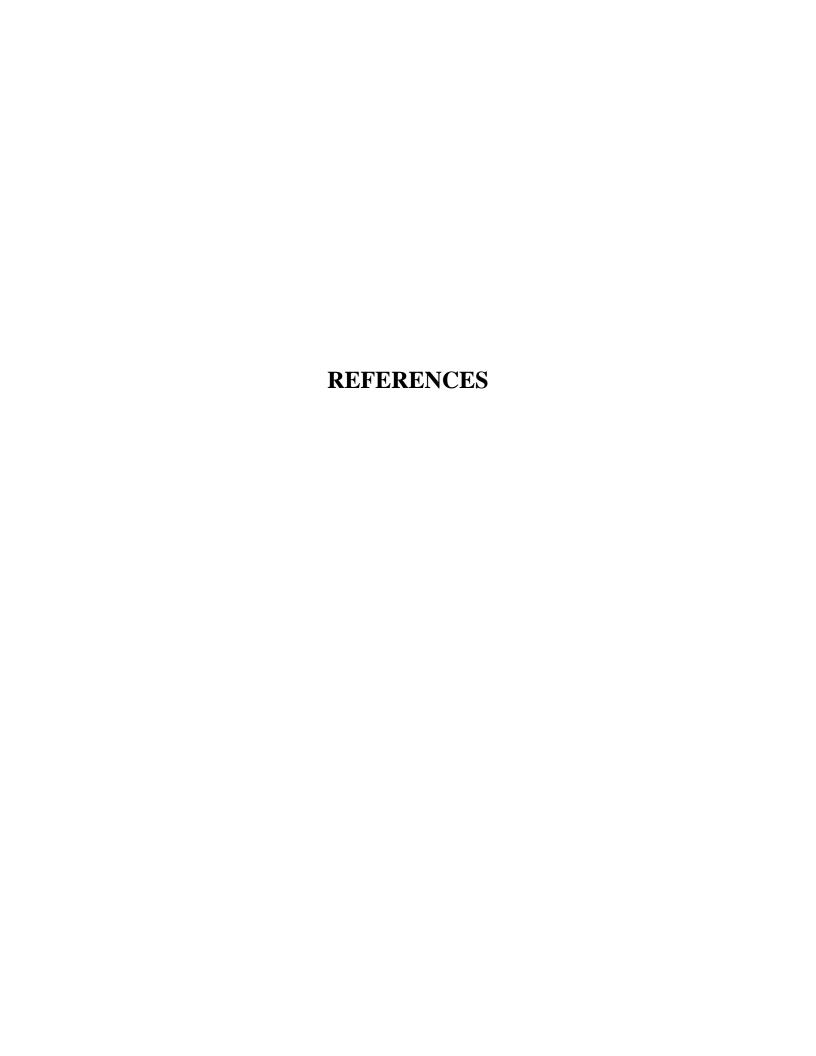
LandVision Full Property Report

EnviroStor and GeoTracker Search Results

DOGGR Map

FEMA Map

cc: Mark Passarini



REFERENCES

California Department of Toxic Substances Control – EnviroStor Online Database, (http://www.envirostor.dtsc.ca.gov)

California Regional Water Quality Control Board – GeoTracker Online Database, (http://www.geotracker.waterboards.ca.gov/)

California Division of Oil, Gas & Geothermal Resources - DOGGR Home Page (http://www.conservation.ca.gov/dog/Pages/Index.aspx)

Digit Map Product – LandVision, http://maps.digitalmapcentral.com/production/init/

Division of Oil, Gas, and Geothermal Resources (DOGGR) Map. http://maps.conservation.ca.gov/doms/index.html, April 2010.


Environmental FirstSearch, Inc., Environmental FirstSearch Report (04-23-10) with Area Maps.

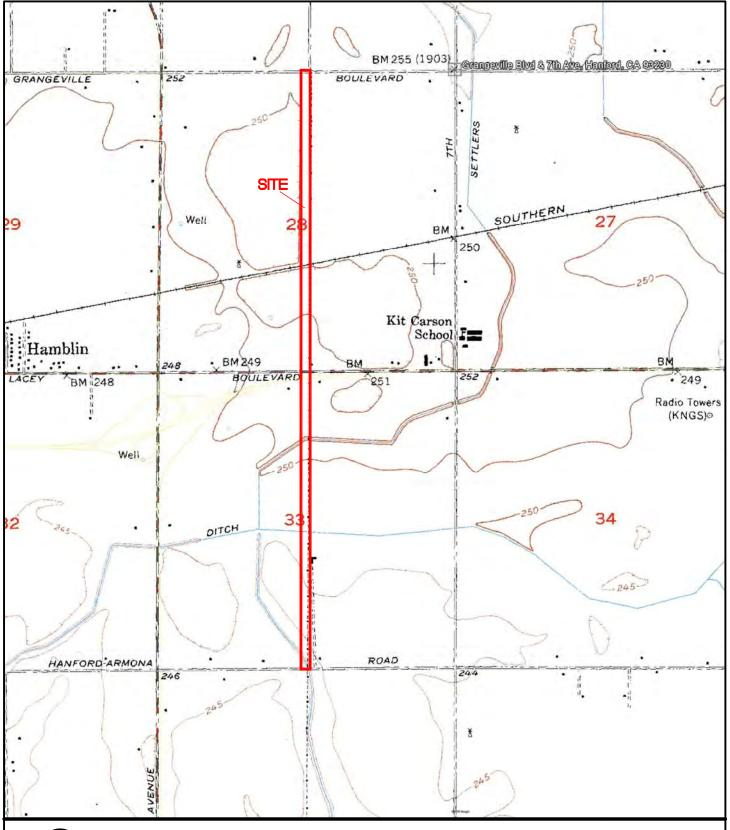
Environmental FirstSearch, Inc., Historical Topographic Maps.

Environmental FirstSearch, Inc., Historical Aerial Photographs.

FEMA Floodzone Service Center (online). http://msc.fema.gov, April 2010.

Solid Waste Information System (SWIS) Facility Database Search: http://www.calrecycle.ca.gov/SWFacilities/Directory/Search.aspx







NOTE: THE LOCATION AND SIZE OF THE SITE ARE APPROXIMATE.

FIGURE 1 - VICINITY MAP

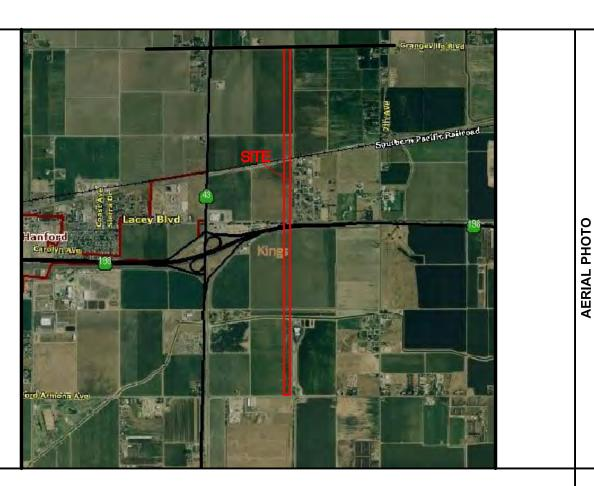
PROPOSED MASCOT SUBSTATION T/L R/W

ADDRESS: S/O GRANGEVILLE BLVD., AND N/O HANFORD-ARMONA AVE., ALONG 7-1/2TH STREET REVISED ON: 4/26/2010

CITY/STATE: HANFORD, CA PROJECT: LESA: PROPOSED MASCOT SUBSTATION T/L RW

SOURCE(S):





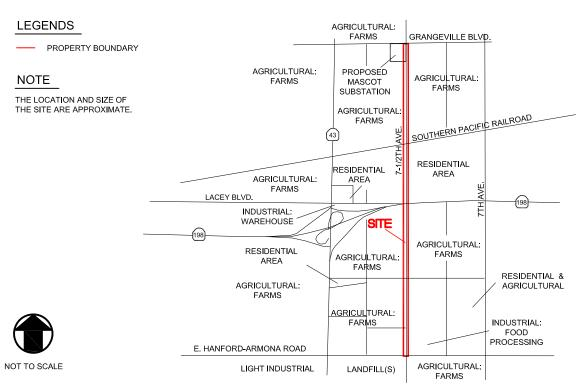


FIGURE 2 - GENERAL SITE SETTING

PROPOSED MASCOT SUBSTATION T/L R/W

		CREATED BY:	JIAN LIU
	HANFORD-ARMONA AVE., ALONG 7-1/2TH STREET	REVISED ON:	4/29/2010
CITY/STATE:	HANFORD, CA	PROJECT:	LESA: PROPOSED MASCOT SUBSTATION T/L R/W
		SOURCE(S):	



GENERAL SITE LAYOUT

APPENDIX

Environmental FirstSearch Area Report SWIS Facility Database Search Result Historical Topographic Map Historical Aerial Photo LandVision Full Property Report EnviroStor and GeoTracker Search Results DOGGR Map FEMA Flood Zone Map



FirstSearch Technology Corporation

Environmental FirstSearchTM **Report**

Target Property: MASCOT SUB TL RW

GRANGEVILLE BLVD

HANFORD CA 93230

Job Number: 311660

PREPARED FOR:

Southern California Edison 2131 Walnut Grove Ave Rosemead, CA 91770

04-23-10



Tel: (781) 551-0470

Fax: (781) 551-0471

Environmental FirstSearch Search Summary Report

Target Site: GRANGEVILLE BLVD HANFORD CA 93230

FirstSearch Summary

Database	Sel	Updated	Radius	Site	1/8	1/4	1/2	1/2>	ZIP	TOTALS	
NDI	3 7	02 22 10	1.00	0	0	0	0	0	0	0	
NPL D. II 1	Y	02-23-10	1.00	0	0	0	0	0	0	0	
NPL Delisted	Y	02-23-10	0.50	0	0	0	0	-	0	0	
CERCLIS	Y	01-29-10	0.50	0	0	0	0	-	0	0	
NFRAP	Y	01-29-10	0.50	0	0	0	0	-	0	0	
RCRA COR ACT	Y	02-16-10	1.00	0	0	0	0	0	0	0	
RCRA TSD	Y	02-16-10	0.50	0	0	0	0	-	0	0	
RCRA GEN	Y	02-16-10	0.25	0	1	0	-	-	1	2	
RCRA NLR	Y	02-16-10	0.12	0	0	-	-	-	0	0	
Federal Brownfield	Y	04-19-10	0.25	0	0	0	-	-	0	0	
ERNS	Y	02-08-10	0.12	0	0	-	-	-	2	2	
Tribal Lands	Y	12-01-05	1.00	0	0	0	0	0	1	1	
State/Tribal Sites	Y	02-08-10	1.00	0	0	0	0	1	1	2	
State Spills 90	Y	03-11-10	0.12	0	0	-	-	-	1	1	
State/Tribal SWL	Y	02-22-10	0.50	0	0	1	3	-	1	5	
State/Tribal LUST	Y	03-01-10	0.50	0	0	0	0	-	0	0	
State/Tribal UST/AST	Y	05-13-09	0.25	0	0	0	-	-	5	5	
State/Tribal EC	Y	NA	0.25	0	0	0	-	-	0	0	
State/Tribal IC	Y	03-02-10	0.25	0	0	0	-	-	0	0	
State/Tribal VCP	Y	02-08-10	0.50	0	0	0	0	-	0	0	
State/Tribal Brownfields	Y	NA	0.50	0	0	0	0	-	0	0	
Floodplains	Y	09-01-98	0.50	0	0	0	0	-	0	0	
State Permits	Y	02-19-10	0.25	0	0	0	-	-	0	0	
State Other	Y	02-08-10	0.25	0	0	0	-	-	1	1	
Oil & Gas Wells	Y	01-08-01	0.50	0	0	0	0	-	0	0	
FI Map Coverage	Y	03-31-10	0.12	0	0	-	-	-	0	0	
Federal IC/EC	Y	03-12-10	0.50	0	0	0	0	-	0	0	
- TOTALS -				0	1	1	3	1	13	19	

Notice of Disclaimer

Due to the limitations, constraints, inaccuracies and incompleteness of government information and computer mapping data currently available to FirstSearch Technology Corp., certain conventions have been utilized in preparing the locations of all federal, state and local agency sites residing in FirstSearch Technology Corp.'s databases. All EPA NPL and state landfill sites are depicted by a rectangle approximating their location and size. The boundaries of the rectangles represent the eastern and western most longitudes; the northern and southern most latitudes. As such, the mapped areas may exceed the actual areas and do not represent the actual boundaries of these properties. All other sites are depicted by a point representing their approximate address location and make no attempt to represent the actual areas of the associated property. Actual boundaries and locations of individual properties can be found in the files residing at the agency responsible for such information.

Waiver of Liability

Although FirstSearch Technology Corp. uses its best efforts to research the actual location of each site, FirstSearch Technology Corp. does not and can not warrant the accuracy of these sites with regard to exact location and size. All authorized users of FirstSearch Technology Corp.'s services proceeding are signifying an understanding of FirstSearch Technology Corp.'s searching and mapping conventions, and agree to waive any and all liability claims associated with search and map results showing incomplete and or inaccurate site locations.

Environmental FirstSearch Site Information Report

Request Date: 04-23-10 **Search Type:** AREA

Requestor Name: Jian Liu 0.09 sq mile(s)

Standard: ASTM-05 Job Number: 311660

Filtered Report

Target Site: GRANGEVILLE BLVD HANFORD CA 93230

Demographics

Sites: 19 Non-Geocoded: 13 Population: NA

Radon: 0.9 - 5.3 PCI/L

Site Location

	Degrees (Decimal)	Degrees (Min/Sec)		<u>UTMs</u>
Longitude:	-119.592261	-119:35:32	Easting:	267308.767
Latitude:	36.328414	36:19:42	Northing:	4023293.606
Elevation:	N/A		Zone:	11

Comment

Comment:

Additional Requests/Services

Adjacent ZIP Codes:	0 Mile(s)	Services:	
710			

ZIP Code City Name ST Dist/Dir Sel	Requested? Date
	Fire Insurance Maps Yes 04-23-10
	Aerial Photographs Yes 04-23-10
	Historical Topos Yes 04-23-10
	City Directories No
	Title Search/Env Liens No
	Municipal Reports No
	Online Topos Yes 04-23-10

Environmental FirstSearch Sites Summary Report

GRANGEVILLE BLVD HANFORD CA 93230 **JOB:** 311660 **Target Property:**

TOTAL: 19 GEOCODED: 6 NON GEOCODED: 13 **SELECTED:** 0

Map ID	DB Type	Site Name/ID/Status	Address	Dist/Dir	ElevDiff	Page No.
1	RCRAGN	CIRCLE K STORE 1028 CAD981681984/SGN	1695 HANFORD-ARMONA RD HANFORD CA 93230	0.12 SE	N/A	1
2	SWL	ARNOLD PRIVATE DS/AKA HANFORD SWIS16-AA-0012/CLEAN CLOSED	800 W 7TH AV1/3 MI N HANFO HANFORD CA 93230	0.19 SE	N/A	2
3	SWL	HAROLD JAMES INC TIRE DISPOSAL SWIS16-AA-0001/CLOSED	HWY 43 AT HANFORD-ARMONA RE HANFORD CA 93212	00.31 -W	N/A	3
4	SWL	HANFORD SANITARY LANDFILL SWIS16-AA-0009/CLOSED	SE CORNER HWY 43 and HANFOR HANFORD CA 93230	0.36 -W	N/A	4
5	SWL	HANFORD MUNICIPAL SWDS WMUD5D160303001/ACTIVE	8TH AVE and HANFORD-ARMONA HANFORD CA 93230	0.41 -W	N/A	6
6	STATE	BALDRICK CROP DUSTING CAL16070008/PROPERTY/SITE REFERR	954 EAST HANFORD ARMONA RD HANFORD CA 93230	0.69 SE	N/A	8

Environmental FirstSearch Sites Summary Report

GRANGEVILLE BLVD HANFORD CA 93230 **JOB:** 311660 **Target Property:**

NON GEOCODED: 13 SELECTED: 0 TOTAL: 19 **GEOCODED:** 6

Map ID	DB Type	Site Name/ID/Status	Address	Dist/Dir	ElevDiff	Page No.
	SPILLS	HITCHCOCK TRANS CO. G_SLT5FS751041/COMPLETED - CASE CL	9150 E. LACEY BLVD HANFORD CA 93230	NON GC	N/A	10
	RCRAGN	HANFORD PERFORMANCE CENTER CAD982374878/SGN	948 LACEY BLVD HANFORD CA 93230	NON GC	N/A	11
	ERNS	LIQUID CHEMICAL CORP 74256/UNKNOWN	12TH HANFORD ARMANA WAY HANFORD CA	NON GC	N/A	12
	STATE	FRONTIER ELEMENTARY SCHOOL CAL60000380/NO FURTHER ACTION	NE CORNER OF GRANGEVILLE AN HANFORD CA 93230	NON GC	N/A	14
	TRIBALLAND	BUREAU OF INDIAN AFFAIRS CONTA BIA-93230	UNKNOWN CA 93230	NON GC	N/A	15
	SWL	WEAVER S TREE SERVICES WMUD5D160306001/ACTIVE	HANFORD-ARMONA RD AND 7TH HANFORD CA 93230	NON GC	N/A	16
	OTHER	FRONTIER ELEMENTARY SCHOOL CAL60000380/NO FURTHER ACTION	NE CORNER OF GRANGEVILLE AN HANFORD CA 93230	NON GC	N/A	17
	UST	CHEVRON STATION 96964 TISID-STATE21929/ACTIVE	705 GRANGEVILLE HANFORD CA 93230	NON GC	N/A	18
	UST	HANFORD MINI MARKET TISID-STATE21903/ACTIVE	711 LACEY HANFORD CA 93230	NON GC	N/A	18
	UST	LACEY TRAVEL CENTER KINGSCONA13/98 UPGRADE CERTIFIED	7954 E LACEY BLVD HANFORD CA	NON GC	N/A	19
	UST	SHOP N GO 594 TISID-STATE21871/ACTIVE	130 GRANGEVILLE HANFORD CA 93230	NON GC	N/A	19
	UST	ULTRAMAR/BEACON STATION 228 TISID-STATE21919/ACTIVE	629 GRANGEVILLE HANFORD CA 93230	NON GC	N/A	20
	ERNS	UNKNOWN 338279/HIGHWAY RELATED	NB 14TH AVE NORTH OF LACEY HANFORD CA 93230	NON GC	N/A	21

GRANGEVILLE BLVD Target Property: JOB: 311660

HANFORD CA 93230

RCRAGN

ID2:

2/16/10

SEARCH ID: 1 **DIST/DIR:** 0.12 SE **ELEVATION:** 246 MAP ID: 1

NAME: CIRCLE K STORE 1028

REV: ADDRESS: 1695 HANFORD-ARMONA RD CAD981681984 ID1:

HANFORD CA 93230

KINGS STATUS: SGN

CONTACT: PHONE: SOURCE: EPA

SITE INFORMATION

CONTACT INFORMATION: ENVIRONMENTAL MANAGER

1695 HANFORD-ARMONA RD

HANFORD CA 93230

PHONE: 9163342445

UNIVERSE INFORMATION:

NAIC INFORMATION

44511 - SUPERMARKETS AND OTHER GROCERY (EXCEPT CONVENIENCE) STORES

ENFORCEMENT INFORMATION:

VIOLATION INFORMATION:

GRANGEVILLE BLVD Target Property: JOB: 311660

HANFORD CA 93230

SWL

REV:

12/01/03

SEARCH ID: 3 **DIST/DIR:** 0.19 SE **ELEVATION:** 2 MAP ID:

NAME: ARNOLD PRIVATE DS/AKA HANFORD RECYCLING

800 W 7TH AV1/3 MI N HANFORD-ARMONA RD SWIS16-AA-0012 ADDRESS: ID1:

HANFORD CA 93728 ID2:

KINGS STATUS: CLEAN CLOSED

CONTACT: PHONE: SOURCE:

Solid Waste Disposal Site

0

Activity:

Accepted Waste:

Operational Status: Clean Closed **Regulatory Status** Surrendered **Closure Date:** 1/7/1994 **Closure Type:** Actual

Permitted Throughput with Units: 40 Tons/month

Permitted Capacity with Units: θ

Remaining Capacity with Units (landfills only):

Permitted Total Acreage: 0 Permitted Disposal Acreage: **Last Tire Inspection Count: Last Tire Inspection Count Date: Original Tire Inspection Count: Last Tire Inspection Count Date:**

Inspection Frequency: None

Target Property: GRANGEVILLE BLVD JOB: 311660

HANFORD CA 93230

SWL

SEARCH ID: 6 DIST/DIR: 0.31 -W ELEVATION: MAP ID: 3

NAME: HAROLD JAMES INC TIRE DISPOSAL SITE REV: 03/08/04

ADDRESS: HWY 43 AT HANFORD-ARMONA RD ID1: SWIS16-AA-0001

HANFORD CA 93212 ID2:

KINGS STATUS: CLOSED

CONTACT: PHONE: SOURCE:

SITE OPERATOR INFORMATION:

Operator: James, Harold L. Inc

Operator Address: P.O. Box 305 Corcoran CA 93212

Permit Date: 6/22/1994
Permit Status: Surrender
Land Use Name:

GIS Source for LAT and LONG: Map

SITE ACTIVITY INFORMATION:

Activity: Solid Waste Disposal Site

Accepted Waste:

Operational Status:ClosedRegulatory StatusSurrenderedClosure Date:6/22/1994Closure Type:Actual

Permitted Throughput with Units: 75000 Cubic Yards

Permitted Capacity with Units: 75000 Cubic Yards
Remaining Capacity with Units (landfills only):

Permitted Total Acreage: 35
Permitted Disposal Acreage: 20
Last Tire Inspection Count: 0
Last Tire Inspection Count Date:
Original Tire Inspection Count: 0
Last Tire Inspection Count Date:
Inspection Frequency: Annual

SITE OWNER INFORMATION:

Owner:James, Harold L. IncOwner Phone:2099924121Owner Address:P.O. Box 305

Target Property: GRANGEVILLE BLVD JOB: 311660

HANFORD CA 93230

SWL

SEARCH ID: 5 DIST/DIR: 0.36 -W ELEVATION: MAP ID: 4

NAME: HANFORD SANITARY LANDFILL REV: 02/22/10

ADDRESS: SE CORNER HWY 43 and HANFORD-ARMONA RD ID1: SWIS16-AA-0009

HANFORD CA 93230 ID2:

KINGS STATUS: CLOSED CONTACT: PHONE:

CONTACT: SOURCE: CA IWMB

SITE OPERATOR INFORMATION:

Operator: County Of Kings Waste Management Authori
Operator Address: 7803 Hanford-Armona Road Hanford CA 93230

Permit Date: 10/29/1996
Permit Status: Permitted

Land Use Name: Industrial, Commercial, Agricultural

GIS Source for LAT and LONG: GPS

SITE ACTIVITY INFORMATION:

Activity: Solid Waste Disposal Site

 $\textbf{Accepted Waste:} \qquad \qquad \textit{Agricultural,} \textit{Asbestos,} \textit{Construction/demolition,} \textit{Dead Animals,} \textit{Industrial,} \textit{Mixed municipal,} \textit{Other}$

designated, Tires, Wood waste

Operational Status: Closed
Regulatory Status Permitted

Program Type Financial Assurance Responsibilities

Closure Date: 12/31/1997 Closure Type: Estimated

Permitted Throughput with Units: 484 Tons/day
Permitted Capacity with Units: 347861 Cubic Yards
Remaining Capacity with Units (landfills only): 141956

Permitted Total Acreage: 94
Permitted Disposal Acreage: 71
Last Tire Inspection Count:
Last Tire Inspection Count Date:

Inspection Frequency: Semiannual

SITE OWNER INFORMATION:

Owner: County Of Kings Waste Management Authori

Owner Phone: 5595838829

Owner Address: 7803 Hanford-Armona Road

Target Property: GRANGEVILLE BLVD JOB: 311660

HANFORD CA 93230

SWL

SEARCH ID: 4 DIST/DIR: 0.41 -W ELEVATION: MAP ID: 5

NAME: HANFORD MUNICIPAL SWDS REV: 07/03/00

ADDRESS: 8TH AVE and HANFORD-ARMONA RD ID1: WMUD5D160303001

HANFORD CA 93230 ID2:

KINGS STATUS: ACTIVE

CONTACT: MICHAEL R ADAMS PHONE:

SOURCE:

WMUDS FACILITY INFORMATION (blank = not reported)

Regional ID: NPDES ID:

Region: 5F

Edit Date: Last Edit:

Waste Discharger Facility: Yes

Sub Chapter 15 Facility:YesSolid Waste Assessment Test Site:YesToxic Pits Cleanup Act Facility:NoRCRA Facility:NoDepartment of Defense Facility:NoMunicipal Solid Waste Facility:Yes

Total WMUS at Facility:1Facility Open to the Public:NoFacility Type:SW3SIC 1 and SIC 2:4953 /

Primary Waste Type: INERT: SOLID WASTES

Secondary Waste Type: NONHAZARDOUS SOLID WASTES: SOLID WASTES

Tons Per Day: 300

Complexity: CATEGORY A - Any major NPDES facility, any non-NPDES facility (particularly those with toxic wastes) that would be a major if dischrge was made to surface or ground waters, or any Class I disposal site. Includes any small-volume complex facility (particularly major NPDES) facility (particularly major NPDES) facility (particularly those with toxic wastes) that would be a major if dischrge was made to surface or ground waters, or any Class I disposal site. Includes any small-volume complex facility (particularly those with toxic wastes) that would be a major if dischrge was made to surface or ground waters, or any Class I disposal site. Includes any small-volume complex facility (particularly those with toxic wastes) that would be a major if dischrge was made to surface or ground waters, or any Class I disposal site. Includes any small-volume complex facility (particularly those with toxic wastes) that would be a major if dischrge was made to surface or ground waters, or any Class I disposal site. Includes any small-volume complex facility (particularly those with toxic wastes) that would be a major if dischrge was made to surface or ground waters, or any Class I disposal site.

LAND OWNER INFORMATION

Land Owner:KINGS COUNTYDepartment:PUBLIC WORKS

Contact and Phone: RAYMOND NIELSON, DIRECTOR, 2095823211
Land Owner Address: 1400 W. LACEY BLVD., HANFORD, CA 93230

AGENCY INFORMATION

Agency Name: KINGS WASTE and RECYCLING AUTH
Department: WASTE MANAGEMENT AUTHORITY
Agency Contact and Phone: MICHAEL R ADAMS, 5595838829

WASTE MANAGEMENT UNIT INFORMATION (blank = not reported)

 WMU ID :
 5D160303001-01

 WMU Status:
 OPERATING

WMU Size in Acres: 79
Year WMU Will Reach Capacity: 1994
Close Plan: -1
Avg Depth to Groundwater: 95
Primary Liner Present: 0

SOLID WASTE ASSESSMENT TEST PROGRAM INFORMATION (SWAT) (blank = not reported)

Site Name: KINGS COUNTY-HANFORD LANDFILL

- Continued on next page -

Target Property: GRANGEVILLE BLVD JOB: 311660

HANFORD CA 93230

SWL

SEARCH ID: 4 DIST/DIR: 0.41 -W ELEVATION: MAP ID: 5

NAME: HANFORD MUNICIPAL SWDS REV: 07/03/00

ADDRESS: 8TH AVE and HANFORD-ARMONA RD ID1: WMUD5D160303001

HANFORD CA 93230 ID2:

KINGS STATUS: ACTIVE

CONTACT: MICHAEL R ADAMS PHONE:

SOURCE:

Site Rank:3Leak to Surface Water:ULeak to Ground:ULeak to Vandose Zone:U

ENFORCEMENT INFORMATION (blank = not reported)

Reportable Enforcement: NO

Type of Enforcement Action: Clean-up and Abatement Order

 Enforcement Status:
 Active Order

 Effective Date of Enforcement Action:
 9/24/96

 Enforcement Order Number:
 96-706

Target Property: GRANGEVILLE BLVD JOB: 311660

HANFORD CA 93230

STATE

SEARCH ID: 2 DIST/DIR: 0.69 SE ELEVATION: 246 MAP ID: 6

NAME:BALDRICK CROP DUSTINGREV:07/03/00ADDRESS:954 EAST HANFORD ARMONA RDID1:CAL16070008

HANFORD CA 93230 ID2: CAL160700

Kings STATUS: PROPERTY/SITE REFERRED TO RWQC

CONTACT: PHONE: SOURCE: CA EPA

OTHER SITE NAMES (blank below = not reported by agency)

OTHER SITE NAMES (blank below = not reported by agency)

OTHER SITE NAMES (blank below = not reported by agency)

OTHER SITE NAMES (blank below = not reported by agency)

OTHER SITE NAMES (blank below = not reported by agency)

OTHER SITE NAMES (blank below = not reported by agency)

OTHER SITE NAMES (blank below = not reported by agency)

OTHER SITE NAMES (blank below = not reported by agency)

OTHER SITE NAMES (blank below = not reported by agency)

SUR-WAY AVIATION COMPANY

GENERAL SITE INFORMATION

File Name (if different than site name):

Status: PROPERTY/SITE REFERRED TO RWQCB (REFRW)

AWP Site Type: N/A

NPL Site: Fund:

Status Date: 07281993

Lead: Staff:

Senior Supervisor:

DTSC Region and RWQCB:1 / SACRAMENTOBranch:CENTRAL CALIFORNIARWQCB:CENTRAL VALLEY

Site Access: On Cortese List:

 ${\bf Groundwater\ Contamination:}$

Haz Ranking Score: Haz Ranking Score:

Number of Sources Contributing to Contamination at the Site: 0

INFORMATION ON SPECIAL PROGRAMS THE SITE IS ASSOCIATED WITH (blank below = not reported by agency)

CERCLA II

PROJECTED ACTIVITIES (blank below = not reported by agency)

PROJECTED ACTIVITIES (blank below = not reported by agency)

Activity: DISCOVERY (DISC)

Activity Status: PROPERTY/SITE REFERRED TO RWQCB

- Continued on next page -

Target Property: GRANGEVILLE BLVD JOB: 311660

HANFORD CA 93230

STATE

SEARCH ID: 2 DIST/DIR: 0.69 SE ELEVATION: 246 MAP ID: 6

NAME:BALDRICK CROP DUSTINGREV:07/03/00ADDRESS:954 EAST HANFORD ARMONA RDID1:CAL16070008

HANFORD CA 93230 ID2:

Kings STATUS: PROPERTY/SITE REFERRED TO RWQC

CONTACT: PHONE:

SOURCE: CA EPA

Completion Due Date:

Revised Completion Due Date:
Date Activity Actually Completed: 01181983

Yards of Solids Removed: 0
Yards of Solids Treated: 0
Gallons of Liquid Removed: 0
Gallons of Liquid Treated: 0

Activity: (PA)

Activity Status: PROPERTY/SITE REFERRED TO RWQCB

Completion Due Date:

Revised Completion Due Date:

Date Activity Actually Completed: 02171988

Yards of Solids Removed:

Yards of Solids Treated:

Gallons of Liquid Removed:

Gallons of Liquid Treated:

0

<u>DTSC COMMENTS REGARDING THIS SITE</u> (blank below = not reported by agency)

DATE COMMENT

01181983 Facility identified from phone book; questionnaire sent.

DATE COMMENT 02011983 RWQCB records searched.

DATE COMMENT

02281983 Facility Drive-by: Unlined sump onsite still receives crop-

DATE COMMENT

02281983 duster rinse water.

DATE COMMENT 03041983 Site referred to HWMB/Enforcement.

DATE COMMENT

12111986 Enforcement: RWQCB soil analysis report for Hanford Airport

DATE COMMENT

12111986 showed lindane, aldrin, and DDT exceeding TTLC values.

DATE COMMENT 09011987 Site reported for Proposition 65.

DATE COMMENT

11051987 Enforcement: Hydrogeological Assessment Report (HAR) sub-

DATE COMMENT

11051987 mitted.

DATE COMMENT

12221987 Records Search: DWR - climatic info and well logs.

DATE COMMENT

- Continued on next page -

Target Property: GRANGEVILLE BLVD JOB: 311660

HANFORD CA 93230

STATE

SEARCH ID: 2 **DIST/DIR:** 0.69 SE **ELEVATION:** 246 MAP ID: 6

NAME: BALDRICK CROP DUSTING REV: 07/03/00 ADDRESS: 954 EAST HANFORD ARMONA RD

CAL16070008 ID1: HANFORD CA 93230 ID2:

STATUS: PROPERTY/SITE REFERRED TO RWQC Kings

CONTACT: PHONE:

SOURCE: CA EPA

12221987 RWQCB - file review.

DATE COMMENT

Records Search: Dept of Public Health and Air Pollution Con-12231987

DATE COMMENT

12231987 $trol\ Disctrict\ -\ file\ review.\ Dept\ of\ Agriculture\ -\ no\ file.$

COMMENT DATE

01011988 Site listed on Cortese.

COMMENT DATE

02171988 Prellminary Assessment Done: Site Inspection pending RWQCB

DATE COMMENT

02171988 HAR Report.

DATE COMMENT

05311988 Preliminary Assessment submitted to EPA. EPA recommends

COMMENT DATE

05311988 medium-priority Site Inspection, therefore, EPA lead.

DATE COMMENT

EPA/CERCLA site. 06101991

COMMENT DATE

07281993 The EPA has a no further action status for the

DATE COMMENT 07281993 site. A site screening is needed.

GRANGEVILLE BLVD Target Property: JOB: 311660

HANFORD CA 93230

SPILLS

SEARCH ID: 11 **DIST/DIR:** NON GC **ELEVATION:** MAP ID:

REV: NAME: HITCHCOCK TRANS CO. 03/11/10

ADDRESS: 9150 E. LACEY BLVD G_SLT5FS751041 ID1: HANFORD CA 93230

ID2:

STATUS: COMPLETED - CASE CLOSED

CONTACT: PHONE: SOURCE: CA SWRCB

RELEASE DATA FROM THE CALIFORNIA STATE WATER RESOURCES CONTROL BOARD GEOTRACKER SLIC DATABASE

Please note that some SLIC data previously provided by the State Water Resources Control Board via the Regional Boards is not currently provided by the agency in the new GEOTRACKER format. To ensure that our data is as complete as possible we have retained the original Regional Boards SLIC records as well as loaded all GEOTRACKER SLIC listings. GEOTRACKER records are distinguished by an initial G at the start of the ID.

CASE TYPE: CLEANUP PROGRAM SITE STATUS: COMPLETED - CASE CLOSED

Target Property: GRANGEVILLE BLVD JOB: 311660

HANFORD CA 93230

RCRAGN

SEARCH ID: 7 DIST/DIR: NON GC ELEVATION: MAP ID:

NAME: HANFORD PERFORMANCE CENTER REV: 2/16/10

ADDRESS: 948 LACEY BLVD ID1: CAD982374878

HANFORD CA 93230 ID2:

KINGS STATUS: SGN

CONTACT: PHONE: SOURCE: EPA

SITE INFORMATION

CONTACT INFORMATION: ENVIRONMENTAL MANAGER

948 LACEY BLVD HANFORD CA 93230

PHONE: 2095844434

UNIVERSE INFORMATION:

NAIC INFORMATION

ENFORCEMENT INFORMATION:

VIOLATION INFORMATION:

Target Property: GRANGEVILLE BLVD JOB: 311660

HANFORD CA 93230

ERNS

SEARCH ID: 8 DIST/DIR: NON GC ELEVATION: MAP ID:

NAME:LIQUID CHEMICAL CORPREV:01-20-98ADDRESS:12TH HANFORD ARMANA WAYID1:74256

12TH HANFORD ARMANA WAY

HANFORD CA

ID1: 74256

ID2:

Kings STATUS: UNKNOWN

CONTACT: PHONE: SOURCE: EPA

CERCLIS (Y/N):

MAT: FERRIC SULFATE QUANT: 5 GALLONS

LOCATION: 12TH HANFORD ARMANA WAY

CITY: HANFORD CA 93230 REPORTED: 10/04/88

SOURCE: UNKNOWN MEDIUM: LAND

CAUSE: UNKNOWN

ACT: BY:

Target Property: GRANGEVILLE BLVD JOB: 311660

HANFORD CA 93230

STATE

SEARCH ID: 10 DIST/DIR: NON GC ELEVATION: MAP ID:

 NAME:
 FRONTIER ELEMENTARY SCHOOL
 REV:
 02/08/10

 ADDRESS:
 NE CORNER OF GRANGEVILLE AND 13TH
 ID1:
 CAL60000380

 HANFORD CA 93230
 ID2:
 SCHOOL

KINGS STATUS: NO FURTHER ACTION

CONTACT: PHONE:

SOURCE: CA DTSC

GENERAL SITE INFORMATION

Site Type:School InvestigationStatus:No Further ActionStatus Date:2007-01-17 00:00:00

NPL Site: NO

Funding: School District
Regulatory Agencies Involved: SMBRP
Lead Agency: SMBRP
Project Manager: JOSE LUEVANO
Supervisor: Mark Malinowski
Branch: Sacramento

Acres: Sacramento
Acres: 13.2
Assessor s Parcel Number: 009-030-102

 Past Uses:
 AGRICULTURAL - ROW CROPS

 Potential Contaminants:
 30001 30004 30006 30007 30008 30440

 Confirmed Contaminants:
 30440 30001 30004 30006 30007 30008 31000

Potential Media Affected: NMA, SOIL
Restricted Use: NO

Site Management Required: NONE SPECIFIED

Special Programs Associated with this Site:

OTHER SITE NAMES (blank below = not reported by agency)

60000380

009-030-102

Frontier Elementary School

Grangeville Elementary School

104549

COMPLETED ACTIVITIES AND DTSC COMMENTS REGARDING THIS SITE (blank below = not reported by agency)

Area Name: PROJECT WIDE

Sub- Area Name:

Document Type: Preliminary Endangerment Assessment Report

Completion Date: 2007-01-17 00:00:00

Comments: DTSC approved the PEA with a No Further Action determination.

Area Name: PROJECT WIDE

Sub- Area Name:

Document Type: Preliminary Endangerment Assessment Workplan

Completion Date: 2006-09-26 00:00:00
Comments: DTSC approved the PEA WP.

Area Name: PROJECT WIDE

Sub- Area Name:

Document Type: Environmental Oversight Agreement

Completion Date: 2006-08-07 00:00:00

Comments:

- Continued on next page -

GRANGEVILLE BLVD 311660 **Target Property: JOB:**

HANFORD CA 93230

STATE

SEARCH ID: 10 **DIST/DIR:** NON GC **ELEVATION:** MAP ID:

NAME: FRONTIER ELEMENTARY SCHOOL **REV:** 02/08/10 CAL60000380 NE CORNER OF GRANGEVILLE AND 13TH ADDRESS: ID1:

HANFORD CA 93230 ID2: SCHOOL

KINGS STATUS: NO FURTHER ACTION

CONTACT: PHONE:

SOURCE: CA DTSC

Area Name: PROJECT WIDE

Sub- Area Name:

Cost Recovery Closeout Memo **Document Type:**

Completion Date: 2007-01-22 00:00:00

Comments: Project closeout/cost recover memo approved.

GRANGEVILLE BLVD Target Property: JOB: 311660

HANFORD CA 93230

TRIBALLAND

SEARCH ID: 19 **ELEVATION: DIST/DIR:** NON GC MAP ID:

NAME: BUREAU OF INDIAN AFFAIRS CONTACT INFORMATION REV: 01/15/08 ADDRESS:

UNKNOWN BIA-93230 ID1: CA 93230 ID2:

KINGS STATUS: **CONTACT:** PHONE:

SOURCE: BIA

BUREAU OF INDIAN AFFAIRS CONTACT INFORMATION

OFFICE: Pacific Regional Office

CONTACT: CLAY GREGORY, REGIONAL DIRECTOR

ADDRESS: 2800 Cottage Way

Sacramento CA 95825 Phone: 916-978-6000

PHONE: FAX: Fax: 916-978-6099

The Native American Consultation Database (NACD) is a tool for identifying consultation contacts for Indian tribes, Alaska Native villages and corporations, and Native Hawaiian organizations. The database is not a comprehensive source of information, but it does provide a starting point for the consultation process by identifying tribal leaders and NAGPRA contacts. This database can be accessed online at the following web address http://home.nps.gov/nacd/

Target Property: GRANGEVILLE BLVD JOB: 311660

HANFORD CA 93230

SWL

SEARCH ID: 12 DIST/DIR: NON GC ELEVATION: MAP ID:

NAME: WEAVER STREE SERVICES REV: 07/03/00

ADDRESS: HANFORD-ARMONA RD AND 7TH ID1: WMUD5D160306001

 HANFORD
 CA 93230
 ID2:
 16-AA-0012

 KINGS
 STATUS:
 ACTIVE

 CONTACT:
 LEONARD ARNOLD
 PHONE:
 2095843900

SOURCE:

WMUDS FACILITY INFORMATION (blank = not reported)

Regional ID: NPDES ID:

Region: 5F

Edit Date: Last Edit:

Waste Discharger Facility: Yes

Sub Chapter 15 Facility:YesSolid Waste Assessment Test Site:YesToxic Pits Cleanup Act Facility:NoRCRA Facility:NoDepartment of Defense Facility:NoMunicipal Solid Waste Facility:No

Total WMUS at Facility:1Facility Open to the Public:NoFacility Type:SW3SIC 1 and SIC 2:4953 /

Primary Waste Type: DESIGNATED: SOLID WASTES

Secondary Waste Type:

Tons Per Day:

Complexity: CATEGORY B - Any facility having a physical, chemical, or biological waste treatment system (except for septic systems with subsurface disposal), or any Class II or III disposal site, or facilities without treatment systems that are complex, such as maring

LAND OWNER INFORMATION

Land Owner: LEONARD ARNOLD

Department:
Contact and Phone: , 2095843900

Land Owner Address: 8480 13TH AVE, HANFORD, CA 93230

AGENCY INFORMATION

Agency Name: WEAVER, TIM

Department:

Agency Contact and Phone: TIM WEAVER, 2094868733

WASTE MANAGEMENT UNIT INFORMATION (blank = not reported)

 WMU ID:
 5D160306001-01

 WMU Status:
 UNKNOWN

WMU Size in Acres:

Year WMU Will Reach Capacity:

Close Plan: 0
Avg Depth to Groundwater: 0
Primary Liner Present: 0

Target Property: GRANGEVILLE BLVD **JOB:** 311660

HANFORD CA 93230

OTHER

SEARCH ID: 13 DIST/DIR: NON GC ELEVATION: MAP ID:

NAME:FRONTIER ELEMENTARY SCHOOLREV:02/08/10ADDRESS:NE CORNER OF GRANGEVILLE AND 13THID1:CAL60000380

HANFORD CA 93230 ID2:

KINGS STATUS: NO FURTHER ACTION

CONTACT: PHONE: SOURCE: CA DTSC

GENERAL SITE INFORMATION

Site Type:School InvestigationStatus:No Further ActionStatus Date:2007-01-17 00:00:00

NPL Site: NO

Funding: School District
Regulatory Agencies Involved: SMBRP
Lead Agency: SMBRP
Project Manager: JOSE LUEVANO

Froject Manager:

Supervisor:

Mark Malinowski
Branch:

Sacramento
Acres:

13.2

Assessor s Parcel Number:

009-030-102

 Past Uses:
 AGRICULTURAL - ROW CROPS

 Potential Contaminants:
 30001 30004 30006 30007 30008 30440

 Confirmed Contaminants:
 30440 30001 30004 30006 30007 30008 31000

Potential Media Affected: NMA, SOIL

Restricted Use: NO

Site Management Required: NONE SPECIFIED

 ${\bf Special\ Programs\ Associated\ with\ this\ Site:}$

Target Property: GRANGEVILLE BLVD
HANFORD CA 93230

JOB: 311660

UST

SEARCH ID: 14 DIST/DIR: NON GC ELEVATION: MAP ID:

NAME: CHEVRON STATION 96964 **REV:** 01/01/94

ADDRESS: 705 GRANGEVILLE ID1: TISID-STATE21929

HANFORD CA 93230 ID2:

Kings STATUS: ACTIVE

CONTACT: PHONE: SOURCE:

UST HISTORICAL DATA

This site was listed in the FIDS Zip Code List as a UST site. The Office of Hazardous Data Management produced the FIDS list. The FIDS list is an index of names and locations of sites recorded in various California State environmental agency databases. It is sorted by zip code and as an index, details regarding the sites were never included.

The UST information included in FIDS as provided by the Office of Hazardous Data Management was originally collected from the SWEEPS database. The SWEEPS database recorded Underground Storage Tanks and was maintained by the State Water Resources Control Board (SWRCB). That agency no longer maintains the SWEEPS database and last updated it in 1994. The last release of that 1994 database was in 1997.

Oversight of Underground Storage Tanks within California is now conducted by Certified Unified Program Agencies referred to as CUPA s. There are approximately 102 CUPA s and Local Oversight Programs (LOP s) in the State of California. Most are city or county government agencies. As of 1998, all sites or facilities with underground storage tanks were required by Federal mandate to obtain certification by designated UST oversight agencies (in this case, CUPA s) that the UST/s at their location were upgraded or removed in adherence with the 1998 RCRA standards.

Information from the FIDS/SWEEPS lists were included in this report search to help identify where underground storage tanks may have existed that were not recorded in CUPA databases or lists collected by us. This may occur if a tank was removed prior to development of recent CUPA UST lists or never registered with a CUPA.

UST

SEARCH ID: 15 DIST/DIR: NON GC ELEVATION: MAP ID:

NAME: HANFORD MINI MARKET REV: 01/01/94

ADDRESS: 711 LACEY ID1: TISID-STATE21903

HANFORD CA 93230 ID2:

Kings STATUS: ACTIVE

CONTACT: PHONE: SOURCE:

UST HISTORICAL DATA

This site was listed in the FIDS Zip Code List as a UST site. The Office of Hazardous Data Management produced the FIDS list. The FIDS list is an index of names and locations of sites recorded in various California State environmental agency databases. It is sorted by zip code and as an index, details regarding the sites were never included.

The UST information included in FIDS as provided by the Office of Hazardous Data Management was originally collected from the SWEEPS database. The SWEEPS database recorded Underground Storage Tanks and was maintained by the State Water Resources Control Board (SWRCB). That agency no longer maintains the SWEEPS database and last updated it in 1994. The last release of that 1994 database was in 1997.

Oversight of Underground Storage Tanks within California is now conducted by Certified Unified Program Agencies referred to as CUPA s. There are approximately 102 CUPA s and Local Oversight Programs (LOP s) in the State of California. Most are city or county government agencies. As of 1998, all sites or facilities with underground storage tanks were required by Federal mandate to obtain certification by designated UST oversight agencies (in this case, CUPA s) that the UST/s at their location were upgraded or removed in adherence with the 1998 RCRA standards.

Information from the FIDS/SWEEPS lists were included in this report search to help identify where underground storage tanks may have existed that were not recorded in CUPA databases or lists collected by us. This may occur if a tank was removed prior to development of recent CUPA UST lists or never registered with a CUPA.

Target Property: GRANGEVILLE BLVD JOB: 311660

HANFORD CA 93230

UST

SEARCH ID: 16 DIST/DIR: NON GC ELEVATION: MAP ID:

 NAME:
 LACEY TRAVEL CENTER
 REV:
 07/01/2008

 ADDRESS:
 7954 E LACEY BLVD
 ID1:
 KINGSCONA13

HANFORD CA ID2: KINGSCONAT.

Kings STATUS: 98 UPGRADE CERTIFIED

CONTACT: PHONE: SOURCE: KINGS COUNTY DPH

COUNTY OF KINGS UST LIST INFORMATION

According to the Kings County Environmental Health Department the following information is current as of 07/01/08

Status: 98 UPGRADE CERTIFIED

UST

SEARCH ID: 17 DIST/DIR: NON GC ELEVATION: MAP ID:

NAME: SHOP N GO 594 **REV:** 01/01/94

ADDRESS: 130 GRANGEVILLE ID1: TISID-STATE21871

HANFORD CA 93230 ID2: Kings STATUS: ACTIVE

Kings STATUS: ACTIVE CONTACT: PHONE:

SOURCE:

UST HISTORICAL DATA

This site was listed in the FIDS Zip Code List as a UST site. The Office of Hazardous Data Management produced the FIDS list. The FIDS list is an index of names and locations of sites recorded in various California State environmental agency databases. It is sorted by zip code and as an index, details regarding the sites were never included.

The UST information included in FIDS as provided by the Office of Hazardous Data Management was originally collected from the SWEEPS database. The SWEEPS database recorded Underground Storage Tanks and was maintained by the State Water Resources Control Board (SWRCB). That agency no longer maintains the SWEEPS database and last updated it in 1994. The last release of that 1994 database was in 1997.

Oversight of Underground Storage Tanks within California is now conducted by Certified Unified Program Agencies referred to as CUPA s. There are approximately 102 CUPA s and Local Oversight Programs (LOP s) in the State of California. Most are city or county government agencies. As of 1998, all sites or facilities with underground storage tanks were required by Federal mandate to obtain certification by designated UST oversight agencies (in this case, CUPA s) that the UST/s at their location were upgraded or removed in adherence with the 1998 RCRA standards.

Information from the FIDS/SWEEPS lists were included in this report search to help identify where underground storage tanks may have existed that were not recorded in CUPA databases or lists collected by us. This may occur if a tank was removed prior to development of recent CUPA UST lists or never registered with a CUPA.

Target Property: GRANGEVILLE BLVD JOB: 311660

HANFORD CA 93230

UST

SEARCH ID: 18 DIST/DIR: NON GC ELEVATION: MAP ID:

NAME: ULTRAMAR/BEACON STATION 228 REV: 01/01/94

ADDRESS: 629 GRANGEVILLE ID1: TISID-STATE21919

HANFORD CA 93230 ID2:

Kings STATUS: ACTIVE

CONTACT: PHONE:

SOURCE:

UST HISTORICAL DATA

This site was listed in the FIDS Zip Code List as a UST site. The Office of Hazardous Data Management produced the FIDS list. The FIDS list is an index of names and locations of sites recorded in various California State environmental agency databases. It is sorted by zip code and as an index, details regarding the sites were never included.

The UST information included in FIDS as provided by the Office of Hazardous Data Management was originally collected from the SWEEPS database. The SWEEPS database recorded Underground Storage Tanks and was maintained by the State Water Resources Control Board (SWRCB). That agency no longer maintains the SWEEPS database and last updated it in 1994. The last release of that 1994 database was in 1997.

Oversight of Underground Storage Tanks within California is now conducted by Certified Unified Program Agencies referred to as CUPA s. There are approximately 102 CUPAs and Local Oversight Programs (LOPs) in the State of California. Most are city or county government agencies. As of 1998, all sites or facilities with underground storage tanks were required by Federal mandate to obtain certification by designated UST oversight agencies (in this case, CUPAs) that the UST/s at their location were upgraded or removed in adherence with the 1998 RCRA standards.

Information from the FIDS/SWEEPS lists were included in this report search to help identify where underground storage tanks may have existed that were not recorded in CUPA databases or lists collected by us. This may occur if a tank was removed prior to development of recent CUPA UST lists or never registered with a CUPA.

Target Property: GRANGEVILLE BLVD JOB: 311660

HANFORD CA 93230

ERNS

SEARCH ID: 9 **DIST/DIR:** NON GC **ELEVATION:** MAP ID:

NAME: UNKNOWN REV: 8/11/93 NB 14TH AVE NORTH OF LACEY ADDRESS: ID1:

338279 HANFORD CA 93230 ID2:

STATUS: HIGHWAY RELATED Kings

CONTACT: PHONE: **SOURCE:**

SPILL INFORMATION

EPA

TIME OF SPILL: 1110 DATE OF SPILL: 8/11/1993

PRODUCT RELEASED (1): PESTICIDE

QUANTITY (1): **UNITS (1):** GAL

PRODUCT RELEASED (2):

QUANTITY (2): **UNITS (2):**

PRODUCT RELEASED (3):

QUANTITY (3): UNITS (3):

MEDIUM/MEDIA AFFECTED

AIR: NO GROUNDWATER: NO LAND: FIXED FACILITY: NO YES WATER: NO OTHER: NO

WATERBODY AFFECTED BY RELEASE:

CAUSE OF RELEASE

DUMPING: NO **EQUIPMENT FAILURE:** YES NATURAL PHENOMENON: NO **OPERATOR ERROR:** NO OTHER CAUSE: NO TRANSP. ACCIDENT: NO

UNKNOWN:

ACTIONS TAKEN: COUNTY TO CLEANUP

RELEASE DETECTION: COUNTY PERSONNEL SPILLED MATERIAL MISC. NOTES: Report referred to Dan Tecca of Bureau of Mining.

DISCHARGER INFORMATION

DISCHARGER ID: 338279 **DUN and BRADSTREET:**

TYPE OF DISCHARGER: UNKNOWN NAME OF DISCHARGER: UNKNOWN

ADDRESS:

Environmental FirstSearch Descriptions

NPL: *EPA* NATIONAL PRIORITY LIST - The National Priorities List is a list of the worst hazardous waste sites that have been identified by Superfund. Sites are only put on the list after they have been scored using the Hazard Ranking System (HRS), and have been subjected to public comment. Any site on the NPL is eligible for cleanup using Superfund Trust money.

A Superfund site is any land in the United States that has been contaminated by hazardous waste and identified by the Environmental Protection Agency (EPA) as a candidate for cleanup because it poses a risk to human health and/or the environment.

FINAL - Currently on the Final NPL

PROPOSED - Proposed for NPL

NPL DELISTED: *EPA* NATIONAL PRIORITY LIST Subset - Database of delisted NPL sites. The National Oil and Hazardous Substances Pollution Contingency Plan (NCP) establishes the criteria that the EPA uses to delete sites from the NPL. In accordance with 40 CFR 300.425.(e), sites may be deleted from the NPL where no further response is appropriate.

DELISTED - Deleted from the Final NPL

CERCLIS: *EPA* COMPREHENSIVE ENVIRONMENTAL RESPONSE COMPENSATION AND LIABILITY INFORMATION SYSTEM (CERCLIS)- CERCLIS is a database of potential and confirmed hazardous waste sites at which the EPA Superfund program has some involvement. It contains sites that are either proposed to be or are on the National Priorities List (NPL) as well as sites that are in the screening and assessment phase for possible inclusion on the NPL.

PART OF NPL- Site is part of NPL site

DELETED - Deleted from the Final NPL

FINAL - Currently on the Final NPL

NOT PROPOSED - Not on the NPL

NOT VALID - Not Valid Site or Incident

PROPOSED - Proposed for NPL

REMOVED - Removed from Proposed NPL

SCAN PLAN - Pre-proposal Site

WITHDRAWN - Withdrawn

NFRAP: *EPA* COMPREHENSIVE ENVIRONMENTAL RESPONSE COMPENSATION AND LIABILITY INFORMATION SYSTEM ARCHIVED SITES - database of Archive designated CERCLA sites that, to the best of EPA's knowledge, assessment has been completed and has determined no further steps will be taken to list this site on the National Priorities List (NPL). This decision does not necessarily mean that there is no hazard associated with a given site; it only means that, based upon available information, the location is not judged to be a potential NPL site.

NFRAP - No Further Remedial Action Plan

- P Site is part of NPL site
- D Deleted from the Final NPL
- F Currently on the Final NPL
- N Not on the NPL
- O Not Valid Site or Incident
- P Proposed for NPL
- R Removed from Proposed NPL
- S Pre-proposal Site
- W-Withdrawn

RCRA COR ACT: EPA RESOURCE CONSERVATION AND RECOVERY INFORMATION SYSTEM SITES - Database of hazardous waste information contained in the Resource Conservation and Recovery Act Information (RCRAInfo), a national program management and inventory system about hazardous waste handlers. In general, all generators, transporters, treaters, storers, and disposers of hazardous waste are required to provide information about their activities to state environmental agencies. These agencies, in turn pass on the information to regional and national EPA offices. This regulation is governed by the Resource Conservation and Recovery Act (RCRA), as amended by the Hazardous and Solid Waste Amendments of 1984.

RCRAInfo facilities that have reported violations and subject to corrective actions.

RCRA TSD: *EPA* RESOURCE CONSERVATION AND RECOVERY INFORMATION SYSTEM TREATMENT, STORAGE, and DISPOSAL FACILITIES. - Database of hazardous waste information contained in the Resource Conservation and Recovery Act Information (RCRAInfo), a national program management and inventory system about hazardous waste handlers. In general, all generators, transporters, treaters, storers, and disposers of hazardous waste are required to provide information about their activities to state environmental agencies. These agencies, in turn pass on the information to regional and national EPA offices. This regulation is governed by the Resource Conservation and Recovery Act (RCRA), as amended by the Hazardous and Solid Waste Amendments of 1984.

Facilities that treat, store, dispose, or incinerate hazardous waste.

RCRA GEN: *EPA/MA DEP/CT DEP* RESOURCE CONSERVATION AND RECOVERY INFORMATION SYSTEM GENERATORS - Database of hazardous waste information contained in the Resource Conservation and Recovery Act Information (RCRAInfo), a national program management and inventory system about hazardous waste handlers. In general, all generators, transporters, treaters, storers, and disposers of hazardous waste are required to provide information about their activities to state environmental agencies. These agencies, in turn pass on the information to regional and national EPA offices. This regulation is governed by the Resource Conservation and Recovery Act (RCRA), as amended by the Hazardous and Solid Waste Amendments of 1984.

Facilities that generate or transport hazardous waste or meet other RCRA requirements.

LGN - Large Quantity Generators

SGN - Small Quantity Generators

VGN – Conditionally Exempt Generator.

Included are RAATS (RCRA Administrative Action Tracking System) and CMEL (Compliance Monitoring & Enforcement List) facilities.

CONNECTICUT HAZARDOUS WASTE MANIFEST – Database of all shipments of hazardous waste within, into or from Connecticut. The data includes date of shipment, transporter and TSD info, and material shipped and quantity. This data is appended to the details of existing generator records.

MASSACHUSETTES HAZARDOUS WASTE GENERATOR – database of generators that are regulated under the MA DEP.

VQN-MA = generates less than 220 pounds or 27 gallons per month of hazardous waste or waste oil.

SQN-MA = generates 220 to 2,200 pounds or 27 to 270 gallons per month of waste oil.

LQG-MA = generates greater than 2,200 lbs of hazardous waste or waste oil per month.

RCRA NLR: EPA RESOURCE CONSERVATION AND RECOVERY INFORMATION SYSTEM SITES

- Database of hazardous waste information contained in the Resource Conservation and Recovery Act Information (RCRAInfo), a national program management and inventory system about hazardous waste handlers. In general, all generators, transporters, treaters, storers, and disposers of hazardous waste are required to provide information about their activities to state environmental agencies. These agencies, in turn pass on the information to regional and national EPA offices. This regulation is governed by the Resource Conservation and Recovery Act (RCRA), as amended by the Hazardous and Solid Waste Amendments of 1984.

Facilities not currently classified by the EPA but are still included in the RCRAInfo database. Reasons for non classification:

Failure to report in a timely matter.

No longer in business.

No longer in business at the listed address.

No longer generating hazardous waste materials in quantities which require reporting.

ERNS: *EPA/NRC* EMERGENCY RESPONSE NOTIFICATION SYSTEM (ERNS) - Database of incidents reported to the National Response Center. These incidents include chemical spills, accidents involving chemicals (such as fires or explosions), oil spills, transportation accidents that involve oil or chemicals, releases of radioactive materials, sightings of oil sheens on bodies of water, terrorist incidents involving chemicals, incidents where illegally dumped chemicals have been found, and drills intended to prepare responders to handle these kinds of incidents. Data since January 2001 has been received from the National Response System database as the EPA no longer maintains this data.

Tribal Lands: *DOI/BIA* INDIAN LANDS OF THE UNITED STATES - Database of areas with boundaries established by treaty, statute, and (or) executive or court order, recognized by the Federal Government as territory in which American Indian tribes have primary governmental authority. The Indian Lands of the United States map layer shows areas of 640 acres or more, administered by the Bureau of Indian Affairs. Included are

Federally-administered lands within a reservation which may or may not be considered part of the reservation. BUREAU OF INDIAN AFFIARS CONTACT - Regional contact information for the Bureau of Indian Affairs offices.

State/Tribal Sites: *CA EPA* SMBRPD / CAL SITES- The California Department of Toxic Substances Control (DTSC) has developed an electronic database system with information about sites that are known to be contaminated with hazardous substances as well as information on uncharacterized properties where further studies may reveal problems. The Site Mitigation and Brownfields Reuse Program Database (SMBRPD), also known as CalSites, is used primarily by DTSC's staff as an informational tool to evaluate and track activities at properties that may have been affected by the release of hazardous substances.

The SMBRPD displays information in six categories. The categories are:

- 1. CalSites Properties (CS)
- 2. School Property Evaluation Program Properties (SCH)
- 3. Voluntary Cleanup Program Properties (VCP)
- 4. Unconfirmed Properties Needing Further Evaluation (RFE)

Please Note: FirstSearch Reports list the above sites as DB Type (STATE).

- 5. Unconfirmed Properties Referred to Another Local or State Agency (REF)
- 6. Properties where a No Further Action Determination has been made (NFA)

Please Note: FirstSearch Reports list the above sites as DB Type (OTHER).

Each Category contains information on properties based upon the type of work taking place at the site. For example, the CalSites database is now one of the six categories within SMPBRD and contains only confirmed sites considered as posing the greatest threat to the public and/or the potential public school sites will be found within the School Property Evaluation Program, and those properties undergoing voluntary investigation and/or cleanup are in the Voluntary Cleanup Program.

CORTESE LIST-Pursuant to Government Code Section 65962.5, the Hazardous Waste and Substances Sites List has been compiled by Cal/EPA, Hazardous Materials Data Management Program. The CAL EPA Dept. of Toxic Substances Control compiles information from subsets of the following databases to make up the CORTESE list:

- 1. The Dept. of Toxic Substances Control; contaminated or potentially contaminated hazardous waste sites listed in the CAL Sites database. Formerly known as ASPIS are included (CALSITES formerly known as ASPIS).
- 2. The California State Water Resources Control Board; listing of Leaking Underground Storage Tanks are included (LTANK)
- 3. The California Integrated Waste Management Board; Sanitary Landfills which have evidence of groundwater contamination or known migration of hazardous materials (formerly WB-LF, now AB 3750).

Note: Track Info Services collects each of the above data sets individually and lists them separately in the following First Search categories in order to provide more current and comprehensive information: CALSITES: SPL, LTANK: LUST, WB-LF: SWL

State Spills 90: *CA EPA* SLIC REGIONS 1 - 9- The California Regional Water Quality Control Boards maintain report of sites that have records of spills, leaks, investigation, and cleanups.

State/Tribal SWL: *CA IWMB/SWRCB/COUNTY* SWIS SOLID WASTE INFORMATION SYSTEM-The California Integrated Waste Management Board maintains a database on solid waste facilities, operations, and disposal sites throughout the state of California. The types of facilities found in this database include landfills, transfer stations, material recovery facilities, composting sites, transformation facilities, waste tire sites, and closed disposal sites. For more information on individual sites call the number listed in the source field..

Please Note: This database contains poor site location information for many sites in the First Search reports; therefore, it may not be possible to locate or plot some sites in First Search reports.

WMUDS-The State Water Resources Control Board maintained the Waste Management Unit Database System (WMUDS). It is no longer updated. It tracked management units for several regulatory programs related to waste management and its potential impact on groundwater. Two of these programs (SWAT & TPCA) are no longer on-going regulatory programs as described below. Chapter 15 (SC15) is still an on-going regulatory program and information is updated periodically but not to the WMUDS database. The WMUDS System contains information from the following agency databases: Facility, Waste Management Unit (WMU), Waste Discharger System (WDS), SWAT, Chapter 15, TPCA, RCRA, Inspections, Violations, and Enforcement's.

Note: This database contains poor site location information for many sites in the First Search reports; therefore, it may not be possible to locate or plot some sites in First Search reports.

ORANGE COUNTY LANDFILLS LIST- A list maintained by the Orange County Health Department.

State/Tribal LUST: CA SWRCB/COUNTY LUSTIS- The State Water Resources Control Board maintains a

database of sites with confirmed or unconfirmed leaking underground storage tanks. Information for this database is collected from the states regional boards quarterly and integrated with this database.

SAN DIEGO COUNTY LEAKING TANKS- The San Diego County Department of Environmental Health maintains a database of sites with confirmed or unconfirmed leaking underground storage tanks within its HE17/58 database. For more information on a specific file call the HazMat Duty Specialist at phone number listed in the source information field.

State/Tribal UST/AST: *CA EPA/COUNTY/CITY* ABOVEGROUND STORAGE TANKS LISTING-The Above Ground Petroleum Storage Act became State Law effective January 1, 1990. In general, the law requires owners or operators of AST's with petroleum products to file a storage statement and pay a fee by July 1, 1990 and every two years thereafter, take specific action to prevent spills, and in certain instances implement a groundwater monitoring program. This law does not apply to that portion of a tank facility associated with the production oil and regulated by the State Division of Oil and Gas of the Dept. of Conservation.

SWEEPS / FIDS STATE REGISTERED UNDEGROUND STORAGE TANKS- Until 1994 the State Water Resources Control Board maintained a database of registered underground storage tanks statewide referred to as the SWEEPS System. The SWEEPS UST information was integrated with the CAL EPA's Facility Index System database (FIDS) which is a master index of information from numerous California agency environmental databases. That was last updated in 1994. Track Info Services included the UST information from the FIDS database in its First Search reports for historical purposes to help its clients identify where tanks may possibly have existed. For more information on specific sites from individual paper files archived at the State Water Resources Control Board call the number listed with the source information.

INDIAN LANDS UNDERGROUND STORAGE TANKS LIST- A listing of underground storage tanks currently on Indian Lands under federal jurisdiction. California Indian Land USTS are administered by US EPA Region 9.

CUPA DATABASES & SOURCES- Definition of a CUPA: A Certified Unified Program Agency (CUPA) is a local agency that has been certified by the CAL EPA to implement six state environmental programs within the local agency's jurisdiction. These can be a county, city, or JPA (Joint Powers Authority). This program was established under the amendments to the California Health and Safety Code made by SB 1082 in 1994.

A Participating Agency (PA) is a local agency that has been designated by the local CUPA to administer one or more Unified Programs within their jurisdiction on behalf of the CUPA. A Designated Agency (DA) is an agency that has not been certified by the CUPA but is the responsible local agency that would implement the six unified programs until they are certified.

Please Note: Track Info Services, LLC collects and maintains information regarding Underground Storage Tanks from majority of the CUPAS and Participating Agencies in the State of California. These agencies typically do not maintain nor release such information on a uniform or consistent schedule; therefor, currency of the data may vary. Please look at the details on a specific site with a UST record in the First Search Report to determine the actual currency date of the record as provided by the relevant agency. Numerous efforts are made on a regular basis to obtain updated records.

State/Tribal IC: *CA EPA* DEED-RESTRICTED SITES LISTING- The California EPA's Department of Toxic Substances Control Board maintains a list of deed-restricted sites, properties where the DTSC has placed limits or requirements on the future use of the property due to varying levels of cleanup possible, practical or necessary at the site.

State/Tribal VCP: *CA EPA* SMBRPD / CAL SITES- The California Department of Toxic Substances Control (DTSC) has developed an electronic database system with information about sites that are known to be contaminated with hazardous substances as well as information on uncharacterized properties where further studies may reveal problems. The Site Mitigation and Brownfields Reuse Program Database (SMBRPD), also known as CalSites, is used primarily by DTSC's staff as an informational tool to evaluate and track activities at properties that may have been affected by the release of hazardous substances. The Voluntary Cleanup Program (VCP) category contains only those properties undergoing voluntary investigation and/or cleanup and which are listed in the Voluntary Cleanup Program.

Please Note: FirstSearch Reports list the above sites as DB Type VC.

Floodplains: *FEMA* FLOODPLAINS – database of 100 year and 500 year flood zone boundaries for select counties in the United States

RADON: *NTIS* NATIONAL RADON DATABASE - EPA radon data from 1990-1991 national radon project collected for a variety of zip codes across the United States.

State Permits: *CA EPA/COUNTY* SAN DIEGO COUNTY HE17 PERMITS- The HE17/58 database tracks establishments issued permits and the status of their permits in relation to compliance with federal, state, and local regulations that the County oversees. It tracks if a site is a hazardous waste generator, TSD, gas station, has underground tanks, violations, or unauthorized releases. For more information on a specific file call the HazMat Duty Specialist at the phone number listed in the source information field.

SAN BERNARDINO COUNTY HAZARDOUS MATERIALS PERMITS- Handlers and Generators Permit Information Maintained by the Hazardous Materials Division.

DEPARTMENT OF TOXIC SUBSTANCES CONTROL HAZARDOUS WASTE MANIFEST INVENTORY-Records maintained by the CA DTSC of Hazardous Waste Manifests used to track and document the transport of hazardous waste from a generator's site to the site of its final disposition.

State Other: *US DOJ* NATIONAL CLANDESTINE LABORATORY REGISTER - Database of addresses of some locations where law enforcement agencies reported they found chemicals or other items that indicated the presence of either clandestine drug laboratories or dumpsites. In most cases, the source of the entries is not the U.S. Department of Justice ("the Department"), and the Department has not verified the entry and does not guarantee its accuracy. All sites that are included in this data set will have an id that starts with NCLR.

State Other: *CA EPA/COUNTY* SMBRPD / CAL SITES- The California Department of Toxic Substances Control (DTSC) has developed an electronic database system with information about sites that are known to be contaminated with hazardous substances as well as information on uncharacterized properties where further studies may reveal problems. The Site Mitigation and Brownfields Reuse Program Database (SMBRPD), also known as CalSites, is used primarily by DTSC's staff as an informational tool to evaluate and track activities at properties that may have been affected by the release of hazardous substances.

The SMBRPD displays information in six categories. The categories are:

- 1. CalSites Properties (CS)
- 2. School Property Evaluation Program Properties (SCH)
- 3. Voluntary Cleanup Program Properties (VCP)
- 4. Unconfirmed Properties Needing Further Evaluation (RFE)

Please Note: FirstSearch Reports list the above sites as DB Type (STATE).

- 5. Unconfirmed Properties Referred to Another Local or State Agency (REF)
- 6. Properties where a No Further Action Determination has been made (NFA)

Please Note: FirstSearch Reports list the above sites as DB Type (OTHER).

Each Category contains information on properties based upon the type of work taking place at the site. For example, the CalSites database is now one of the six categories within SMPBRD and contains only confirmed sites considered as posing the greatest threat to the public and/or the potential public school sites will be found within the School Property Evaluation Program, and those properties undergoing voluntary investigation and/or cleanup are in the Voluntary Cleanup Program. LA COUNTY SITE MITIGATION COMPLAINT CONTROL LOG- The County of Los Angeles Public Health Investigation Compliant Control Log.

ORANGE COUNTY INDUSTRIAL SITE CLEANUPS- List maintained by the Orange County Environmental Health Agency.

RIVERSIDE COUNTY WASTE GENERATORS-A list of facilities in Riverside County which generate hazardous waste.

SACRAMENTO COUNTY MASTER HAZMAT LIST-Master list of facilities within Sacramento County with potentially hazardous materials.

SACRAMENTO COUNTY TOXIC SITE CLEANUPS-A list of sites where unauthorized releases of potentially hazardous materials have occurred.

OIL & GAS WELLS: *DOC* Listing of completions, pluggings and permits. Data is obtained only from digital data provided by the California Department of Conservation.

FI Map Coverage: *PROPRIETARY* FIRE INSURANCE MAP AVAILABILITY - Database of historical fire insurance map availability.



NO MAPS AVAILABLE

04-23-10 311660 GRANGEVILLE BLVD HANFORD CA 93230

A search of FirstSearch Technology Corporation's proprietary database of historical fire insurance map availability confirmed that there are <u>NO MAPS AVAILABLE</u> for the Subject Location as shown above.

FirstSearch Technology Corporation's proprietary database of historical fire insurance map availability represents abstracted information from the Sanborn® Map Company obtained through online access to the U.S. Library of Congress via local libraries.

Copyright Policy & Disclaimer

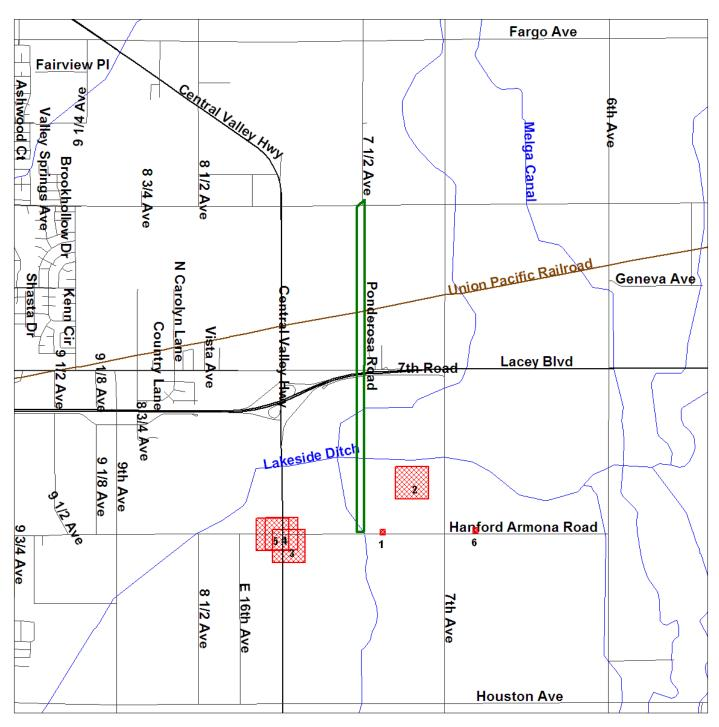
Certain Sanborn® Fire Insurance Maps are copyrighted material and may not be reproduced without the expressed permission of the Sanborn Map Company. FirstSearch Technology Corporation warrants that it will employ its best efforts to maintain and deliver its information in an efficient and timely manner. Customer acknowledges that it understands that FirstSearch Technology Corporation obtains the above information from sources FirstSearch Technology Corporation considers reliable. However, THE WARRANTIES EXPRESSED HEREIN ARE IN LIEU OF ALL OTHER WARRANTIES, either expressed or implied, including without limitation any implied warranty of merchantability or fitness or suitability for a particular purpose (whether or not FirstSearch Technology Corporation may know, have reason to know, or have been advised of such purpose), whether arising by law or by reason of industry custom or usage. ALL SUCH OTHER WARRANTIES ARE HEREBY EXPRESSLY DISCLAIMED.



1 Mile Radius from Area Single Map:



GRANGEVILLE BLVD, HANFORD CA 93230





Source: 2005 U.S. Census TIGER Files





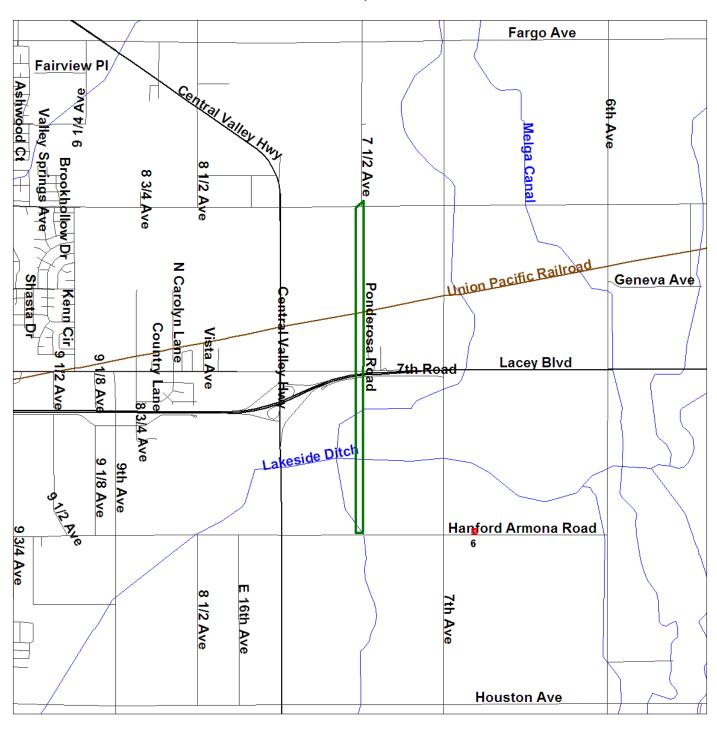




1 Mile Radius from Area ASTM Map: NPL, RCRACOR, STATE Sites



GRANGEVILLE BLVD, HANFORD CA 93230



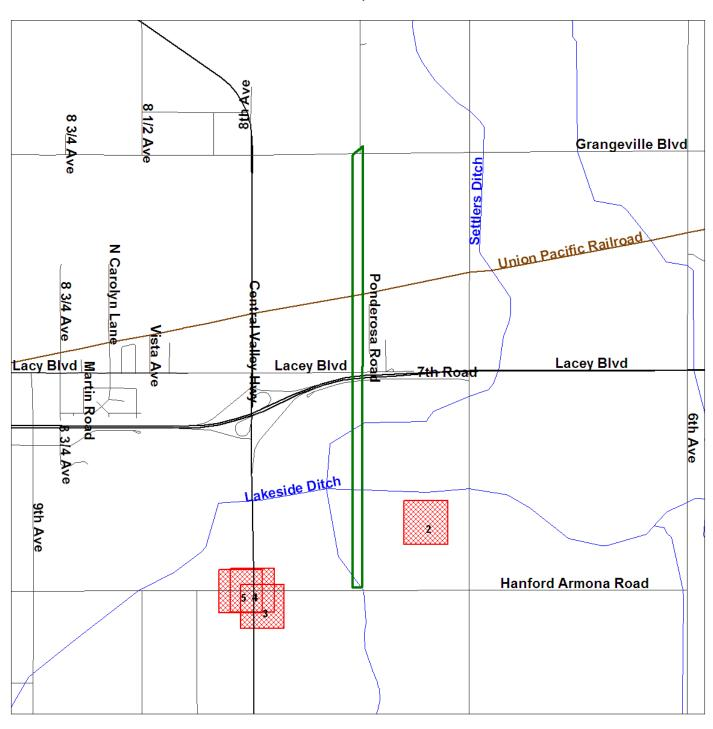
Source: 2005 U.S. Census TIGER Files			
Area Polygon			-
Identified Site, Multiple Sites, Receptor	×	\times	
NPL, DELNPL, Brownfield, Solid Waste Landfill (SWL), Hazardous Waste	\otimes		
Triballand			
Dailyanda			



.5 Mile Radius from Area
ASTM Map: CERCLIS, RCRATSD, LUST, SWL



GRANGEVILLE BLVD, HANFORD CA 93230

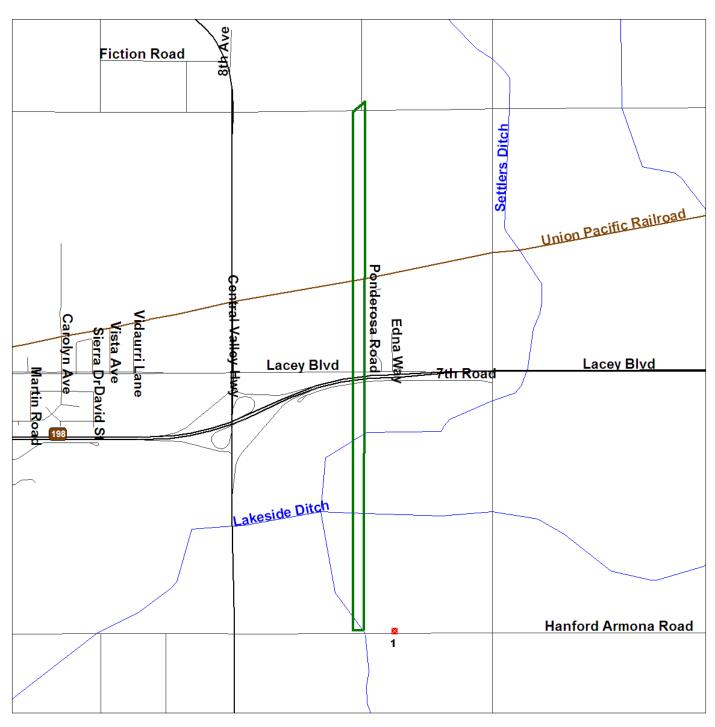




.25 Mile Radius from Area ASTM Map: RCRAGEN, ERNS, UST, FED IC/EC, METH LABS



GRANGEVILLE BLVD, HANFORD CA 93230



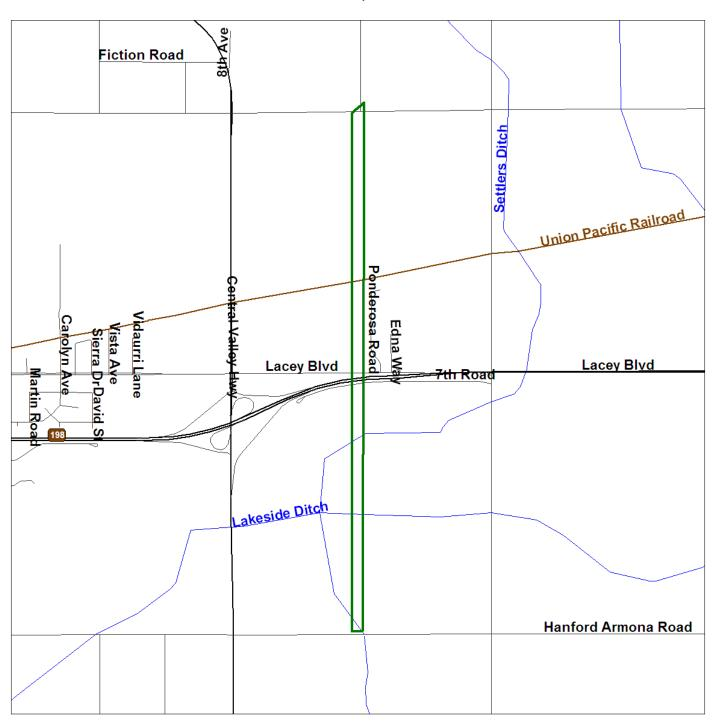
Source: 2005 U.S. Census TIGER Files			
Area Polygon			-
Identified Site, Multiple Sites, Receptor	\times	\times	
NPL, DELNPL, Brownfield, Solid Waste Landfill (SWL), Hazardous Waste	\otimes		
Triballand			
Pailroade			



.25 Mile Radius from Area Non-ASTM Map: No Sites Found



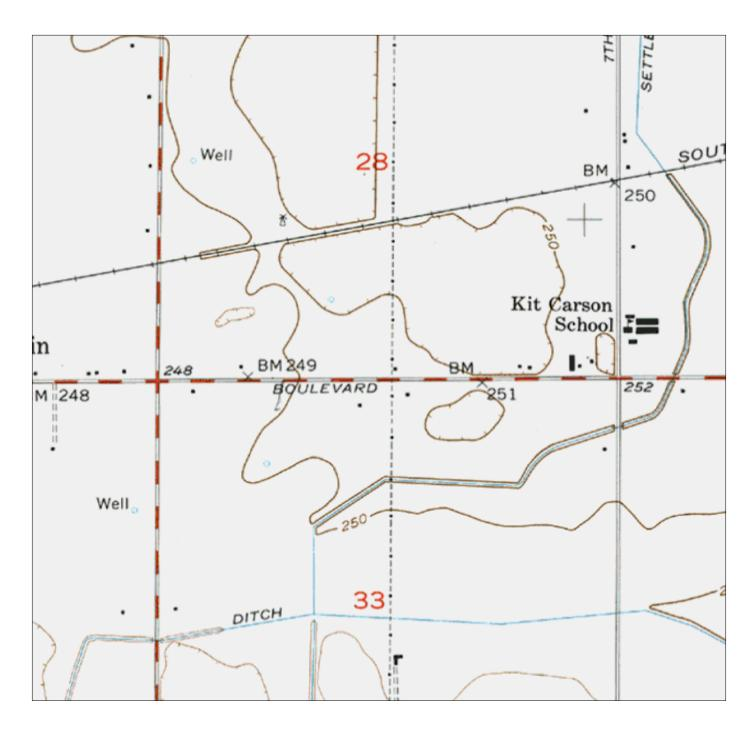
GRANGEVILLE BLVD, HANFORD CA 93230



Site Location Map

Topo: 0.75 Mile Radius from Area

GRANGEVILLE BLVD, HANFORD CA 93230



SOURCE: SCANNED USGS TOPOGRAPHIC QUADRANGLES SCANNED BY MAPTECH AND USGS DISTRIBUTED AUGUST, 2005.

Black Rings Represent 1/4 Mile Radii; Red Ring Represents 500 ft. Radius


1,980 2,970 3,960 495 990

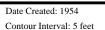


311660





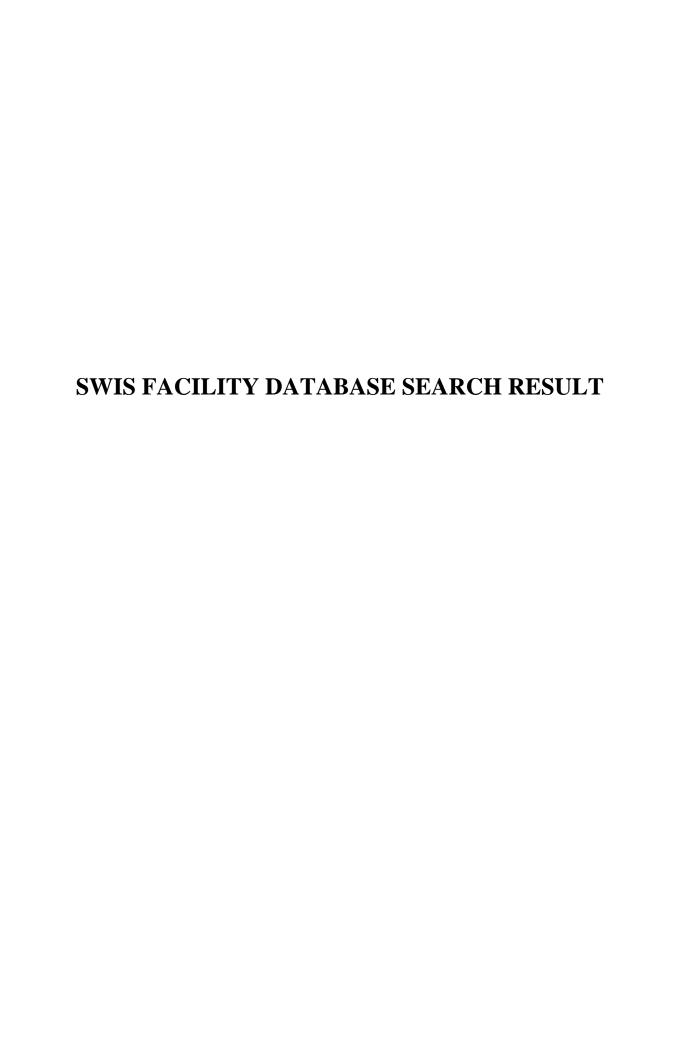




Date Revised: None Elevation: N/A

FIGURE NO. 1

JOB NO.





Facility/Site Summary Details: Hanford Sanitary Landfill (16-AA-0009)

For this facility, please contact Local Enforcement Agency (LEA) below

CalRecycle Contact: Frank Davies
Phone Number: (916) 341-6721

Search New Facility

Detail	Inspection	Enforcement	Maps	Documents
--------	------------	-------------	------	-----------

Identification:		Local Enforcement Agency (LEA):	
Location:	Hanford Sanitary Landfill Se Corner Hwy 43 & Hanford-Armona Rd	County of Kings County Health Department Environmental Health Services	
Latitude: Longitude: GIS Confidence:	Hanford, CA 93230 36.30907 -119.59573 GPS	330 Campus Dr Hanford, CA 93230 Phone: (559) 584-1411 Fax: (559) 584-6040	

US EPA FRS ID:

Operator/Business Owner:	Land Owner(s):
County Of Kings Waste Management Authori	County Of Kings Waste Management Authori
7803 Hanford-Armona Road	7803 Hanford-Armona Road
Hanford, CA 93230	Hanford, CA 93230
Phone: (559) 583-8829	Phone: (559) 583-8829
Fax:	Fax:

Surrounding Land Use:

Commercial, Industrial, Agricultural

Permit Details:

Current - Permit or EA Notification Issue Date: October 29 , 1996 Type: Full

Unit Specifications:

Data Dictionary

Unit: 01

Activity: Solid Waste Disposal Site Inspection Frequency: Semiannual

Classification: Solid Waste Disposal Site

Category: Disposal Regulatory Status: Permitted Operational Status: Closed

Operational Type: Financial Assurance Responsibilities



Facility/Site Inspection Listings: Hanford Sanitary Landfill (16-AA-0009)

For this facility, please contact Local Enforcement Agency (LEA) below

CalRecycle Contact: Frank Davies
Phone Number: (916) 341-6721

Search New Facility

Submit

Detail Inspection Enforcement Maps Documents

2009

County: Kings

Enforcement Agent: County of Kings

Operator/Business Owner: County Of Kings Waste Management Authori

Land Owner: County Of Kings Waste Management Authori

01 Solid Waste Disposal Site

Regulatory Status: Permitted Operational Status: Closed Inspection Frequency: Semiannual

Inspection Date	CalRecyle Received	Inspection Program	Regulation	Areas of Concern/Violations
12/09/2009	01/01/2010	LEA Periodic		
			No Violatio	ons or Areas of Concern reported
06/29/2009	07/07/2009	LEA Periodic		
			No Violatio	ons or Areas of Concern reported

Inspections Data Dictionary

Last updated: Data updated continuously.

Last updated: Data updated continuously.

Solid Waste Information System(SWIS), http://www.calrecycle.ca.gov/SWFacilities/Directory/

Skip Amerine, skip.amerine@calrecycle.ca.gov (916) 341-6322

Conditions of Use | Privacy Policy

©1995, 2010 California Department of Resources Recycling and Recovery (CalRecycle). All rights reserved.

Ceased Op Date: 12/31/1997 Closure Type: Estimated

> Agricultural, Asbestos, Construction/demolition, Industrial, Mixed municipal, Tires, Wood Waste Type:

waste, Other designated, Dead Animals

Top of Page Page: 1 of 1

Last updated: Data updated continuously.

Solid Waste Information System(SWIS), http://www.calrecycle.ca.gov/SWFacilities/Directory/Skip Amerine@calrecycle.ca.gov (916) 341-6322

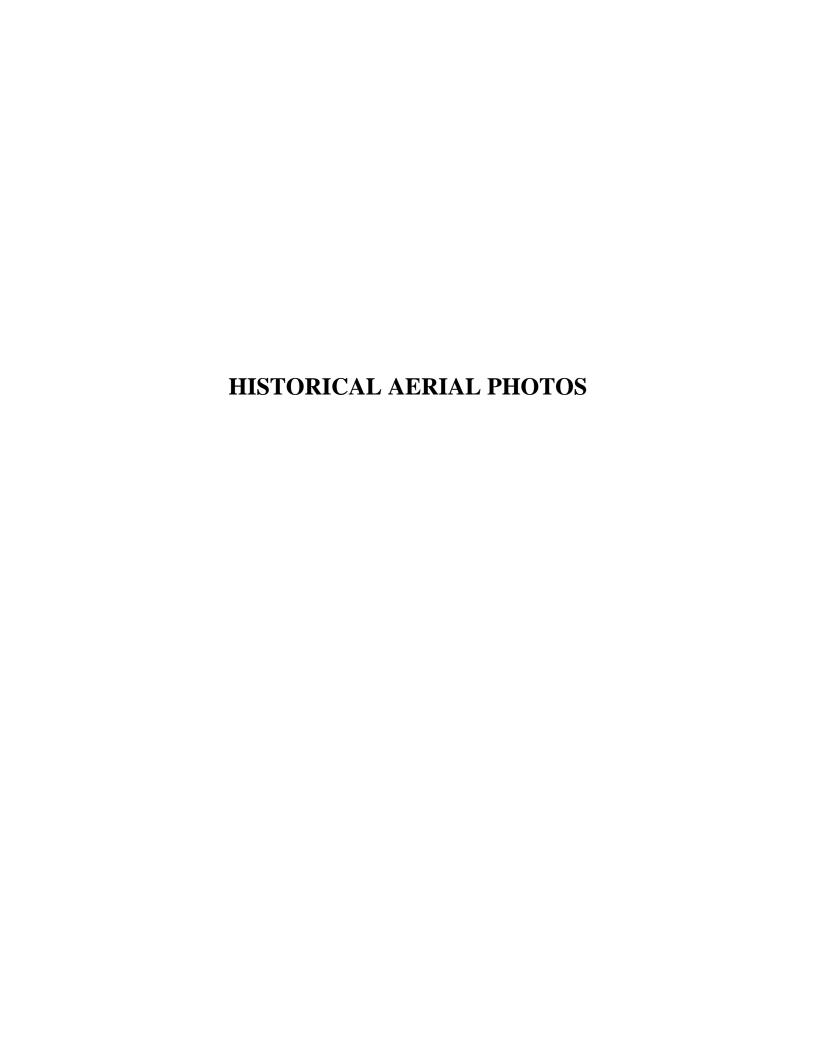
Conditions of Use | Privacy Policy

©1995, 2010 California Department of Resources Recycling and Recovery (CalRecycle). All rights reserved.

California Integrated Waste Management Board

Closed Disposal Site Inspection Report

(Rev 01/07)	≓ Blu	e or Blac	Ink Pen	Page <u>I</u> of <u>I</u>		
Enforcement Agency: Kings County Environmental H	Health So	ervice	es E	or Official CIWMB Use Only		
FACILITY FILE NUMBER (99-xx-9999)			CTION DATE (MM/DD/YYYY)	eceived Date U 5 1 1 15		
16-AA-009		1.2.	/09/2009	JAN 1 2010		
PROGRAM CODE (Select only one code) © LEA Periodic OCIWMB Closed Sites OCIWMB For	ocused Tir	ne In:	Inspection Time			
OLEA Focused OCIWMB Enforcement Agent OCIWMB F		ne Ou		Attachments On File (Not Scanned)		
Facility Name Hanford Landfill			Received By (Operator) Signa E-Mailed to Kings Waste	& Recycling Authority		
Facility Location 7815 Hanford-Armona Rd, Hanford, CA			Owner Signature (if present)			
Inspector Inspector Signate Lee Johnson	ne/		Also Present (Name)			
THE ABOVE FACILITY WAS INSPECTED FOR COMPLIANCE WITH APPLICABLE SECTION	S OF DIVISION	30 OF TH	E PUBLIC RESOURCES CODE (PRC), AND TITLE 14 AND T	TTLE 27 CALIFORNIA CODE OF REGULATIONS (CCR).		
THE STANDARDS BELOW ARE CONSIDERED IN COMPLIANCE	UNLESS OT	HERWI	SE MARKED WITH ONE OF THE FOLLOWING: V=	VIOLATION A=AREA OF CONCERN		
POSTCLOSURE	V	Α	DRAINAGE AND EROSION CONTROL	VA		
20750 - SITE MAINTENANCE	0		20820 - DRAINAGE/EROSION	00		
21180 - POSTCLOSURE MAINTENANCE		\bigcirc	21150 - DRAINAGE/EROSION CONTROL			
21190 - POSTCLOSURE LAND USE		\bigcirc	MONITORING AND CONTROL SYSTEMS			
GAS MONITORING AND CONTROL SYSTEMS			20790 - LEACHATE CONTROL			
20918 - EXEMPTIONS	0	\bigcirc	20830 - LITTER CONTROL	00		
20919 - GAS CONTROLS		\bigcirc	21160 - LF GAS CONTROL/LECHATE CONTACT			
20919.5 - EXPLOSIVE GAS CONTROL	0	\circ	SECURITY			
20921 - GAS MONITORING AND CONTROLS	0	\circ	20530 - SITE SECURITY			
20923 - MONITORING	0	0	21135 - SECURITY AT CLOSED SITES	1010		
20925 - PERIMETER MONITORING NETWORK	0	0	21137 - STRUCTURAL REMOVAL	1010		
20931 - STRUCTURE MONITORING	0	\bigcirc	RECORDS			
20932 - MONITORED PARAMETERS	0	0	21130 - EMERGENCY RESPONSE PLAN	00		
20933 - MONITORING FREQUENCY	0	0	21170 - RECORDING			
20934 - REPORTING	0	\overline{O}	21200 - CHANGE OF OWNERSHIP	00		
20937 - CONTROL	0	\overline{O}	CLOSURE PLANS			
GRADING/FINAL COVER			21880 - CERTIFICATION OF CLOSURE	1010		
20650 - GRADING OF FILL SURFACES	0	\bigcirc	21890 - REVISION OF APPROVED PLANS FOR	C/PC MAINTENANCE		
21140 - FINAL COVER	0	\bigcirc	OTHER			
21142 - FINAL GRADING	0	\bigcirc		00		
21145 - SLOPE STABILITY	0	\bigcirc		00		
				00		
Comments: (Note: for additional or continued comments use	the CIWM	B 03 c	r attach additional pages.)			
No violations or Areas of Concern were noted during today's routine inspection. Note. Top deck, roads, and side slopes all appeared in good condition. The LFG flare was not in operation during inspection.						
	_					






Historical Aerial Photo

Site: Grangeville Blvd, Hanford, CA 93230

Photo Year: 1989 NORTH





Job Number: 311660

Original Scale of Photo: 1:40,000

Approximate Scale of This Image: 1 in equals 1,125 ft



Historical Aerial Photo

Site: Grangeville Blvd, Hanford, CA 93230

Photo Year: 1989 SOUTH





Job Number: 311660

Original Scale of Photo: 1:40,000

Approximate Scale of This Image: 1 in equals 1,125 ft




Historical Aerial Photo

Site: Grangeville Blvd, Hanford, CA 93230

Photo Year: 1994 NORTH





Job Number: 311660

Original Scale of Photo: 1:40,000

Approximate Scale of This Image: 1 in equals 1,125 ft

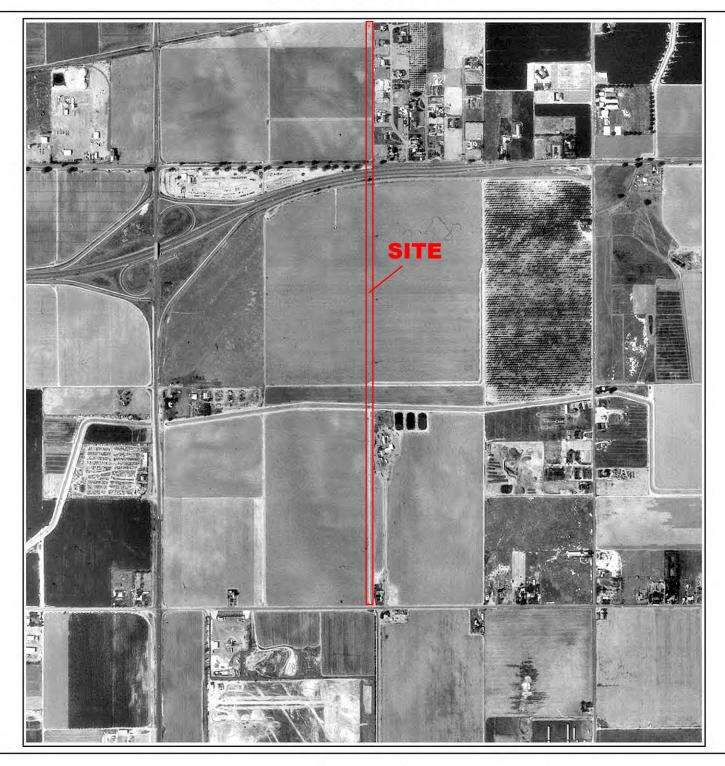


Historical Aerial Photo

Site: Grangeville Blvd, Hanford, CA 93230

Photo Year: 1994 SOUTH





Job Number: 311660

Original Scale of Photo: 1:40,000

Approximate Scale of This Image: 1 in equals 1,125 ft

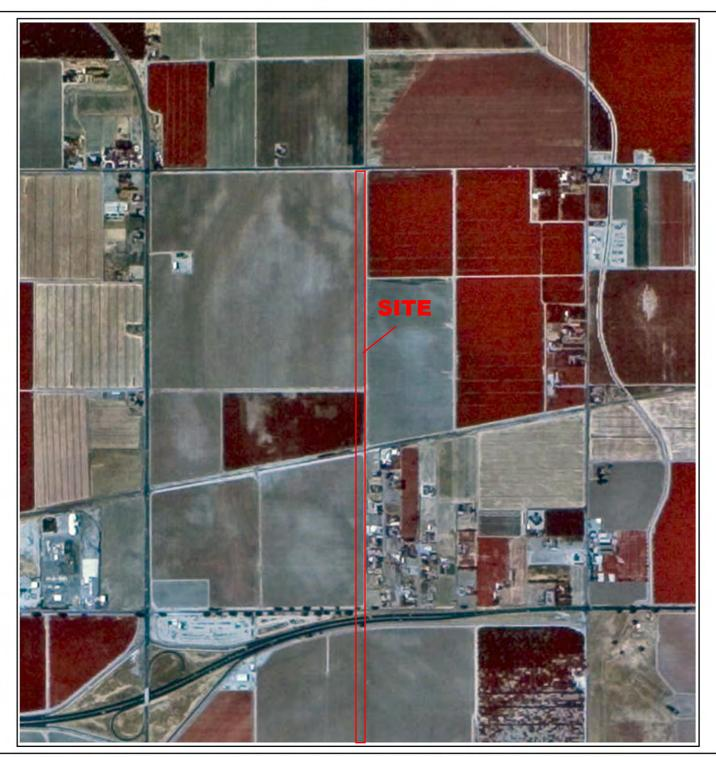


Historical Aerial Photo

Site: Grangeville Blvd, Hanford, CA 93230

Photo Year: 2002 NORTH





Job Number: 311660

Original Scale of Photo: 1:40,000

Approximate Scale of This Image: 1 in equals 1,125 ft



Historical Aerial Photo

Site: Grangeville Blvd, Hanford, CA 93230

Photo Year: 2002 SOUTH

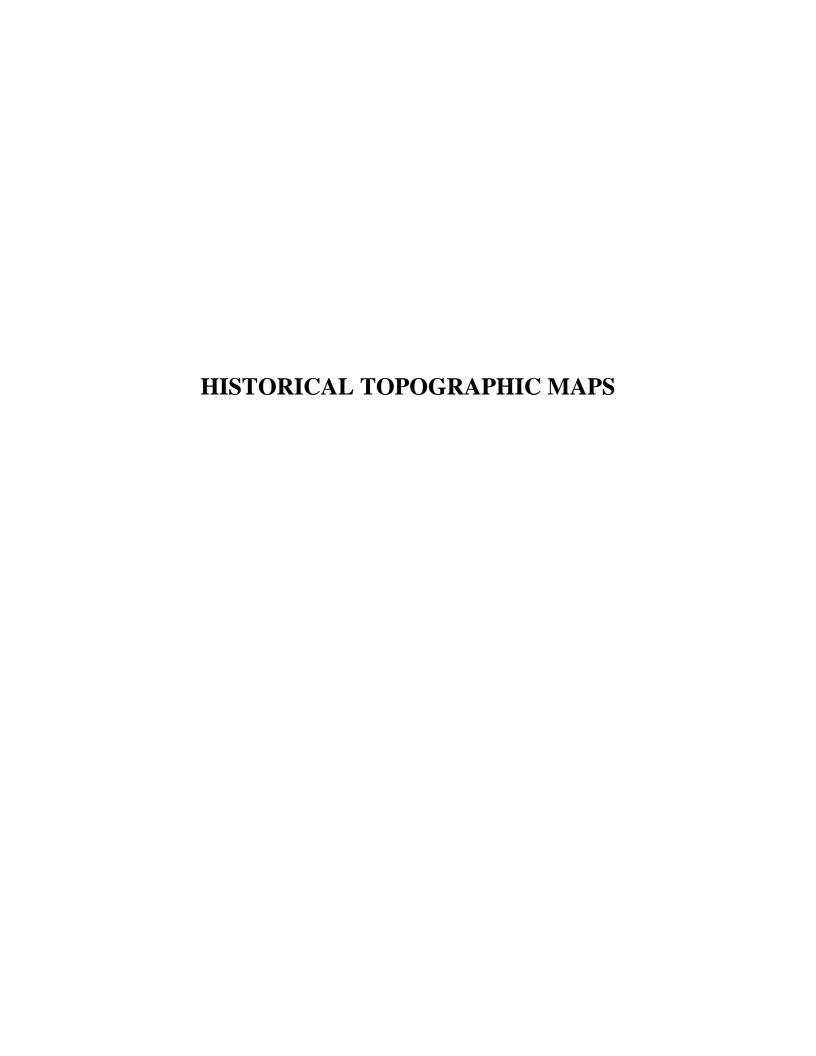




Job Number: 311660

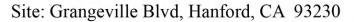
Original Scale of Photo: 1:40,000

Approximate Scale of This Image: 1 in equals 1,125 ft



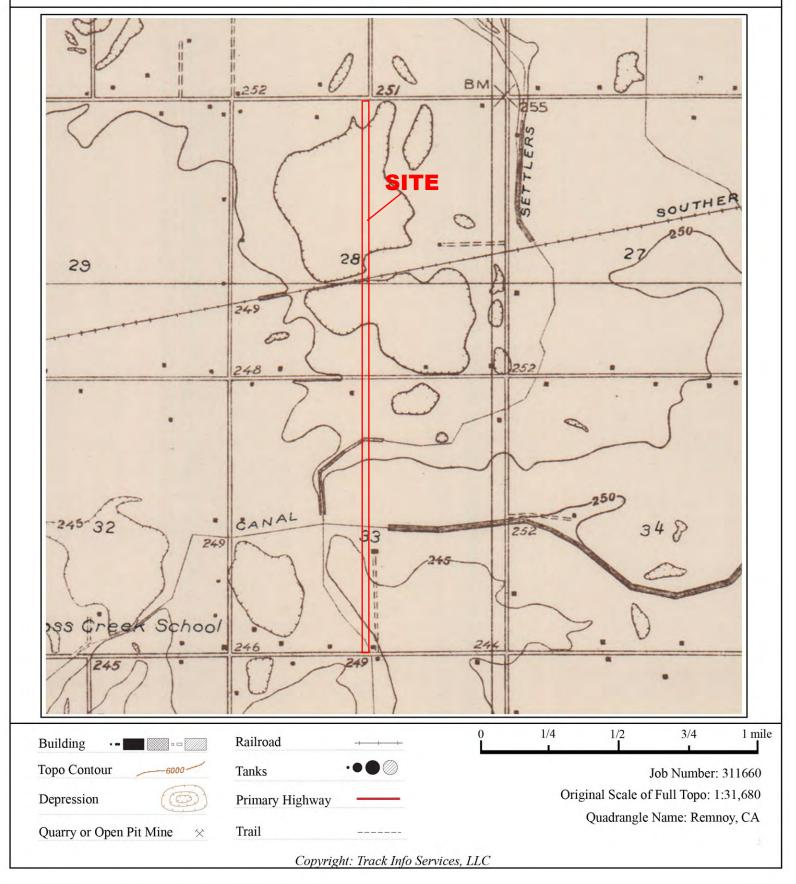
Track Info Services, LLC

Historical Topographic Map



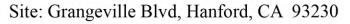
Quadrangle Year: 1924

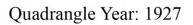




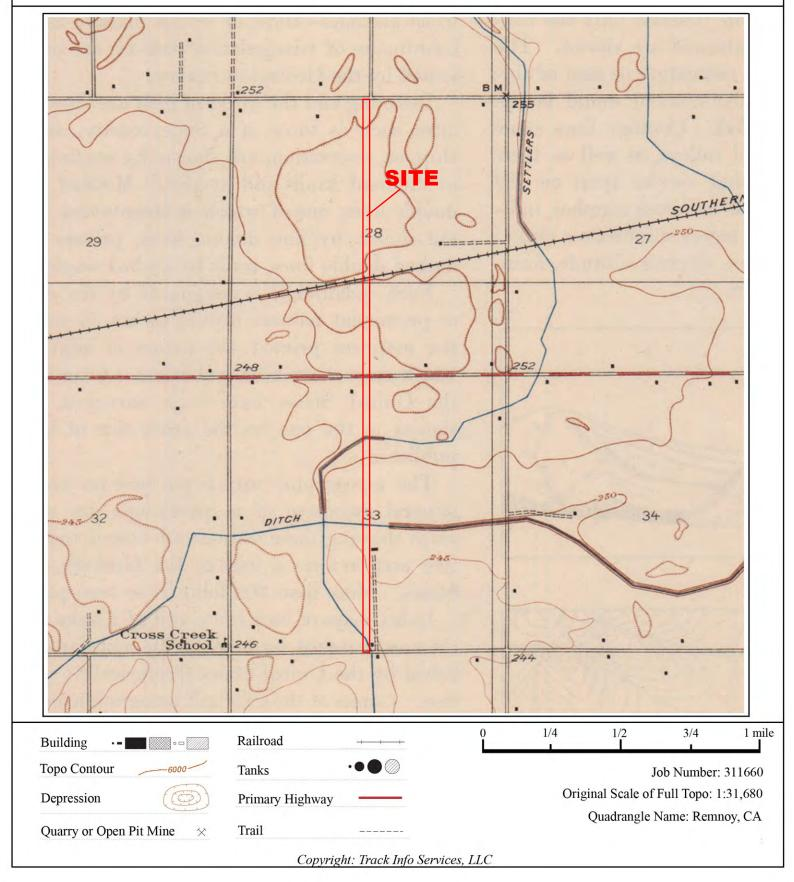
Track Info Services, LLC

Historical Topographic Map



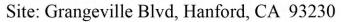


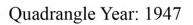




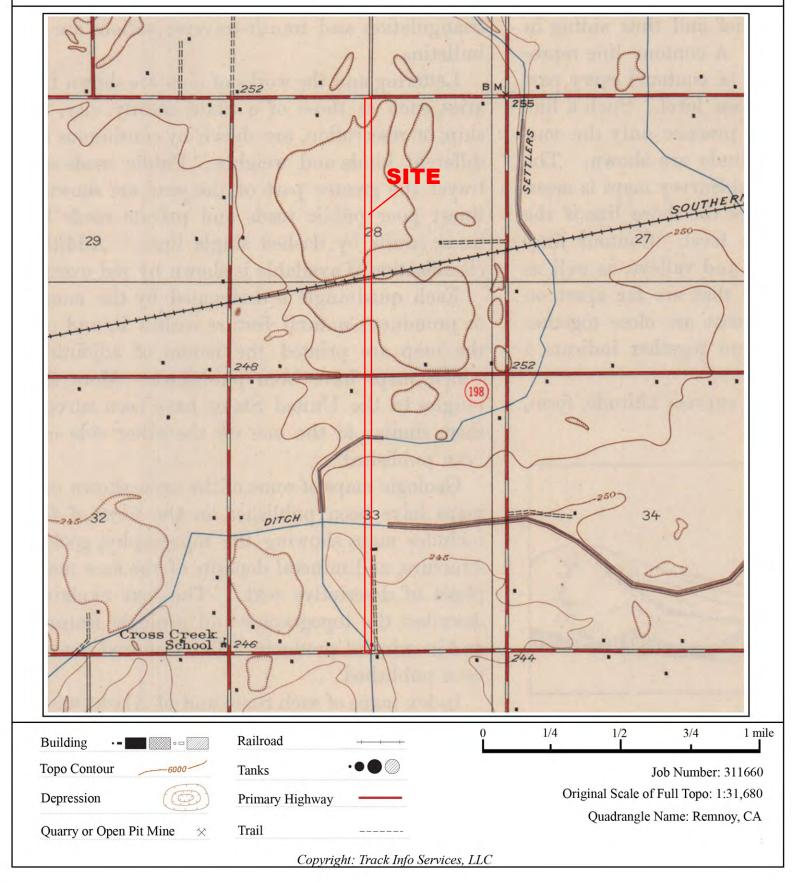
Track Info Services, LLC

Historical Topographic Map



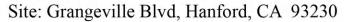


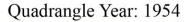




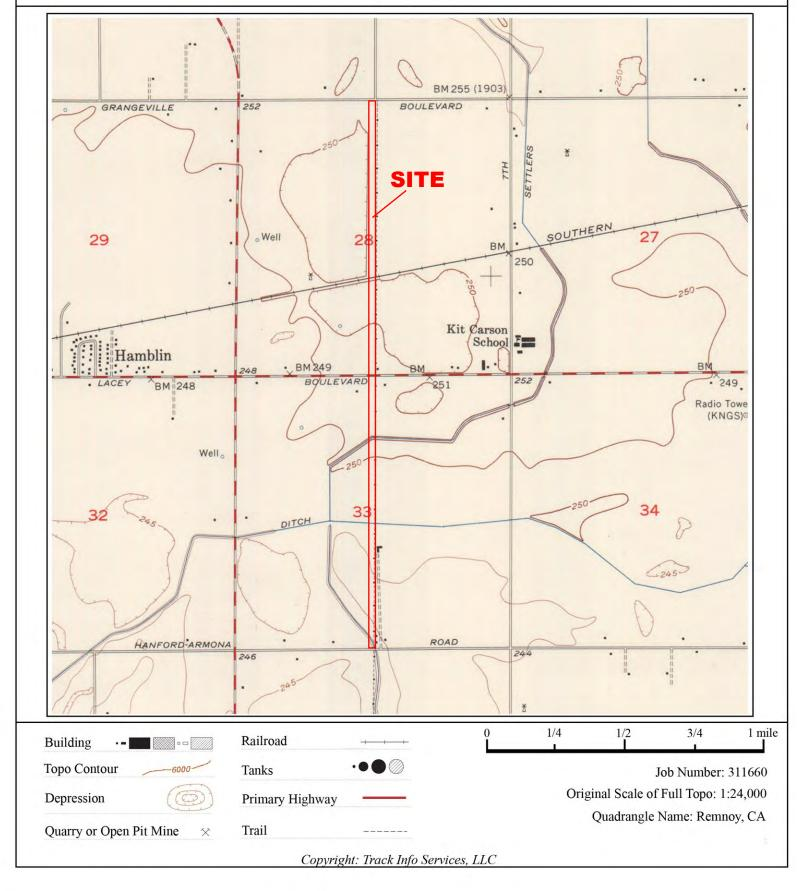
Track Info Services, LLC

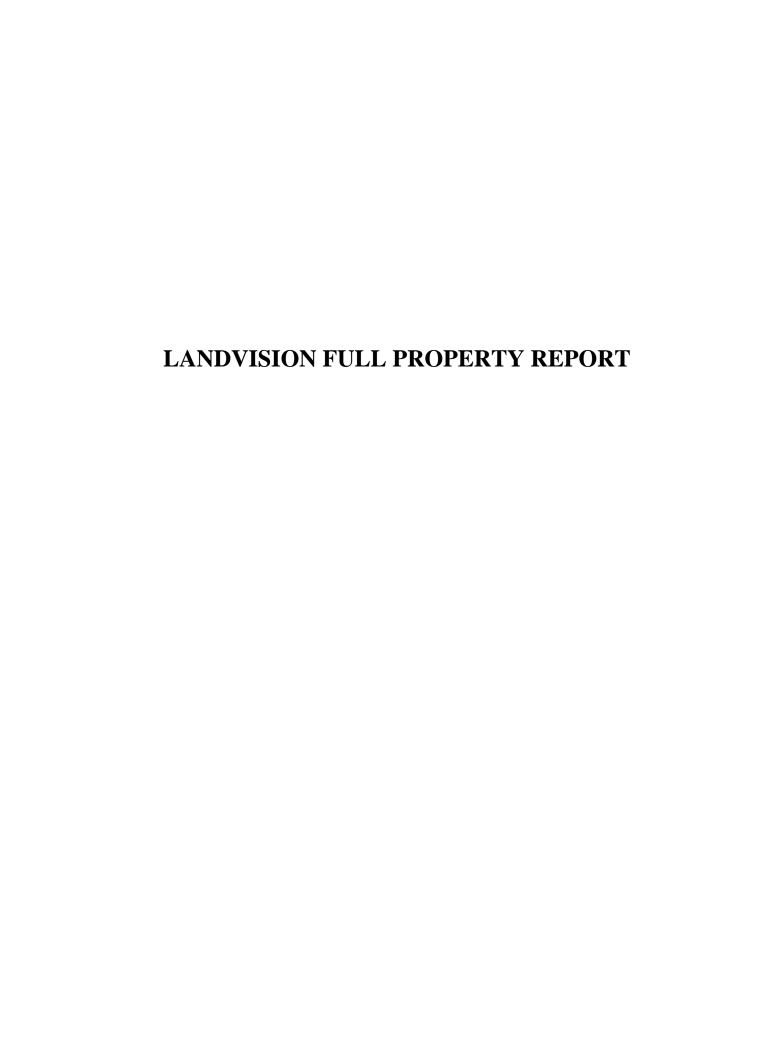
Historical Topographic Map













9181 8TH AVE, HANFORD CA, 93230-

Owner Information:	DIQUADDO FAMILY I	AND LLO			
Owner Name:	RICHARDS FAMILY LA				
Mailing Address:	39 SE 6TH ST, LAWTO				
Vesting Code:	COMPANY/CORPORA	TION/INCORPORATED		Phone Number:	
Location Information					
Legal Description:	SEC 28/18/22 NW 1/4 L	ESS C V H R/W			
County:	KINGS	FIPS Code:	06031	Census Trct/Blk:	0001003 / 3
APN:	014260001000	Alternative APN:	014260001000	Map Ref:	-
Twnshp-Rnge-Sect:		Legal Book/Page:	014-26 /	Tract No:	
Legal Lot:		Legal Block:			
Subdivison:					
Last Market Sale Info	ormation:				
Sale Date:	03/03/2009	Sale Price:		1 st Mtg Amount:	
Sale Doc No:	000003272	Price Per SqFt:		1 st Mtg Int Type:	
Transfer Doc No:	0000003273	Price Per Acre:		2 nd Mtg Amount:	
Multi/Split Sale:		1 st Mtg Doc No:		2 nd Mtg Int Type:	
Sale Type:		_			
Deed Type:	GRANT DEED/DEED C	F TRUST			
Title Company:					
_ender:					
Seller Name:	RICHARDS,HARRY				
Property Characteris	tics:				
Building Area:	uos.	Total Rooms:		Construction:	
_iving Area:		Bedrooms		Heat Type:	
Garage Area:		Baths:		Air Cond:	
Basement Area:		Fireplace:		Roof Type:	
Parking Type:		No of Stories:		Roof Material:	
Yr Built/Effective:	/	Quality:		Style:	
Pool Code:	,	Quality.		Otylo.	
Tax and Value Inform		A 1 V	0000	Est Madest Valu	
Assessed Value:	\$412,216	Assessed Year:	2009	Est Market Val:	
Land Value:	\$373,550	Property Tax:	\$4,299	Assessor Appd Val:	
Improvement Value:	\$38,666	Improvement %:	9.38		
Total Taxable Value:	\$412,216	Tax Exemption:			
Site Information:					
Assessor Acres:	157.48	Zoning:		Land Use:	511
Assessor Lot SqFt:	6,859,829	No of Buildings:		Land Use Desc:	FARMS
Assessor Lot W/D:	1	Res/Comm Units:		County Use Code:	
Calculated Acres:	151.6877	Sewer Type:			
Calculated Lot SqFt:	6,607,516	Water Type:			
	rd				
Not in Fault Zone Haza	iu				
Not in Fault Zone Haza In One Mile Industrial C					
	Commercial Zone				
In One Mile Industrial C	Commercial Zone ood Zone				



7581 LACEY BLVD, HANFORD CA, 93230-

Owner Information: Owner Name:	COELHO,GLORIA J L	IVING TRUST			
Mailing Address:	8881 HOUSTON AVE, HANFORD, CA, 93230- 9349				
Vesting Code:	LIVING TRUST		· ·	Phone Number:	
Location Information:					
Legal Description:		F NW 1/4 S OF HWY 198			
County:	KINGS	FIPS Code:	06031	Census Trct/Blk:	0012001 / 1
APN:	016070038000	Alternative APN:	016070038000	Map Ref:	-
Twnshp-Rnge-Sect:		Legal Book/Page:	016-07 /	Tract No:	
Legal Lot:		Legal Block:			
Subdivison:					
Last Market Sale Infor	mation:				
Sale Date:		Sale Price:		1 st Mtg Amount:	
Sale Doc No:		Price Per SqFt:		1 st Mtg Int Type:	
Transfer Doc No:	0000011048	Price Per Acre:		2 nd Mtg Amount:	
Multi/Split Sale:		1 st Mtg Doc No:		2 nd Mtg Int Type:	
Sale Type:					
Deed Type:					
Title Company:					
Lender:					
Seller Name:					
Property Characteristi	ics:				
Building Area:		Total Rooms:		Construction:	
Living Area:		Bedrooms		Heat Type:	
Garage Area:		Baths:		Air Cond:	
Basement Area:		Fireplace:		Roof Type:	
Parking Type:		No of Stories:		Roof Material:	
Yr Built/Effective:	/	Quality:		Style:	
Pool Code:					
Tax and Value Informa	ation:				
Assessed Value:	\$181,526	Assessed Year:	2009	Est Market Val:	
Land Value:	\$133,276	Property Tax:	\$1,893	Assessor Appd Val:	
Improvement Value:	\$48,250	Improvement %:	26.58		
Total Taxable Value:	\$181,526	Tax Exemption:			
Site Information:					
Assessor Acres:	69.67	Zoning:		Land Use:	511
Assessor Lot SqFt:	3,034,825	No of Buildings:		Land Use Desc:	FARMS
Assessor Lot W/D:	I	Res/Comm Units:		County Use Code:	
Calculated Acres:	70.636	Sewer Type:			
Calculated Lot SqFt:	3,076,904	Water Type:			
Not in Fault Zone Hazar	d				
In One Mile Industrial Co	ommercial Zone				
Not in 100yr. FEMA Floo	od Zone				
In Dam Inundation Haza	rd				



, HANFORD CA , 93230-

Owner Information: Owner Name:	BAKER RENDERING	CORP			
Mailing Address:	PO BOX 416, KERMAN, CA, 93630- 0416				
Vesting Code:	10 BOX 410, RERIBIAN, 0A, 33030-0410			Phone Number:	
Location Information:					
Legal Description:	SEC 33/18/22 N 50 A	C OF E 1/2 OF SW 1/4			
County:	KINGS	FIPS Code:	06031	Census Trct/Blk:	1
APN:	016070015000	Alternative APN:	016070015000	Map Ref:	-
Twnshp-Rnge-Sect:		Legal Book/Page:	016-07 /	Tract No:	
Legal Lot:		Legal Block:			
Subdivison:					
Last Market Sale Infor	mation:				
Sale Date:		Sale Price:		1 st Mtg Amount:	
Sale Doc No:		Price Per SqFt:		1 st Mtg Int Type:	
Transfer Doc No:		Price Per Acre:		2 nd Mtg Amount:	
Multi/Split Sale:		1 st Mtg Doc No:		2 nd Mtg Int Type:	
Sale Type:					
Deed Type:					
Title Company:					
Lender:					
Seller Name:					
Property Characterist	ics:				
Building Area:		Total Rooms:		Construction:	
Living Area:		Bedrooms		Heat Type:	
Garage Area:		Baths:		Air Cond:	
Basement Area:		Fireplace:		Roof Type:	
Parking Type:		No of Stories:		Roof Material:	
Yr Built/Effective:	1	Quality:		Style:	
Pool Code:					
Tax and Value Informa	ation:				
Assessed Value:	\$57,586	Assessed Year:	2009	Est Market Val:	
Land Value:	\$52,357	Property Tax:	\$601	Assessor Appd Val:	
Improvement Value:	\$5,229	Improvement %:	9.08		
Total Taxable Value:	\$57,586	Tax Exemption:			
Site Information:					
Assessor Acres:	50.0	Zoning:		Land Use:	511
Assessor Lot SqFt:	2,178,000	No of Buildings:		Land Use Desc:	FARMS
Assessor Lot W/D:	I	Res/Comm Units:		County Use Code:	
Calculated Acres:	49.3182	Sewer Type:			
Calculated Lot SqFt:	2,148,300	Water Type:			
Not in Fault Zone Hazar	d				
In One Mile Industrial Co	ommercial Zone				
Not in 100yr. FEMA Floo	d Zone				
In Dam Inundation Haza	rd				



7666 HANFORD ARMONA RD, HANFORD CA, 93230-

Owner Information:	DAVED DELIDER	CORR			
Owner Name:	BAKER RENDERING CORP				
Mailing Address:	PO BOX 416, KERM	AN, CA, 93630- 0416			
Vesting Code:				Phone Number:	
Location Information Legal Description:		C OF E 1/2 OF SW 1/4			
County:	KINGS	FIPS Code:	06031	Census Trct/Blk:	0010023 / 3
APN:	016070013000	Alternative APN:	016070013000	Map Ref:	-
Twnshp-Rnge-Sect:		Legal Book/Page:	016-07 /	Tract No:	
Legal Lot:		Legal Block:			
Subdivison:					
Last Market Sale Info	rmation:				
Sale Date:		Sale Price:		1 st Mtg Amount:	
Sale Doc No:		Price Per SqFt:		1 st Mtg Int Type:	
Transfer Doc No:		Price Per Acre:		2 nd Mtg Amount:	
Multi/Split Sale:		1 st Mtg Doc No:		2 nd Mtg Int Type:	
Sale Type:					
Deed Type:					
Title Company:					
Lender:					
Seller Name:					
Property Characteris	tics:				
Building Area:		Total Rooms:		Construction:	
Living Area:		Bedrooms		Heat Type:	
Garage Area:		Baths:		Air Cond:	
Basement Area:		Fireplace:		Roof Type:	
Parking Type:		No of Stories:		Roof Material:	
Yr Built/Effective:	1	Quality:		Style:	
Pool Code:					
Tax and Value Inform	ation:				
Assessed Value:	\$70,478	Assessed Year:	2009	Est Market Val:	
Land Value:	\$49,529	Property Tax:	\$735	Assessor Appd Val:	
Improvement Value:	\$20,949	Improvement %:	29.72		
Total Taxable Value:	\$70,478	Tax Exemption:			
Site Information:					
Assessor Acres:	30.0	Zoning:		Land Use:	511
Assessor Lot SqFt:	1,306,800	No of Buildings:		Land Use Desc:	FARMS
Assessor Lot W/D:	I	Res/Comm Units:		County Use Code:	
Calculated Acres:	28.5831	Sewer Type:			
Calculated Lot SqFt:	1,245,079	Water Type:			
Not in Fault Zone Haza	rd				
In One Mile Industrial C	ommercial Zone				
	od Zone				
Not in 100yr. FEMA Flo					
Not in 100yr. FEMA Flo In Dam Inundation Haz	ard				

ENVIROSTOR AND GEOTRACKER SEARCH RESULTS

Page 1 of 1 Envirostor

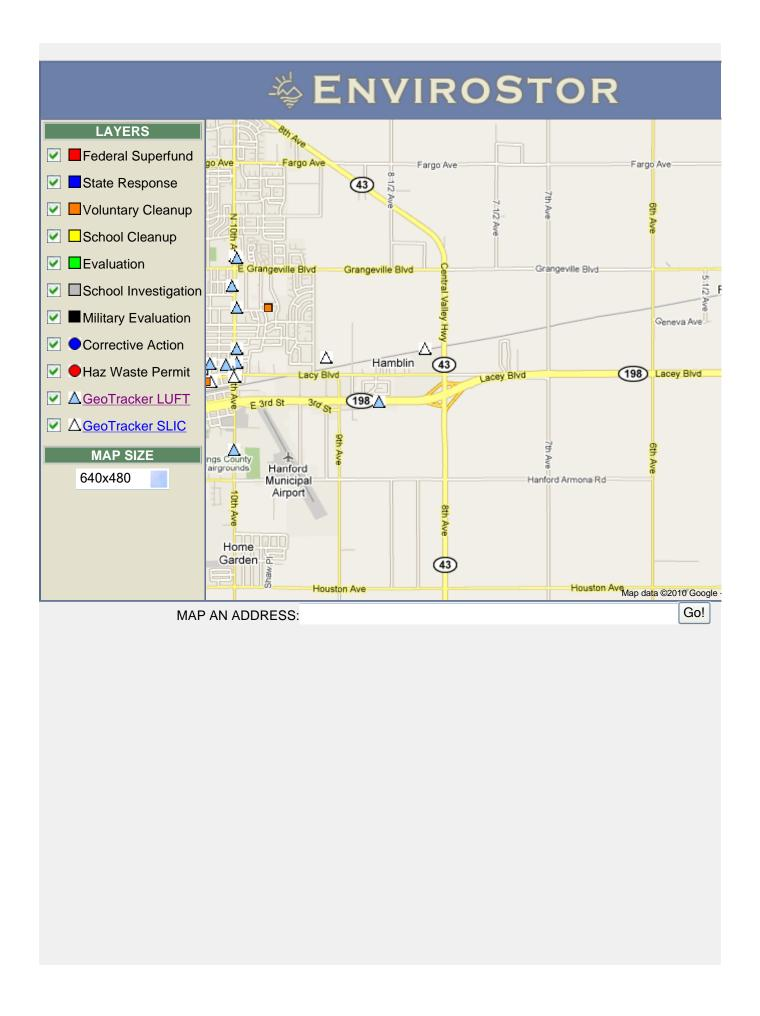


PROJECT	SEARCH RE	SULTS	CLEANUP	STATUS: All S	Statuses		GO	
CLEANUP SITES,	SEARCH CRITERIA: HANFORD, 93230, KINGS, FEDERAL SUPERFUND SITES (NPL), STATE RESPONSE SITES, VOLUNTARY CLEANUP SITES, SCHOOL CLEANUP SITES, PERMITTED - OPERATING SITES, POST-CLOSURE PERMITTED SITES, HISTORICAL NON-OPERATING SITES, CORRECTIVE ACTION SITES							
5 RECORDS FOU	ND		EXPORT TO	EXCEL		F	PAGE 1 OF 1	
	SITE / FACILITY NAME	SITE / FACILITY TYPE	CLEANUP STATUS	ADDRESS DESCRIPTION	CITY	ZIP	COUNTY	
[REPORT] [MAP]	CANADY 13TH AVENUE SITE	VOLUNTARY CLEANUP	NO FURTHER ACTION	9431 13TH AVENUE	HANFORD	93230	KINGS	
[REPORT] [MAP]	LEE RICHMOND JR. HIGH SCHOOL	VOLUNTARY CLEANUP	CERTIFIED - LAND USE RESTRICTIONS	1000 E FLORINDA ST	HANFORD	93230	KINGS	
[REPORT] [MAP]	LIQUID CHEMICAL	HAZ WASTE - UNDERGOING CLOSURE	ACTIVE	10585 INDUSTRIAL AVE	HANFORD	932309584	KINGS	
[REPORT] [MAP]	LIQUID CHEMICAL	CORRECTIVE ACTION	ACTIVE	10585 INDUSTRIAL AVE	HANFORD	932309584	KINGS	
[REPORT] [MAP]	SO CAL GAS/HANFORD MGP	VOLUNTARY CLEANUP	ACTIVE - LAND USE RESTRICTIONS	325 EAST 5TH STREET	HANFORD	93230	KINGS	

Conditions of Use | Privacy Policy

Copyright © 2007 Department of Toxic Substances Control 0.5625 seconds

EnviroStor Database Page 1 of 1





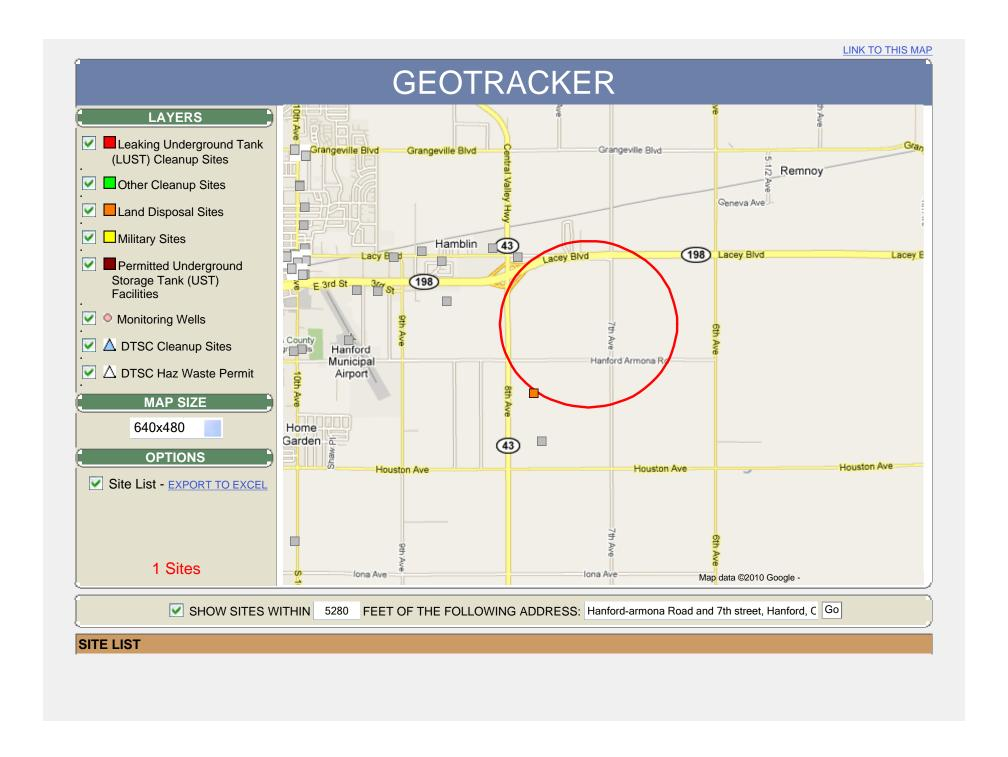
SOUZA'S ENTERPRISES, IN	C. (SLT5FR474401) - (<u>MAP)</u>
8148 E LACEY BLVD HANFORD, CA 93230-4872 KINGS COUNTY CLEANUP PROGRAM SITE	CLEANUP OVERSIGHT AGENCIES CENTRAL VALLEY RWQCB (REGION 5F) (LEAD) - CASE #: SLT5FR047 CASEWORKER: ANTHONY MEDRANO
Summary Cleanup Status History	Regulatory Activities Environmental Data (ESI) Site Maps / Documents
Community Involvement	
Regulatory Profile	
CLEANUP STATUS COMPLETED - CASE CLOSED	AS OF 5/7/1992
POTENTIAL CONTAMINANTS OF FERTILIZERS	DF CONCERN POTENTIAL MEDIA AFFECTED UNDER INVESTIGATION
FILE LOCATION	
Site History	
No site history available	

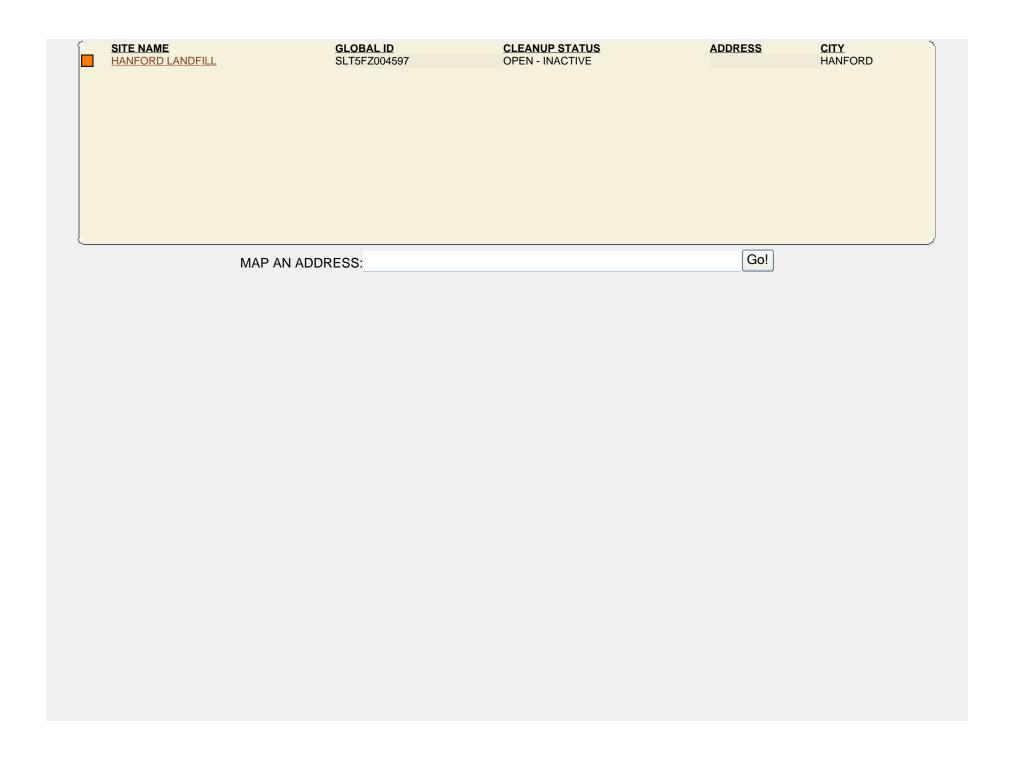
Copyright © 2008 State of California 0.078125 seconds

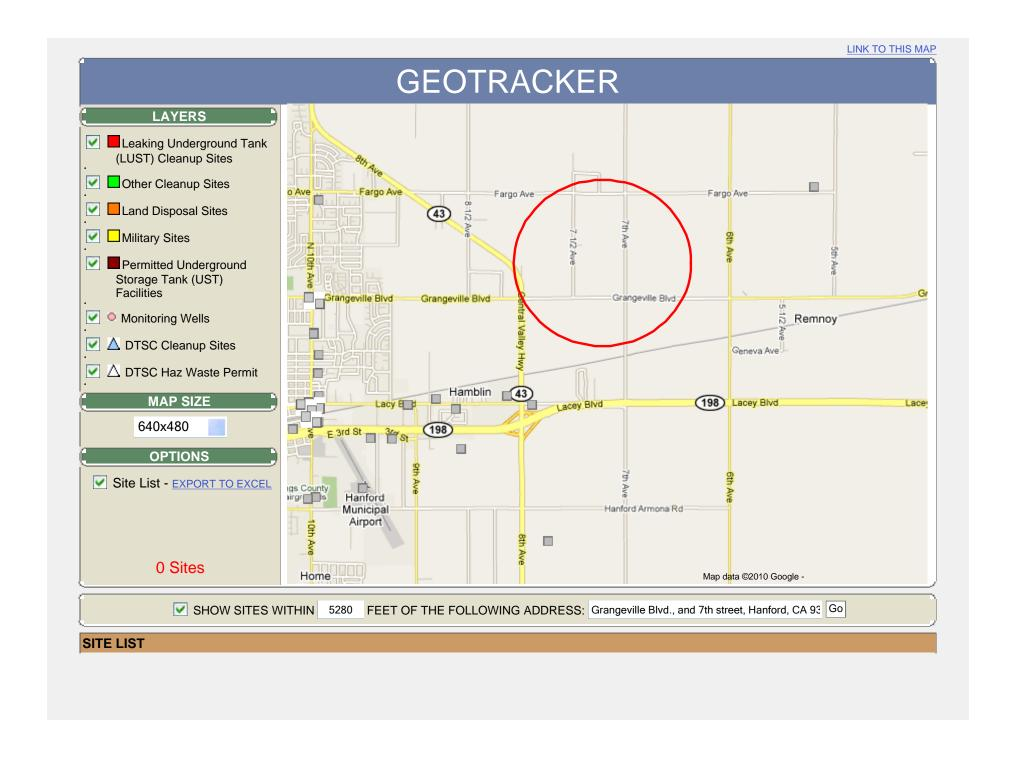


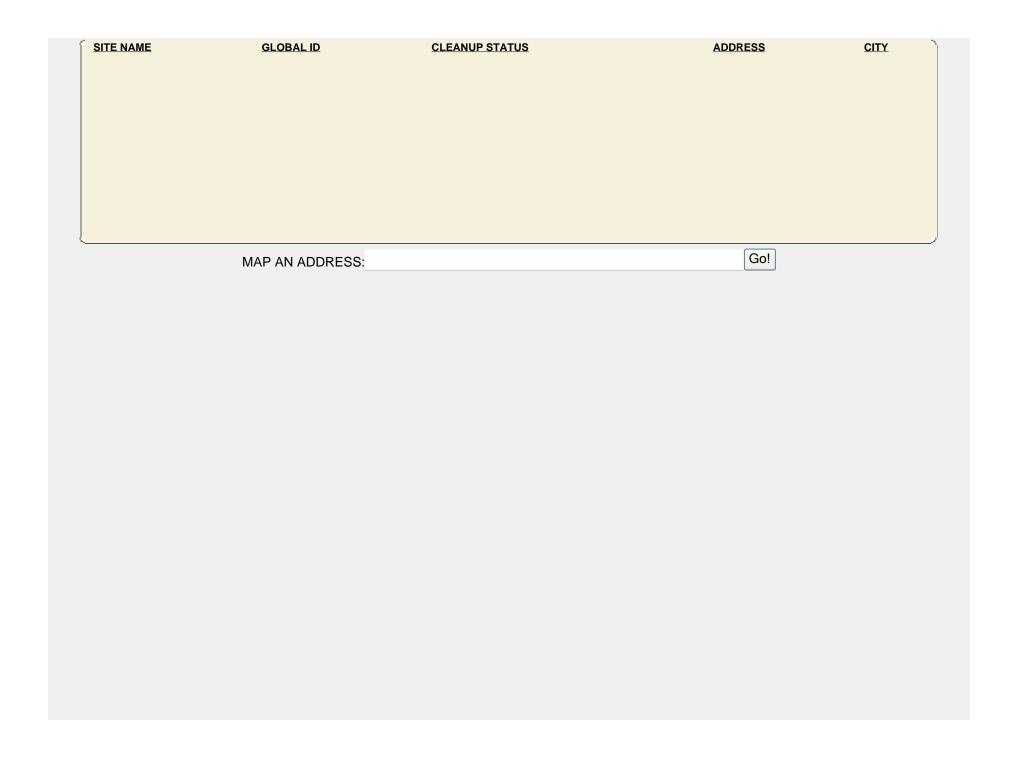
HANFORD MEAT PACKING (VACANT) (T060	3100074) - <u>(MAP)</u>
10431 8-3/4 AVE HANFORD, CA 93230 KINGS COUNTY LUST CLEANUP SITE	CLEANUP OVERSIGHT AGENCIES KINGS COUNTY (LEAD) CASEWORKER: TUCKER, LORETTA CENTRAL VALLEY RWQCB (REGION 5F) - CASE #: 5T16000075 CASEWORKER: JOHN WHITING
Summary Cleanup Status History Regulatory Activities	Environmental Data (ESI) Site Maps / Documents
Community Involvement	
Regulatory Profile	
CLEANUP STATUS COMPLETED - CASE CLOSED AS OF 12/1/1989	
POTENTIAL CONTAMINANTS OF CONCERN GASOLINE	POTENTIAL MEDIA AFFECTED SOIL
FILE LOCATION	
Site History	
No site history available	

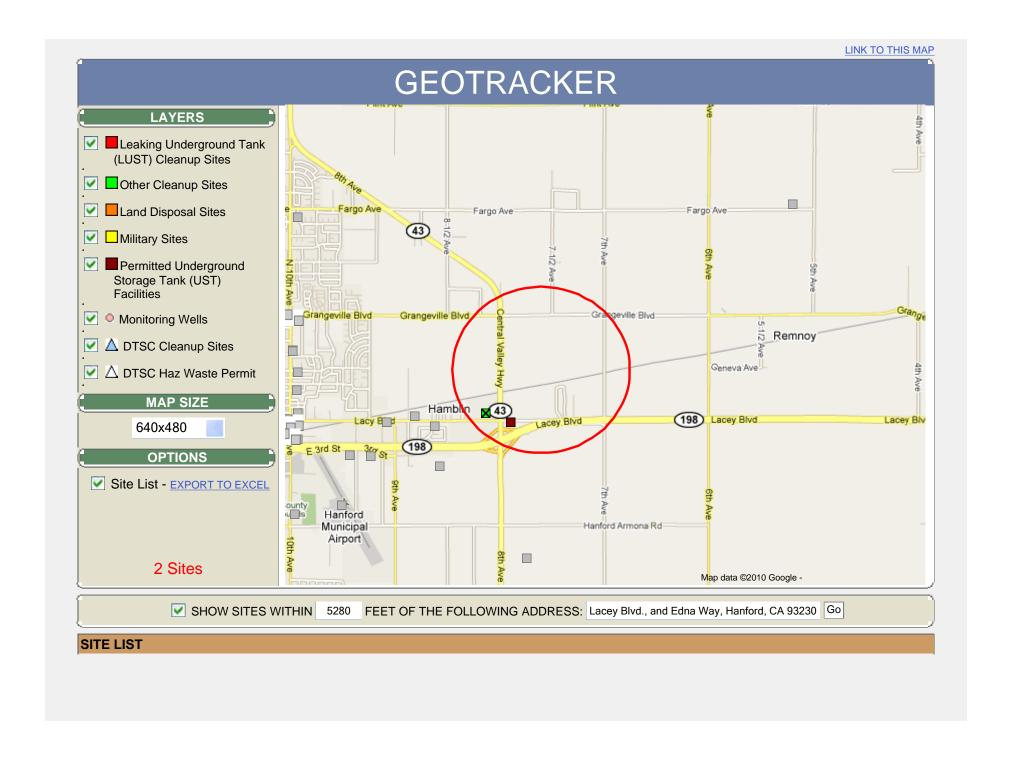
Copyright © 2008 State of California 0.078125 seconds

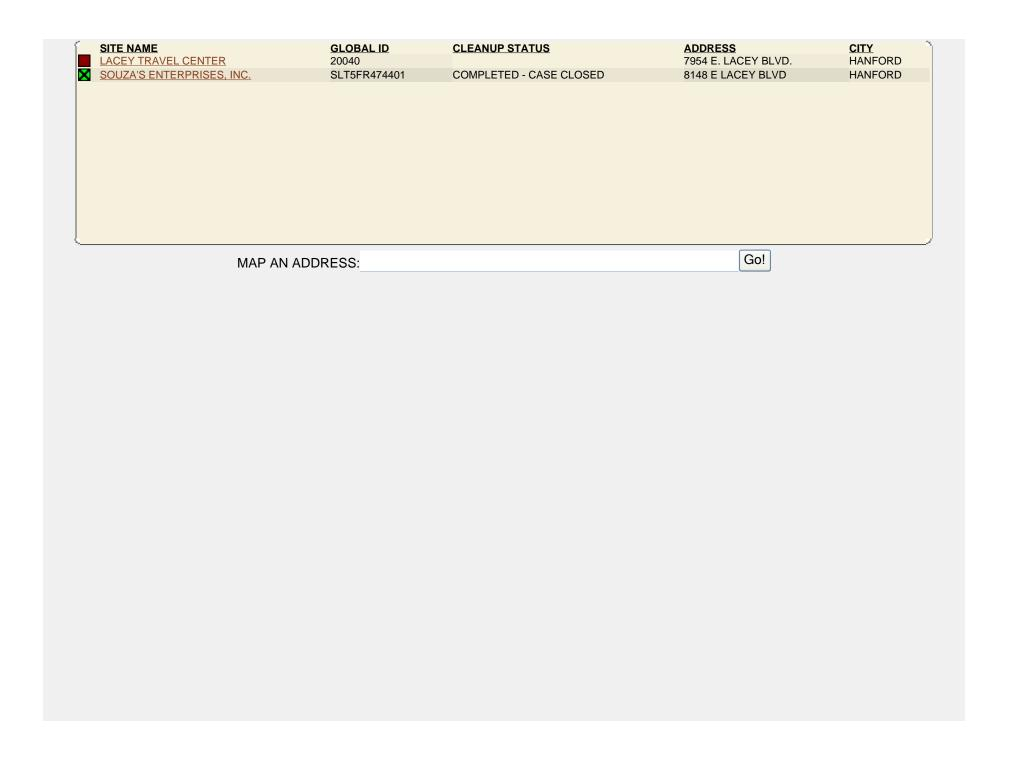













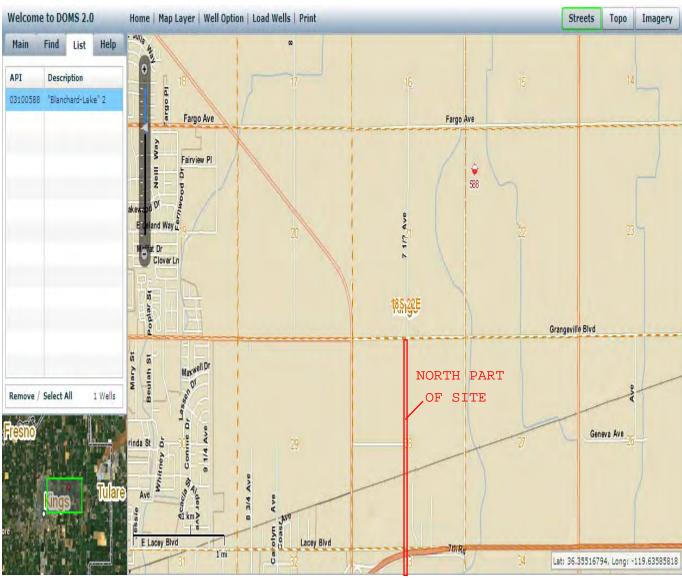


HANFORD LANDFILL	(SLT5FZ004597) - <u>(MAP)</u>
HANFORD, CA KINGS COUNTY LAND DISPOSAL SITE	CLEANUP OVERSIGHT AGENCIES CENTRAL VALLEY RWQCB (REGION 5F) (LEAD) - CASE #: SLT5FZ00 CASEWORKER: NICHOLAS SMAIRA
Summary Cleanup Statu Community Involvement	Is History Regulatory Activities Environmental Data (ESI) Site Maps / Documents
Regulatory Profile CLEANUP STATUS OPEN - INACTIVE AS O POTENTIAL CONTAMIN VOLATILE ORGANIC CO FILE LOCATION	NANTS OF CONCERN POTENTIAL MEDIA AFFECTED
Site History No site history available Cleanup Status History DATE STATE 4/20/2010 Oper	US n - Inactive
Regulatory Activities ACTION TYPE LEAK ACTION	ACTION DATE ACTION 1/2/1965 Leak Reported
PUBLIC PARTICIPATIO CATEGORY CATEGORY 1 - INFO COMMUNITY INVOLVEI NO COMMUNITY INVOLVE	

Copyright © 2008 State of California 0.015625 seconds

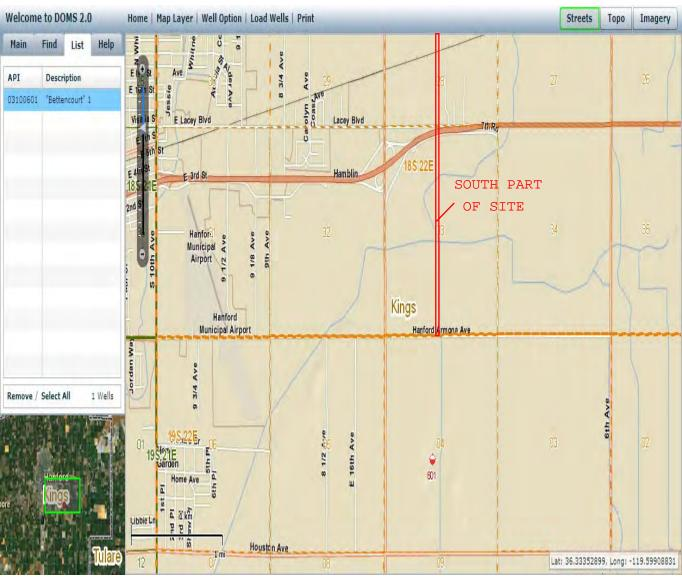


State of California Department of Conservation



Conditions of Use | Privacy Policy Copyright © 2009 State of California

State of California Department of Conservation



Conditions of Use | Privacy Policy Copyright © 2009 State of California

REGIONAL WILDCAT MAP

SHOWING WELLS NOT ON DIVISION FIELD MAPS

State of California - Department of Conservation

Division of Oil, Gas, and Geothermal Resources

NOTE: Wells with directional surveys on file with the division are indicated with a short line under the well symbol.

Current well status should be confirmed at the appropriate division office.

The Department of Conservation makes no warranties as to the suitability of this product for any particular purpose.


LEGEND

\bigcirc	Dril	ling

- Drilling idle
- Plugged and abandoned dry hole
- Completed oil
- ldle oil
- Plugged and abandoned oil
- Completed gas
- 🗼 Idle gas

- Plugged and abandoned gas

- ⊢ Idle observation
- Completed gas injection



Buried idle

- Abandoned conductor
- Gas injection
- Gas open to oil zone
- Plugged & abandoned oil & gas
- Gas storage
- Observation
- ★ Gas converted to gas storage
- ★ Abandoned oil converted to water disposal
- Oil converted to air storage
- Plugged and abandoned waterflood
- Plugged and abandoned oil to waterflood
- Idle dual completion producing oil and disposal



Note: The above wellsymbols represent a general set of symbols used by DOGGR. Not every symbol will appear on a given map.

