

Garcia and Associates 2601 Mission Street, Suite 600 San Francisco, CA 94110 Phone: (415) 642-8969 Fax: (415) 642-8967

To:	Molly Sandomire
From:	Eric Jepsen
Date:	September 8, 2015
RE:	Fulton-Fitch Mountain Raptor Survey

Garcia and Associates (GANDA) was contracted to conduct raptor surveys along the Fulton-Fitch Mountain power line in Sonoma County, California. This survey was conducted to establish a baseline understanding of raptor nesting and activity within the power line corridor to inform the project's planning process, for which work is expected to commence in 2017.

Methods

Surveys were conducted by GANDA biologists Eric Jepsen and Brittney Wendell over five days during the nesting season. Surveys focused on the 8.5-mile-long power line, 1.5-mile 230-kV transmission line, staging areas, and access roads to the line and poles. The survey area included the lines, access roads, staging areas, and, where possible, an area extending up to 500 feet from these features. Observations for golden eagles were noted up to 1 mile from these features, reflecting agency requirements for management of this species. During surveys, all active and inactive raptor nests were mapped. For each nest location, we recorded the species present, the stage of nesting (nest building, incubation, fledging etc.), the type of nest (e.g. stick nest, cavity nest) and the structure supporting the nest (e.g. tree, pole, cell tower, bridge). We also recorded all observations of raptors, as well as any territorial behaviors that might indicate nesting activity (e.g. copulation, undulating flight patterns). In most cases, these observations were recorded, with the location of the individual approximately indicating the area of activity within a territory. In addition to raptors, surveys were used to identify nesting bird hotspots (i.e. areas where nesting bird activity was observed or is likely to occur). For these areas, we noted the species observed and/or the species likely to be present during the nesting season. Surveys were conducted from March through May 2015.

Results

Several common raptor species were observed throughout the survey area; however, few active nests were observed. Most raptor observations were of individuals soaring overhead, displaying over a territory, or calling at a distance and from within forested areas. All observations are presented in Table 1 and in the attached map set. Species observed include Cooper's hawk (*Accipiter cooperii*), golden eagle (*Aquila chrysaetus*), red-shouldered hawk (*Buteo lineatus*),

red-tailed hawk (*Buteo jamaicensis*) and white-tailed kite (*Elanus leucurus*). A single barn owl (*Tyto alba*) nesting box was observed; however, its occupancy status was unknown. Common raven (*Corvus corax*) is the only non-raptor species, for which nesting behavior was observed. Three unoccupied nests of unknown species were observed within the survey area.

<u>Barn owl</u>

A nest box was positioned adjacent to a vineyard, approximately 380 feet west of pole 0/2, on the northwest side of the survey area. Nest boxes are often installed adjacent to vineyards as part of integrated pest management strategies. The occupancy status of the observed nest box is unknown. The barn owl is a common and widespread, year-round resident throughout Sonoma County (Burridge 1995), with confirmed nesting occurring from April through August. However, the barn owl may nest outside of this breeding window.

Cooper's hawk

A single Cooper's hawk nest was observed within the riparian corridor immediately south off Brooks Road and west of the power line. The Cooper's hawk is a fairly common woodland and riparian species, often nesting within dense mixed forest and along creeks (Burridge 1995). Located just below the upper canopy, in a coast live oak (*Quercus* agrifolia) approximately 160 feet west of the power line, this observed Cooper's hawk nest fit the profile for Cooper's hawks nesting in Sonoma County. Cooper's hawks initiate courtship and nest building by February, begin incubation in March and generally fledge young between May and July. Given the abundance of woodland habitat bisected by multiple riparian areas, Cooper's hawk may nest in other parts of the survey area.

Golden eagle

One golden eagle territory was observed within the survey area. This territory covered much of the northwestern third of the power line, with an activity center and several potential nest trees located near the ridge line, approximately 0.33 mile northeast of the line, between poles 7/2 and 8/4. While eagle observations were centered on this activity center, low-flying, hunting and soaring eagles were regularly observed directly over and west of the power line as well. The golden eagle is a year-round resident of Sonoma County, initiating courtship as early as December and usually fledging young by June (Burridge 1995). This golden eagle pair was observed nest building in April, at a time when most central California eagles should be nearing the end of incubation and entering the nestling period (Terry Hunt, personal communication). It is not uncommon for a pair of eagles to skip breeding for a season, while still occupying and defending their territory. Given this information, we may expect that, while this pair did not nest in 2015, courtship and nesting will likely commence again in December 2015 or January 2016.

Red-shouldered hawk

Individuals of this species were regularly heard, though rarely seen throughout the survey area. Ten red-shouldered hawk activity areas were observed in 2015. Most vocalizations were heard during early-season surveys, the timing of which coincides with the courtship, increased territorial demarcation, and the onset of nesting. In spite of the high number of observed redshouldered hawks, no instances of nesting were confirmed. The red-shouldered hawk is a yearround resident in Sonoma County, with the earliest confirmed nest-building observed in mid-March, and the latest observation of fledglings occurring in mid-June (Burridge 1995). Redshouldered hawks are common in woodland and riparian habitats adjacent to open grasslands, which adequately describes nearly two-thirds of the survey area.

Red-tailed hawk

This survey documented five red-tailed hawk territories within the survey area, with only one confirmation of nesting. This species is therefore a successful and abundant species with has an abundance of breeding records well-distributed throughout Sonoma County (Burridge 1995). Red-tailed hawks may nest in a variety of habitats, from open grassland to residential housing developments to dense woodland. The red-tailed hawk is a year-round resident in the survey area, with courtship and nesting beginning in earnest in early April, and concluding by early July.

White-tailed kite

Three white-tailed kite territories were documented in the survey area; however, no nests were confirmed. This species prefers to nest in oak woodland and isolated stands of shrubs or trees, adjacent to open grassland. While white-tailed kite territories are relatively easy to find due to highly visible and active adults, kite nests are often difficult to view, and are only discernable by the disappearance of the adults, as they descend into the top foliage of the nest tree. In Sonoma County, the white-tailed kite is a year-round resident nesting as early as the beginning of February, and fledging young as late as early July (Burridge 1995). In Contra Costa County, a pair of white-tailed kites was observed nest building in July 2015 (Vicki Trabold, personal communication.), an observation that suggests they could have active nests extending through August and into September. White-tailed kites are also known to congregate in large numbers in communal winter roosts.

Common raven

One pair of common raven was observed flying with nesting material in the vicinity of pole 6/5. Although a nest location for this pair was not observed; it was likely nearby to this location. This pair represented the only non-raptor species observed nesting within the survey area. Common raven are abundant and ever-present across the landscape, often visible as a mated pair perched or in transit, and silent or highly vocal. In Sonoma County, this species is a year-round resident with increased numbers in the winter. Nesting in Sonoma County has been observed as early as the beginning of April through the middle of July (Burridge 1995).

Unoccupied nests

Three unoccupied nests were observed. One was small, songbird-sized, and occurred in a medium-sized madrone (*Arbutus menziesii*), within a densely forested area. One nest was a mid-sized raptor nest within the upper third of a mature cottonwood in a riparian zone. The third unoccupied nest was a large stick nest in a eucalyptus within the approximate territory of one of the observed red-tailed hawk territories (RTHA-04) within the survey area.

Nesting bird hotspots

The northern 8.5 miles of power line is located mainly in woodland, grassland, or agricultural (vineyard) habitats and intersects with very little residential development and a few roads. Much of this part of the survey area sees little human activity, supports vibrant and diverse bird populations, and could be described as a "nesting bird hotspot." The southern 1.5 miles of transmission line runs through residential communities. However, between poles 25/111 and 25/112 the line crosses Mark West Creek which supports a mature riparian forest, which in turn supports a robust avian community. This area constitutes a "nesting bird hotspot" within the survey area. Nesting birds observed or expected to occur in these hotspot areas include common California riparian, deciduous woodland, and grassland species (Table 2).

Species	ID	Date	Latitude	Longitude	Nesting?	Observation
Barn owl (Tyto alba)	BAOW-01	5/13/2015	38.606376	-122.844107	Unknown	Nest box installed at edge of vineyard, approximately 380 feet west of pole 0/2.
Cooper's hawk (Accipiter cooperii)	COHA-01	4/8/2015	38.574944	-122.796596	Unknown	Adult vocalizations audible in riparian corridor west of the power line and immediately east of Brooks Road.
		4/28/2015	38.574944	-122.796596	Yes	Nest observed in upper canopy of riparian corridor. Tail of incubating female visible sticking out of nest. Adult male observed flying west from nest area. Nest is approximately 160 feet west of the power line and 415 feet from the lay-down area.
		5/13/2015	38.574944	-122.796596	Yes	Female in incubation or brooding posture at nest. Several "plucking perches" in evidence within vicinity of the nest. Nest still active.
		5/27/2015	38.574944	-122.796596	Yes	Nest contents not visible. Adult present in vicinity of nest, 1 nestling audible.
Golden eagle (Aquila chrysaetus)	GOEA-01	4/8/2015	38.599939	-122.815876	No	Pair of adult eagles soaring along ridge on the north side of the Weston/Highland Acres Ranch. Both birds soaring and undulating north, out of sight beyond ridge, reappearing in vicinity of blue gum (<i>Eucalyptus</i> <i>globulus</i>) stands north and east of the ranch houses. Perching observed in eucalyptus east of ranch houses, approximately 0.33 mile from power line, between poles 7/2 and 8/4.
		4/28/2015	38.596345	-122.811039	No	Adult pair observed bringing sticks and foliage to eucalyptus tree multiple times (nest-building—due to time of year, this does not represent an active nest). Both birds observed soaring east and west along the ridge in this location, as well as directly over power line.

Species	ID	Date	Latitude	Longitude	Nesting?	Observation
		5/13/2015	38.596345	-122.811039	No	Both adults visible soaring over the ranch and line
						throughout survey.
		5/27/2015	38.596345	-122.811039	No	Adult pair perched, then soaring east of the Weston ranch
						house, in the vicinity of blue gum stand where nest-
						building was observed.
Red-shouldered hawk	RSHA-01	4/8/2015	38.599159	-122.818106	Unknown	Audible calling from stand of oaks. Status unknown, but
(Buteo lineatus)						well over 250 feet from line.
	RSHA-02	4/8/2015	38.595398	-122.822273	Unknown	Audible calling from riparian area southwest of pole 8/1.
						Status unknown, but well beyond 250 feet from line.
	RSHA-03	4/8/2015	38.591855	-122.815839	Unknown	Audible calling south of line between pole 7/4 and 7/5.
						Status unknown but over 250 feet from line.
	RSHA-04	4/28/2015	38.536741	-122.762500	Unknown	Audible from riparian area northwest of pole 2/6. Status
						unknown. Approximately 250 feet from the power line.
	RSHA-05	4/28/2015	38.506507	-122.758814	Unknown	Audible from riparian area southeast of pole 25/111.
						Status unknown, but over 250 feet from power line.
	RSHA-06	4/28/2015	38.530430	e		Audible calling from trees just west of the line, on the
						north-facing slope between pole 2/2 and 2/3. Status
						unknown.
	RSHA-07	4/28/2015	38.545471	-122.774956	Unknown	Audible calling from riparian are north of Chalk Hill
						Road and west of the power line. Status unknown, but
		5 /1 Q /Q Q 1 5	00 5 4 5 4 5 1		TT 1	well over 250 feet from the power line.
		5/13/2015	38.545471	-122.774956	Unknown	Audible calling from riparian area, then visible flying
		4/20/2015	20.566000	100 7077 (0	TT 1	southeast, parallel with power line.
	RSHA-08	4/28/2015	38.566998	-122.787768	Unknown	Audible calling from oak woodland east of power line, between role $5/2$ and $5/4$. Status unlarger but even 250
						between pole 5/3 and 5/4. Status unknown, but over 250
	RSHA-09	1/0/2015	20 571761	100 704066	Unimaria	feet from power line.
	к5па-09	4/8/2015	38.574761	-122.794966	Unknown	Audible calling east of power line. Status unknown, but
						over 200 feet from the power line.

Species	ID	Date	Latitude	Longitude	Nesting?	Observation
	RSHA-10	4/28/2015	38.582418	-122.803625	Unknown	Audible calling from riparian area southwest of pole 6/6.
						Status unknown, but well over 250 feet from the power
						line.
Red-tailed hawk	RTHA-01	4/8/2015	38.571952	-122.791485	No	Begging call audible approximately 540 feet east of pole
(Buteo jamaicensis)		5 /1 Q /Q Q 1 5	20 571052	100 701 405	NT	5/7. No visual confirmation made.
		5/13/2015	38.571952	-122.791485	No	Adult pair soaring and vocalizing in vicinity of 4/8/2015
	RTHA-02	2/21/2015	38.603063	100 020220	No	observation, approximately 550 feet east of line
	RIHA-02	3/31/2015	38.003003	-122.838332	No	Territorial pair engaged in courtship display over stand of oaks: leg-dangling, calling, and soaring together. Over
						250 feet from the power line.
		5/13/2015	38.603063	-122.838332	No	Pair observed soaring widely over woodland and hillside,
		5/15/2015	50.005005	122.050552	110	kiting in the wind. Some courtship display and chasing of
						other red-tailed hawks. Nesting not observed.
	RTHA-03	3/31/2015	38.524676	-122.758983	No	Adult kiting above line.
		4/28/2015	38.524676	-122.758983	No	Adult perched and soaring between multiple trees in
						vicinity of pole 1/9 and 2/0 of power line.
	RTHA-04	4/28/2015	38.532993	-122.763143	No	Adult pair of red-tailed hawks engaged in courtship
						display (leg-dangling, undulating, and soaring together),
						and chasing other individuals from the area.
		5/13/2015	38.532993	-122.763143	No	Adult pair soaring in area.
	RTHA-05	4/28/2015	38.547706	-122.774651	Unknown	Adult perched in oak woodland, and soaring over
						vineyards west of pole 3/7. Status unknown, but over
		5/13/2015	38.547706	-122.774651	Yes	250 feet from the power line. Adult pair soaring over area. Begging calls audible from
		5/15/2015	30.547700	-122.114031	1 55	suspected nest area. At least two young, based on calls.
						Nest not found. Potential nest area approximately 400
						feet west of pole 3/7.
White-tailed kite	WTKI-01	4/8/2015	38.598965	-122.820828	Unknown	Perch and activity center.
(Elanus leucurus)						-

Species	ID	Date	Latitude	Longitude	Nesting?	Observation
	WTKI-02	4/28/2015	38.592653	-122.818490	Unknown	Adult rose up out of trees to chase the golden eagle that
						was soaring over the area, approximately 825 feet
						southwest of power line.
	WTKI-03	4/28/2015	38.578543	-122.798354	Unknown	Adult flushed from perch in oak approximately 140 feet
						northeast of pole 6/3. Status unknown. No nest
						observed. Not observed in subsequent surveys.
Common raven	CORA-01	4/8/2015	38.581709	-122.800033	Yes	Pair observed carrying nesting material in an area east of
(Corvus corax)						pole 6/5.
Unknown nest	Nest-01	5/13/2015	38.524234	-122.759065	No	Old small/medium-sized stick nest (jay-sized), in
						madrone.
	Nest-02	5/13/2015	38.506989	-122.761084	No	Old medium-sized nest (Cooper's hawk) in poplar.
	Nest-03	5/13/2015	38.532502	-122.765497	No	Large, unoccupied raptor nest in eucalyptus adjacent to
						Faught Road, approximately 1000 feet west of power
						line. Status unknown, though within RTHA-04 territory.

Table 2. Bird species observed or likely to occur within Fulton-Fitch Mountain project area and nesting phenology¹.

Common Name	Scientific Name	Observed ?	Earliest Confirmed Breeding	Latest Confirmed Breeding
Turkey Vulture	Cathartes aura	Yes	April 13 (nest-building)	September 1 (nest with young)
White-tailed Kite	Elanus leucurus	Yes	February 10 (nest-building)	July 13 (recently fledged young)
Northern Harrier	Circus cyaneus	Yes	April 15 (occupied nest)	July 6 (recently fledged young)
Sharp-shinned Hawk	Accipiter striatus	No	May 5 (occupied nest)	n/a
Cooper's Hawk	Accipiter cooperii	Yes	February 28 (nest-building)	August 16 (recently fledged young)
Red-shouldered Hawk	Buteo lineatus	Yes	March 20 (nest-building)	July 8 (recently fledged young)
Red-tailed Hawk	Buteo jamaicensis	Yes	April 5 (occupied nest)	July 5 (adult attending young)
Golden Eagle	Aquila chrysaetus	Yes	May 18 (occupied nest)	June 12 (occupied nest)
American Kestrel	Falco sparverius	Yes	May 13 (occupied nest)	July 23 (adult attending young)
Ring-necked Pheasant	Phasianus colchicus	No	April 12 (recently fledged young)	June 20 (adult attending young)
Wild Turkey	Meleagris gallopavo	Yes	May 11 (adult distraction display)	July 31 (adult attending young)

1 Breeding dates are from the Sonoma County Breeding Bird Atlas (Burridge 1995)

Fulton-Fitch Mountain Reconductoring Project

Raptor Surveys – September 2015

Common Name	Scientific Name	Observed ?	Earliest Confirmed Breeding	Latest Confirmed Breeding
California Quail	Callipepla californica	Yes	April 5 (recently fledged young)	August 14 (adult attending young)
Rock Pigeon	Columba livia	Yes	April 21 (nest-building	July 4 (occupied nest)
Band-tailed Pigeon	Patagioenas fasciata	Yes	August 30 (recently fledged young)	October 27 (recently fledged young)
Mourning Dove	Zenaida macroura	Yes	March 19 (nest-building)	July 13 (adult attending young)
Barn Owl	Tyto alba	No	April 12 (recently fledged young)	August 6 (occupied nest)
Western Screech-Owl	Megascops kennicottii	No	March 20 (recently fledged young)	June 19 (nest with young)
Great Horned Owl	Bubo virginianus	No	April 14 (nest with young)	May 23 (occupied nest)
Northern Pygmy-Owl	Glaucidium gnoma	No	June 19 (adult attending young)	n/a
			February 15 (adult attending	
Anna's Hummingbird	Calypte anna	Yes	young)	July 4 (adult attending young)
Allen's Hummingbird	Selasphorus sasin	No	March 9 (nest-building)	June 15 (occupied nest)
Belted Kingfisher	Megaceryle alcyon	No	May 15 (occupied nest)	August 13 (nest with young)
Acorn Woodpecker	Melanerpes formicivorus	Yes	April 8 (recently fledged young)	August 24 (adult attending young)
Red-breasted Sapsucker	Sphyrapicus ruber	No	June 6 (occupied nest)	June 13 (adult attending young)
Nuttall's Woodpecker	Picoides nuttallii	Yes	April 22 (nest with young)	July 8 (adult attending young)
Downy Woodpecker	Picoides pubescens	Yes	April 28 (nest with young)	August 16 (recently fledged young)
Hairy Woodpecker	Picoides villosus	No	May 10 (adult attending young)	July 19 (recently fledged young)
Northern Flicker	Colaptes auratus	Yes	May 6 (occupied nest)	July 22 (adult attending young)
Pileated Woodpecker	Dryocopus pileatus	Yes	April 6 (nest with eggs)	August 31 (recently fledged young)
Olive-sided Flycatcher	Contopus cooperi	No	June 18 (nest with young)	July 27 (occupied nest)
Western Wood Pewee	Contopus sordidulus	Yes	May 15 (nest with young)	July 18 (adult attending young)
Pacific-slope Flycatcher	Empidonax difficilis	Yes	May 9 (occupied nest)	July 19 (nest building)
Black Phoebe	Sayornis nigricans	Yes	April 4 (occupied nest)	August 11 (recently fledged young)
Ash-throated Flycatcher	Myiarchus cinerascens	Yes	May 11 (occupied nest)	July 30 (recently fledged young)
Western Kingbird	Tyrannus verticalis	Yes	April 27 (occupied nest)	July 22 (recently fledged young)
Tree Swallow	Tachycineta bicolor	No	March 31 (occupied nest)	July 8 (recently fledged young)
Violet-green Swallow	Tachycineta thalassina	Yes	April 13 (occupied nest)	July 13 (recently fledged young)
Northern rough-winged				
Swallow	Stelgidopteryx serripennis	No	April 30 (occupied nest)	June 21 (recently fledged young)
Cliff Swallow	Petrochelidon pyrrhonota	No	April 7 (occupied nest)	July 15 (nest with young)

Fulton-Fitch Mountain Reconductoring Project

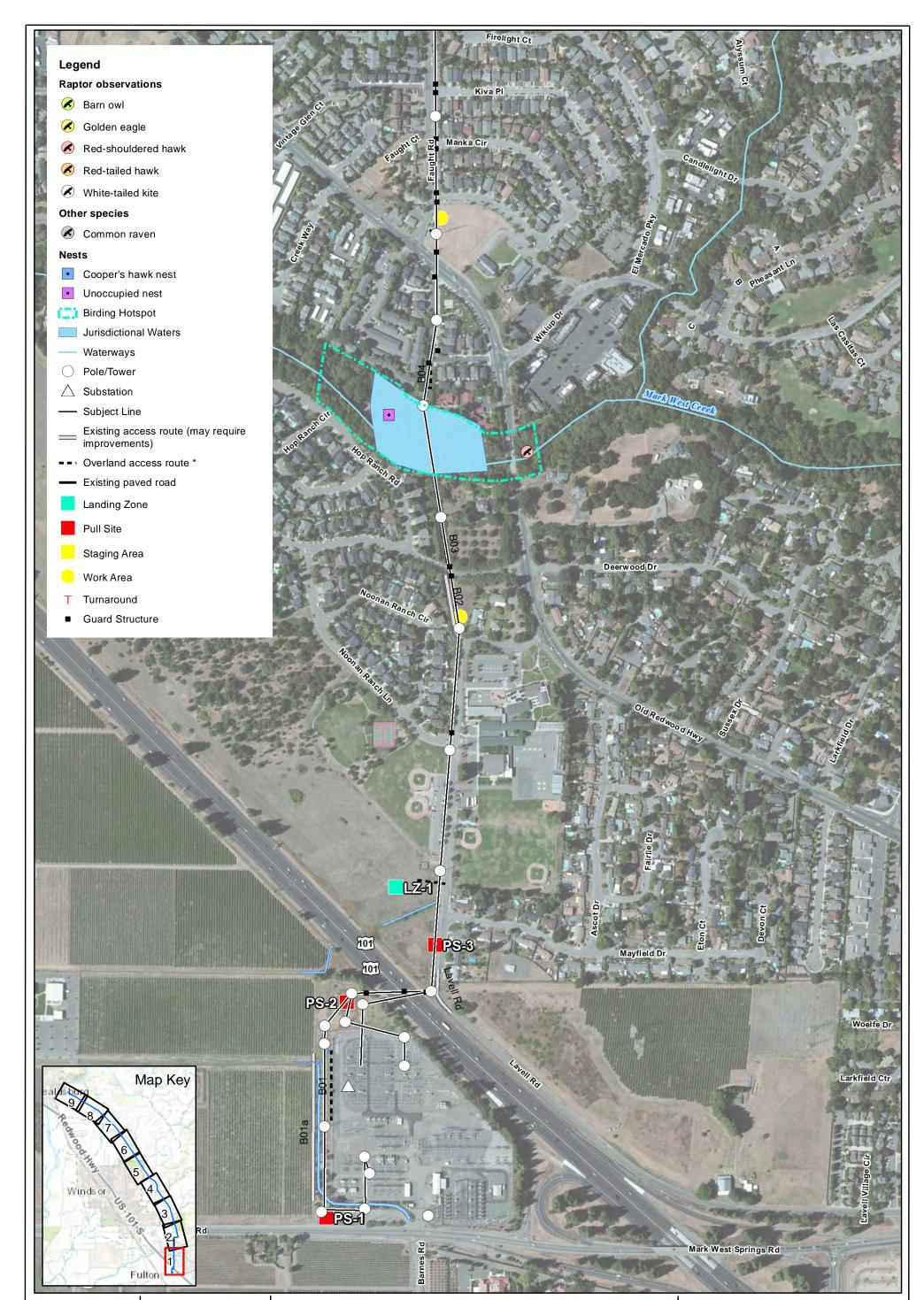
Raptor Surveys – September 2015

Common Name	Scientific Name	Observed ?	Earliest Confirmed Breeding	Latest Confirmed Breeding
Bam Swallow	Hirundo rustica	Yes	April 9 (nest-building)	July 29 (nest with young)
Steller's Jay	Cyanocitta stelleri	Yes	April 14 (recently fledged young)	August 15 (adult attending young)
Western Scrub Jay	Aphelocoma californica	Yes	March 29 (nest-building)	July 15 (fledgling)
American Crow	Corvus brachyrhynchos	Yes	March 29 (nest-building)	June 30 (adult attending young)
Common Raven	Corvus corax	Yes	April 10 (occupied nest)	July 13 (adult attending young)
Chestnut-backed				
Chickadee	Poecile rufescens	Yes	April 8 (adult attending young)	July 15 (adult attending young)
Oak Titmouse	Baeolophus inornatus	Yes	March 13 (adult attending young)	July 12 (adult attending young)
Bushtit	Psaltriparus minimus	Yes	March 1 (adult attending young)	June 15 (adult attending young)
White-breasted Nuthatch	Sitta carolinensis	No	April 19 (adult attending young)	July 29 (recently fledged young)
Brown Creeper	Certhia Americana	Yes	May 10 (occupied nest)	July 4 (recently fledged young)
Bewick's Wren	Thryomanes bewickii	Yes	March 25 (occupied nest)	July 19 (recently fledged young)
House Wren	Troglodytes aedon	No	April 22 (occupied nest)	June 29 (adult attending young)
Western Bluebird	Sialia mexicana	Yes	April 9 (nest-building)	July 5 (occupied nest)
Swainson's Thrush	Catharus ustulatus	No	May 28 (adult attending young)	July 4 (adult attending young)
American Robin	Turdus migratorius	Yes	April 22 (adult attending young)	July 15 (adult attending young)
Northern Mockingbird	Mimus polyglottos	Yes	May 3 (nest-building)	August 21 (adult attending young)
European Starling	Sturnus vulgaris	Yes	April 19 (nest with young)	July 10 (adult attending young)
Cassin's Vireo	Vireo cassinii	No	April 8 (adult attending young)	July 18 (adult attending young)
Hutton's Vireo	Vireo huttoni	No	April 20 (nest-building)	July 11 (adult attending young)
Warbling Vireo	Vireo gilvus	No	April 19 (recently fledged young)	July 4 (adult attending young)
Orange-crowned Warbler	Oreothlypis celata	Yes	April 23 (adult attending young)	July 5 (recently fledged young)
Yellow Warbler	Setophaga petechial	No	June 15 (occupied nest)	June 28 (adult attending young)
Black-throated Gray				
Warbler	Setophaga nigrescens	No	June 6 (adult attending young)	June 20 (adult attending young)
Wilson's Warbler	Cardellina pusilla	No	April 1 (nest with eggs)	July 28 (adult attending young)
Yellow-breasted Chat	Icteria virens	No	May 2 (nest with eggs)	June 15 (adult attending young)
Western Tanager	Piranga ludoviciana	No	May 10 (nest-building)	July 10 (recently fledged young)
Black-headed Grosbeak	Pheucticus melanocephalus	No	April 27 (occupied nest)	July 4 (adult attending young)

Fulton-Fitch Mountain Reconductoring Project

Raptor Surveys – September 2015

Common Name	Scientific Name	Observed ?	Earliest Confirmed Breeding	Latest Confirmed Breeding
Lazuli Bunting	Passerina amoena	No	June 3 (adult attending young)	July 2 (adult attending young)
Spotted Towhee	Pipilo maculatus	Yes	April 29 (adult attending young)	August 15 (adult attending young)
California Towhee	Melozone crissalis	Yes	April 20 (adult attending young)	August 10 (nest with young)
Song Sparrow	Melospiza melodia	Yes	March 18 (adult attending young)	July 27 (recently fledged young)
Dark-eyed junco	Junco hyemalis	Yes	April 18 (nest with young)	July 12 (adult attending young)
Western Meadowlark	Sturnella neglecta	No	May 25 (nest with eggs)	July 2 (recently fledged young)
Brewer's Blackbird	Euphagus cyanocephalus	Yes	April 7 (nest-building)	July 3 (recently fledged young)
Brown-headed Cowbird	Molothrus ater	No	April 25 (nest with eggs)	July 20 (adult attending young)
Bullock's Oriole	Icterus bullockii	No	April 2 (occupied nest)	May 24 (recently fledged young)
Purple Finch	Haemorhous purpureus	No	May 19 (nest-building)	June 21 (occupied nest)
House Finch	Haemorhous mexicanus	Yes	April 6 (occupied nest)	July 15 (recently fledged young)
Lesser Goldfinch	Spinus psaltria	No	March 28 (nest-building)	July 16 (recently fledged young)
House Sparrow	Passer domesticus	Yes	April 5 (nest-building)	June 30 (occupied nest)





* Routes were drawn to provide a preliminary centerline in order to establish a survey corridor

Project particulars are preliminary and subject to change with CPUC permitting, ground conditions and other project issues

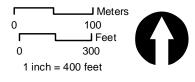
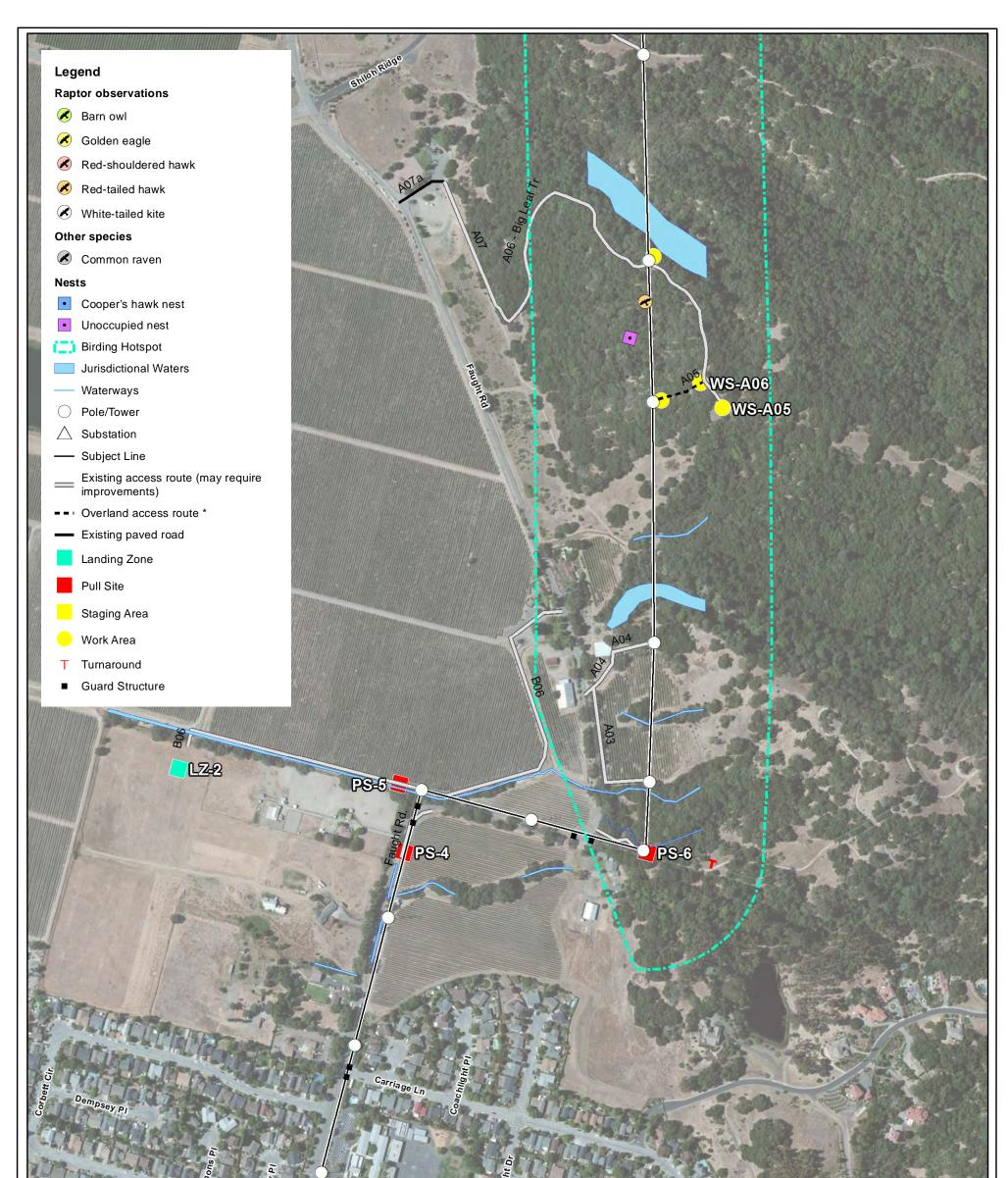
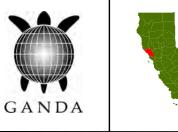


Figure 1. Raptor Observations Map Fulton-Fitch Mountain Reconductoring Project

Sonoma County, CA Map 1 of 9







Project Location: Source: Bing Maps Aerial; GANDA GIS 2015 USGS 7.5' Quadrangles: SEBASTOPOL, HEALDSBURG

* Routes were drawn to provide a preliminary centerline in order to establish a survey corridor

Project particulars are preliminary and subject to change with CPUC permitting, ground conditions and other project issues

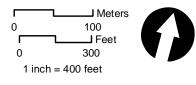
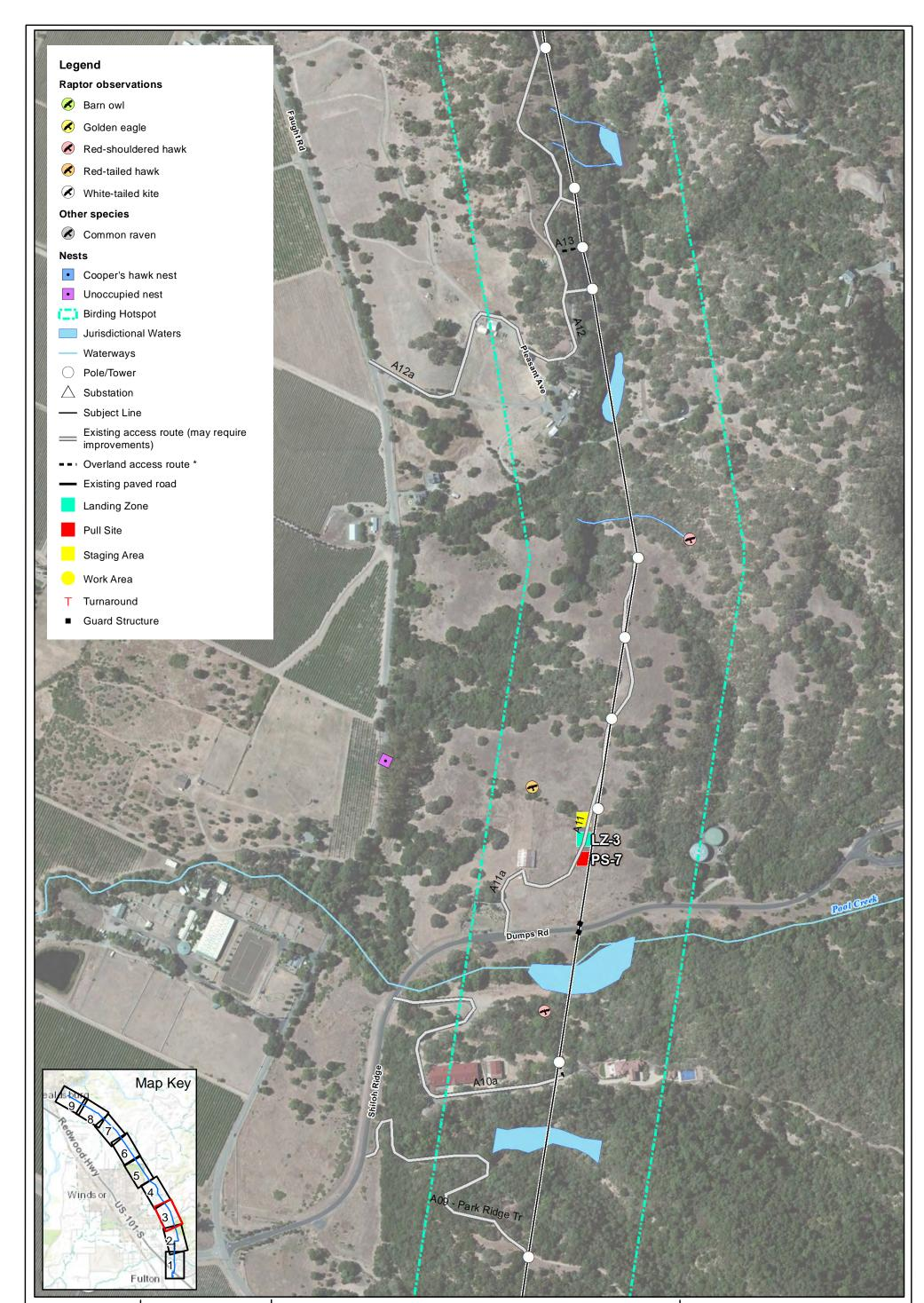


Figure 1. Raptor Observations Map Fulton-Fitch Mountain Reconductoring Project

Sonoma County, CA Map 2 of 9





* Routes were drawn to provide a preliminary centerline in order to establish a survey corridor

Project particulars are preliminary and subject to change with CPUC permitting, ground conditions and other project issues

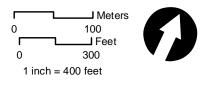


Figure 1. Raptor Observations Map Fulton-Fitch Mountain Reconductoring Project

Sonoma County, CA Map 3 of 9 Legend **Raptor observations** 🖌 Barn owl Solden eagle Red-shouldered hawk Red-tailed hawk White-tailed kite Other species Common raven Nests Cooper's hawk nest Unoccupied nest Birding Hotspot Jurisdictional Waters Waterways O Pole/Tower \triangle Substation - Subject Line Existing access route (may require improvements) --- Overland access route * Existing paved road Landing Zone Pull Site Staging Area Work Area Т Turnaround Guard Structure

Chisholm Rd



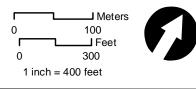




Source: Bing Maps Aerial; GANDA GIS 2015 USGS 7.5' Quadrangles: SEBASTOPOL, HEALDSBURG

* Routes were drawn to provide a preliminary centerline in order to establish a survey corridor

Project particulars are preliminary and subject to change with CPUC permitting, ground conditions and other project issues

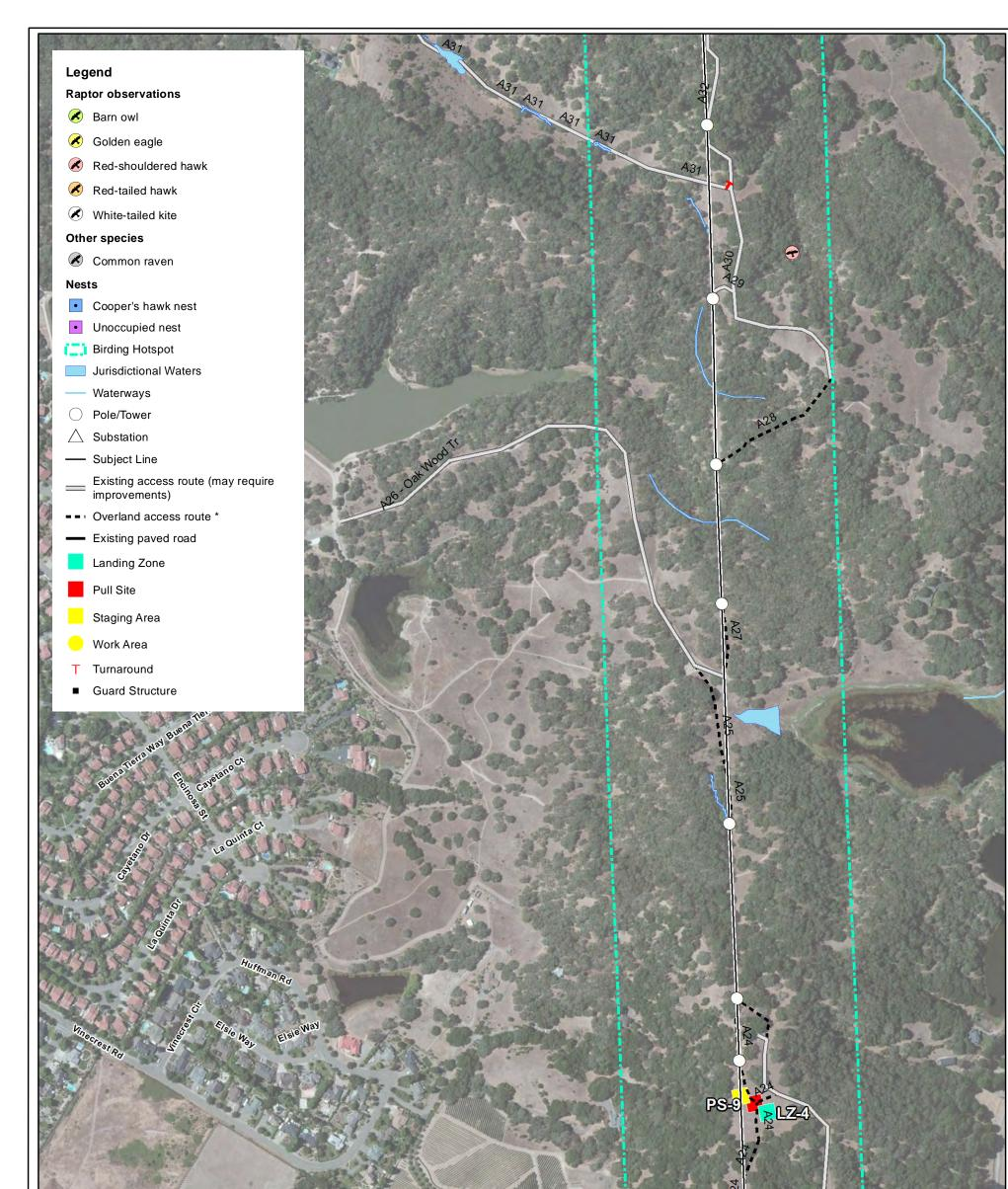


A21

Figure 1. Raptor Observations Map Fulton-Fitch Mountain Reconductoring Project

Sheldon Rd

Sonoma County, CA Map 4 of 9





GANDA

Project Location: Source: Bing Maps Aerial; GANDA GIS 2015 USGS 7.5' Quadrangles: SEBASTOPOL, HEALDSBURG

* Routes were drawn to provide a preliminary centerline in order to establish a survey corridor

Project particulars are preliminary and subject to change with CPUC permitting, ground conditions and other project issues

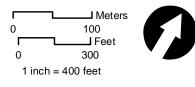
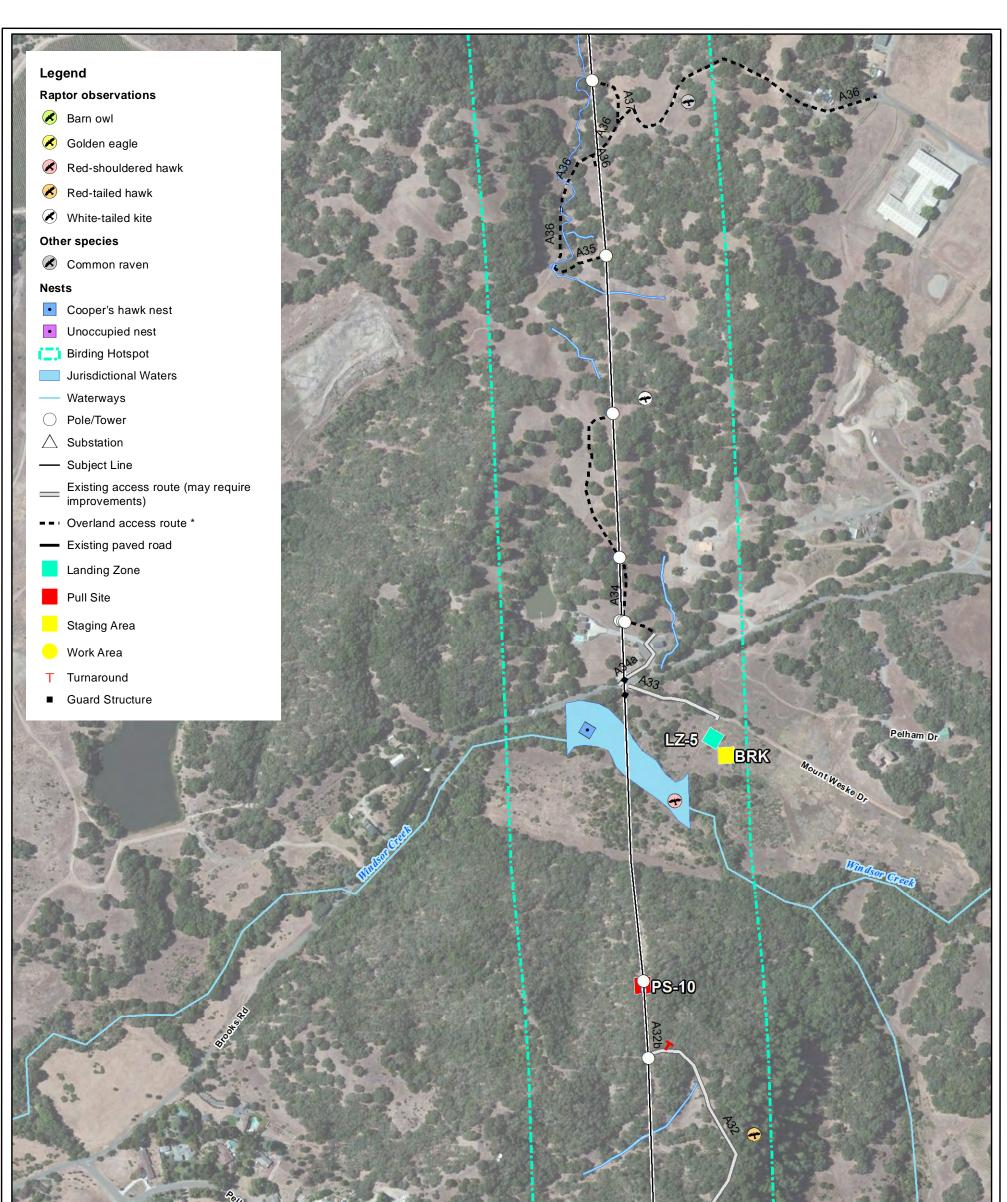
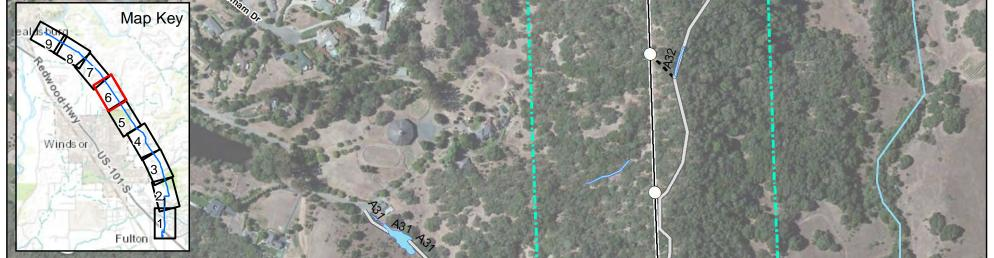


Figure 1. Raptor Observations Map Fulton-Fitch Mountain Reconductoring Project

Sonoma County, CA Map 5 of 9







* Routes were drawn to provide a preliminary centerline in order to establish a survey corridor

Project particulars are preliminary and subject to change with CPUC permitting, ground conditions and other project issues

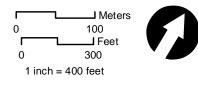


Figure 1. Raptor Observations Map Fulton-Fitch Mountain Reconductoring Project

Sonoma County, CA Map 6 of 9

Legend 714 **Raptor observations** 🖌 Barn owl Golden eagle Red-shouldered hawk Red-tailed hawk White-tailed kite Other species Common raven Nests • Cooper's hawk nest Unoccupied nest Birding Hotspot Jurisdictional Waters Waterways O Pole/Tower \triangle Substation - Subject Line Existing access route (may require improvements) --- Overland access route * Existing paved road Landing Zone Pull Site Staging Area Work Area Т Turnaround Guard Structure





Source: Bing Maps Aerial; GANDA GIS 2015 USGS 7.5' Quadrangles: SEBASTOPOL, HEALDSBURG

* Routes were drawn to provide a preliminary centerline in order to establish a survey corridor

Project particulars are preliminary and subject to change with CPUC permitting, ground conditions and other project issues

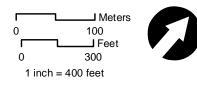
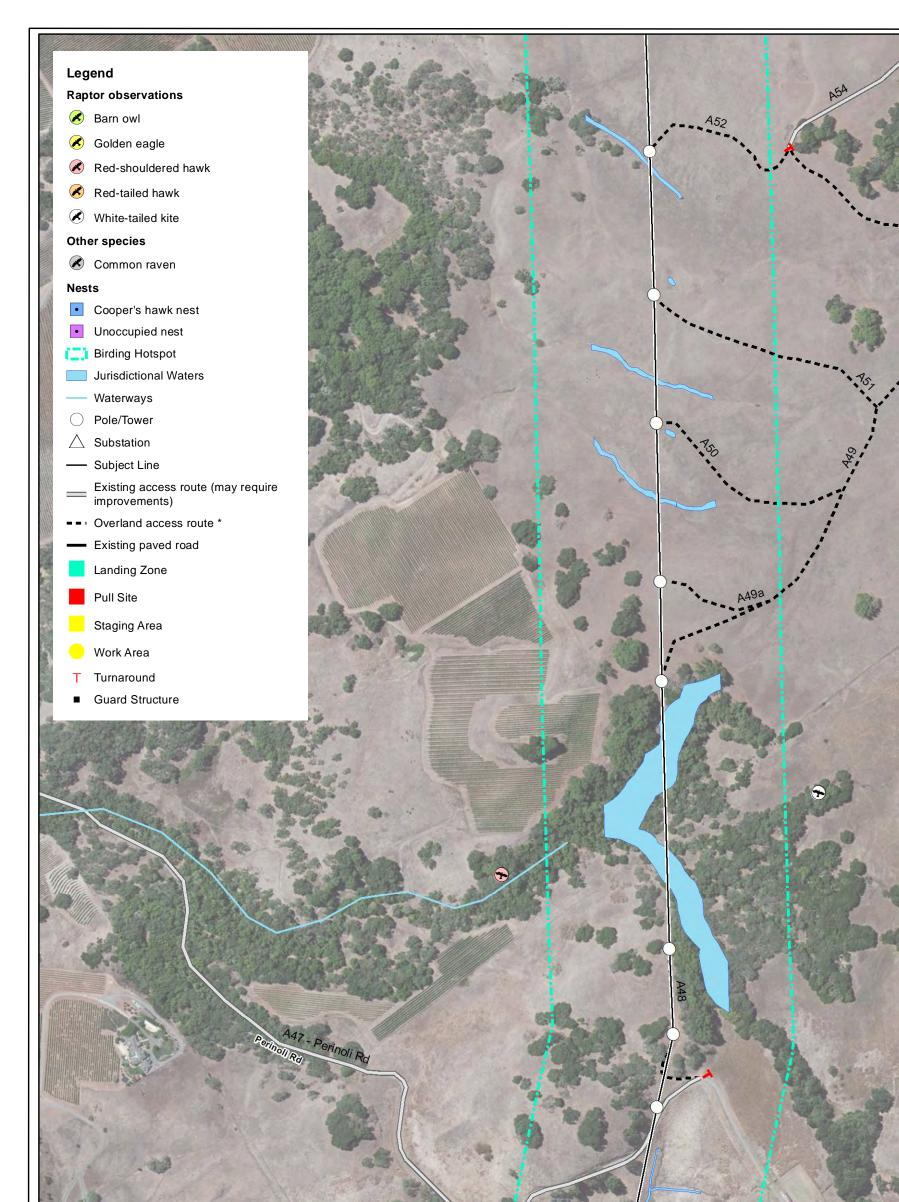



Figure 1. Raptor Observations Map Fulton-Fitch Mountain Reconductoring Project

Sonoma County, CA Map 7 of 9









* Routes were drawn to provide a preliminary centerline in order to establish a survey corridor

Project particulars are preliminary and subject to change with CPUC permitting, ground conditions and other project issues

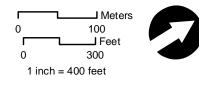
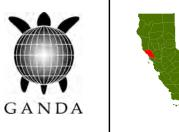


Figure 1. Raptor Observations Map Fulton-Fitch Mountain Reconductoring Project

Sonoma County, CA Map 8 of 9

Legend Raptor observations 🖌 Barn owl Golden eagle Red-shouldered hawk Red-tailed hawk White-tailed kite Other species he Ave Common raven Nests • Cooper's hawk nest Unoccupied nest Birding Hotspot Jurisdictional Waters Waterways O Pole/Tower △ Substation - Subject Line Existing access route (may require improvements) --- Overland access route * Existing paved road Landing Zone Pull Site Staging Area Work Area **PS-12** Turnaround Т LZ-6 Guard Structure A53







Source: Bing Maps Aerial; GANDA GIS 2015 USGS 7.5' Quadrangles: SEBASTOPOL, HEALDSBURG

* Routes were drawn to provide a preliminary centerline in order to establish a survey corridor

Project particulars are preliminary and subject to change with CPUC permitting, ground conditions and other project issues

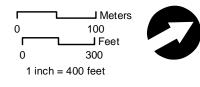


Figure 1. Raptor Observations Map Fulton-Fitch Mountain Reconductoring Project

Sonoma County, CA Map 9 of 9

Literature Cited

Burridge, Betty (Editor). 1995. Sonoma County Breeding Bird Atlas: Detailed maps and accounts for our nesting birds. Madrone Audubon Society. Santa Rosa, CA. 216 pages.