

September 28, 2015

Ms. Stacey Love Recovery Permits Coordinator Carlsbad Fish and Wildlife Office 2177 Salk Avenue, Suite 250 Carlsbad, California 92008

RE: 2015 LEAST BELL'S VIREO SURVEY SUMMARY REPORT FOR THE MAIN ALIGNMENT OF THE PROPOSED SAN DIEGO GAS & ELECTRIC COMPANY SYCAMORE TO PEÑASQUITOS 230 kV TRANSMISSION LINE PROJECT, SAN DIEGO COUNTY, CALIFORNIA

Ms. Love:

This letter report summarizes the results of the 2015 focused, protocol-level, presence/absence surveys for the federally and state-listed endangered least Bell's vireo (*Vireo bellii pusillus*) for the main alignment of the proposed Sycamore to Peñasquitos 230 Kilovolt (kV) Transmission Line Project (Proposed Project). Busby Biological Services, Inc. (BBS) was contracted by Chambers Group, Inc. (Chambers) to conduct these surveys on behalf of the San Diego Gas & Electric Company (SDG&E) to evaluate the potential impacts of the Proposed Project, which is located in the City of Carlsbad, City of San Diego, and City of Poway, San Diego County, California (Attachment 1: Figure 1).

BACKGROUND INFORMATION

A brief summary of the Proposed Project, survey area, and least Bell's vireo are provided in this section.

Proposed Project Description and Location

The Proposed Project includes construction of a new, approximately 16.7-mile 230 kV transmission line between the existing SDG&E Sycamore Canyon and Peñasquitos substations; the consolidation of two existing 69 kV power lines onto new double-circuit, steel structures that would replace existing, predominantly wood structures; and re-routing at the Encina and Mira Mesa Hubs.

The main alignment of the Proposed Project is located in the U.S. Geological Survey (USGS) 7.5-minute Poway, Del Mar, and La Jolla topographic quadrangles (USGS 1967a, 1967b, 1967c) in the City of San Diego and the City of Poway, San Diego County, California (Attachment 1: Figures 1 and 2). Elevations along the main Proposed Project alignment range from approximately 1,000 feet above mean sea level (amsl) at Sycamore Canyon Substation in the eastern portion of the main Proposed Project alignment to approximately 120 feet amsl in an unnamed tributary to Peñasquitos Creek, which is located approximately 1 mile east of the Peñasquitos Substation in the western portion of

the main Proposed Project alignment (Attachment 1: Figure 2). The main Proposed Project alignment crosses through a network of roads and highways, mixed-use development, parks, and undeveloped open space. Topography along the main Proposed Project alignment varies from relatively flat developed and undeveloped areas, to steep and rolling hills and ridges, to wide and narrow drainages and canyons. The main Proposed Project alignment crosses several unnamed and named drainages and canyons, including Peñasquitos Canyon, McGonigle Canyon, and Deer Canyon.

All new transmission line facilities would be located within existing SDG&E Right-of-Way or within franchise position within existing public roadways, and the entire Proposed Project is located within San Diego County (Attachment 1: Figures 1 through 3).

Brief Survey Area Explanation

Focused least Bell's vireo surveys were conducted for the Proposed Project within all suitable habitats within the current Proposed Project footprint and a 500-foot buffer. Because the Encina Hub portion of the Proposed Project is located in a geographically distinct location and is not within the immediate vicinity of the main Proposed Project alignment (Attachment 1: Figure 1), two separate least Bell's vireo survey summary reports were prepared for the spring 2015 surveys, one for the least Bell's vireo surveys conducted at Encina Hub and one for the least Bell's vireo surveys conducted along the main Proposed Project alignment. This report focuses on the results of the focused least Bell's vireo surveys conducted along the main Proposed Project alignment. The results of the focused least Bell's vireo surveys conducted for the Encina Hub portion of the Proposed Project are contained in a separate report (BBS 2015).

Least Bell's Vireo Species Information

The least Bell's vireo is a small, olive-gray colored, migratory songbird that is federally and state-listed as endangered. One of four subspecies of Bell's Vireo, the least Bell's vireo is endemic to California and Baja California, Mexico. _This highly migratory species arrives in California in mid-March and departs by late September to fly south to wintering grounds near the tip of Baja California, Mexico. _This species formally bred in lowland riparian habitat ranging from coastal Southern California through the Sacramento and San Joaquin Valleys as far north as Redbluff, and other scattered locations east of the Sierra Nevada (United States Fish and Wildlife Service [USFWS] 1998; Grinnell and Miller 1986).

The least Bell's vireo is dependent upon riparian habitat during the breeding season and prefers willow-dominated woodland or scrub that typically exists along streams and rivers. Other habitat types used include *Baccharis* scrub, mixed oak/willow woodland, mesquite woodland, and elderberry scrub. Habitat characteristics that appear to be essential for vireo occupation include dense cover from 3 to 6 feet in height for nesting and foraging, and a stratified canopy providing both foraging habitat and song perches for territorial advertisement.

By the time least Bell's vireo was listed by the California Department of Fish and Wildlife (CDFW) in 1984 it had been extirpated from much of is former range and was restricted to eight counties south from Santa Barbara with just 300 pairs statewide (Unitt 2004). Declines were caused by wide spread clearing of riparian habitat combined with brood parasitism by brown-headed cowbirds (*Molothrus ater*) whose increase in California was as

dramatic as the species' decline. Currently, with restriction of habitat destruction, extensive cowbird trapping and protection from the endangered species act, populations have recovered in some areas of cismontane southern California and populations are expanding into former ranges; the northernmost sighting being from Santa Clara County, California (Brown 1993, Kus 2002). San Diego County holds the largest breeding population of least Bell's vireo in the state, where it is a fairly common breeder in appropriate habitats, primarily in the coastal lowlands (Unitt 2004).

METHODS

A habitat assessment and focused, protocol-level, least Bell's vireo surveys were performed within suitable habitat located within the main Proposed Project alignment and within a 500-foot buffer (Attachment 1: Figures 2 and 3). The methods used for the habitat assessment and focused, protocol-level surveys are presented in this section.

Habitat Assessment Methods

Prior to initiating the focused, protocol-level, least Bell's vireo surveys along the main Proposed Project alignment, a qualified biologist conducted a focused habitat assessment to identify locations of suitable habitat for the species within the Proposed Project footprint and a 500-foot buffer.

Initially, historical occurrence data for least Bell's vireo that have been reported from within 5 miles of the main Proposed Project alignment was evaluated prior to conducting the least Bell's vireo habitat assessment field survey. _A Geographic Information Systems (GIS) specialist generated a map from the most recent version of the CDFW *California Natural Diversity Database* (CNDDB; CDFW 2014) and other databases identifying reported least Bell's vireo detections within a 5-mile buffer of the main Proposed Project alignment to allow the qualified biologist to view the historical distribution of least Bell's vireo within the vicinity of the main Proposed Project alignment.

Next, a qualified biologist conducted a field habitat assessment within the main Proposed Project alignment and 500-foot buffer to identify potential least Bell's vireo habitat. _The field habitat assessment was conducted by assessing the vegetation communities on foot to gain a closer look at the plant species composition within the potentially suitable habitat.

Polygons of suitable habitat were hand-drawn onto high-resolution aerial field maps. _The polygons on these field maps were later screen-digitized in the office by a GIS specialist using ArcGIS software. _Finally, survey boundaries were adjusted and potentially suitable least Bell's vireo habitat was either added or eliminated from the survey area through closer investigation on foot during this first of eight of focused, protocol-level least Bell's vireo surveys.

Focused Least Bell's Vireo Survey Methods

Qualified BBS biologists conducted focused, protocol-level surveys for the least Bell's vireo in accordance with the current USFWS survey protocol, titled *Least Bell's Vireo Survey Guidelines* (USFWS 2001). _Eight surveys were conducted at least 10 days apart between the protocol survey window of April 10 to July 31. All surveys were conducted between approximately dawn and 11:00 am and avoided periods of adverse weather conditions

(e.g., excessively hot or cold temperatures, high winds, steady rain, dense fog, and other inclement weather conditions) that would impede detection of the least Bell's vireo. Surveyors slowly walked throughout the suitable habitat within the survey area and used visual and auditory cues to detect the least Bell's vireo. _Various routes were utilized to conduct an unbiased survey of the potentially suitable habitat within the survey area, while taking care not to disturb sensitive habitat or potential nest areas._ No more than approximately 3 linear kilometers (50 hectares) of suitable habitat was surveyed per day.

When least Bell's vireo are detected during a survey, surveyors record the approximate location electronically using a hand-held Global Positioning Systems (GPS) device and by hand onto a high-resolution aerial image of the survey area. Surveyors also estimate the age, sex, and number of individuals detected and include notes about each detection. In addition, during all surveys, surveyors record other wildlife species observed directly or detected indirectly by sign, including scat, tracks, calls, and other evidence. Surveyors specifically record numbers and locations of parasitic brown-headed cowbirds and other special-status species detected within and adjacent to least Bell's vireo territories to report to USFWS.

RESULTS

The results of the habitat assessment and focused, protocol-level least Bell's vireo surveys are presented in this section.

Habitat Assessment Results

On March 23, 2015, BBS biologist Darin Busby conducted a focused habitat assessment of the potentially suitable least Bell's vireo located within the main Proposed Project alignment and a 500-foot buffer. BBS coordinated with TRC Solutions, Inc. (TRC) to digitize the suitable habitat polygons that were drawn by hand onto the aerial imagery during the habitat assessment. Based on the GIS data, there are approximately 2.9 miles of suitable least Bell's vireo habitat distributed in 17 different polygons along the main Proposed Project alignment (Attachment 1: Figure 3).

Potentially suitable habitat for the least Bell's vireo that required surveys was present along several drainages located in the 500-foot survey buffer. The potentially suitable habitat for the least Bell's vireo within the main Proposed Project alignment consists of southern coast live oak riparian forest, southern riparian scrub, southern willow scrub, mulefat scrub, tamarisk scrub, and Eucalyptus woodland with a varying overstory and understory height, density, structure, and composition. Brief descriptions of these vegetation communities within the main Proposed Project alignment that were surveyed for least Bell's vireo are described below.

Southern coast live oak riparian forest is a community found in one large drainage within and adjacent to the main Proposed Project alignment (i.e., Los Peñasquitos Creek) that is dominated by an overstory of coast live oak (*Quercus agrifolia*), Fremont cottonwood (*Populus fremontii*), and western sycamore (*Platanus racemosa*), with an understory of other riparian species such as willow (*Salix* spp.), mulefat (*Baccharis salicifolia*), black elderberry (*Sambucus nigra*), poison oak (*Toxicodendron diversilobum*), California bulrush (*Schoenoplectus californicus*), broadleaf cattail (*Typha latifolia*), and/or coyote brush (*Baccharis pilularis*).

Southern riparian scrub is a community typically found in the moderate to large size drainages within and adjacent to the main Proposed Project alignment. These areas are typically dominated by willow and mulefat, and sometimes contain an understory of California bulrush, broadleaf cattail, poison oak, and/or coyote brush.

Southern willow scrub is a community typically found in the small to moderate size drainages subject to frequent flooding within and adjacent to the main Proposed Project alignment. _These areas are typically dominated by dense thickets of willow, sometimes with scattered emergent Fremont cottonwood and/or western sycamore, and an understory of mulefat, California bulrush, broadleaf cattail, poison oak, and/or covote brush.

Mulefat scrub is a community typically found in the small ephemeral drainages subject to frequent flooding within and adjacent to the main Proposed Project alignment. _These areas are typically dominated by dense mulefat with little to no understory.

Tamarisk scrub is a community typically found in the small to moderate size drainages subject to frequent flooding and with alkaline soils within and adjacent to the main Proposed Project alignment. These areas are typically dominated by the nonnative, invasive tamarisk (*Tamarix* spp.), with little to no understory.

Eucalyptus woodland is a nonnative plant community found in uplands and some drainages within and adjacent to the main Proposed Project alignment. _The drainages dominated by gum trees (*Eucalyptus* spp.) within and adjacent to the main Proposed Project alignment typically have a relatively open understory composed of scattered willow, mulefat, black elderberry, poison oak, and/or coyote brush.

Focused Least Bell's Vireo Survey Results

A total of eight protocol-level focused least Bell's vireo surveys were conducted within the 17 polygons of potentially suitable habitat (Attachment 1: Figure 3) between April 14 and July 27, 2015. Each survey round took 3 days to complete because the habitat was not contiguous and was distributed along the main Proposed Project alignment. _All surveys were conducted during appropriate weather conditions by qualified biologists Darin Busby (TE-115373-3) and Laurie Gorman (TE-233367-2). _Attachment 2 provides a summary of survey conditions, including survey times, weather conditions, and name of surveyor.

No least Bell's vireos were detected during the 2015 focused, protocol-level least Bell's vireo surveys conducted along the main Proposed Project alignment.

A total of 70 wildlife species were detected either during the focused least Bell's vireo surveys or incidentally during access to and from the survey area (Attachment 3). Of these 70 species, three are considered special-status species - the coastal California gnatcatcher (*Polioptila californica californica*) is a federally listed threatened species and a CDFW Species of Special Concern; the yellow-breasted chat (*Icteria virens*) and yellow warbler (*Dendroica petechia*) are considered CDFW Species of Special Concern (Attachment 1: Figures 4, 4a, and 4b). _Attachment 4 provides GPS locations of special-status species detected during the focused surveys. In addition, nine brown-headed cowbird detections were recorded during the focused surveys. _Table 1, below, summarizes these detections.

Table 1. Summary of Brown-headed Cowbird Detections

Table II Callinal y of Brown headed Combina Belegatione							
BHCO*	Survey	Date	GPS Location (NAD 83, Zone 11S)				
Detection #	#	Date	Northing	Easting			
1	1	4/14/15	32.961892	-117.169431			
2	1	4/15/15	32.945556	-117.105705			
3	1	4/15/15	32.944135	-117.103907			
4	1	4/17/15	32.968375	-117.165419			
5	2	4/27/15	32.944536	-117.103872			
6	2	4/27/15	32.945295	-117.104409			
7	4	5/26/15	32.959761	-117.175114			
8	6	6/16/15	32.959948	-117.174545			
9	7	7/2/15	32.970388	-117.152949			

*BHCO: brown-headed cowbird

Detection locations of special-status species and brown-headed cowbirds are depicted on an aerial map of the survey area in Attachment 1: Figures 4, 4a, and 4b. It should be noted that the list of special-status species presented in Attachment 4 and locations of special-status species presented in Attachment 1: Figures 4, 4a, and 4b were either detected during the focused least Bell's vireo surveys or incidentally during access to and from the survey area and may reflect repeated detections of the same individuals of a species from one survey to the next. _Therefore, these attachments are intended to show the type and general location of special-status species detected, not quantity of individuals present.

SUMMARY

No least Bell's vireos were detected during the 2015 focused, protocol-level least Bell's vireo surveys conducted along the main Proposed Project alignment.

Please do not hesitate to contact Melissa Busby at melissa@busbybiological.com or 858.334.9507 or me at darin@busbybiological.com or 858.334.9508 if you have any questions.

Sincerely,

Darin Busby

Owner/Principal Biologist

Busby Biological Services, Inc.

ATTACHMENTS

Attachment 1: Figures

Attachment 2: Survey Conditions

Attachment 3: Wildlife Species Detected

Attachment 4: Incidental Special-Status Species Detected

REFERENCES

Barbour, M. G., and J. Major eds.

1977 Terrestrial vegetation of California. John Wiley and Sons, New York.

Brown, B.T.

1993 Bell's Vireo (*Vireo bellii*). In *The Birds of North America*, No. 35 (A. Poole, P. Stettenheim, and F. Gill, Eds.). Philadelphia: The Academy of Natural Sciences; Washington, DC: The American Ornithologists' Union.

Busby Biological Services, Inc. (BBS)

- 2014 Biological Technical Report for Sycamore to Peñasquitos 230 Kilovolt Transmission Line Project, City of San Diego, San Diego County, California. March 2014.
- 2015 Least Bell's Vireo Survey Summary Report for the Encina Hub Portion of the Proposed San Diego Gas & Electric Company Sycamore to Peñasquitos 230 Kilovolt Transmission Line Project, San Diego County, California. July 17.

California Department of Fish and Wildlife (CDFW)

2014 Natural Diversity Data Base. Nongame-Heritage Program, California Department of Fish and Wildlife, Sacramento.

Garrett, K. and J. Dunn

1981 Birds of southern California: status and distribution. Los Angeles Audubon Soc., Los Angeles.

Grinnell, J., and A.H. Miller

The Distribution of the Birds of California. *Pacific Coast Avifauna* No. 27, published 1944 and reprinted by Artimisa Press, Lee Vining, California.

Holland, R.F.

1986 Preliminary Descriptions of the Terrestrial Natural Communities of California. State of California, The Resources Agency, Department of Fish and Game, Natural Heritage Division, Sacramento, California.

Kus, B.

2002 Least Bell's vireo (Vireo bellii pusillus). In California Partners in Flight. The riparian bird conservation plan: a strategy for reversing the decline of riparian-associated birds in California. Available at: http://www.prbo.org/calpif/htmldocs/riparian_v-2.html.

U.S. Fish and Wildlife Service (USFWS)

1998 Draft Recovery Plan for the Least Bell's Vireo. U.S. Fish and Wildlife Service, Portland, OR. 139 pgs.

U.S. Geological Survey (USGS)

1967a 7.5-minute Poway Topographic Quadrangle (Photorevised 1975)

1967b 7.5-minute Del Mar Topographic Quadrangle (Photorevised 1975)

1967c 7.5-minute La Jolla Topographic Quadrangle (Photorevised 1975)

Unitt, Philip

2004 San Diego County Bird Atlas. San Diego Natural History Museum. San Diego, CA.



PROJECT BIOLOGIST SIGNATURE PAGE

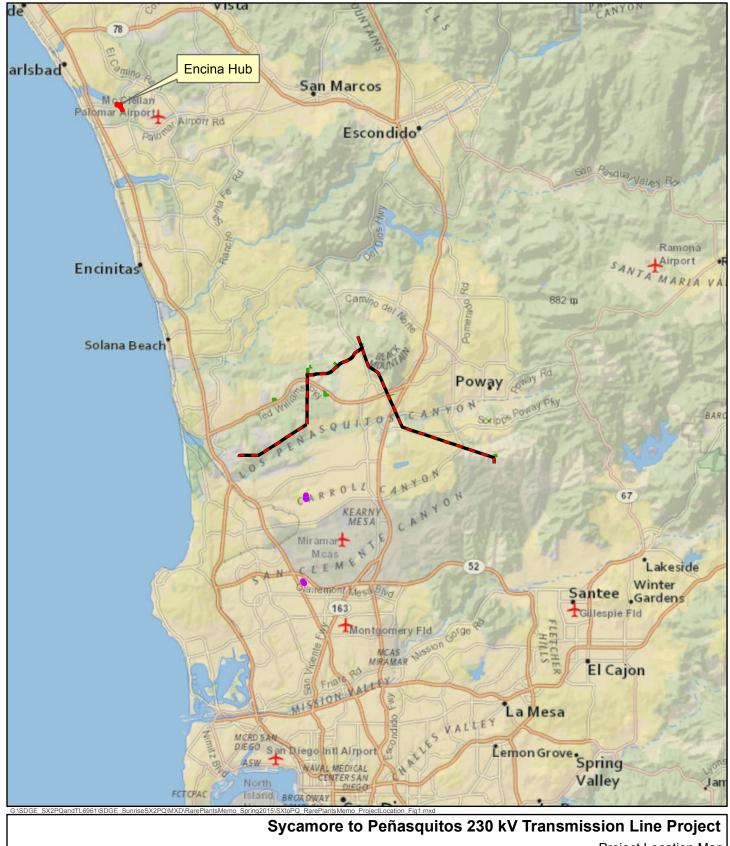
All biologists performing focused, protocol-level, least Bell's vireo (*Vireo bellii pusillus*) surveys for the main alignment portion of the proposed Sycamore to Peñasquitos Substation 230 kilovolt transmission line project (Proposed Project) were qualified to survey for this species. The undersigned Proposed Project biologists certify this report to be a complete and accurate account of the findings and conclusions of surveys for least Bell's vireo conducted for the Proposed Project during spring 2015.

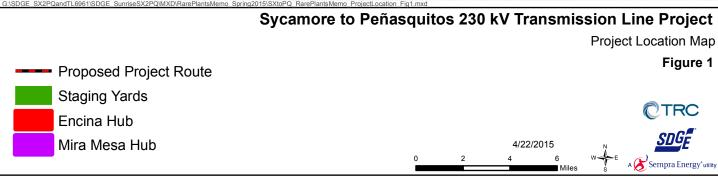
Darin Busby

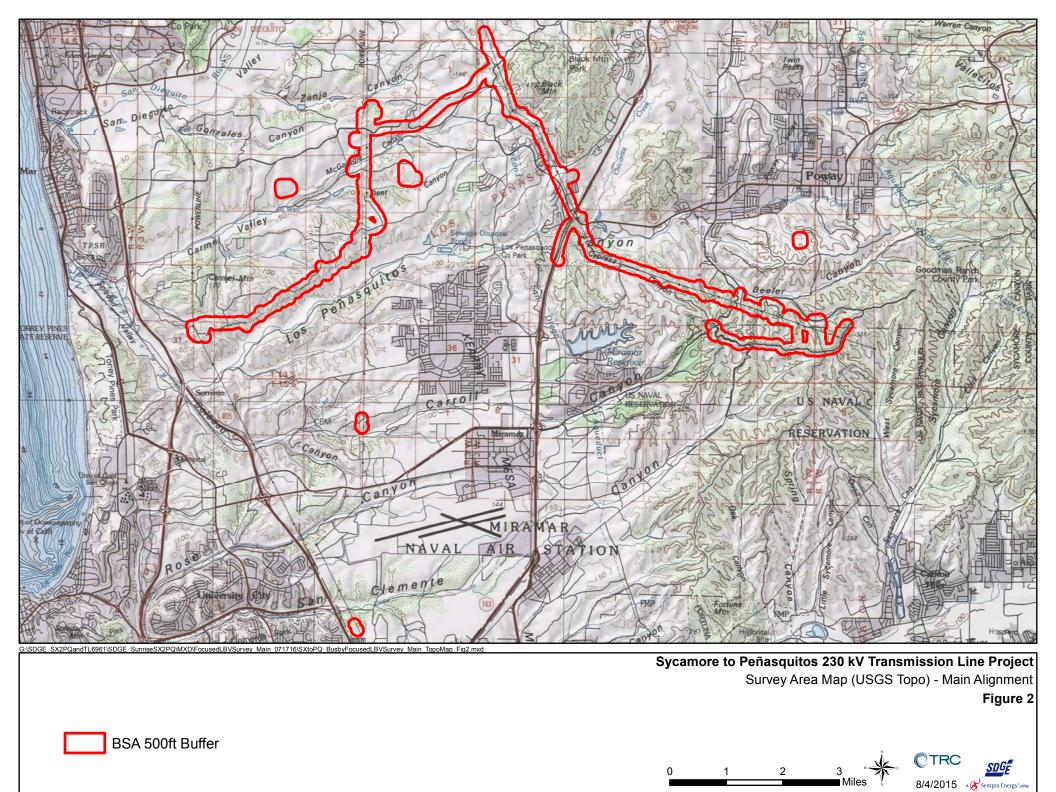
Owner/Principal Biologist Busby Biological Services, Inc. ESA Permit Number TE-115373-3

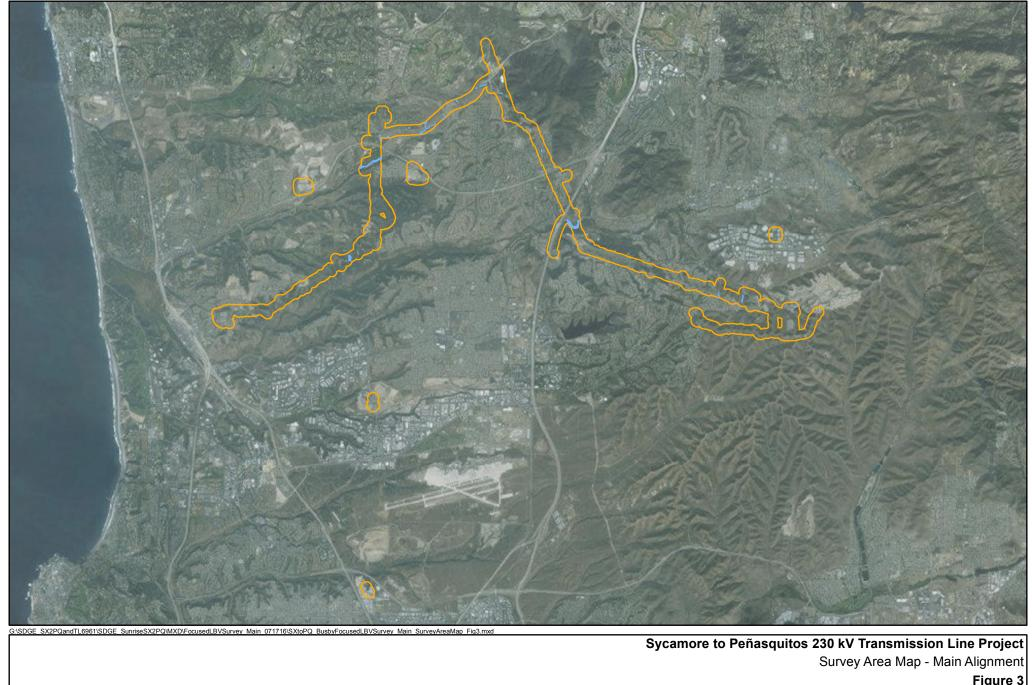
Laurie Gorman

Senior Biologist/Project Manager Busby Biological Services, Inc. ESA Permit Number TE-233367-2









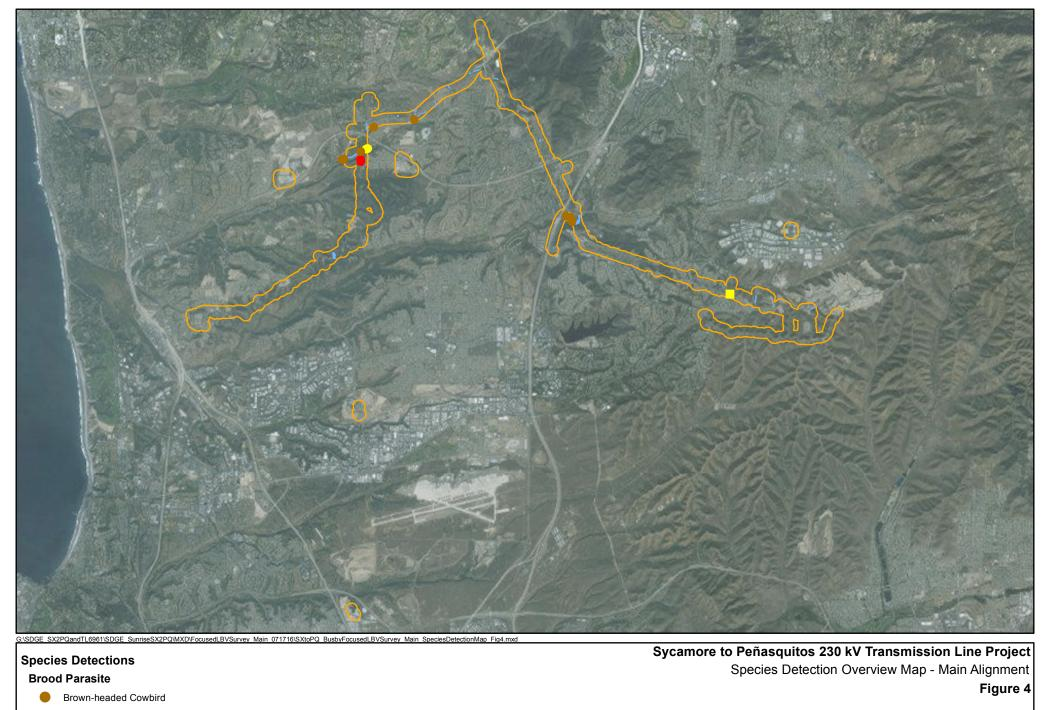
Potential Least Bell's Vireo Habitat BSA 500ft Buffer

Figure 3









Sensitive Species

Coastal California Gnatcatcher

Yellow Warbler

Yellow-breasted Chat

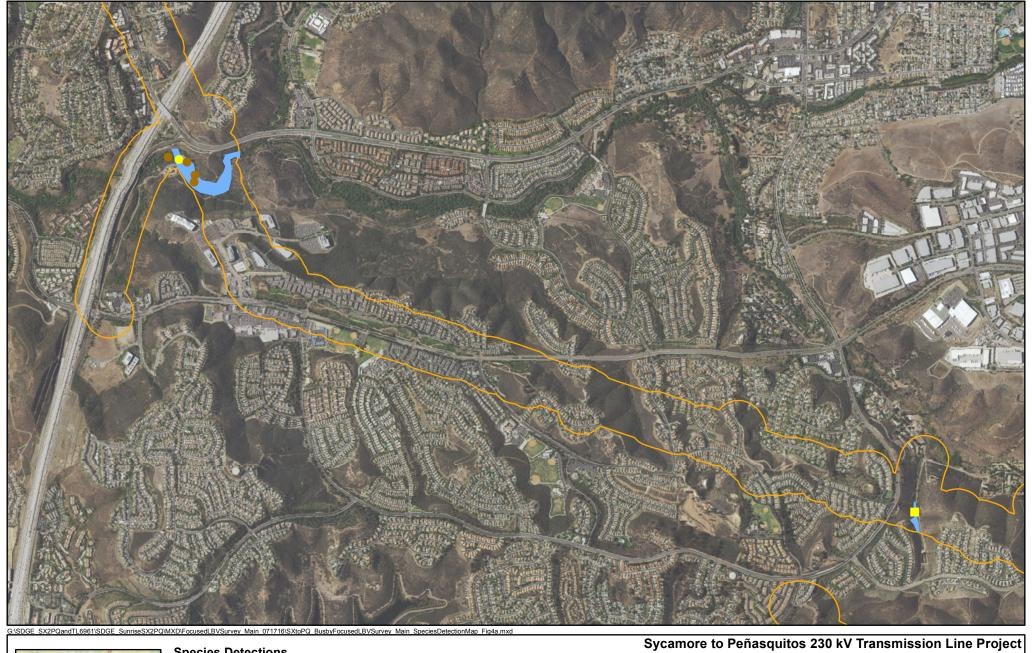
Potential Least Bell's Vireo Habitat

BSA 500ft Buffer









MIRAMAR MCAS 52

Species Detections

Brood Parasite

Brown-headed Cowbird

Sensitive Species

Coastal California Gnatcatcher

Yellow Warbler

Yellow-breasted Chat

Potential Least Bell's Vireo Habitat

BSA 500ft Buffer

Species Detection Map - Main Alignment

Figure 4a











Brood Parasite

Brown-headed Cowbird

Sensitive Species

Coastal California Gnatcatcher

Yellow Warbler

Yellow-breasted Chat

Potential Least Bell's Vireo Habitat

BSA 500ft Buffer

8/5/2015 A Sempra Energy util

Species Detection Map - Main Alignment

Figure 4b

ATTACHMENT 2 – Survey Conditions	
ATTACHMENT 2 - Survey Conditions	

Attachment 2 – Survey Conditions

Survey												
Round	Day #	Date	Time		Temp	Wind	Clouds		Surveyors			
#					(°F)	(mph)	(%)	Precip				
	1	4/14/15	Start	0720	64	0-2	70	0				
	'	4/14/13	End	1100	72	2-5	0	0				
1	2	4/15/15	Start	0615	51	0-2	0	0	Darin Busby &			
'		4/10/10	End	1100	75	0-2	0	0	Laurie Gorman			
	3	4/17/15	Start	0600	52	0-1	0	0				
	J	4/17/13	End	1100	74	0-2	0	0				
	1	4/27/15	Start	0600	53	0-1	0	0				
	'	4/2//10	End	1100	76	3-5	0	0				
2	2	4/28/15	Start	0600	55	0-1	0	0	Darin Busby			
		4/20/13	End	1040	79	3-5	0	0	Danin Dusby			
	3	4/29/15	Start	0610	52	0-1	10	0				
	3	4/23/13	End	1100	78	3-7	0	0				
	1	5/8/15	Start	0600	52	0-1	100	0				
	'	3/0/13	End	0845	51	0-2	100	0				
3	3 2	5/11/15	Start	0600	57	0-1	100	0	Darin Busby			
3			End	1100	71	0-3	20	0				
		5/12/15	Start	0545	58	0-1	100	0				
	3		End	1100	73	0-2	15	0				
	1	5/21/15	Start	0600	59	0-1	100	0	Darin Busby &			
	ı	5/21/15	End	1100	65	1-4	100	0				
4	2	5/22/15	Start	0600	60	3-5	80	0				
4			End	1100	68	3-8	80	0	Laurie Gorman			
	2	2	2	3	5/26/15	Start	0545	62	0-1	100	0	
	3	5/20/15	End	1100	70	0-1	100	0				
	1	6/2/15	Start	0615	62	0-1	100	0				
	'	0/2/13	End	1045	75	3-7	0	0				
5	2	6/3/15	Start	0545	61	0-1	100	0	Darin Busby			
3		0/3/13	End	1045	72	3-5	30	0	Danin Busby			
	3	6/9/15	Start	0600	68	2-3	100	0				
	3	0/9/13	End	1015	75	3-5	50	0				
	1	6/15/15	Start	0615	66	0-1	100	0				
	I	0/10/10	End	1100	68	3-6	100	0				
6	2	6/16/15	Start	0610	65	0-2	100	0	Laurie Gorman			
		0/10/13	End	1100	73	1-5	2	0	Laurie Guirran			
	3	6/24/15	Start	0600	66	0-1	100	0				
	J	0/24/13	End	1100	75	1-4	0	0				

Attachment 2 – Survey Conditions (Continued)

Survey						Wea	ther		
Round	_		Time		Temp	Wind	Clouds	Precip	Surveyors
#					(°F)	(mph)	(%)	riecip	
	1	7/1/15	Start	0550	69	0-1	95	0	
	'	7/1/13	End	1100	81	0-2	85	0	
7	2	7/2/15	Start	0615	68	0-1	100	0	Laurie Gorman
_ ′			End	1100	73	0-2	100	0	Laurie Gorman
	3	7/8/15	Start	0645	67	0-1	100	0	
	3	770/13	End	1100	71	0-3	50	0	
	1	7/23/15	Start	0615	69	0-1	100	0	
	'		End	1100	78	3-7	25	0	
8	2	2 7/24/15	Start	0600	66	0	100	0	Darin Busby
0 2	7/24/15	End	1030	77	3-5	0	0	Danin Busby	
	3	7/27/15	Start	0630	67	0-1	100	0	
	3	1/21/13	End	1100	76	3-8	10	0	

ATTACHMENT 3 – Wildlife Species Detected	

Attachment 3 - Wildlife Species Detected

INVERTEBRATES					
Class Insecta		Insects			
Order Lepidoptera		Butterflies			
Family Danaidae		Milkweed Butterflies			
<u> </u>	Danaus plexippus	Monarch Butterfly			
Family Hesperiidae	, , ,	Firetips and Skippers			
	Pyrgus communis	Common Checkered-skipper			
		Harvesters, Coppers, Hairstreaks, and			
Family Lycaenidae		Blues			
	Plebejus acmon	Acmon Blue			
Family Pieridae		White Butterflies			
	Anthocharis sara	Sara's Orangetip			
	Pieris rapae	Cabbage White			
Family Riodinidae		Metalmarks			
	Apodemia virgulti	Behr's Metalmark			
Class Sauropsida		Reptiles			
Order Squamata		Snakes and Lizards			
Family Phrynosomat	idae	Spiny Lizards			
	Uta stansburiana	Common Side-blotched Lizard			
VERTEBRATES					
Class Aves		Birds			
Order Galliformes		Gallinaceous Birds			
Family Odontophoric	lae	New World Quail			
Tunning Guidinophionia	Callipepla californica	California Quail			
Family Accipitridae		Hawks, Kites, Eagles, and Allies			
,	Accipiter cooperii	Cooper's Hawk			
	Buteo jamaicensis	Red-tailed Hawk			
Order Charadriiforme		Shorebirds, Gulls, Auks, and Allies			
Family Charadriidae		Plovers			
,	Charadrius vociferous	Killdeer			
Order Columbiforme		Pigeons and Doves			
Family Columbidae		Pigeons and Doves			
<u> </u>	Columba livia	Rock Pigeon			
	Zenaida macroura	Mourning Dove			
Order Apodiformes		Swifts and Hummingbirds			
Family Apodidae		Swifts			
<u> </u>	Aeronautes saxatalis	White-throated Swift			
Family Trochilidae		Hummingbirds			
•	Calypte anna	Anna's Hummingbird			
	Calypte costae	Costa's Hummingbird			
		Allen's Hummingbird			
	Seiaspnorus sasin				
Order Piciformes	Selasphorus sasin				
	Selaspnorus sasin	Woodpeckers and Allies			
Order Piciformes Family Picidae	Melanerpes formicivorus				

Attachment 3 - Wildlife Species Detected (Continued)

Order Passeriformes	6	Perching Birds
Family Tyrannidae		Tyrant Flycatchers
	Contopus sordidulus	Western Wood-Pewee
	Empidonax difficilis	Pacific-slope Flycatcher
	Sayornis nigricans	Black Phoebe
	Sayornis saya	Say's Phoebe
	Myiarchus cinerascens	Ash-throated Flycatcher
	Tyrannus vociferans	Cassin's Kingbird
Family Vireonidae		Vireos
	Vireo gilvus	Warbling Vireo
Family Corvidae		Crows and Jays
	Aphelocoma californica	Western Scrub-Jay
Family Alaudidae		Larks
	Eremophila alpestris actia	California horned lark
	Corvus brachyrhynchos	American Crow
	Corvus corax	Common Raven
Family Hirundinidae		Swallows
	Stelgidopteryx serripennis	Northern Rough-winged Swallow
	Hirundo pyrrhonota	Cliff Swallow
Family Paridae		Chickadees and Titmice
	Baeolophus inornatus	Oak Titmouse
Family Aegithalidae		Bushtits
	Psaltriparus minimus	Bushtit
Family Troglodytida	9	Wrens
	Thryomanes bewickii	Bewick's Wren
	Troglodytes aedon	House Wren
Family Regulidae		Kinglets
	Regulus calendula	Ruby-crowned Kinglet
Family Sylviidae		Gnatcatchers
	Polioptila caerulea	Blue-gray Gnatcatcher
	Polioptila californica	Coastal California Gnatcatcher
Family Timaliidae		Babblers
	Chamaea fasciata	Wrentit
Family Mimidae		Mockingbirds and Thrashers
	Mimus polyglottos	Northern Mockingbird
	Toxostoma redivivum	California Thrasher
Family Sturnidae		Starlings
	Sturnus vulgaris	European Starling
Family Parulidae		Wood-Warblers
	Vermivora celata	Orange-crowned Warbler
	Dendroica petechia	Yellow Warbler
	Dendroica coronata	Yellow-rumped Warbler
	Geothlypis trichas	Common Yellowthroat
	Wilsonia pusilla	Wilson's Warbler
	Icteria virens	Yellow-breasted Chat

Attachment 3 - Wildlife Species Detected (Continued)

Family Emberizidae		Emberizids
,	Pipilo maculatus	Spotted Towhee
	Pipilo crissalis	California Towhee
	Aimophila ruficeps	Rufous-crowned Sparrow
	Melospiza melodia	Song Sparrow
Family Cardinalidae		Cardinals and Allies
,	Pheucticus melanocephalus	Black-headed Grosbeak
	Passerina caerulea	Blue Grosbeak
Family Icteridae		Blackbirds
•	Agelaius phoeniceus	Red-winged Blackbird
	Molothrus ater	Brown-headed Cowbird
	Icterus cucullatus	Hooded Oriole
Family Fringillidae		Fringilline and Cardueline Finches and Allies
	Carpodacus mexicanus	House Finch
	Carduelis psaltria	Lesser Goldfinch
Family Passeridae		Old World Sparrows
	Passer domesticus	House Sparrow
Family Estrildidae		Estrildid Finches
	Lonchura puntulata	Scaly-breasted Munia
Class: Mammalia		Mammals
Order Lagomorpha		Rabbits, Hares, and Pikas
Family Leporidae	·	Rabbits and Hares
	Sylvilagus audubonii	Desert Cottontail
Order Rodentia		Rodents
Family Sciuridae		Squirrels and Chipmunks
	Spermophilus beecheyi	California Ground Squirrel
Order Carnivora		Carnivores
Family Canidae		Dogs and foxes
	Canis familiaris	Domestic Dog
	Canis latrans	Coyote
Family Procyonidae	T	Raccoons and Relatives
	Procyon lotor	Raccoon
Family Felidae	T	Cats
	Felis rufus	Bobcat
Order Perissodactyla		Odd-toed Ungulates
Family Equidae	Ι	Horses, Donkeys, and Zebras
	Equus caballus	Domestic Horse
Order Artiodactyla		Even-toed Ungulates
Family Cervidae		Deer and Elk
•	Odocoileus hemionus	Mule Deer

ATTACHMENT 4 – Incidental Special-Status Species Detected						

Attachment 4 - Incidental Special-Status Species Detected

Survey #	Date	Species	Status**	# of	GPS Location (D	Decimal Degrees)
		Type*		Individuals	Northing	Easting
1	4/14/15	YEWA	SSC	1	32.962612	-117.167205
3	5/8/15	YBCH	SSC	1	32.925586	-117.054804
4	5/22/15	YEWA	SSC	1	32.962538	-117.167683
6	6/15/15	CAGN	FT; SSC	1	32.959788	-117.169334
7	7/2/15	CAGN	FT; SSC	1	32.959354	-117.169291
7	7/2/15	YEWA	SSC	1	32.945424	-117.104945

^{*}Species Codes: YBCH = yellow-breasted chat (*Icteria virens*); YEWA = yellow warbler (*Dendroica petechia*); CAGN = coastal California gnatcatcher (*Polioptila californica californica*)

^{**}Status: SSC = California Department of Fish and Wildlife California - Species of Special Concern; FT = United States Fish and Wildlife Service - Federally Threatened