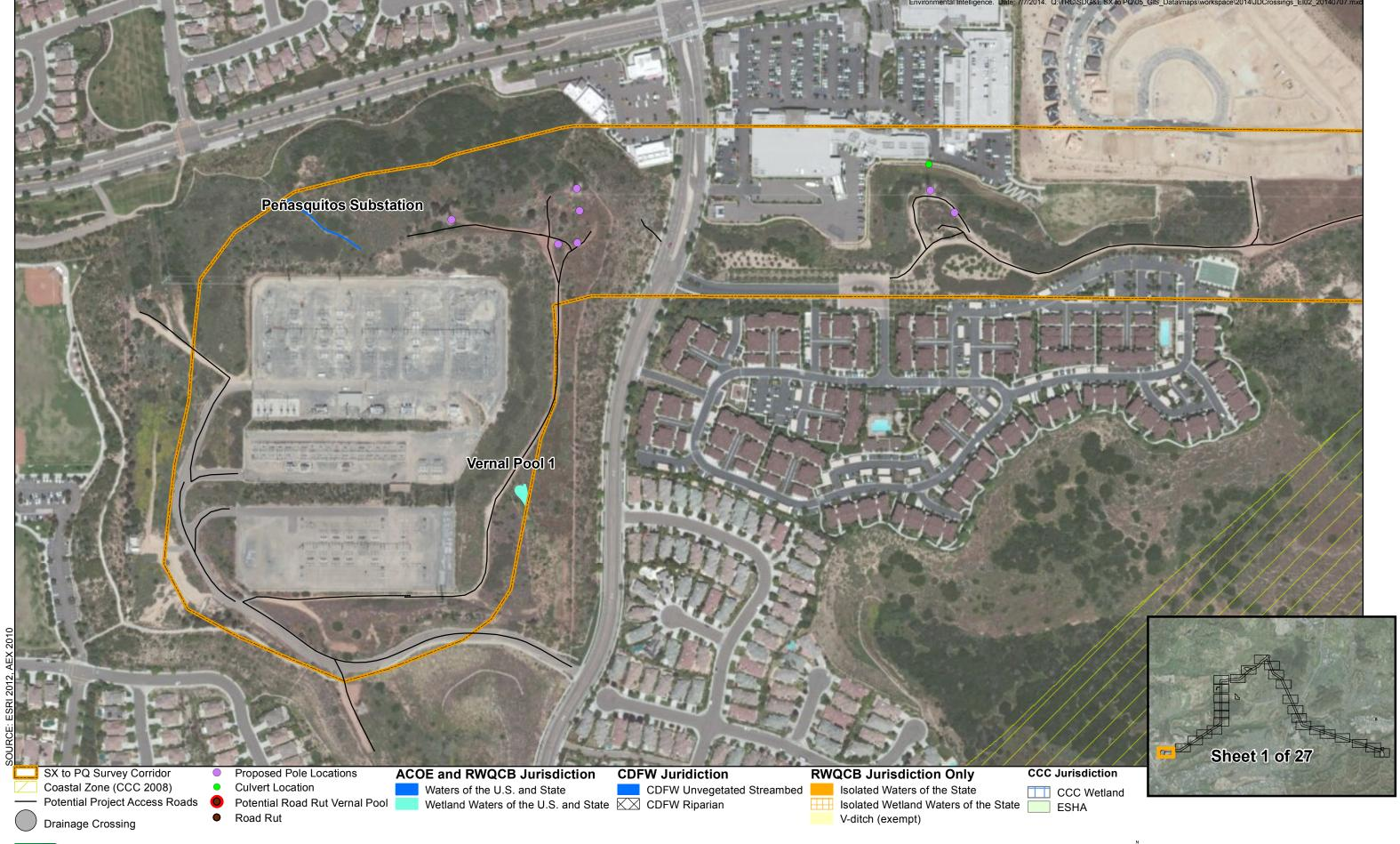
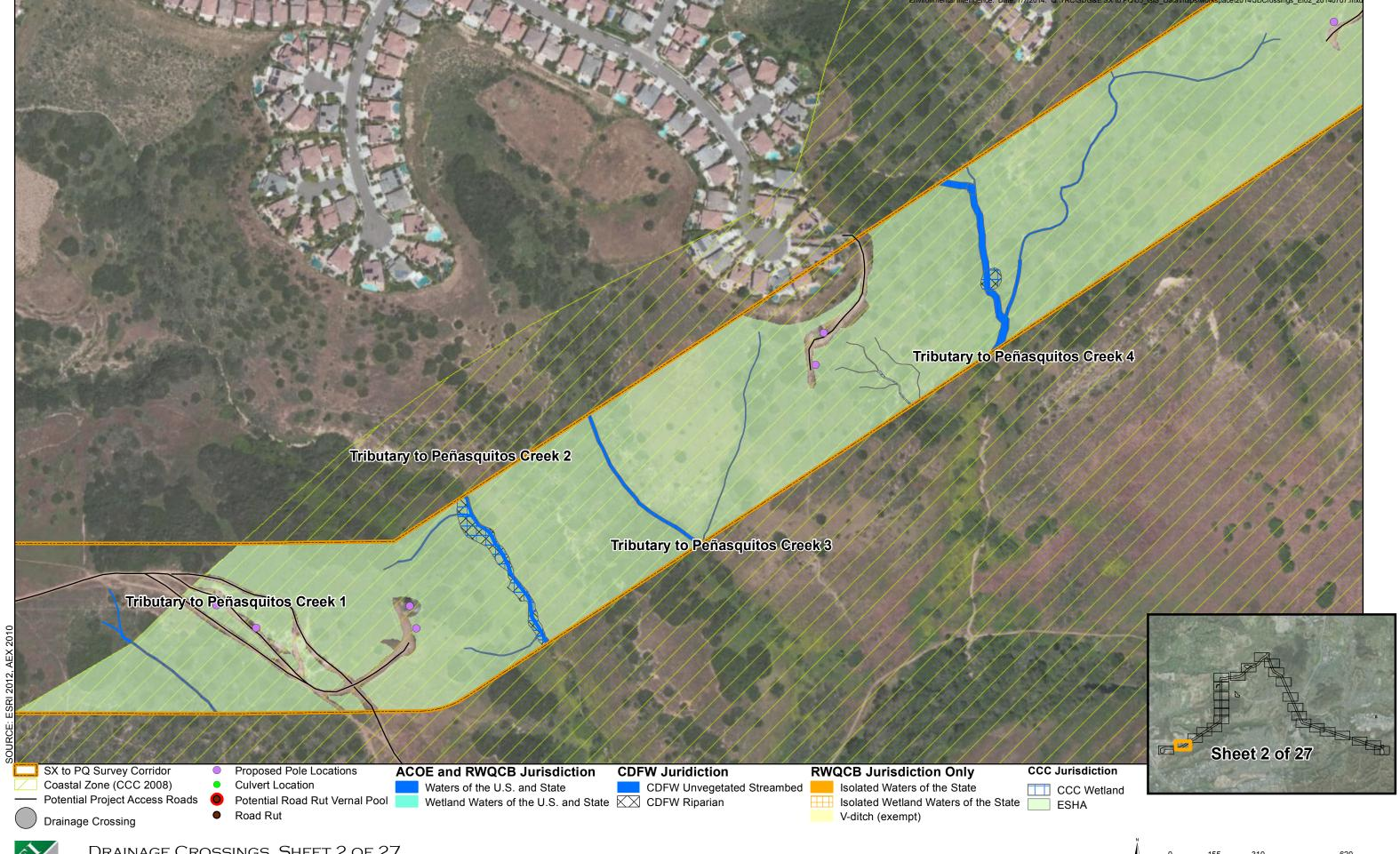
The following drainage crossings occur within the Sycamore to Peñasquitos Project Area and are shown on the attached maps:

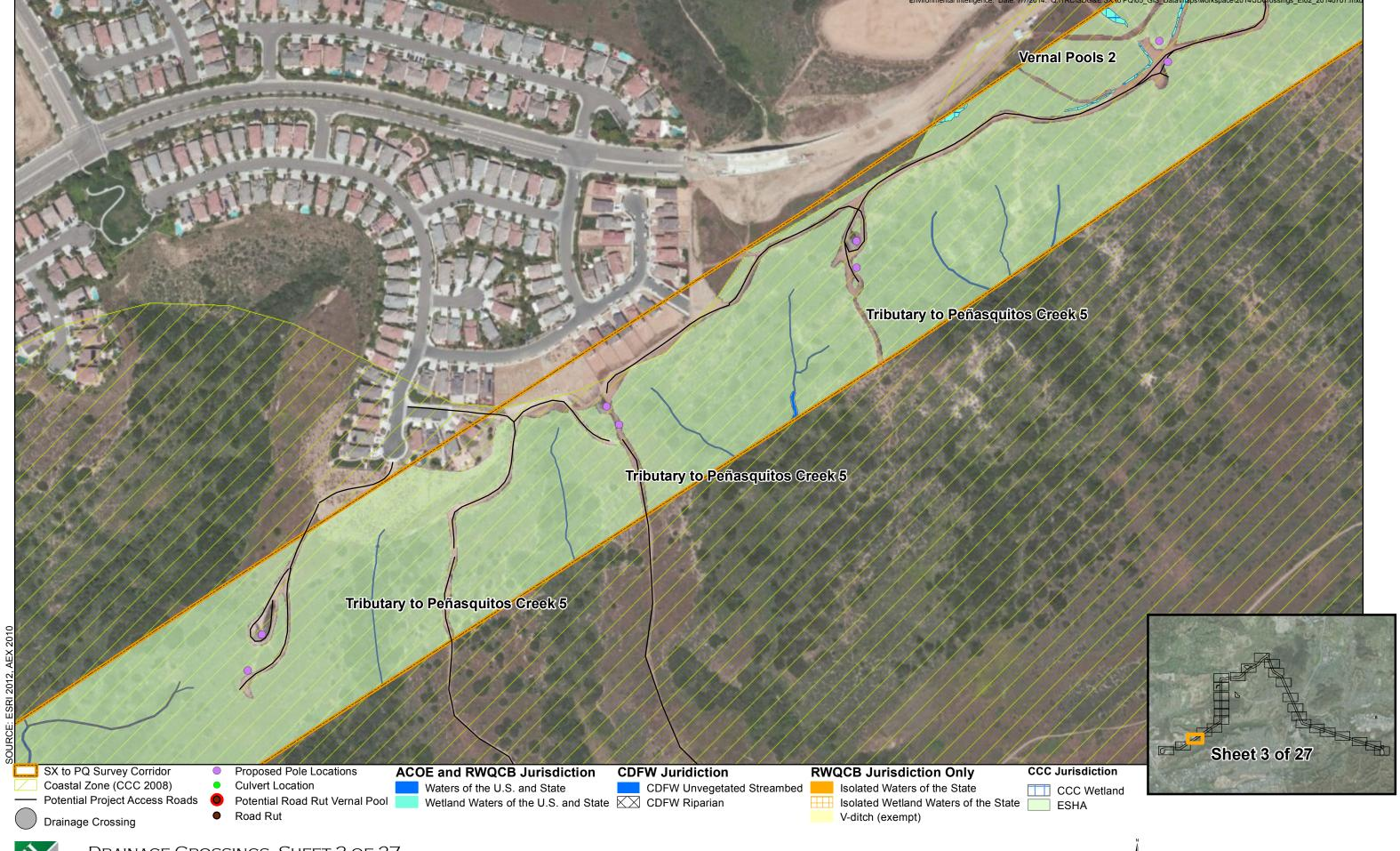
Id	Longitude	Latitude	Drainage Crossing Type	Jurisdiction	Map Book Page
1	-117.1693766	32.93827625	Culverted	Non Wetland Water of US	6
2	-117.1694741	32.93896244	Natural	Non Wetland Water of US	6
3	-117.1693386	32.93891457	Natural	Non Wetland Water of US	6
4	-117.1692293	32.93885073	Culverted	Non Wetland Water of US	6
5	-117.1690535	32.93891991	Natural	Non Wetland Water of US	6
6	-117.1695344	32.94033509	Natural	Non Wetland Water of US	6
7	-117.1693722	32.94082523	Natural	Non Wetland Water of US	6
8	-117.1691829	32.95281893	Natural	Non Wetland Water of US	8
9	-117.1694179	32.95465443	Natural	Wetland Water of the US	9
10	-117.1690537	32.96598346	Culverted	Non Wetland Water of US	10
11	-117.1525489	32.97155738	Bridged	Wetland Water of the US	12
12	-117.1518609	32.97116665	Culverted	Wetland Water of the US	12
13	-117.1350456	32.9827104	Bridged	Non Wetland Water of US	14
14	-117.1297638	32.98431411	Culverted	Non Wetland Water of US	14
15	-117.122126	32.9744218	Culverted	Non Wetland Water of US	16
16	-117.0545432	32.92526712	Natural	Non Wetland Water of US	25
17	-117.046786	32.9234946	Culverted	Non Wetland Water of US	25
18	-117.0464223	32.92543266	Culverted	Non Wetland Water of US	25

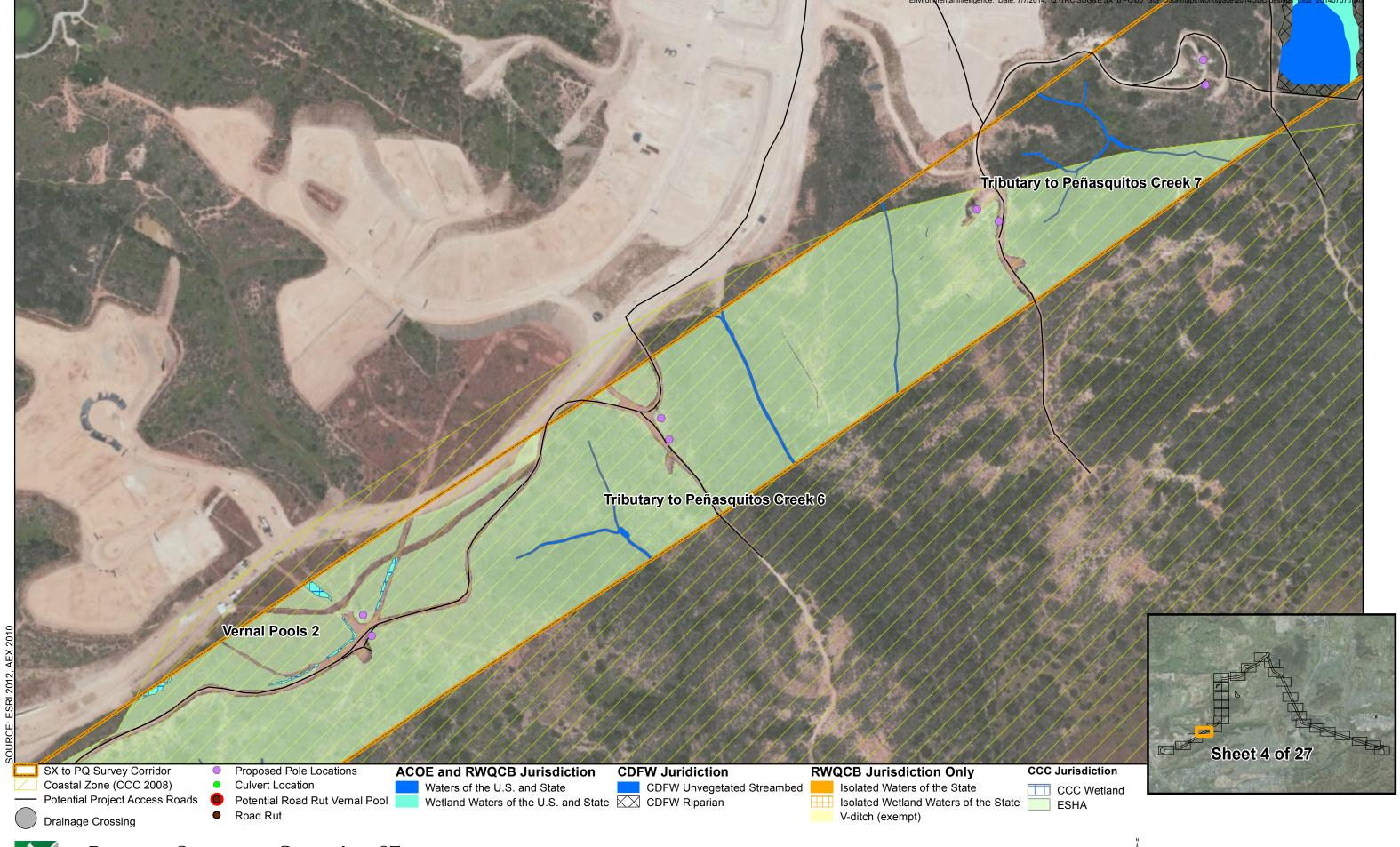




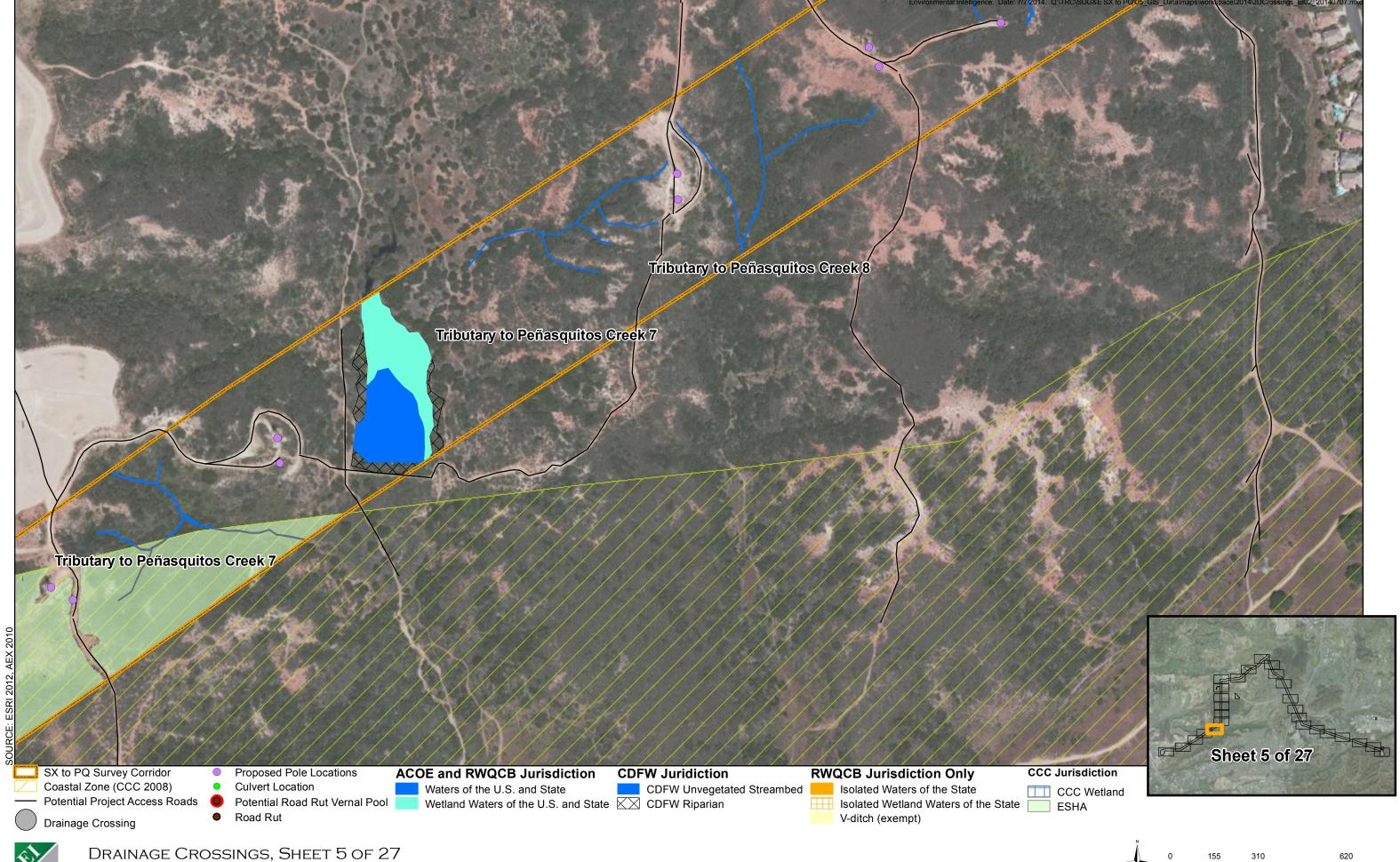


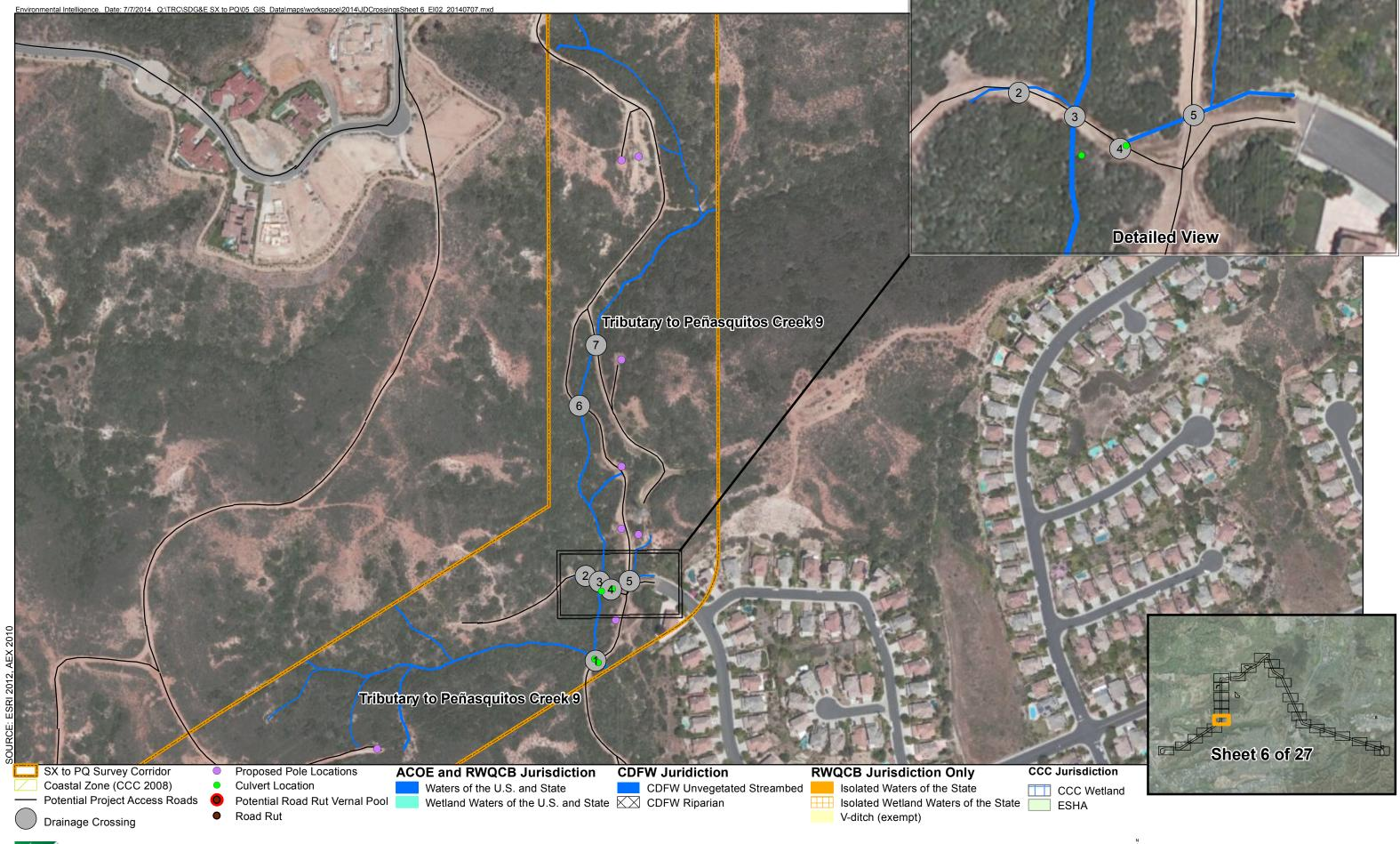




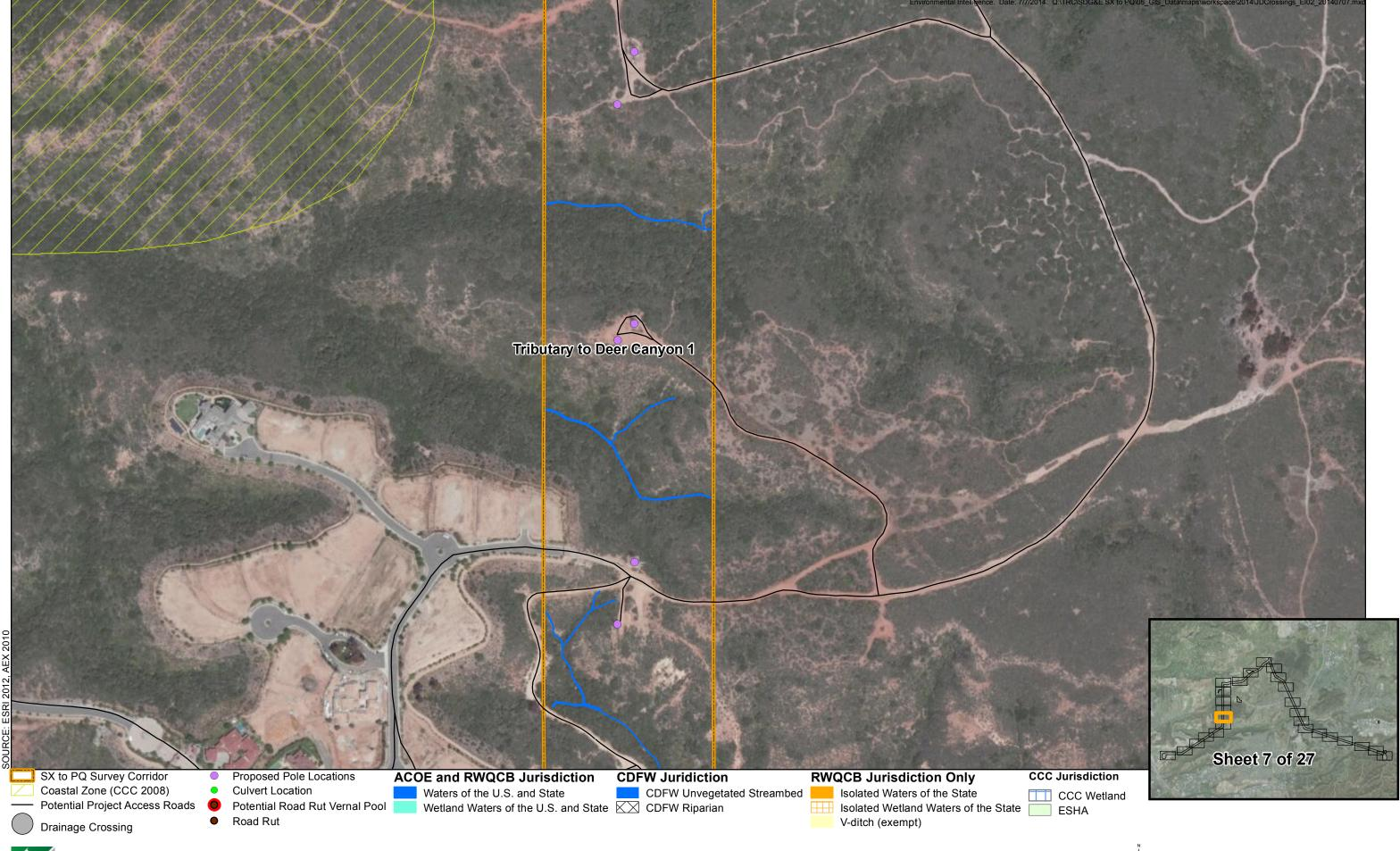




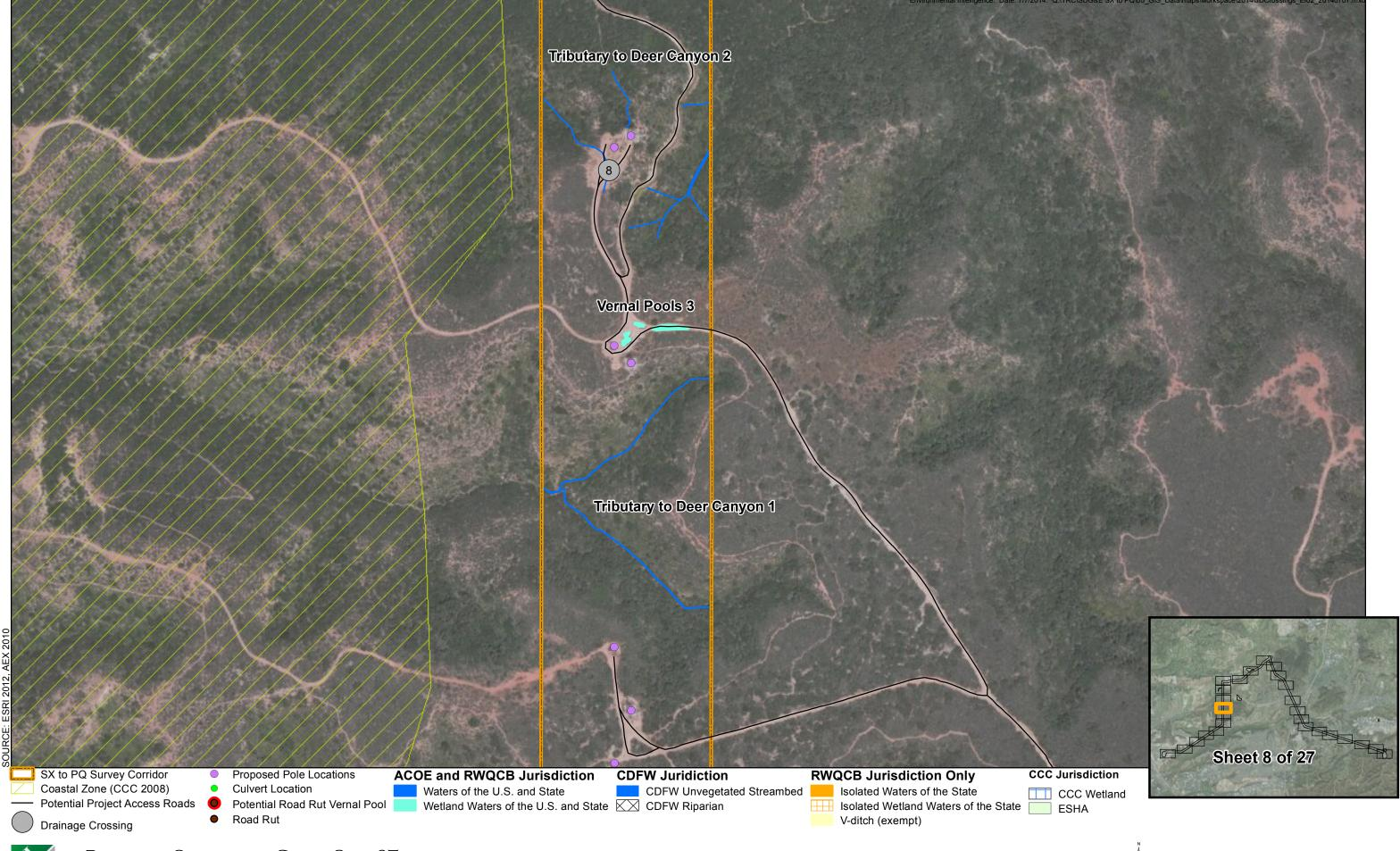


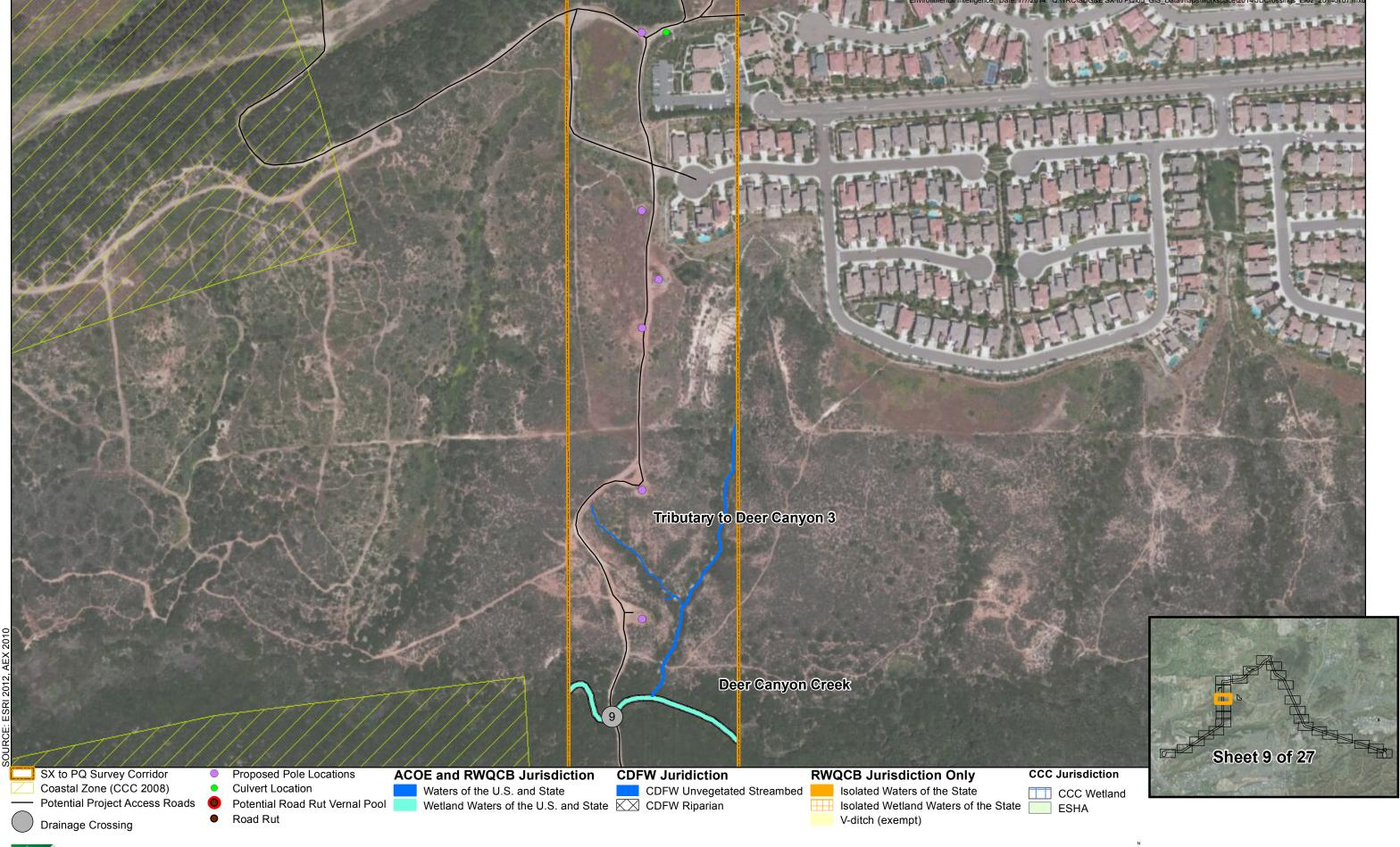


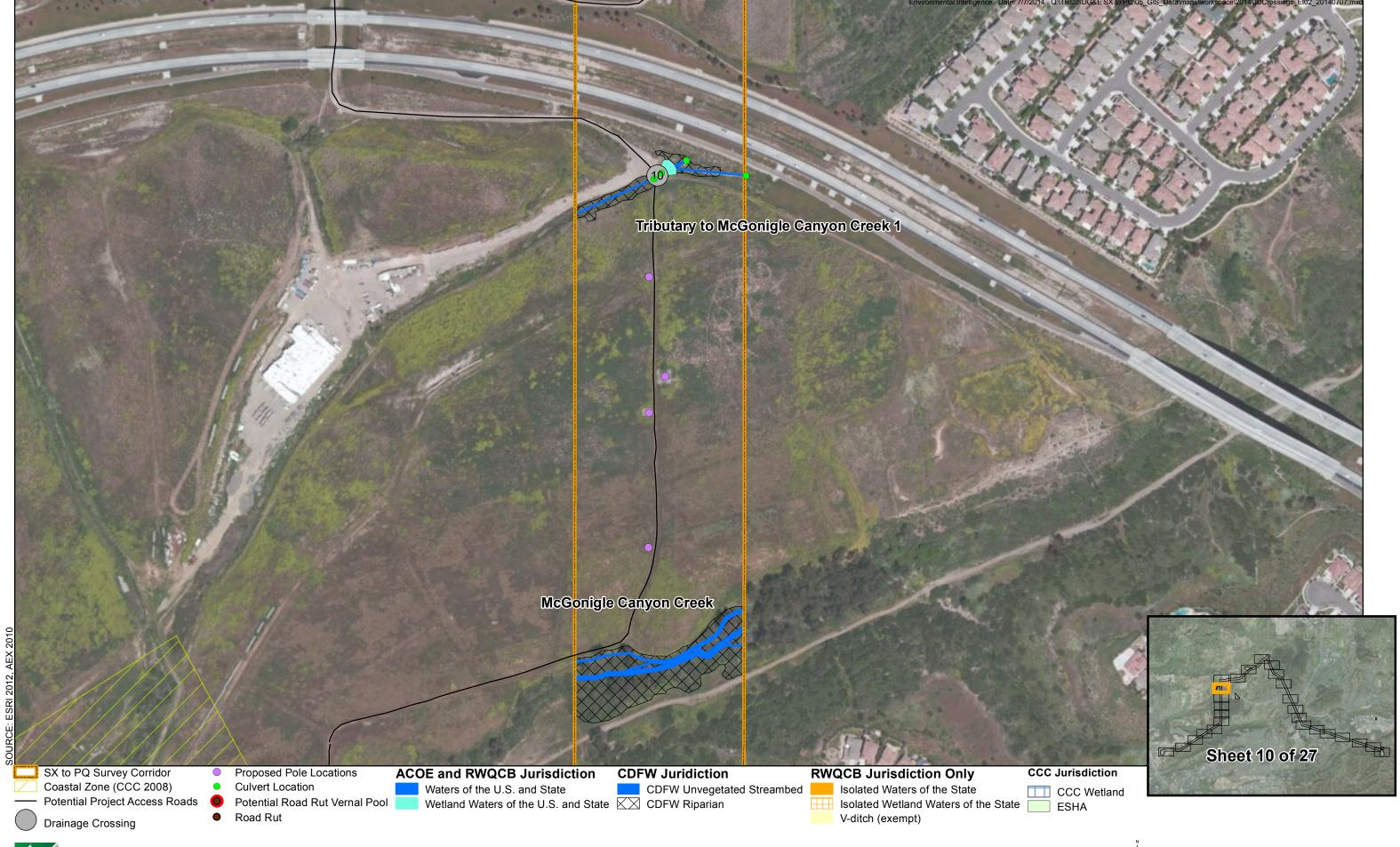




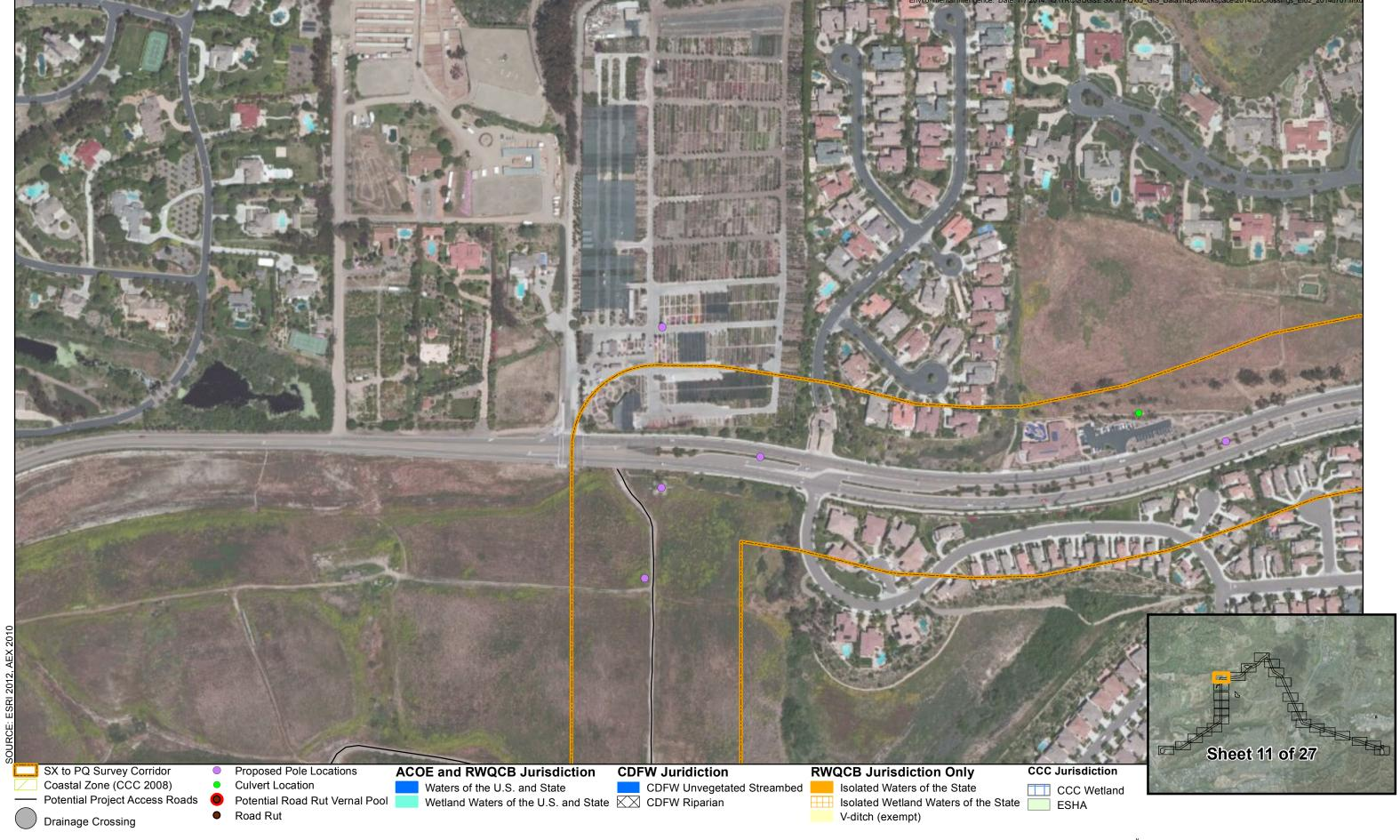






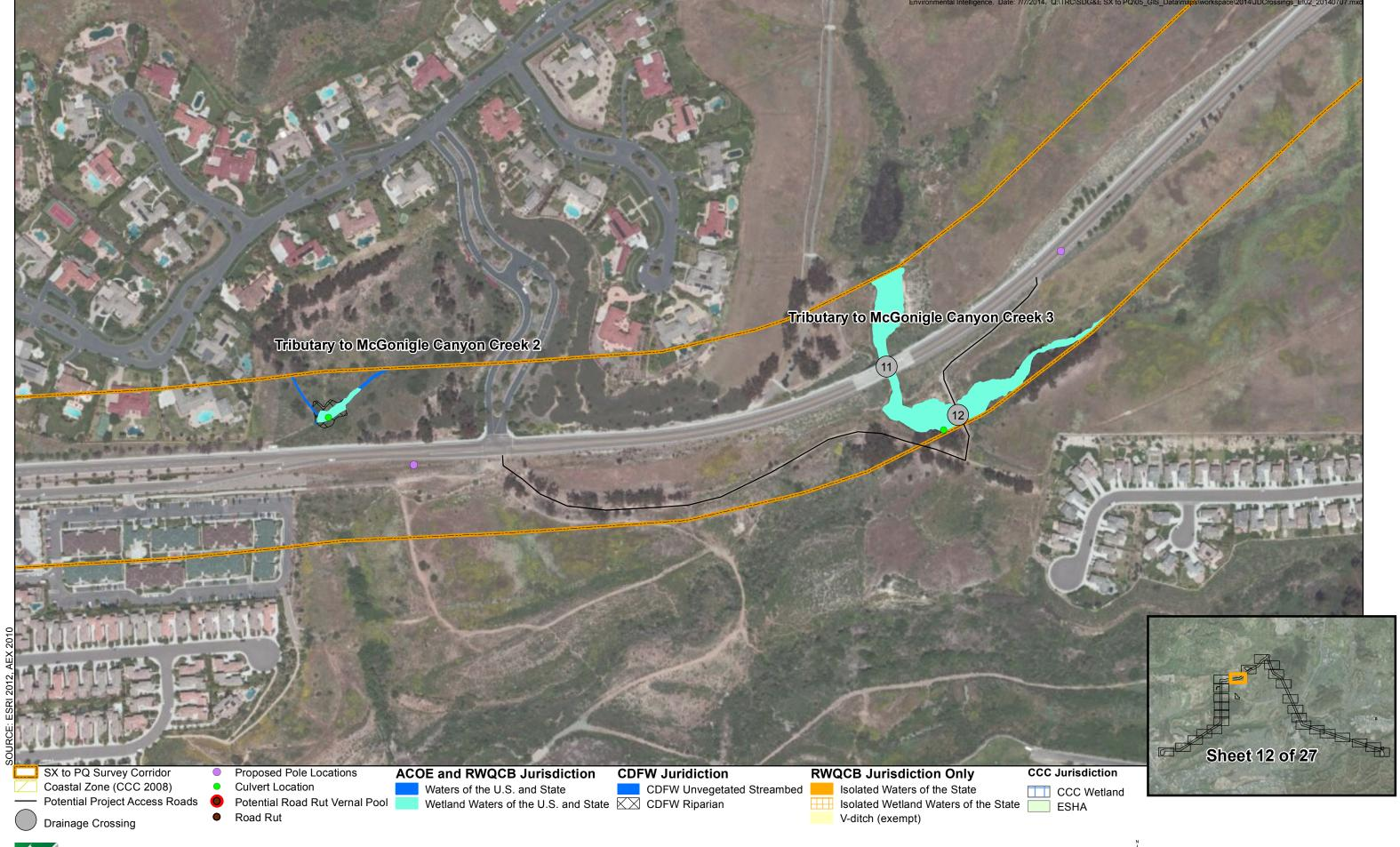








Drainage Crossings, Sheet 11 of 27
SDG&E - Sycamore to Peñasquitos | San Diego County, CA





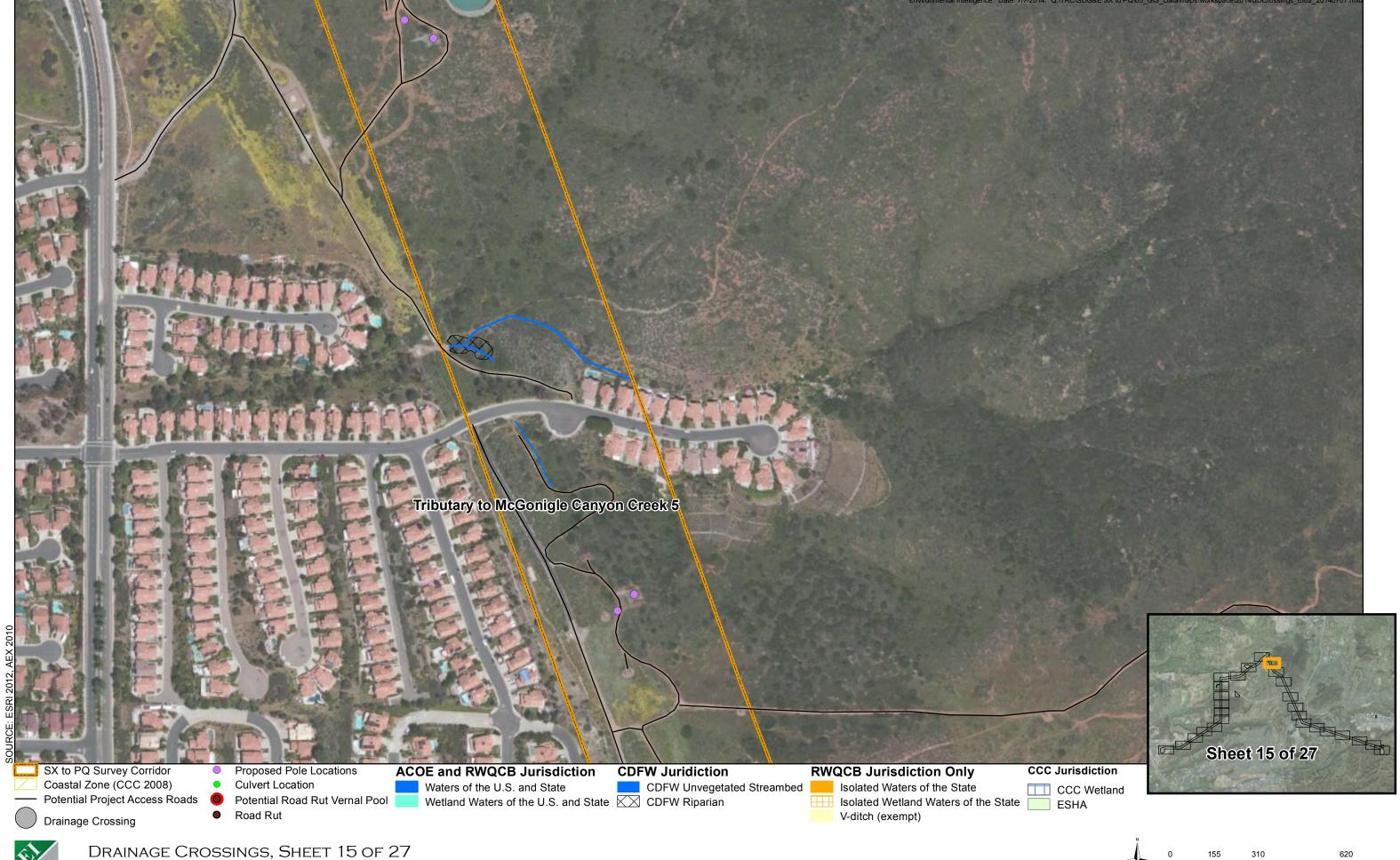
0 155 310 620



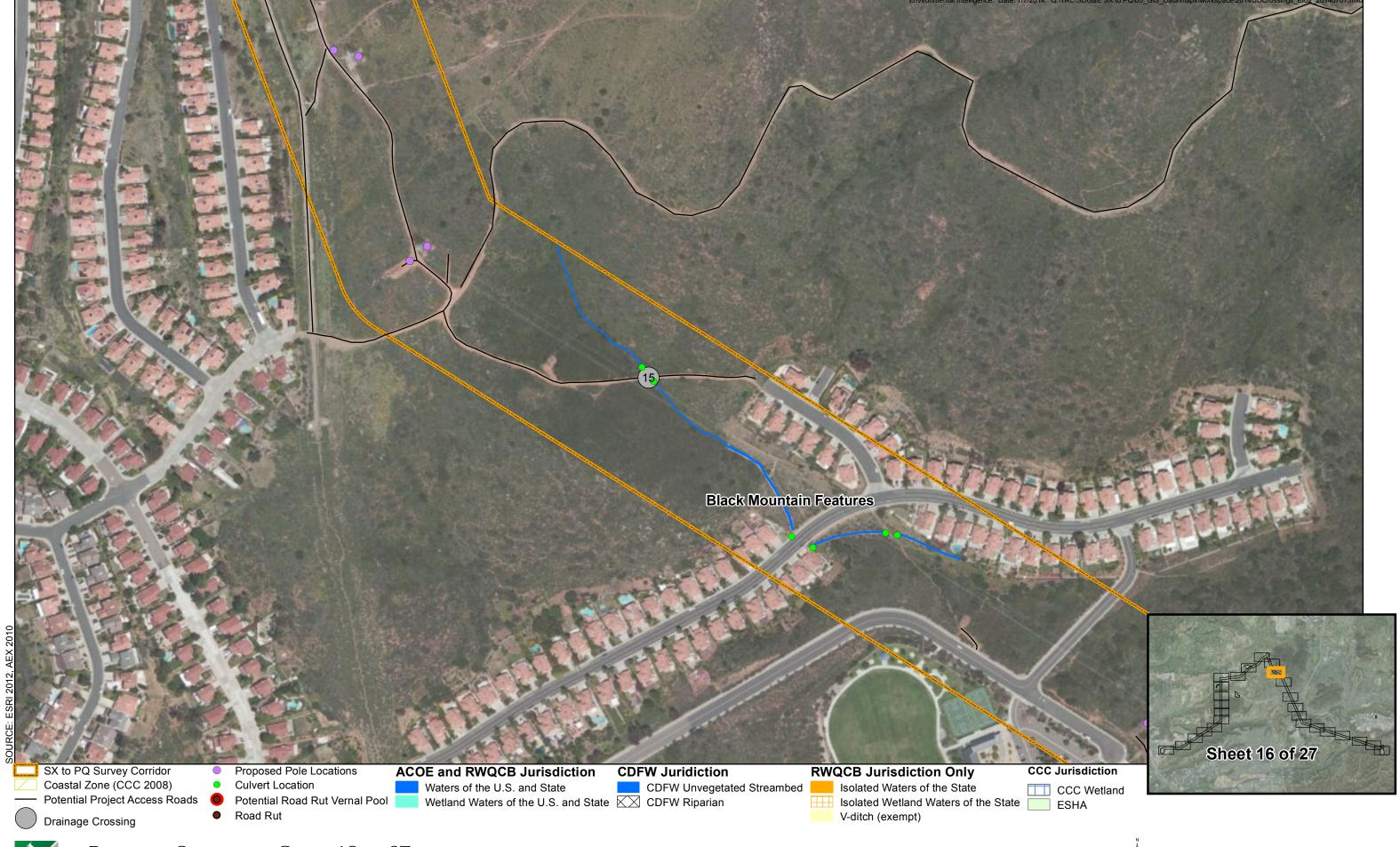








SDG&E - SYCAMORE TO PEÑASQUITOS | SAN DIEGO COUNTY, CA







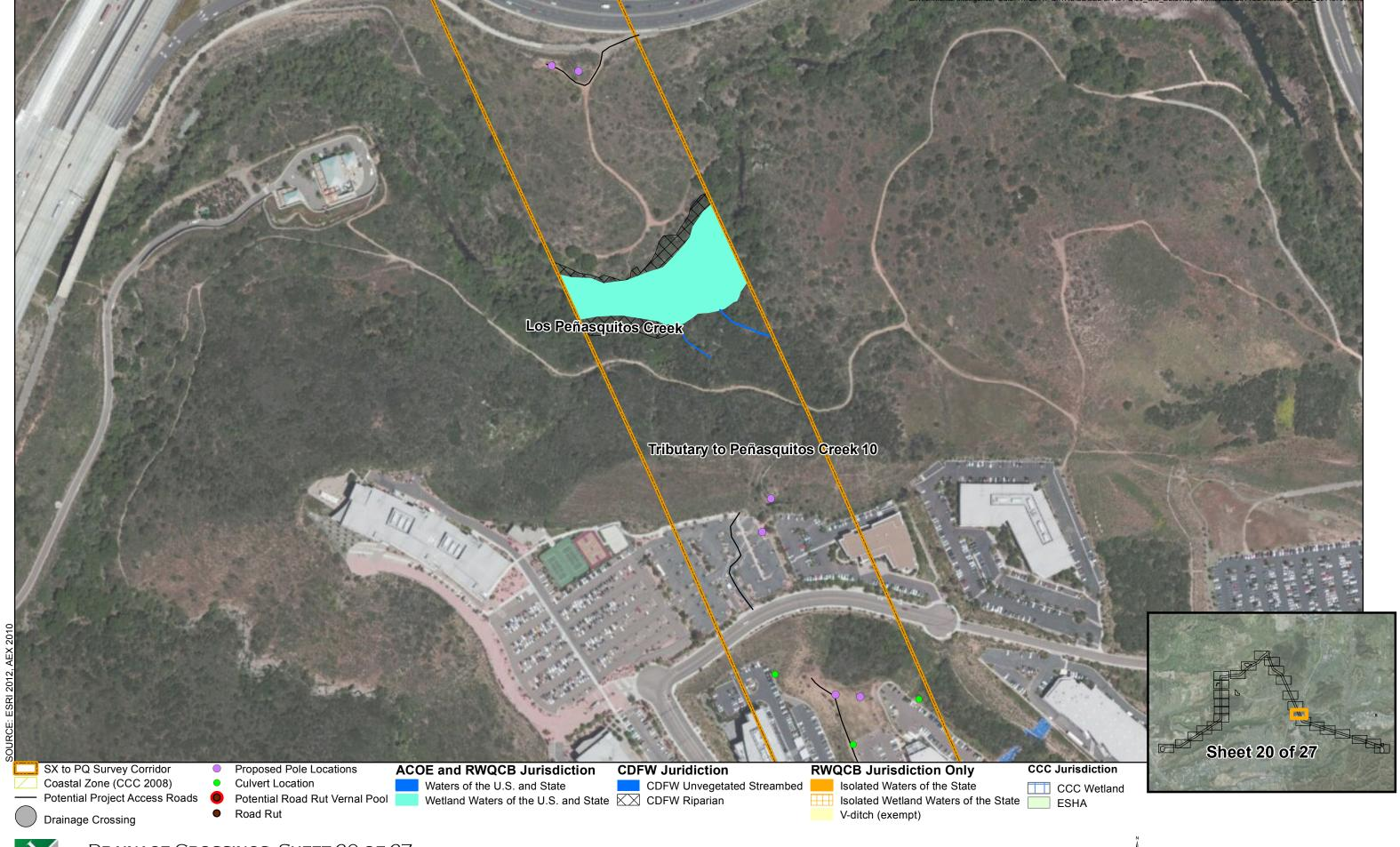




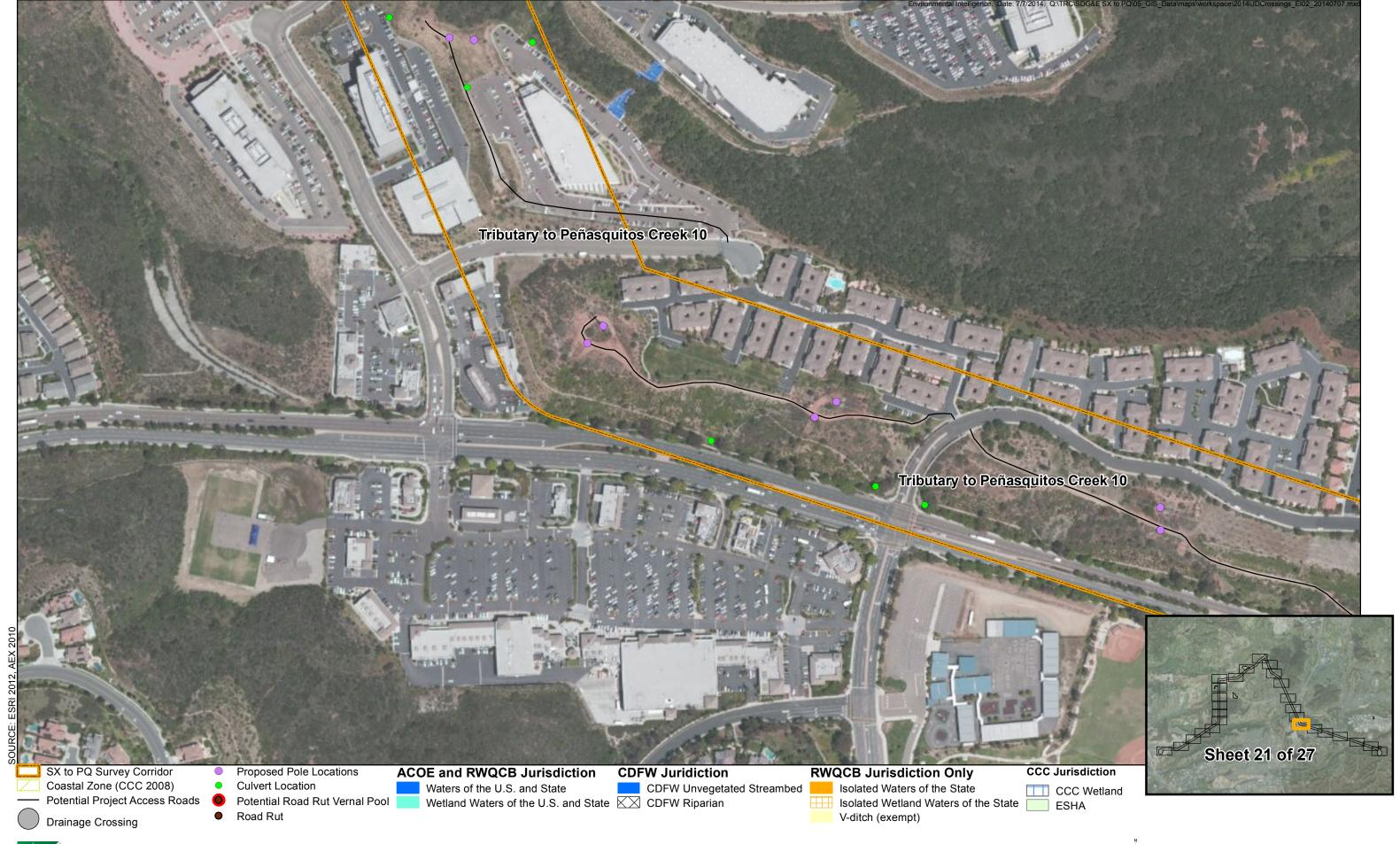








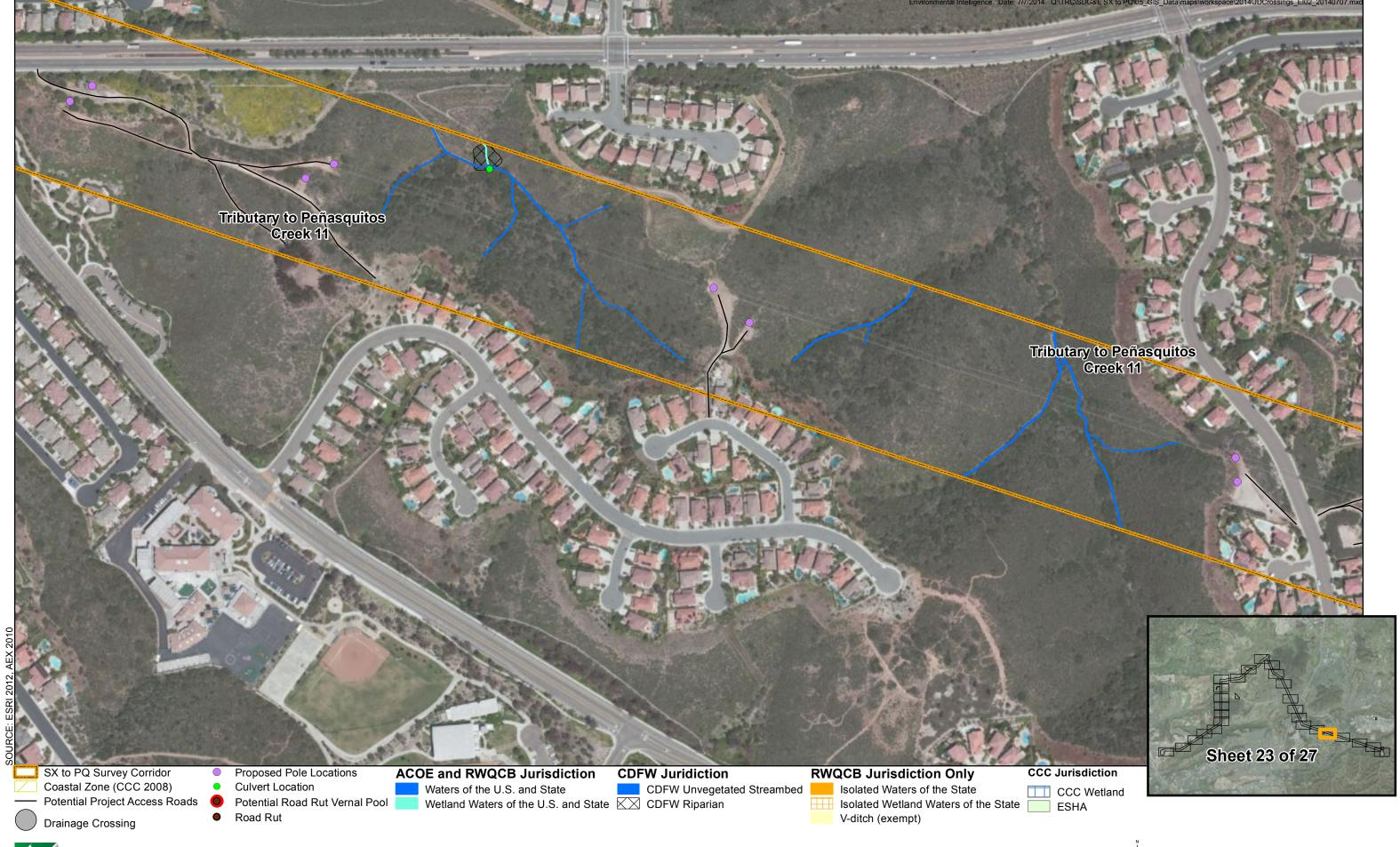




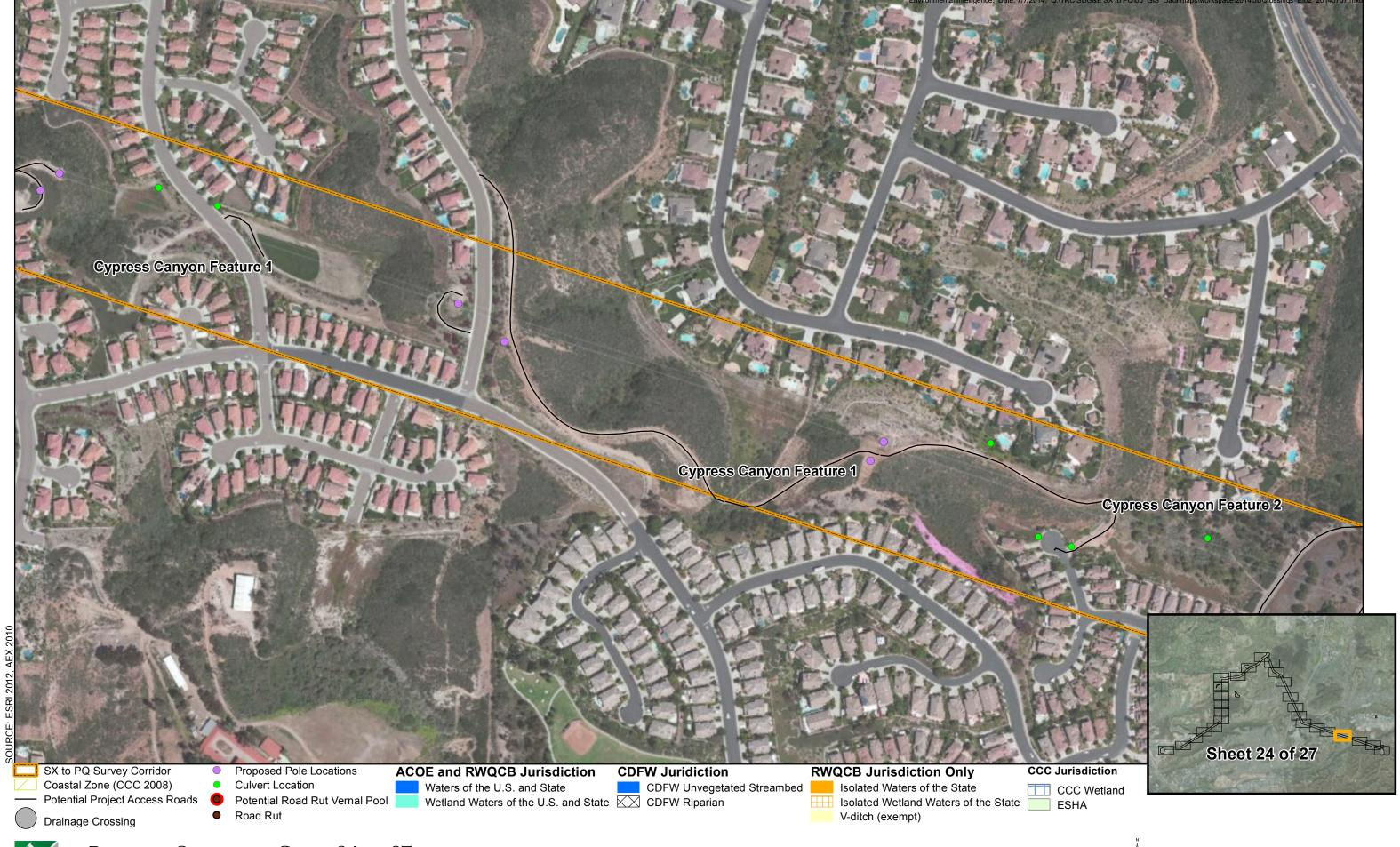




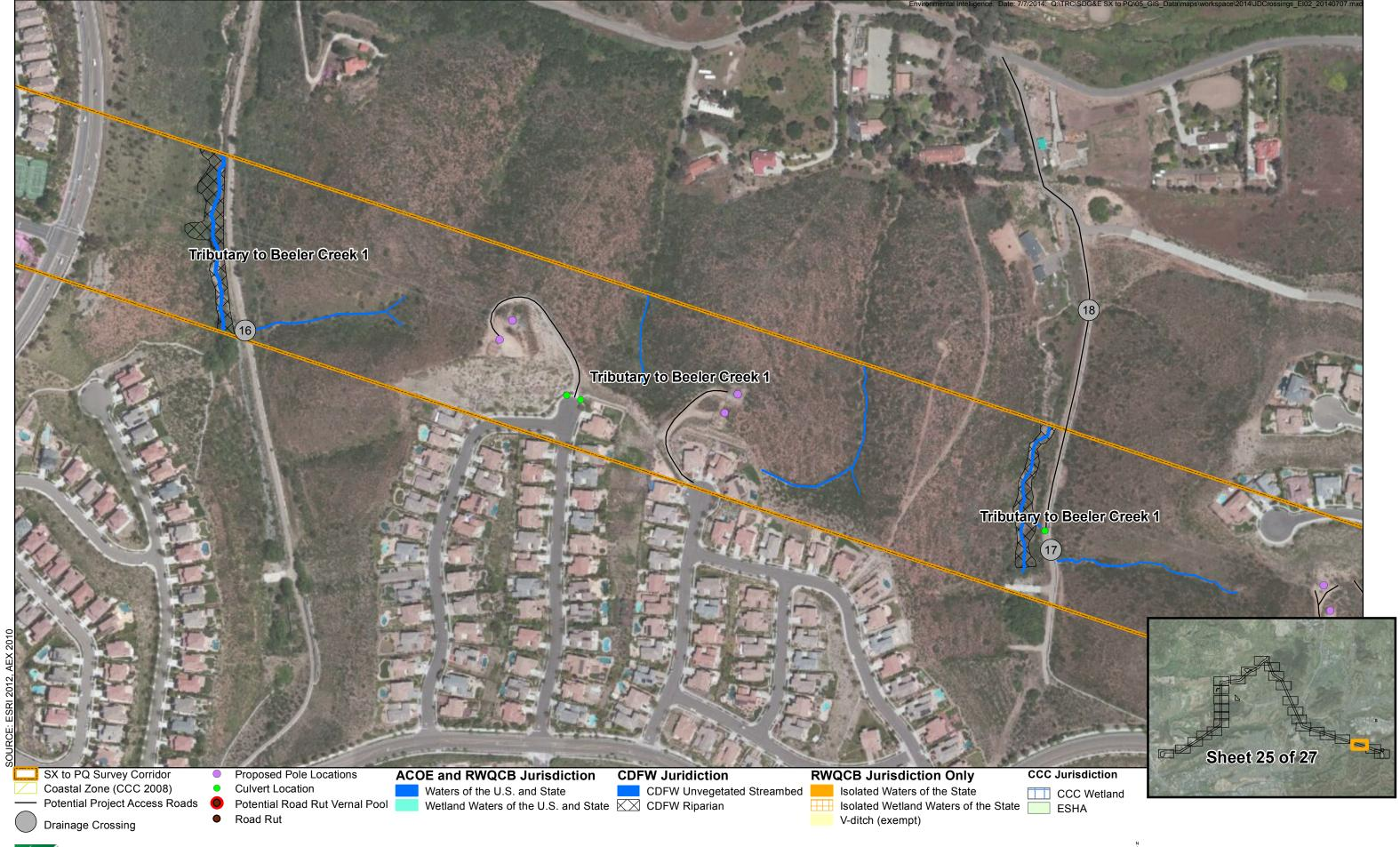




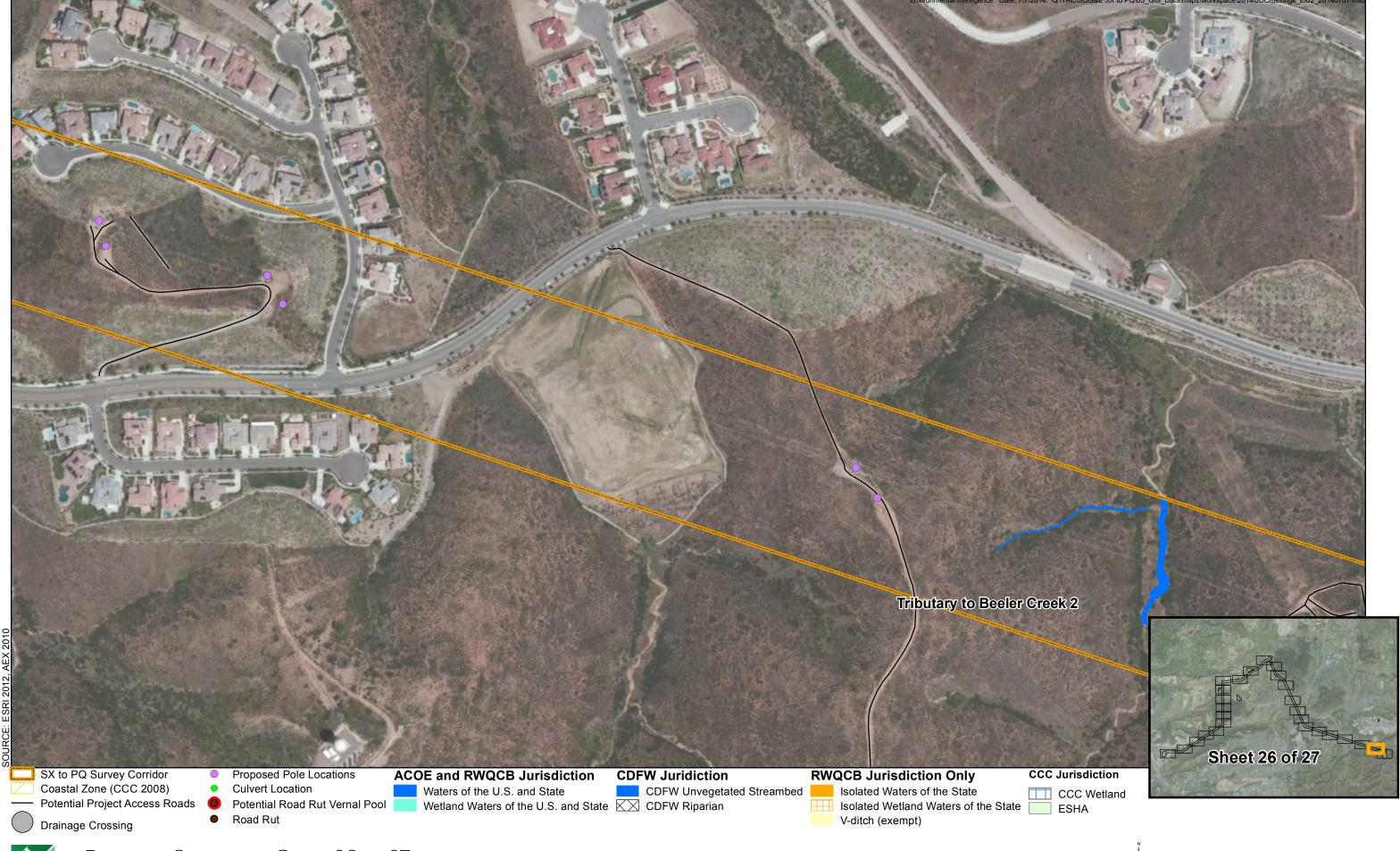














0 155 310 620

